Resettlement Framework

Document stage: Draft for consultation

Project number: 39295-038

April 2017

BAN: Third Urban Governance and Infrastructure Improvement (Sector) Project—Additional Financing

Prepared by the Local Government Engineering Department, Government of Bangladesh for the Asian Development Bank.

CURRENCY EQUIVALENTS

(as of 01 March 2017)

Currency Unit – Taka (Tk)

Tk1.00 = \$0.012600 \$1.00 = Tk 79.365000

ABBREVIATIONS

ADB – Asian Development Bank

AP – affected person

DPHE – Department of Public Health Engineering

EMP – environmental management plan

FGD – focus group discussion GRC – grievance redressal cell

GRM – grievance redress mechanism

IR – involuntary resettlement

LGED – Local Government Engineering Department

NGO – nongovernmental organization
PIU – project implementation unit
PMU – project management unit

PPTA – project preparatory technical assistance

ROW – right of way

RF – resettlement framework

RP – resettlement plan

SPS - Safeguard Policy Statement

TOR – terms of reference

NOTE

In this report, "\$" refers to US dollars.

This resettlement framework is a document of the borrower. The views expressed herein do not necessarily represent those of ADB's Board of Directors, Management, or staff, and may be preliminary in nature. Your attention is directed to the "terms of use" section of this website.

In preparing any country program or strategy, financing any project, or by making any designation of or reference to a particular territory or geographic area in this document, the Asian Development Bank does not intend to make any judgments as to the legal or other status of any territory or area.

CONTENTS

		Page
I.	INTRODUCTION	1
	A. OverviewB. Rapid Review of Social Safeguard ImplementationC. Resettlement Planning and Implementation	1 3 3
II.	OBJECTIVES, POLICY FRAMEWORK AND ENTITLEMENT A. Objectives B. Policy Framework C. Resettlement Plan Design Criteria D. Eligibility and Entitlement	4 4 5 9 11
III.	SOCIOECONOMIC INFORMATION AND IMPACT ASSESSMENT A. Surveys and Census B. Gender Considerations C. Indigenous People's Considerations D. Methods of Determining Compensation and Replacement Costs	21 21 21 21 22
IV.	CONSULTATION, PARTICIPATION AND DISCLOSURE A. Gender Considerations B. Disclosure	23 23 24
V.	COMPENSATION, INCOME RESTORATION AND RELOCATION A. Income and Livelihood Restoration Measures B. Relocation	25 25 27
VI.	GRIEVANCE REDRESS MECHANISM	28
VII.	INSTITUTIONAL ARRANGEMENTS AND IMPLEMENTATION A. Institutional Arrangement B. Capacity Building	30 30 35
VIII.	BUDGET AND FINANCING	36
IX.	MONITORING AND REPORTING A. Internal Monitoring B. External Monitoring C. Reporting	37 37 38 39

List of Appendices

- 1. Complete List of UGIIP-3 Pourashavas
- 2. Rapid Review of UGIIP-2 and UGIIP-3 (current project) Social Safeguards Implementation
- 3. Terms of Reference of Independent External Party
- 4. Voluntary Land Donation
- 5. Negotiated Land Acquisition or Negotiated Settlement
- 6. Comparison between Government of Bangladesh Laws and ADB Safeguard Policies on Land Acquisition and Resettlement
- 7. Involuntary Resettlement Impacts Assessment Checklist
- 8. Suggested Outline of Social Impact Assessment Report (Category C)
- 9. Suggested Form for Census of Affected Persons and Inventory of Assets
- 10. Suggested Resettlement Information Leaflet
- 11. Sample Grievance Redress Form
- 12. Suggested Outline for Semi-Annual Social Monitoring Report
- 13. Suggested Terms of Reference for External Resettlement Monitoring Expert

I. INTRODUCTION

A. Overview

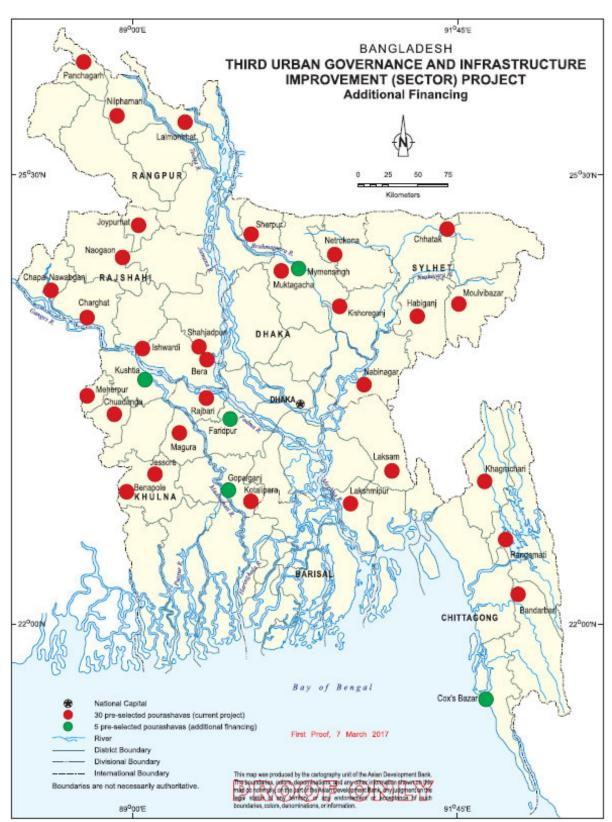
- 1. After the successful implementation of Urban Governance and Infrastructure Improvement Projects (UGIIP I and II)¹ in selected pourashavas (municipalities), the Local Government Engineering Department (LGED)² with the financial assistance of Asian Development Bank (ADB) has been implementing a similar project (UGIIP-3) in about 30 pourashavas over a period of seven years (2014 to 2020). The current UGIIP-3 supports strengthening of urban governance and improvement of urban infrastructure and service delivery in pourashavas (municipalities) by providing investment support to pourashavas based on their governance performance. Implementation of the subprojects is spread over 3 phases covering the entire project implementation period. The additional financing will expand the current project, which is performing well, and invest in (i) additional priority infrastructure and governance improvement in pourashavas under the current project, and (ii) infrastructure and governance improvement in five more pourashavas. For the overall project (current project including additional financing) the project implementation period is proposed to be extended for one year to 2021. The complete list of pre-selected pourashavas is given in **Appendix 1** and shown in **Figure 1**.
- 2. The impact will be improved living environment in project towns³. The outcome will be improved municipal service delivery and urban governance in project towns. Project towns are pre-selected 35 towns (30 towns under the current project and 5 towns to be added under additional financing) to be supported in an integrated manner under the overall project. Additional financing will improve existing and provide new municipal infrastructures including (i) roads; (ii) drainages; (iii) water supply system; (iv) solid waste management facilities; (v) markets, community centers, bus and truck terminals; (vi) public toilets; and (vii) others such as provision for street lighting and improvement of slums.
- 3. A sector-lending approach will be used for the project as it has been well established and successfully practiced in earlier and the current project. In accordance with ADB's Safeguard Policy Statement (SPS), 2009 the preparation of a resettlement framework (RF) is required.
- 4. The Local Government Engineering Department (LGED) and the Department of Public Health Engineering (DPHE) for water supply subprojects, both under the Local Government Division (LGD) of the Ministry of Local Government, Rural Development and Cooperatives (MLGRD&C), will be the executing agencies of the overall project. LGED and DPHE have extensive experience in managing urban and water supply projects financed by ADB. The participating pourashavas are the implementing agencies.

¹ The Government of Bangladesh with the assistance of ADB has introduced a system whereby funds/loans for development are disbursed in a phased manner based on the successful accomplishment by the recipient pourashavas of a set of performance-criteria in the area of urban governance. UGIIP I and II reflect this approach which aims to incentivize participating pourashavas to become well-managed and maintained municipalities in a sustainable way through systems of governance ensuring citizen's participation and inclusion of women, poor and the minority groups in pourashava activities. UGIIP I targeted for 27 and UGIIP II for 51 pourashavas. The subprojects were (i) water supply (ii) sanitation, (iii) solid waste management, (iv) urban drainage, (v) urban transport & communication and (vi) public use facilities.

² The Department of Public Health Engineering (DPHE) will be the co-executing agency for water supply subprojects.

³ 'Project towns' and 'towns' refers to 35 preselected pourashavas covered under the overall project.

Figure 1: Location Map



17-0585 16 BAN AV

B. Rapid Review of Social Safeguard Implementation

- A rapid review of UGIIP-2 and current UGIIP-3 Project social safeguard implementation 5. and lessons learned was conducted during project preparation stage of the current UGIIP-3. The summary of the report is attached as Appendix 2 and lessons learned which are included in this RF are: (i) as local community and stakeholders acceptance of the project is high, willingness to donate land/ non-land assets for the project is generally expected in UGIIP-3 participating pourashavas-as per ADB SPS, 2009 Appendix 2 para 25 these does not trigger the policy requirements; however an independent third party should be engaged to supervise and validate these procedures; (ii) participating pourashavas may opt to consider negotiated land acquisition/willing seller willing buyer approach to fulfill land requirements of the subprojects RF should include clear procedures on negotiated land acquisition and donation of land and/or non-land assets; (iii) screening and categorization of proposed subprojects should be conducted as part of subproject approval by project management unit (PMU) to ensure mitigation measures and cots due to involuntary resettlement (IR) impacts rehabilitation and compensation will be included in the cost estimates; (iv) participating pourashavas should provide written confirmation of establishment of grievance redress mechanism (GRM) including composition of members; and (v) disclosure of project-related information in form and language understandable to local community and affected persons (APs).
- 6. Rapid review of social safeguard implementation and compliance under the current UGIIP-3 reveals the following: The GRM has proved accessible to people and was effective in immediately addressing small IR issues, which comprised the bulk of complaints, and smoothened the process of project implementation. Social Safeguard monitoring reports were regularly prepared and submitted to ADB.
- 7. The need to further strengthen project GRM and overall safeguard implementation and compliance under the overall project is identified. Regular training/ briefing on safeguards to all project implementation units (PIUs), pourashava staff and contractors' personnel should be undertaken to ensure their understanding on safeguard policy and requirements. Safeguards capacity building should focus on (i) introduction and sensitization on ADB SPS on IR and indigenous peoples policies and requirements, the RF and safeguard-related loan covenants; (ii) review, updating and preparation of resettlement plans (RPs) upon completion of detailed design; (iii) social safeguard monitoring and reporting requirements; and (iv) project GRM.

C. Resettlement Planning and Implementation

8. During project preparation of the current project in 2014, RPs were prepared for 3 sample *pourashavas* (Lalmonirhat, Magura and Naogaon) covering the following subprojects: roads, drainage, kitchen market and solid waste management. During project preparation of additional financing in 2016, RPs were prepared for 2 sample pourashavas (Cox's Bazar and Mymensingh), covering roads and drainage subprojects. UGIIP-3 has been categorized as resettlement Category B as per ADB SPS, 2009. As a basic development principle, significant resettlement impacts (Category A type projects) should be avoided to extent possible in future subprojects. For any components defined after ADB Board approval, the social and resettlement assessments documents will be formulated and approved by ADB before any physical activities start.

9. LGED will ensure that no physical displacement or economic displacement will occur until (i) compensation at full replacement cost⁴ has been paid to each displaced person⁵ for (i) project components or sections that are ready to be constructed, where practicable; and (ii) other entitlements listed in the RPs have been provided to displaced persons.

II. OBJECTIVES, POLICY FRAMEWORK AND ENTITLEMENT

A. Objectives

- 10. The basic objectives of the RF are to: (i) guide the executing agency and implementing agencies in properly compensating project-displaced persons; (ii) serve as binding document to ensure displaced persons will be assisted and paid compensation; and (iii) provide direction in preparing, implementing, and monitoring the RPss. The executing agency and the implementing agencies will be responsible for ensuring the preparation and implementation of RPs is consistent with this RF. The RF is an agreement between Government of Bangladesh and ADB. No changes shall be made to the RF without prior approval from ADB.
- 11. This RF is prepared based on applicable legal and policy frameworks of the government, namely the Acquisition and Requisition of Immovable Property Ordinance (ARIPO), 1982 and ADB's Safeguards Policy Statement (SPS), 2009 to:
 - (i) provide guidance for LGED, participating pourashavas, and project consultants who will be carrying out UGIIP-3 in event of unanticipated IR impact during project implementation or other project activities identified after ADB Board approval;
 - (ii) provide criteria for screening and selecting subprojects and/or components, including measures to avoid and minimize IR;
 - (iii) provide methodology in determining the number of APs and likely categories of physically and economically displaced persons;
 - (iv) specify eligibility criteria for defining displaced persons;⁶
 - (v) provide steps to be undertaken for involuntary land acquisition and resettlement as per ADB SPS requirements;

⁴ Replacement cost involves replacing an asset at a cost prevailing at the time of its acquisition. This includes fair market value, transaction costs, interest accrued, transitional and restoration costs, and any other applicable payments, if any. Depreciation of assets and structures should not be taken into account for replacement cost. Where there are no active market conditions, replacement cost is equivalent to delivered cost of all building materials, labor cost for construction, and any transaction or relocation costs.

⁵ In the context of involuntary resettlement, displaced persons are those who are physically displaced (relocation, loss of residential land, or loss of shelter) and/or economically displaced (loss of land, assets, access to assets, income sources, or means of livelihood) as a result of (i) involuntary acquisition of land, or (ii) involuntary restrictions on land use or on access to legally designated parks and protected areas.

In the context of involuntary resettlement, <u>displaced persons</u> are those who are physically displaced (relocation, loss of residential land, or loss of shelter) and/or economically displaced (loss of land, assets, access to assets, income sources, or means of livelihood) as a result of (i) involuntary acquisition of land, or (ii) involuntary restrictions on land use or on access to legally designated parks and protected areas. Restrictions on land use or on access to legally designated parks and protected areas means the imposition of involuntary restrictions on the use of resources on people who live around or within such areas. Permanent livelihood IR impact is considered when AP (can be mobile hawkers/vendors, with permanent/semi-permanent structure/ s, with equipment/ tools) is required to move out/vacate the location during the construction phase but cannot return in the area even if the construction is declared complete. A change in livelihood is also considered a permanent IR impact. Temporary livelihood IR impact is considered when AP (can be mobile hawkers/vendors, with permanent/ semi-permanent structure/ s, with equipment/ tools) is required to move to alternative locations during the construction phase and allowed to return once construction in the area is declared complete.

_

- (vi) provide steps to be undertaken when land donation or negotiated land purchase is used by pourashava to acquire the land for project activities; and
- (vi) provide guidance in preparation of RPs for future subprojects and activities.
- 12. LGED will agree with ADB on screening and categorization, social impact assessment, preparation of RPs and implementation, monitoring, and updating of existing RPs⁷ to facilitate compliance with the requirements specified in ADB SPS, 2009 and government rules and laws. This RF applies to:
 - (i) IR⁸ due to physical and economic displacement as a result of (a) involuntary acquisition of land, or (b) involuntary restrictions on land use or on access to legally designated parks and protected areas;
 - (ii) permanent or temporary displacement;
 - (iii) full or partial displacement; and
 - (iv) all APs with land to be affected permanently or temporarily due to any project activity, including purchase and temporary use during construction
- 13. This RF does not apply to government land that is transferred from one authority to another, or is used for the reconstruction, unless third parties are adversely affected by the transfer or use.

B. Policy Framework

14. The legal and policy framework is founded on Government of Bangladesh's ARIPO, 1982 (and its subsequent amendments in 1993 and 1994) and ADB SPS, 2009. In the event the project is co-financed by other donors, the draft RP represents a single, uniform document agreed upon by all parties to ensure compliance with respective rules and policies. In case of any discrepancy between the policies of ADB and ARIPO, ADB SPS, 2009 will prevail.

1. ARIPO

15. The following are the relevant sections of ARIPO on compensation:

- (i) Section 3 provides that whatever it appears to the deputy commissioner that any property in the locality is needed or is likely to be needed for any public purpose or in the public interest, he shall publish a notice at convenient places on or near the property in the prescribed form and manner stating that the property is proposed for acquisition.
- (ii) Section 4 provides the occupant of the land to raise their objections in writing that should be filed to the deputy commissioner within 15 days after the publication. The district commissioner will then hear the complaints and submit his report, for

As part of the project preparatory technical assistance (PPTA 39295-032 BAN), social impact assessment for 3 sample pourashavas (Lalmonirhat, Magura and Naogaon) was conducted and 3 sample resettlement plans were prepared in 2014 in accordance with requirements of ADB SPS, 2009. In 2016 as part of ADB's technical assistance for climate-resilient integrated urban planning and project preparation (RETA 8913), financed by the Urban Climate Change Resilience Trust Fund under the Urban Financing Partnership Facility, two sample resettlement plans and one sample due diligence report were prepared in accordance with ADB SPS 2009.

⁸ ADB SPS considers resettlement involuntary when the displaced persons have no right to refuse the land acquisition by the state that result in their displacement. This occurs when land is acquired through (i) expropriation by invoking the eminent domain power of the state, or (ii) land is acquired through negotiated settlement when the pricing is negotiated in a process where expropriation will be the consequence of a failure in the negotiation

- the decision of the government.
- (iii) Section 8 provides for determining the amount of compensation where the deputy commissioner takes into consideration the market value of the property based on the average market value during the 12 months preceding the publication of notice of land acquisition plus 50% premium as cash compensation under law, the damage to standing crops and trees, the damage by severing such property from the other properties of the person occupying the land, the adverse effects to other properties, movable or immovable and/or his earning, and the cost of change of place of residence or place of business.
- (iv) Sections 27 to 34 provide for an appointment of arbitrator, the notice of hearing and the scope of proceedings.
- 16. Most important features of ARIPO are: (i) the district commissioner is the sole authority to acquire property if it appears to him that the property is needed for a public purpose or the public interest, however there is room for people to object to the decision; (ii) compensation payments must be made within a period of one year from the date of the decision of acquisition; and (iii) there is a provision for leniency of the law if anyone is not satisfied with the monetary award or other matters related to the acquisition.

2. ADB SPS, 2009

- 17. ADB SPS, 2009 objectives regarding IR are (i) to avoid IR wherever possible; (ii) to minimize IR by exploring project and design alternatives; (iii) to enhance, or at least restore, the livelihoods of all displaced persons in real terms relative to the pre-project levels; and (iv) to improve the standards of living of the displaced poor and other vulnerable groups.
- 18. The policy objectives reflect the recognition that unless properly managed, people and communities displaced by development projects can suffer severe economic, social, and environmental distress, including the loss of their housing, productive lands, income sources and livelihoods as well as social tensions and diminished cultural identity. The vulnerable group and poor are more likely to be disproportionally affected, resulting in long-term hardship and impoverishment.
- 19. Resettlement impacts of each subproject will be avoided or minimized, exploring all viable alternative subproject designs. If IR is unavoidable, ADB SPS mandates that the project:
 - (i) meet all applicable specific requirements on compensation, assistance, benefit sharing, assessment of social impacts, resettlement planning, information disclosure, consultation, grievance redress mechanism, and monitoring and reporting, as laid out in ADB SPS;
 - (ii) compensate all lost assets (acquired or displaced) based on the principle of replacement cost;
 - (iii) provide all displaced persons with time-bound action plan (in synchronization with civil works) and sufficient resources to re-establish their livelihoods and homes;
 - (iv) inform and consult all displaced persons. Information related to the preparation and implementation of RPs will be disclosed to all stakeholders in a form and language understandable to them; and people's participation will be ensured in planning and implementation;
 - (v) recognize absence of a formal title to land is not a bar to entitlements;
 - (vi) identify and record as early as possible, through a census, all displaced persons

- to establish their eligibility;
- (vii) establish a cut-off date to prevent subsequent influx of encroachers;
- (viii) pay attention to vulnerable households⁹ including those without legal title to land or other assets and provide assistance to help them improve their socioeconomic status:
- (ix) assist all displaced persons to integrate economically and socially into host communities where physical displacement takes place, so that adverse impacts on the host communities are minimized and social harmony are promoted;
- (x) include full resettlement costs in the project costs and benefits;
- (xi) explore opportunities for negotiated land purchase and in such cases of negotiated settlement and land donation, participating *pourashava* will engage an independent third party¹⁰ for supervising and validating these procedures as per ADB SPS, 2009 Appendix 2 paragraph 25;
- (xii) pay all compensation for loss of land, assets, structures, trees, income, common properties prior to physical or economic displacement and commencement of civil work; and
- (xi) include a clause in the contract agreement that the construction contractor/s will be required to repair to pre-works condition or compensate any loss or damage caused by his execution of works.

i. Voluntary Land and Non-land Assets Donation

20. Voluntary donation of land involves the contribution by individuals of land for a project that has community benefits. In the case of voluntary land donation, eminent domain or other powers of the state should not be involved in the acquisition. Voluntary land donation is only possible if a project is not location-specific that can be built somewhere else if the landowner/s objects. **Appendix 4** provides a sample for voluntary donation agreement, which may be improvised for UGIIP-3, and steps to be to be followed and measures to be taken by the participating pourashavas for voluntary land donation according to ADB SPS, 2009.

21. Voluntary donation by beneficiary households is acceptable where:

- (i) the impacts from the donation activity are marginal (based on percentage of loss and minimum size of remaining assets) and the donor's understand the value of the donated assets:
- (ii) impacts do not result in physical displacement of households or cause significant loss of household's incomes and livelihood;
- (iii) the households making voluntary donations are direct beneficiary of the project;
- (iv) land thus donated is free from any dispute on ownership, free from any informal or formal land users; or any other encumbrances;
- (v) consultations with the affected households is conducted in a free and transparent

10 Composed of 3 representatives from the TLCC civil society members (at least 1 representative should be a female). The TOR is attached as Appendix 3.

Households headed by women; the elderly or disabled; indigenous groups and those below poverty line (BPL). In the absence of recently updated national and regional benchmarks of below poverty line, UGIIP-3 calculates the upper poverty line for each urban division from the 2010 upper poverty line determined by the Bangladesh Bureau of Statistics, with inflation rate added. The upper poverty line is thus determined for the year 2016 for each urban division as follows: Barisal Urban (Tk 3041/ capita/ month), Chittagong Urban (Tk 2,827/ capita/ month), Dhaka Urban (Tk 2,778), Khulna Urban (Tk 1,680/ capita/ month), Rajshahi Urban (Tk 2,456/ capita/ month) and Sylhet Urban (Tk 2414/ capita/ month). Department of Social Service of Ministry of Social Welfare uses 65 years old for man and 62 years old for woman to define elderly people.

manner;

- (vi) land transactions are supported by documented transfer of possession papers;
- (vii) proper documentation of consultation meetings, grievances and actions taken to address such grievances is maintained; and
- (viii) the donor's households are **not** categorized as poor/ vulnerable.
- 22. ADB, supported by the independent third party report/certification (see footnote 10), will (i) conduct due diligence to avoid adverse impacts on APs and possible reputational risks to ADB; (ii) verify that the donation is in fact voluntary and did not result from coercion, using verbal and written records; and (iii) ensure that voluntary donations do not severely affect the living standards of APs and benefit them directly. The land donation deeds between the donor(s) and the receiving pourashava should be completed and confirmed prior commencement of civil works. The cost for land registration and transfer of ownership from the donor(s) to the pourashava should be shouldered by the local government.

ii. Negotiated Land Acquisition

- 23. Negotiated land acquisition or negotiated settlement is normally achieved by providing fair and appropriate compensation and other incentives to the willing seller, negotiated through meaningful and well documented consultations. Such transactions do not trigger ADB SPS, 2009 beyond appropriate documentation of the process involving being overseen by an independent third party, and the process must openly address the risk of asymmetry of information availability and bargaining power of both parties. The key words are "adequate" and "fair price" for land and/or other assets.
- 24. Executing agency will develop the procedures that are transparent, consistent, and equitable manner to ensure that persons who enter into a negotiated settlement in land acquisition will maintain the same or better income and livelihood status. Executing agency will ensure that the negotiating process will not adversely affect the marginality and vulnerability of any APs due to the inherent powers of the participating pourashavas. The documents pertaining to the settlements, such as maps, land registries, sales records, consultation records, decision records, laws and policies pertaining to the negotiations, and development plans are to be disclosed to the APs who are involved in the negotiated settlements.
- 25. **Appendix 5** provides the steps to be to be followed and measures to be taken by the participating pourashava for negotiated land acquisition or negotiated settlement according to ADB SPS, 2009. The negotiation and settlement processes will be monitored and documented by the independent third party (see footnote 10).
- 26. In cases where the failure of negotiations will result in expropriation through eminent domain or the buyer (participating pourashava) could acquire the property regardless of its owner's decision to sell it or not, will trigger ADB SPS, 2009 and Safeguard Requirements 2 will apply in such cases, including preparing an RP.

iii. Involuntary Resettlement¹¹ in Anticipation of ADB Support

27. ADB SPS, 2009 also applies when the land acquisition process has begun or been completed and/or population has already been moved in anticipation of ADB support. In such cases ADB's due diligence at an early stage of project preparation should identify if there are any outstanding grievance or resettlement actions in non-compliance with ADB's SPS requirements. If such outstanding issues are identified, ADB will work with the executing agency and concerned pourashava to ensure appropriate mitigation measures are developed and implemented with an agreed timeline. It is also important for ADB's due diligence to assess potential risks associated with the project, even if the government's previous resettlement actions are not done in anticipation of ADB support.

3. Gaps between ARIPO and ADB SPS, 2009

- 28. A comparison of ARIPO, 1982 and ADB SPS, 2009 is given in **Appendix 6**. Gaps between ARIPO and ADB SPS, 2009 were identified and bridging measures are included in the entitlement matrix **(Table 1)** for this project.
- 29. ARIPO (i) does not cover project-displaced persons without titles or ownership record (such as informal settler/ squatters, occupiers, and informal tenants and leaseholders (without documents); (ii) does not provide for replacement cost of the property acquired; and (iii) has no provision for resettlement assistance to restore livelihoods of displaced persons, except for legal compensation for land and structures. Further, in most of the cases, the compensation paid does not constitute market or replacement cost replacement cost of the property acquired.

C. Resettlement Plan Design Criteria

1. Screening and Categorization

- 30. The PMU will screen all subproject applications based on the eligibility and exclusion criteria established under the project. ADB's IR Impact Screening Checklist (**Appendix 7**) will be used for the subprojects. The following criteria for screening and categorization of subprojects will be followed:
 - (i) **Category A**: as a result of the subproject, 200 or more people will experience major impacts, that is, being physically displaced from housing, or losing 10% or more of their productive (income-generating) assets;
 - (ii) **Category B**: as a result of the subproject, fewer than 200 people will be physically displaced from housing or lose less than 10% of their productive (income-generating) assets; and
 - (iii) **Category C**: the subproject does not require temporary or permanent land acquisition, and there are no impacts involving the loss of land, structures, crops and trees, businesses or income.
- 31. Any Category A subproject will be automatically disallowed from loan assistance. A social due diligence report (DDR) will be prepared for Category C subprojects (outline is provided in **Appendix 8**) and submit to ADB for review and disclosure¹².

¹¹ Involuntary resettlement actions in anticipation of ADB support generally refer to actions that preceded ADB support.

2. Preparation of RP

- 32. If the proposed subproject will have IR impact, an RP is required to be prepared. The objective of the RP is to ensure that livelihoods and standards of living of displaced persons are improved, or at least restored to pre-project (physical and/or economic) levels and that the standard of living of the displaced poor and vulnerable groups are improved, not merely restored, by providing adequate housing, security of land tenure and steady income and livelihood resources. The level of detail and comprehensiveness of the RP will be commensurate with the significance of IR impacts.
- 33. The RP will be prepared in English, main content translated in local language and notified to the public (this can include posters and/or resettlement booklets). The RP will be structured in the following manner:
 - (i) Executive Summary;
 - (ii) Project Description;
 - (iii) Scope of Land Acquisition and Resettlement;
 - (iv) Socioeconomic Information and Profile;
 - (v) Information Disclosure, Consultation, and Participation;
 - (vi) Grievance Redress Mechanisms;
 - (vii) Legal Framework;
 - (viii) Entitlements, Assistance and Benefits;
 - (ix) Relocation of Housing and Settlements;
 - (x) Income Restoration and Rehabilitation;
 - (xi) Resettlement Budget and Financing Plan;
 - (xii) Institutional Arrangements;
 - (xiii) Implementation Schedule; and
 - (xiv) Monitoring and Reporting.
- 34. As determined during the project preparation stage, the RP will be prepared covering all subprojects in respective pourashava (example: if pourashava will implement subprojects in Phase 1, one RP covering involuntary impacts for the Phase 1 subprojects will be prepared. If the same pourashava will implement subprojects in Phase 2, another RP will be prepared for Phase 2 subprojects and so on).

3. Updating of RP

35. The information in a RP maybe tentative until a final census of APs has been completed. Soon after the completion of engineering designs, PMU will finalize the RP by completing the census and inventories of loss of assets. PMU will ensure that the final RP (i) adequately addresses all IR issues pertaining to the project; (ii) describes specific mitigation measures that will be undertaken to address the issues; and (iii) ensures the availability of sufficient resources to address the issues satisfactorily. PMU will submit the final RP to ADB for confirmation.

¹² Few samples of DDR will be submitted to ADB for review and comments. The remaining DDR review, approval and disclosure will be the responsibility of PMU, supported by MDSC.

D. Eligibility and Entitlement

- 36. APs are those who are physically relocated, or lose residential land, or shelter and/or economically displaced (with loss of structure, assets, access to assets, income sources, or means of livelihood). The absence of formal and legal title to the land should not prevent the affected person to receive compensation and resettlement assistance from the project.
- 37. The overall project will recognize three types of displaced persons, including: (i) persons with formal legal rights to land lost in its entirety or in part; (ii) persons who lost the land they occupy in its entirety or in part who have no formal legal rights to such land, but who have claims to such lands that are recognized or recognizable under national laws; and (iii) persons who lost the land they occupy in its entirety or in part who have neither formal legal rights nor recognized or recognizable claims to such land. Lost assets considered is not only land but also non-land assets including income, both for permanent but also temporary.

1. Eligibility

- 38. All displaced persons who are identified in the project-impacted areas on the cut-off date will be entitled to compensation for their affected assets and rehabilitation measures sufficient to assist them to improve or at least maintain their pre-project living standards, income-earning capacity and production levels. Those who encroach into the subproject area after the cut-off date will not be entitled to compensation or any other assistance. The participating pourashava through its PIU will take video and photo documentation to ensure documentation of entitled persons on the cut-off date. The cut-off date shall be as follows:
 - (i) **titleholders**—the cut-off date for compensation under law (Ordinance II of 1982 with amendments) is the date of service of public notice under section 3 or joint verification by the deputy commissioner (DC), whichever is earlier (the legal cut-off date); and
 - (ii) **non-titleholders**—the date of census survey and inventory of losses conducted by the PIU on completion of the detailed designs will be considered the cut-off date for eligibility for any non-titled persons and hawkers impacted.

2. Entitlements

- 39. The entitlement matrix (Table 1) summarizes the main types of losses and the corresponding nature and scope of entitlements in accordance with government and ADB policies. Where the entitlement matrix does not cover a particular impact, it can be enhanced in the RPs based on the findings of the socioeconomic assessment and detailed census. The entitlement matrix of an RP may be updated after completion of engineering design to reflect relevant changes but the standards set in the original entitlement matrix cannot be lowered when the RP is revised and finalized.¹³
- 40. The entitlement matrix specifies that any displaced person will be entitled to (i) compensation for loss of land at the replacement cost; (ii) compensation for loss of structure (residential/commercial) and other immovable assets at their replacement cost (without counting the depreciation value); (iii) compensation for loss of business/wage income; (iv) compensation for loss of crops and/or trees; (v) assistance for shifting of structure; (vi) rebuilding and/or

¹³ See ADB SPS Appendix 2 para 22.

restoration of community resources/ facilities; and (vii) if vulnerable APs, livelihood/ transitional cash assistance for vulnerable displaced persons (head of the affected family) at official minimum wage of the appropriate affected person's occupation.

3. IR impacts in anticipation of ADB support

- 41. A tracer study will be conducted by PMU with support by management, design and supervision consultants (MDSC) national and regional resettlement specialists for any households/persons displaced in anticipation of ADB support. The principal objective of the tracer study is to locate all affected households/ persons and to find out their present socioeconomic situation. A set of guide questions that focused on the following will be used:
 - (i) when was the structure set up, when was it dismantled;
 - (ii) was this the first time that the affected household/ person dismantled its structure on orders by local authorities;
 - (iii) who carried out the dismantling and rebuilding, if any of the structures;
 - (iv) how much did the affected household/ persons spend on the dismantling and rebuilding of its structures;
 - (v) where has the affected household/ person relocated;
 - (vi) what are the livelihood activities and level of daily income of the affected household before and after relocation; and
 - (vii) identify the economic loss and structures (or other opportunities) experiences by the affected people due to their displacement.
- 42. A corrective action plan will be developed to include specific assistance and timing of provision of assistance set out in the RPs will be provided to all affected households/ persons. Displaced households/ persons in anticipation of ADB support will also be entitled as per RF to (i) compensation for loss of land at the replacement cost; (ii) compensation for loss of structure (residential/ commercial) and other immovable assets at their replacement cost (without counting the depreciation value); (iii) compensation for loss of business/ wage income; (iv) assistance for shifting of structure; (v) rebuilding and/or restoration of community resources/ facilities; and (vi) livelihood/ transitional cash assistance for 6 months for all physically displaced persons at official minimum wage of the appropriate AP's occupation for each head of the affected family.

Table 1: UGIIP-3 Entitlement Matrix

Agricultural (including crop land, pastures, wasteland, ponds, etc.) Partial loss of plot (<50%) Cash compensation at fair market value, including all transaction costs, such as applicable fees and taxes.	Type of Loss	Specification	Eligibility	Entitlements
Agricultural (including (including (rop land, pastures, wasteland, pastures, wasteland, ponds, etc.) Legalizable user means land owners/ users that have traditional/ tribal/indigenous communities. Lessee - Cash refund of the lease money for the lessee for duration of 3 months: fresidual land uviable, (b) for a period of 3 months. - Assistance to find alternative land. - Subsistence cash allowance based on 3 months: from lost plot; for a period of 3 months. - Assistance to find alternative land. - Subsistence cash allowance based on 3 months: frome from lost plot, for a period of 3 months. - Assistance to find alternative land. - Subsistence cash allowance based on 3 months: frome from lost plot, for a period of 3 months. - Assistance to find alternative land. - Subsistence cash allowance based on 3 months: frome from lost plot, for a period of 3 months. - Assistance to find alternative land. - Subsistence cash allowance based on 3 months: frome from lost plot, for a period of 3 months. - Assistance to find alternative land. - Subsistence cash allowance based on 3 months: frome from lost plot, for a period of 3 months. - Assistance to find alternative land. - Subsistence cash allowance based on 3 months: from for land loss. - Provision to use the remaining lease period to be deducted from the owner. - Assistance to find alternative land. - Subsistence cash allowance based on 3 months: frome from lost plot, for a period of 3 months. - Assistance to find alternative land. - Subsistence cash allowance based on 3 months: from for land loss. - Provision to use the remaining lease period to be deducted from the owner. - Assistance to find alternative land. - Subsistence cash allowance based on 3 months: from for land loss. - Provision to use the remaining lease period of 3 months. - Assistance to find alternative land. - Subsistence cash allowance based on 3 months: from for land loss. - Provision of table period for land to table. - Assistance to find alte				
lessee for duration of remaining lease period to be deducted from the owner. - Assistance to find alternative land Subsistence cash allowance based on 3 months' income from lost plot, for a period of 3 months. Non-titled user (squatter/ informal)	Agricultural (including crop land, pastures, wasteland,		legalizable user) Legalizable user means land owners/ users that have traditional/ customary/ rights to the land but have no formal/legal papers of the ownerships. This is commonly found among the traditional/ tribal/indigenous communities.	 including all transaction costs, such as applicable fees and taxes. Provision of title for remaining land to legalizable user. Subsistence cash allowance based on income from lost plot: (a) for a period of 6 months if residual land unviable; (b) for a period of 3 months if residual land viable.
of 3 months. Non-titled user (squatter/ informal land users) Full loss of plot (≥ 50 %) Full loss of plot (≥ 50 %) Cowner (titleholder, legalizable user) Legalizable user means land owners/users that have traditional/customary/ rights to the land but have no formal/legal papers of the ownerships. This is commonly found among the traditional/ tribal/indigenous of 3 months. No compensation for land loss. - Provision to use the remaining land. - Subsistence cash allowance based on 3 months' income from lost plot. - Land-for-land compensation through provision of fully titled and registered replacement plot of comparable value and location as lost plot, including payment of al transaction costs, such as applicable fees and taxes. - Cash compensation at fair market value, including all transaction costs, such as applicable fees and taxes. - Unaffected portions of a plot that become unviable as a result of impact will also be compensated. - Subsistence cash allowance based on income from lost plot: (a) for a period of 6 months if residual land unviable; and (b) for a period of 3 months if residual land viable.			Sharecrop tenant	lessee for duration of remaining lease period to be deducted from the owner. - Assistance to find alternative land. - Subsistence cash allowance based on 3 months' income from lost plot, for a period of 3 months. - Assistance to find alternative land. - Subsistence cash allowance based on 3
Full loss of plot (≥ 50 %) Owner (titleholder, legalizable user) Legalizable user means land owners/users that have traditional/customary/ papers of the ownerships. This is commonly found among the traditional/indigenous Full loss of plot (≥ 50 %) Owner (titleholder, legalizable user) Legalizable user means land location as lost plot, including payment of al transaction costs, such as applicable fees and taxes. Cash compensation at fair market value, including all transaction costs, such as applicable fees and taxes. Unaffected portions of a plot that become unviable as a result of impact will also be compensated. Subsistence cash allowance based on income from lost plot: (a) for a period of 6 months if residual land unviable; and (b) for a period of 3 months if residual land viable.			(squatter/ informal	of 3 months. - No compensation for land loss. - Provision to use the remaining land. - Subsistence cash allowance based on 3
Lessee - Cash refund at rate of rental fee		. `	legalizable user) Legalizable user means land owners/users that have traditional/customary/rights to the land but have no formal/legal papers of the ownerships. This is commonly found among the traditional/tribal/indigenous communities.	 Land-for-land compensation through provision of fully titled and registered replacement plot of comparable value and location as lost plot, including payment of all transaction costs, such as applicable fees and taxes. Cash compensation at fair market value, including all transaction costs, such as applicable fees and taxes. Unaffected portions of a plot that become unviable as a result of impact will also be compensated. Subsistence cash allowance based on income from lost plot: (a) for a period of 6 months if residual land unviable; and (b) for a period of 3 months if residual land viable.

Type of Loss	Specification	Eligibility	Entitlements
, , ,			months. - Cash refund of the lease money for the lessee for duration of remaining lease period, to be deducted from the owner assistance to find alternative land for rent/lease.
		Sharecrop tenant (registered, informal)	 Cash compensation equal to current market value of share of 1 year of harvests for entire lost plot. Assistance to find alternative land.
		Non-titled user (squatters/ informal land users)	 No compensation for land loss. Assistance for finding alternative land. Subsistence cash allowance based on 3 months' income from lost plot, for a period of 3 months.
Residential, commercial, community	Partial loss of plot (<50 %)	Owner (titleholder, legalizable user) Legalizable user means land owners/ users that have traditional/ customary/ rights to the land but have no formal/ legal papers of the ownerships. This is commonly found among the traditional/ tribal/ indigenous communities.	 Cash compensation at fair market value including all transaction costs, such as applicable fees and taxes. Provision of title for remaining land to legalizable user.
		Lessee, tenant	 Cash refund of the lease money for the lessee for duration of remaining lease period to be deducted from the owner. Provision of cash compensation for 6 months rental value of similar level of structure.
		Non-titled user (squatter, encroacher)	No compensation for land loss.Provision to use the remaining land.
	Full loss of plot (=>50 %)	Owner (titleholder, legalizable user) legalizable user means land owners/ users that have traditional/ customary/ rights to the land but have no formal/legal papers of the ownerships. This is commonly found among the traditional/ tribal/ indigenous	 The affected person may choose between the following alternatives: Land-for-land compensation through provision of fully titled and registered replacement plot of comparable value and location as lost plot (possibly at relocation site for displaced community), including payment of all transaction costs, such as applicable fees and taxes. OR Cash compensation at fair market value, including all transaction costs, such as applicable fees and taxes.

Type of Loss	Specification	Eligibility	Entitlements
		communities.	
		Lessee, tenant	 Cash refund of the lease money for the lessee for duration of remaining lease period to be deducted from the owner. Assistance to find alternative place for lease/ rent.
		Non-titled user (squatter, encroacher)	 No compensation for land loss. Assistance to find alternative land as titled or rental/ lease land. Allowed to construct temporary structure on identified land.
Temporary land acquisition	Land required temporarily during civil works	Owner, lessee, tenant	 Rental fee payment for period of occupation of land. Restoration of land to original state. Guarantee of access to land and structures located on remaining land.
		Non-titled user	 Restoration of land to original state. Guarantee of access to land and structures located on remaining land.
2. STRUCTUI		T =	
Residential, agricultural, commercial, community	Partial loss (<30 %) and alteration of structure	Owner (including non-titled land user)	 Cash compensation for lost parts of structure at replacement cost and repair of remaining structure at market rate for materials, labor, transport, and other incidental costs, without deduction of depreciation for age. Right to salvage materials from lost structure. Allowed to construct temporary structure on unused part of project land after completion of civil work, through some lease/rent system. In case of loss of toilet rendering structure unlivable, replacement with safe sanitation facilities at adjacent or nearby location, or, compensation for the entire structure at the discretion of the owner.
		Lessee, tenant	Cash refund of the lease money for the lessee for duration of remaining lease period (to be deducted from the owner).
	Full loss of structure (=>30 %) and relocation	Owner (including non-titled land user)	 The affected person may choose between the following alternatives: Compensation through provision of fully titled and registered replacement structure of comparable quality and value, including payment of all transaction costs, materials, labor, transport, and other incidental costs, at a relocation site or a location agreeable to the AP. OR Cash compensation for the affected structure at replacement cost, including all

Type of Loss	Specification	Eligibility	Entitlements
			transport, and other incidental costs, without deduction of depreciation for age. In case of the remaining structure become unlivable the compensation will be calculated for the entire structure without deduction of depreciation and self-relocation. IN EITHER CASE Right to salvage materials from lost structure.
		Lessee, tenant	 Cash refund at rate of rental fee proportionate to size of lost plot for 6 months. The lease money for the lessee for duration of remaining lease period will be deducted from the owner.
	Moving of minor structures (fences, sheds, kitchens, latrines, etc.)	Owner, lessee, tenant	- The affected person may choose between the following alternatives: - Cash compensation for self-reconstruction of structure at market rate (labor, materials, transport, and other incidental costs). OR - Relocation/ reconstruction of the structure by the project IN EITHER CASE - Access to the affected facility should be to
	Stalls, kiosks	Vendors (including titled and non-titled land users)	be restored. - Assistance for finding alternative land to continue business. - Allowed to construct temporary structure/continue business through some lease/rent system as vendor, at alternative location comparable to lost location. AND - Cash compensation for self-relocation of stall/kiosk at market rate (labor, materials, transport, and other incidental costs).
	Fixed assets attached to affected structures (water supply, telephone lines)	Owner, lessee, tenant	Cash compensation for reinstallation and connection charges.
3. INCOME R	ESTORATION ¹⁴		
Crops	Affected crops	Cultivator	Department of Agriculture will determine the valuation of seasonal crops. Cash compensation at current market rate proportionate to size of lost plot for 1 year's future harvests, based on crop type and highest average yield over past 3 years.

_

Re-establishing productive livelihood of the displaced persons to enable income generation equal to or, if possible, better than that earned by the displaced persons before the resettlement.

Type of Loss	Specification	Eligibility	Entitlements
		Parties to sharecron	 For seasonal crops: if notice for harvest of standing seasonal crops cannot be given then value of lost standing crop at market value will be made. For perennial crops: value will be calculated as annual net product value multiplied by number of productive years remaining. Residual harvest can be taken away without any deduction If land is permanently lost add another year of loss income from crops (net income) to cover the loss during the preparation of new agricultural land. Same as above and distributed between
		Parties to sharecrop arrangement	land owner and tenant according to legally stipulated or traditionally/ informally agreed share
Trees	Affected trees	Cultivator Parties to sharecrop	 Value of timber bearing trees will be based on the market price of timber and will be determined by the Forest Department. Cash compensation for timber trees at current market rate of timber value, plus cost of purchase of seedlings/sapling and required inputs to replace trees. Value of fruit-bearing trees will be based on value of products multiplied by number of productive years remaining. Cash compensation for fruit bearing trees at current market rate of crop type and average yield multiplied, (i) for immature non-bearing trees, by the years required to grow tree to productivity; or (ii) for mature crop-bearing trees, by 5 years average crops (the grafted/tissue cultured plant usually starts fruiting within 2-3 years), plus cost of purchase of grafted/tissue cultured plant and required inputs to replace trees. Department of Horticulture will determine the valuation of fruit-bearing trees. Same as above and distributed between
		arrangement	land owner and tenant according to legally stipulated or traditionally/informally agreed share.
Permanent loss of agriculture- based livelihood	Partial loss of agricultural land with viable land remaining	Owner, lessee, sharecrop tenant, non-titled land user	 Provision of support for investments in productivity enhancing inputs, such as land levelling, terracing, erosion control, and agricultural extension, as feasible and applicable. Additional financial supports/ grants if land/crop compensation is insufficient for additional income-generating investments to maintain livelihood at BDT 83,000 per household (the provided sum is given to the entitled AP for one time allowance/ income

Type of Loss	Specification	Eligibility	Entitlements
2000			generating assistance).
	Full loss of viable agricultural land without availability of alternative land	Owner, lessee, sharecrop tenant, non-titled land user	 Provision of retraining, job placement. Included in the project livelihood restoration and rehabilitation program. Financial grants and/or microcredit access for livelihood investment as well as organizational/logistical support to establish an alternative income generation activity BDT 100,000 per household (the provided sum is given to the entitled AP for one time allowance/ income generating assistance).
Loss of income from agricultural labor		Wage laborers in any affected agricultural land	 Cash assistance for loss of income up to 7 days at actual income loss as per census or Government of Bangladesh registered minimum wage, whichever is higher. Preferential selection for work at project site during civil works.
Maintenance of access to means of livelihood	obstruction by subproject facilities	All APs	 Accessibility of agricultural fields, community/social facilities, business premises, and residences of persons in the project area ensured. Accessibility to the original/alternative fishing ground.
Businesses	Temporary business loss due to land acquisition and/or resettlement or construction activities of project	Owner of business (registered, informal)	 Cash compensation equal to lost income during period of business interruption based on tax record or, in its absence, comparable rates from registered businesses of the same type with tax records or Government of Bangladesh registered minimum wage, whichever is higher. Assistance to re-establish business. APs will be provided 7 days advance notice, followed by a reminder 1 days before construction. If required, they will be assisted to temporarily shift for continued economic activity and then assisted to shift back, post construction.
	Permanent business loss due to land acquisition and/or resettlement without possibility of establishing alternative business	Owner of business (registered, informal)	 Cash assistance for lost income based on 3 months' minimum wage rates to permanently displaced vendors will be paid, , based on tax record or, in its absence, comparable rates from registered businesses of the same type with tax records or Government of Bangladesh registered minimum wage, whichever is higher. AND Provision of retraining, job placement, additional financial grants and microcredit for equipment and buildings, as well as organizational/logistical support to establish AP in alternative income generation activity. Included in the project livelihood restoration

Type of Loss	Specification	Eligibility	Entitlements
			and rehabilitation program.
Employment	Temporary employment loss due to land acquisition and/or resettlement or construction activities	All laid-off employees of affected businesses	 Cash compensation equal to lost wages during period of employment interruption up to 6 months, based on tax record or registered wage, or, in its absence, comparable rates for employment of the same type. As applicable by labor code, compensation will be paid to the employer to enable him/her to fulfil legal obligations to provide compensation payments to laid-off employees, to be verified by government labor inspector.
	Permanent employment loss due to land acquisition and/or resettlement without possibility of re-employment in similar sector and position in or near area of lost employment/ daily wage	All laid-off employees of affected businesses	 Cash compensation equal to lost wages for 6 months, based on tax record or registered wage, or, in its absence, comparable rates for employment of the same type. If required by the applicable labor code, compensation will be paid to employer to enable him/her to fulfil legal obligations to provide severance payments to laid-off employees, to be verified by government labor inspector, AND Provision of retraining, job placement, additional financial grants, and microcredit for equipment and buildings, as well as organizational/logistical support to establish AP in alternative income generation activity. Included in the project livelihood restoration and rehabilitation program.
4. COMMON	L RESOURCES. PUBLI	IC SERVICES AND FAC	
Loss of common resources, public services and facilities	footbridges, roads, footpaths, culverts, places of worship, classrooms in educational institutions, canal water by downstream users, common water points/connections, public/community toilets, community spaces, playgrounds etc.	Service provider	Full restoration at original site or reestablishment at relocation site of lost common resources, public services and facilities, including replacement of related land and relocation of structures. One time grant fund for the common public resources committee and management.
5. SPECIAL F		Allendere	Andrews in Former (CV) CC C
Vulnerable APs	Loss of land, structure, and/or employment	All vulnerable affected persons.	 Assistance in forms of (i) identification of new relocation site, when required and (ii) cash assistance for rental of new plot/structure up to six months. Assistance with administrative process of land transfer, property title, cadastral

Type of Loss	Specification	Eligibility	Entitlements
			 mapping, and preparation of compensation agreements. Provision of livelihood training, job placement. Included in the project livelihood restoration and rehabilitation program. Financial grants and/or microcredit access for livelihood investment as well as organizational/logistical support to establish an alternative income generation activity. Subsistence allowance of minimum of 2 months of official minimum wage. Preferential selection for project-related employment.
Women, social/ religious minorities, elderly- headed householda, poor households	Loss of land and structures	Titled or recognized owners of land and structures	 Titling of replacement land and structures in female owner's/ minority/ elderly household head's name (as applicable). Cash compensation paid directly to female owners and head of minority households.
Tribal people affected, if any	Loss of land, community assets and structures	Affected tribal people/ community	 Compensation packages as determine by the government valuation team and consultation with the affected community. Full restoration and renovation of affected assets. Special assistance for livelihood restoration as required. In case of major impacts, specific assistance and benefits will be specifed under Indigenous People Development Plan.
Other impacts	Unanticipated impacts and negotiated changes to entitlements	All affected persons.	 To be determined in accordance with the IR safeguards requirements of the ADB SPS and project resettlement framework. Project resettlement plan to be updated and disclosed on ADB website Standards of the entitlement matrix of the resettlement plan not to be lowered.

^a The eligibility will follow the Department of Social Service of Ministry of Social Welfare that uses 65 years old for man and 62 years old for woman to define elderly people.

Note: Any lumpsum cash assistance/compensation proposed in the EM shall be adjusted for annual inflation, if a resettlement plan is implemented after 1 year more of preparation.

III. SOCIOECONOMIC INFORMATION AND IMPACT ASSESSMENT

A. Surveys and Census

- 43. The PIUs, with assistance from the consultant teams, will conduct a detailed census and inventory of all losses based on detailed engineering design.
 - (i) **Census of APs.** 100% enumeration of all affected households using questionnaire in **Appendix 9** to prepare a complete list of APs, to identify entitled and non-entitled persons, and vulnerable households. Strip maps to be prepared as part of documentation.
 - (ii) Review of land records and ownership deeds. 100% enumeration of APs and land for negotiated settlement, donation and acquisition to prepare land compensation award papers in consultation with APs.
 - (iii) **Inventory of land and non-land assets.** 100%inventory and detailed measurement of all affected assets (land and non-land) and remaining fixed assets of APs.
 - (iv) Independent assessment of market value of affected assets. This activity will be done by independent valuation experts and the reports provided to the Government Valuation Committee. The independent valuation experts are: (i) for land, Ministry of Land; (ii) for trees, Forest Department; (iii) for crops, Department of Agriculture; and (iv) immovable properties, LGED and Public Works Department.
 - (v) Census of vendors/hawkers temporarily impacted during civil works. 100% enumeration of mobile vendors and hawkers upon availability of subproject detailed design, to record data on the nature and extent of possible loss of income/livelihood. Information to be collected includes: (a) businesses: number and type of businesses; type of ownership; average monthly income; (b) number of persons in the affected households; (c) affected structures; (d) affected employees; (e) type of merchandise; and (f) any other social and economic impacts (both permanent and temporary) including its nature and size of the impact.

B. Gender Considerations

44. Additional assistance will also be provided for all female-headed household, who will be considered a vulnerable group. During disbursement of assistance and compensation, priority will be given to female-headed households. In addition to measures provided for addressing the gender concerns of the affected households, the RP will be implemented in consonance with the gender action plan for the project.

C. Indigenous People's Considerations

45. In the event of indigenous/tribal people issues are identified as either affected person in land acquisition and resettlement or affected in any other way, preparation of an Indigenous Peoples Plan (IPP) is required as per Indigenous Peoples Planning Framework (IPPF) following ADB SPS, 2009 Safeguard Requirement 3: Indigenous People. The IPP will outline measures to minimize, mitigate and compensate for the adverse impacts due to the proposed project/subproject activities. The level of details and comprehensiveness of the IPP will depend on the specific project/subproject activities and the nature of impacts to be addressed. Depending on

the nature of the impacts, the IPP can be integrated into the subproject RP or to be prepared as stand-alone document for the subproject.

D. Methods of Determining Compensation and Replacement Costs

- 46. **Replacement value of land.** All lands proposed to be acquired under this project will be compensated as per government and ADB SPS, 2009 (i.e., replacement cost). The calculation of full replacement cost will be based on the following elements: (i) fair market value, (ii) transaction costs, (iii) interest accrued, (iv) transitional and restoration costs, and (v) other applicable payments.
- 47. The MDSC will prepare site plan overlays on the cadastral map to define the area and parcels to be acquired and PMU will send application to the Ministry of Land (MOL). The MOL will then assign the task to the concerned deputy commissioner in the district level in the project area. The district commissioner will then decide the cost of land in consultation with the displaced person. The land valuation process will consist of two different values: (i) the sale deed record, and (ii) the expected price. The deputy commissioner will generate the sale deed record based on the past 12 months' transactions, and will also attempt to consult with some willing buyers or sellers in the area to collect the expected price of land. The findings of these processes are to be fully disclosed to the displaced person. Based on these rates, the deputy commissioner will derive a price which will be the current market rate. The deputy commissioner will also add a 50% premium to this rate as per the provisions of ARIPO. Additionally, the cost for tax and stamp duties will be added as derived in consultation with the displaced person, which will finally be considered as the replacement cost.
- 48. If the compensation rate under ARIPO as established by the government is lower than the replacement cost, the people who have legal titles of the affected properties will be compensated in two steps:
 - (i) first, they are entitled to receive compensation according to ARIPO based on their legal documents, and
 - (ii) after compensation as per ARIPO is received, additional compensation from the project to make it equal to the market rate/ replacement cost.
- 49. Non-titleholders who are not covered by ARIPO will receive compensation from the project directly.
- 50. If the displaced person is not satisfied with this rate, he/ she can raise a grievance through the project GRM.
- 51. All compensation and resettlement assistances will be paid to the entitled displaced persons prior to commencement of civil works and the land/ structures which will be acquired after payment in full, shall be handed over to the pourashavas free of all encumbrances, such as debt, mortgage, etc. If any loan taken on such land/ properties remains unadjusted, the balance amount of loan will be deducted from the total compensation. The displaced persons will be given right to take all movable assets attached with land, such as irrigation pump sets, etc.

¹⁵ The application to MOL includes a detailed statement specifying whether the land mentioned in the application is needed for public or private purpose, the area of the land, sketch map, and purpose for which it could be used.

- 52. **Replacement value of immovable properties/ structures.** The replacement cost of immovable properties (houses, buildings and other immovable structures) shall include the cost of labor and transfer of the construction materials. The compensation for immovable properties will be determined on the basis of replacement cost as on date without depreciation, based on the most updated Schedule of Rates issued by LGED.¹⁶
- 53. **Trees and crops.** The PIU, in coordination with the deputy commissioner, will conduct the survey on unit prices of trees and crops in consultation with agriculture, horticulture, or forest department. The compensation for crops will be calculated based on the projected yield and current market rate. The unit prices for compensation of different species of fruit trees will be based on the market values of their fruits, and for trees producing timber, this will be based on their species, age, and quality, and the cost will be collected after consultation with the divisional forest office. The following will be used:
 - (i) **timber bearing trees**—value will be based on the market price of timber and will be determined by the Forest Department;
 - (ii) **fruit bearing trees**—value of products multiplied by number of productive years remaining. If the trees are yet to reach age of maturity, the cost of seedlings, saplings, and agricultural inputs will be added to the compensation valuation. Department of Horticulture will determine the valuation of fruit-bearing trees; and
 - (iii) crops—for seasonal crops, if notice for harvest of standing seasonal crops cannot be given then value of lost standing crop at market value will be made. For perennial crops, value will be calculated as annual net product value multiplied by number of productive years remaining. Residual harvest can be taken away without any deduction. If land is permanently lost add another year of loss income from crops (net income) to cover the loss during the preparation of new agricultural land. Department of Agriculture will determine the valuation of perennial crops.
- 54. **Livelihood and sources of income.** The detailed measurement census survey will gather information on actual monthly income of the displaced persons, followed by a verification of the income data based on the tax payment. In the absence of authentic income statements as proof, the unit price will be decided during the survey based on correlation of income, expenditure, and savings data and rates of comparable livelihoods/businesses.

IV. CONSULTATION, PARTICIPATION AND DISCLOSURE

A. Gender Considerations

55. The PIUs with assistance of the consultant teams will conduct meaningful consultation¹⁷ with APs, their host communities, and civil society for every subproject identified as having IR

LGED issues region-based Schedule of Rates to provide field offices of LGED with unit prices of different construction items of various types of infrastructures. All unit rates are inclusive of carriage of all materials and have been worked out so as to cover the full compensation of all materials, labor, equipment and machinery, tools and plant, overhead/incidentals, etc., necessary to complete the work in all respect under the respective item.

Meaningful consultation is a process that (i) begins early in the project preparation stage and is carried out on an ongoing basis throughout the project cycle; (ii) provides timely disclosure of relevant and adequate information that is understandable and readily accessible to affected people; (iii) is undertaken in an atmosphere free of intimidation or coercion; (iv) is gender inclusive and responsive, and tailored to the needs of disadvantaged and vulnerable groups; and (v) enables the incorporation of all relevant views of affected people and other stakeholders into decision-making, such as project design, mitigation measures, the sharing of development

impacts. Consultation with APs will be done at various levels (i) subproject design, (ii) draft RP preparation, (iii) final RP endorsement, and (iv) RP implementation.

- 56. With assistance from the MDSC national and regional resettlement specialists, the PIUs will continue to arrange public consultations, and take the following steps:
 - (i) PIUs will organize public meetings and will appraise the communities about the progress in the implementation of resettlement, social, and environmental activities:
 - (ii) PIUs will organize public meetings to inform the community about the compensation and assistance to be paid;
 - (iii) all monitoring and evaluation reports of the resettlement components of the project will be disclosed in the same manner as that of the RP; and
 - (iv) attempts will be made to ensure that vulnerable groups understand the process, and to take their specific needs into account.
- 57. Both formal and informal meetings will be documented and results will results will be disclosed to ensure transparency. Particular emphasis will be on the vulnerable people and the discussion mode will be informal so as not to be intimidating to them. Small groups of each category will be invited according to their convenience and the project design including the risks and benefits will be explained to them. The details of the consultations and their responses will be recorded.

B. Disclosure

- 58. To provide for more transparency in planning and for further active involvement of displaced persons and other stakeholders, the project information will be disseminated through disclosure of resettlement planning documents. A summary RP will be translated and disclosed in publicly accessible locations shortly after government endorsement of the full draft RP. During implementation, a resettlement information leaflet¹⁸ (sample is attached as **Appendix 10**) will be made available in local language (Bangla), and the same will be distributed to displaced persons.
- 59. The PMU and PIUs will keep the displaced persons informed about the impacts and the compensation and assistances proposed for them, and facilitate grievance redressal.
- 60. The RPs will also be made available at a convenient place, especially the offices of the participating pourashavas, offices of the union parishads, and at other key accessible locations (such as marketplaces) convenient to the displaced persons. The RPs will be disclosed on the ADB website.
- 61. During implementation phase, the PIU with assistance of the MDSC regional resettlement specialist will (i) disclose to APs the detailed procedural formalities for access to the entitlement benefits as per RP; (ii) if physical displacement occurs, inform APs of the

benefits and opportunities, and implementation issues. Consultation will be carried out in a manner commensurate with the impacts on affected communities.

A resettlement leaflet is a two to three-page document containing information on the cutoff date, compensation, entitlements, and resettlement management adopted for the project. A summary of the RP, IR impacts, entitlements and GRM contact details leaflet will be produced for dissemination to APs and other stakeholders.

relocation sites along with all infrastructural facilities; and (iii) in case of income restoration, disclosure skill development trainings and feedback on market survey of the products.

- 62. LGED will submit the following documents to ADB for disclosure on ADB's website:
 - (i) the final RP endorsed by the executing agency after the census of APs has been completed;
 - (ii) new RP or an updated RP, and a corrective action plan prepared during project implementation, if any; and
 - (iii) the resettlement monitoring reports.

V. COMPENSATION, INCOME RESTORATION AND RELOCATION

- 63. Income restoration assistance to the displaced persons includes both short and medium term strategies. The entitlement¹⁹ matrix (**Table 1**) contains provisions for alternative income generating/skill development and other enabling strategies through which displaced persons can either continue their previous occupation, start new ventures, or undertake an alternative occupation. The basic objective behind the income and livelihood restoration activities and schemes is to restore the economic status of the APs enjoyed prior to the project, in line with the requirements of ADB SPS, 2009. As a result, in addition to providing compensation and resettlement benefits, appropriate support measures have been included for income and livelihood restoration of those affected.
- 64. Compensation and assistance to APs will be provided prior to start of civil works.

A. Income and Livelihood Restoration Measures

- 65. All persons losing their livelihood or places of generating income as a result of the project will be supported with short-term income restoration assistance for subsistence. These short-term income and livelihood restoration measures will be for immediate assistance, and include the following measures:
 - (i) compensation for land and other lost assets paid in full prior to relocation;
 - (ii) temporary or short-term employment in construction activities at the resettlement or project construction sites; and
 - (iii) special assistance, appropriate to vulnerable groups such as women, IP/ minority communities, the elderly, and the disabled.
- 66. In addition to the above, the RP will provide the following short-term assistance for income and livelihood restoration with assistance from the implementing PIU:

1. Eligibility

67. Displaced persons will be eligible for assistance for loss of employment/workdays (in the case of wage earners) owing to dislocation and relocation. Assistance for lost income based on 3 months' minimum wage rates to permanently displaced vendors will be paid. For temporary disruption to income during the demolition and reconstruction of the partially affected commercial structure, the owners as well as the workers will receive one-time assistance for lost

¹⁹ Resettlement entitlements with respect to a particular eligibility category are the sum total of compensation and other forms of assistance provided to displaced persons in the respective eligibility category.

income for the actual period of disruption at income/ tax statement, minimum wage rates, or based on actual income (whichever is higher), verified through incomes of comparable businesses in the area.

2. Assistance to Re-establish Businesses

- 68. Commercial spaces will be allotted to vendors in project-sponsored market/ vendor relocation sites on rental basis to re-establish affected businesses. The rent for the relocation site shall be worked out by the PIU.
- 69. APs will be provided seven days advance notice, followed by a reminder one day before construction to ensure none or minimal disruption in livelihood. If required, they will be assisted to temporarily shift for continued economic activity; for example, they will be assisted to shift to the other side of the road where there is no construction and then assisted to shift back, post-construction. Special care will be taken to ensure that these temporarily affected small business enterprise owners will set up their business once again either in the same location or elsewhere of their own choice.
- 70. Ensuring there is no income or access loss during civil works is the responsibility of contractors. Consistent with the environmental management plan prepared for each subproject, contractors will ensure access is maintained by making sure that space is left for access between mounds of soil, walkways and metal sheets provided to maintain access across trenches for people and vehicles where required, increased workforce is available to finish work in areas with impacts on access, timing of works is such that it reduces disruption during business hours and periods of peak business activities e.g. festivals, phased construction schedule is followed and work undertaken on one segment at a time and one side of a road at a time.

3. Additional Assistance to Vulnerable Groups

71. The following categories of displaced persons have been identified as vulnerable groups in the project: female-headed, elderly-headed, and disabled-headed, as well as IP / minorities and below poverty line (BPL) households. In addition to the provisions in the entitlement matrix for compensation of loss of assets and livelihood, additional allowance equivalent to two months' income at minimum wages to each of these vulnerable groups households affected is included towards enabling improvement of their socioeconomic status. Vulnerable persons will be given priority in unskilled labor opportunities under the project. ID cards will verify vulnerability status, and the PIU will present the list of vulnerable persons to contractors.

4. Steps for Compensation of Temporary Affected Persons

- 72. Paying compensation to the temporarily APs will take the following steps:
 - **Step 1.** MDSC regional resettlement specialist is to conduct public awareness and information dissemination prior to construction works.
 - **Step 2.** MDSC regional resettlement specialist is to identify the alignments and sites in collaboration with contractor. Identify roads to be fully closed. Two types of disturbance anticipated from full closure of roads: (i) partial disturbance, where there is no vehicular access but pedestrian access is maintained, or (ii) full disturbance, where there is no

vehicular and no pedestrian access.

- **Step 3.** MDSC regional resettlement specialist will (a) conduct an income survey²⁰ of shops along sections of road identified for full closure, (b) update the RP (identifying income and potential loss based on actual income losses), and (c) send the updated RP to ADB for review and approval.
- **Step 4.** After ADB approval of the revised RP, the MDSC regional resettlement specialist will distribute identity cards with compensation amount to the APs.
- Step 5. Affected person can then collect payment at the office of PIU or at site.
- **Step 6.** PIU to issue a cheque to APs based on survey record and identity card prior to construction works (if feasible). All payments to be recorded for accounting purposes with signature of affected person to verify payment made. The project director is to closely monitor payments.

5. Steps for Mobile Vendors/Hawkers Assistance

- 73. Vendors requiring temporary shifting during construction period will be notified in advance and allowed to salvage all materials for temporary shifting to alternative location. They will be allowed to return to the original location after construction is declared complete. Vendor assistance will take the following steps:
 - **Step 1.** MDSC regional resettlement specialist will (i) identify impacted vendors based on detailed design and (ii) conduct survey of affected mobile vendors/ hawkers.
 - **Step 2.** PIU with assistance from MDSC regional resettlement specialist will notify mobile vendors/hawkers at least 1 week, and again 2 days in advance prior to commencement of civil works.
 - **Step 3.** PIU to identify alternative location nearby for affected mobile vendors/ hawkers to continue their business. MDSC regional resettlement specialist to inform mobile vendors/ hawkers of relocation site and schedule of civil works.
 - **Step 4.** Contractors, with close supervision of PIU and MDSC regional resettlement specialist, will provide assistance to mobile vendors/ hawkers in shifting to relocation site
 - **Step 5.** Contractors, with close supervision of PIU and MDSC regional resettlement specialist, will provide assistance to mobile vendors/ hawkers in shifting to original location after completion of civil works.

B. Relocation

- 74. The entitlement matrix (**Table 1**) provides for compensation at replacement cost, where feasible, to legal titleholders, non-titleholders, and to vulnerable households, if signified by the affected person. Materials, labor, transport, and other incidental costs related to replacement land (applicable to all parcels of replacement land, which totals the equivalent area of land acquired, if parcels of non-contiguous land are bought due to the unavailability of one contiguous parcel) are also payable to the affected person.
- 75. In accordance with ADB's SPS, should there be any physical displacement or resettlement, the existing social and cultural institutions of APs (resettled populations) and host

Compensation is based on lost income based on the tax record or, in its absence, comparable rates from registered businesses of the same type with tax records, or for shops not qualifying under these categories (hawkers, vendors, etc.), the option of using the actual income based on survey followed by a verification of the income data based on comparable incomes in the project area.

populations will be supported to the maximum extent possible. Resettled population will be economically and socially integrated into host communities so that adverse impacts on the latter are minimized. Concerns of APs and host communities will be understood through consultations and systematically recorded and addressed in the RP. In addition, benefits of the project will be extended to host communities to ensure integration; the RP will explain how integration with host populations will be achieved.

76. The project will ensure the relocated displaced persons will be fully consulted for their relocation options and will receive all the assistance as detailed in the entitlement matrix of this RF. No demolition of affected assets will be permitted before the relocation sites are ready for occupation. The PMU and PIUs will assist the relocation process and monitor the relocated displaced persons in their new relocation areas to ensure their livelihood condition will not be worse off.

VI. GRIEVANCE REDRESS MECHANISM

- 77. A project-specific three-tier GRM is designed to receive, evaluate, and facilitate the resolution of affected person's concerns, complaints, and grievances about the social and environmental performance at the level of the project. The GRM aims to provide a time-bound and transparent mechanism to voice and resolve social and environmental concerns linked to the project. The GRM has proved effective in the current project in addressing small IR issues, which comprise the bulk of complaints, immediately. Any unresolved complaints at field or pourashava level are brought to the PMU for resolution. Gender disaggregated data on complainants is also being generated.
- 78. **Common grievance redress mechanism.** A common GRM is set up for social, environmental, or any other grievances related to the project; the RPs and initial environmental examinations (IEEs) will follow the GRM described below, which is developed in consultation with key stakeholders. The GRM provides an accessible and trusted platform for receiving and facilitating resolution of APs' grievances related to the project. The multi-tier GRM for the project is outlined below, each tier having time-bound schedules and with responsible persons identified to address grievances and seek appropriate persons' advice at each stage, as required.
- 79. Pourashava-wide public awareness campaigns will ensure that awareness on grievance redress procedures is generated through the campaign. The PIU designated safeguard focal person and governance improvement and capacity development consultants (GICDC) will conduct pourashava-wide awareness campaigns to ensure that poor and vulnerable households are made aware of grievance redress procedures and entitlements, and will work with the PMU and MDSC to help ensure that their grievances are addressed.
- 80. Affected persons have the flexibility of conveying grievances/suggestions by dropping grievance redress/ suggestion forms in complaints/suggestion boxes that have already been installed by project pourashavas or through telephone hotlines at accessible locations, by email, by post, or by writing in a complaints register in pourashava offices. **Appendix 11** has the sample grievance registration form. Careful documentation of the name of the complainant, date of receipt of the complaint, address/contact details of the person, location of the problem area, and how the problem was resolved will be undertaken. The PMU safeguard officer will have the overall responsibility for timely grievance redressal on environmental and social safeguards issues and for registration of grievances, related disclosure, and communication with the aggrieved party through the PIU designated safeguard focal person.

- 81. **Grievance redress process.** In case of grievances that are immediate and urgent in the perception of the complainant, the contractor and MDSC on-site personnel will provide the most easily accessible or first level of contact for quick resolution of grievances. Contact phone numbers and names of the concerned PIU safeguard focal person and contractors, will be posted at all construction sites at visible locations. ²¹ The project grievance redress mechanism is shown in **Figure 2**.
 - a. **1**st **Level Grievance.** The phone number of the PIU office should be made available at the construction site signboards. The contractors and PIU safeguard focal person can immediately resolve on-site in consultation with each other, and will be required to do so within seven days of receipt of a complaint/grievance.
 - b. **2**nd **Level Grievance**. All grievances that cannot be redressed within seven days at field/ward level will be reviewed by the grievance redress cell (GRC) headed by Panel Mayor of the pourashava with support from PIU designated safeguard focal person and MDSC regional environment and resettlement specialists. GRC will attempt to resolve them within 15 days.²² The PIU designated safeguard focal person will be responsible to see through the process of redressal of each grievance.
 - c. **3rd Level Grievance.**The PIU designated safeguard focal person will refer any unresolved or major issues to the PMU safeguard officer and MDSC national environmental and resettlement specialists. The PMU in consultation with these officers/specialists will resolve them within 30 days.
- 82. Despite the project GRM, an aggrieved person shall have access to the country's legal system at any stage, and accessing the country's legal system can run parallel to accessing the GRM and is not dependent on the negative outcome of the GRM.
- 83. In the event that the established GRM is not in a position to resolve the issue, the affected person also can use the ADB Accountability Mechanism through directly contacting (in writing) the complaint receiving officer at ADB headquarters or the ADB Bangladesh Resident Mission. The complaint can be submitted in any of the official languages of ADB's Developing Member Countries. The ADB Accountability Mechanism information will be included in the project information document (PID) to be distributed to the affected communities, as part of the project GRM.
- 84. **Record keeping.** Records of all grievances received, including contact details of complainant, date the complaint was received, nature of grievance, agreed corrective actions and the date these were effected and final outcome will be kept by PIU. The number of grievances recorded and resolved and the outcomes will be displayed/ disclosed in the PMU office, pourashava office, and on the web, as well as reported in monitoring reports submitted to ADB on a semi-annual basis.

²¹ The GRC is already established at pourashava level and PMU level for the 30 pourashavas under the current project. The PMU-level GRC is therefore already in place for the five new pourashavas. The pourashava-level GRC will be set up in the five new pourashavas to be included under additional financing.

For example in Lalmonirhat pourashava, the GRC comprises panel mayor as Chairperson, and 1 councilor, the pourashava Executive Engineer, Secretary pourashava and pourashava administrative officer, as members. All pourashava-level GRCs shall have at least one-woman member/chairperson and AP representative or independent NGO as committee member. In addition, for project-related grievances, representatives of affected persons, community-based organizations (CBOs), and eminent citizens must be invited as observers in GRC meetings.

_

- 85. Periodic review and documentation of lessons learned. The PMU safeguard officer will periodically review the functioning of the GRM in each pourashava and record information on the effectiveness of the mechanism, especially on the project's ability to prevent and address grievances.
- 86. Costs. All costs involved in resolving the complaints (meetings, consultations, communication and reporting/ information dissemination) will be borne by the concerned PIU at pourashava-level; while costs related to escalated grievances will be met by the PMU. Cost estimates for grievance redress are included in resettlement cost estimates.

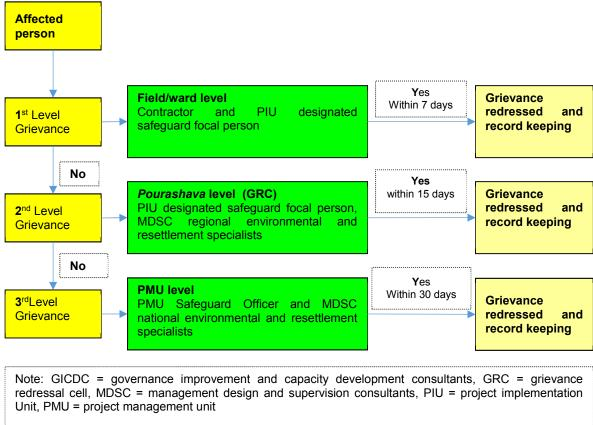


Figure 2: Project Grievance Redress Mechanism

VII. INSTITUTIONAL ARRANGEMENTS AND IMPLEMENTATION

A. Institutional Arrangement²³

87. Executing agencies. The LGED will be the executing agency for the project, and DPHE will be a co-executing agency for water supply and sanitation components.

²³ Safeguards Implementation Arrangement is shown in Figure 3 and Institutional Roles and Responsibilities for Safeguards Implementation are in Table 2.

- 88. **Project Management Unit.** A PMU has been established in LGED headed by a project director from LGED. The PMU is staffed by a safeguard (social and gender) officer to oversee safeguards implementation and monitoring of the overall project. The PMU is responsible for implementing and monitoring safeguards compliance activities, public relations activities, gender mainstreaming activities, and community participation activities. The PMU social safeguard officer receives assistance from the national resettlement specialist in the following areas:
 - (i) confirm and review final RPs and new RPs prepared by detailed design consultants and that new RPs are prepared in accordance with the RF and submit them to ADB for approval and disclosure;
 - (ii) confirm and review the draft DDR prepared by detailed design consultants for approval and disclosure prior to contract awards to confirm the absence of IR impacts in the proposed subproject components;
 - (ii) provide oversight on social safeguards aspects (avoidance and mitigation of impacts) of subprojects and ensure RPs are timely implemented by PIUs and contractors;
 - (iii) establish a system to monitor social safeguards of the project including monitoring the indicators set out in the monitoring plan of the RPs;
 - (iv) establish and implement the project GRM;
 - (v) facilitate and confirm overall compliance with project policy related to entitlements and compensation, as relevant;
 - (vi) supervise and provide guidance to the PIUs to properly carry out the social safeguards monitoring and assessments as per the RF;
 - (vii) review, monitor and evaluate the effectiveness with which the RPs are implemented, and recommend necessary corrective actions to be taken as necessary;
 - (viii) consolidate monthly social safeguards monitoring reports from PIUs and submit semi-annual safeguards monitoring reports to ADB;
 - (ix) ensure consultations with the affected people and timely disclosure of final RPs in locations and form accessible to the public;
 - (x) ensure the timely availability of compensation fund prior RPs implementation; and
 - (xi) address any grievances brought about through the GRM in a timely manner.
- 89. **Implementing agencies.** The participating pourashavas will be the implementing agencies, and will establish a PIU within the pourashava structure. The PIUs will (i) be responsible for land acquisition; (ii) take necessary action for obtaining right of ways (ROWs); (iii) plan, implement and monitor public relations activities, gender mainstreaming initiatives and community participation activities at pourashava level; (iv) disseminate information related to the project to the public and media; (v) ensure compliance with loan covenants concerning safeguards measures; and (vi) facilitate implementation of safeguards plans. The PIUs will each designate a safeguard focal person and will receive assistance from the assigned MDSC regional resettlement specialist in the following areas:
 - (i) facilitate and assist detailed design consultants and regional resettlement specialist for updating draft RPs and preparation of new safeguards documents (RPs, DDRs) for future subprojects;
 - (ii) disclose the updated/finalized safeguards documents to the APs;
 - (iii) implement final RPs and ensure timely payment of compensation and other assistance prior the dispossession of the affected assets or start of civil works;

- (iv) support the detailed design consultants in assessing and reviewing the land availability and ownership status of the proposed subproject areas;
- (v) conduct social safeguards monitoring during civil works and submit monthly report to PMU;
- (vi) conduct briefings on project GRM and safeguards policy principles to contractors' resettlement supervisors;
- (vii) take corrective actions when necessary to ensure avoidance/minimization of IR impacts;
- (viii) establish the GRC, disclose the project GRM to the affected communities and coordinate with other local government agencies for the preparation and implementation of the RP;
- (ix) ensure availability of required compensation fund for disbursement to the entitled persons before the starts of civil works; and
- (x) address any grievances brought about through the GRM in a timely manner.
- 90. **Project Management, Design and Supervision Consultants.** MDSC will be engaged to work closely with and advise the PMU and PIUs. The MDSC will have one national resettlement specialist and three regional resettlement specialist. The MDSC national resettlement specialist will, but not limited to:
 - (i) work under the general supervision and guidance of MDSC team leader and deputy team leader;
 - (ii) provide technical support to PMU and PIUs including review and update the RF and guidelines for specific types of the subprojects;
 - (iii) assist PMU in preparing terms of reference (TOR) for RP preparation, finalize RPs in accordance with the RF and submit to PMU for approval and submission to ADB:
 - (iv) coordinate all IR issues and ensure that all subprojects comply with safeguards requirements of ADB and Government of Bangladesh;
 - (v) train PIU officials regarding resettlement issues;
 - (vi) assist PMU in all activities related to preparation, screening and finalization of RPs including budget allocation, approval and internal monitoring, etc.;
 - (vii) perform any other task assigned by the MDSC team leader and deputy team leader and the project director;
 - (viii) prepare the draft semi-annual monitoring reports for review and submission to PMU and ADB: and
 - (ix) update, review and finalize the draft and new RPs prepared by the regional of the project for submission and approval to PMU and ADB.
- 91. The MDSC regional resettlement specialists will, but not limited to:
 - (i) work with PIU to update the RP during in detailed design stage;
 - (ii) update the draft RPs and prepare new RPs for subprojects in the subsequent phase with the guidance of national resettlement specialist;
 - (iii) assist PIU in screening and categorization of subprojects;
 - (iv) Assist PIU to prepare DDR for subproject that claims to have no IR impacts for submission to PMU for review, approval and disclosure;
 - (v) prepare PIDs for disclosure to stakeholders and APs;
 - (vi) conduct socioeconomic survey and census of 100% APs;
 - (vii) screen out vulnerable APs;
 - (viii) calculate compensation and entitlement as per RF;

- (ix) hold consultation on RPs and entitlement with APs, incorporate comments and suggestions to RPs, finalize RPs and submit to PMU;
- (x) train PIU official regarding resettlement issues and contractor's resettlement supervisor;
- (xi) assist the PIU safeguard focal person in the preparation of monthly safeguards monitoring report for submission to PMU safeguard officer; and
- (xii) perform any other task assigned by MDSC team leader, deputy team leader and national resettlement specialist, and the project director.
- 92. Independent third party will be engaged to monitor land and non-land donation and negotiate land acquisition. The three representatives will come from civil society members of the TLCC. Detailed TOR is given in **Appendix 3**.
- 93. **Civil works contracts and contractors.** The contractor will be required to designate a resettlement supervisor to (i) ensure compliance with RP and RF during civil works, and to (ii) carry out all mitigation and monitoring measures outlined in the EMP and their contract. Contractors will be required to repair/ rehabilitate damaged properties to pre-work condition or compensate properties which cannot repaired/ rehabilitated.
- 94. PMU will ensure that bidding and contract documents include specific provisions requiring contractors to comply with:
 - (i) all applicable labor laws and core labor standards on (a) prohibition of child labor as defined in national legislation for construction and maintenance activities, on (b) equal pay for equal work of equal value regardless of gender, ethnicity or caste, and on (c) elimination of forced labor; and
 - (ii) requirement to disseminate information on sexually transmitted diseases including HIV/AIDS to employees and local communities surrounding the project sites.

Figure 3: Safeguards Implementation Arrangement

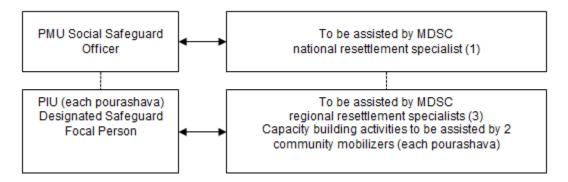


Table 2: Institutional Roles and Responsibilities for Safeguards Implementation

Activities	Agency Responsible		
1. Updating of RPs			
Update RP based on detailed design, field	PIU with assistance of MDSC regional resettlement		
inspections, consultations, census of affected	specialist (once detailed design is completed prior		
persons, entitlements and resettlement costs	to tender of bid documents)		
Review of updated safeguard documents and send	PMU with assistance of MDSC national		

Activities	Agency Responsible
to ADB for approval	resettlement specialist
Clearance and disclosure of updated safeguard	ADB
documents on website	
Disclosure of relevant information of updated	PMU (website, offices, and public places)
safeguard documents in language and form	PIUs (public places, affected persons,
understandable to APs	stakeholders, worksites)
2. Preparation of New RPs	
Based on detailed design prepare TOR including	MDSC design engineers (provide detailed design
checklists and forms (IR assessment checklist,	including maps, layouts, sites/ alignments, and
socioeconomic surveys, census forms, and other	other relevant information as may be required)
required documentation) for resettlement plan	MDSC national resettlement specialist (assist PMU
preparation.	in preparation of TOR for RP preparation)
	PMU safeguard officer (provide TOR for RP
	preparation)
Transect walks through identified alignments and	PIU and MDSC regional resettlement specialist
site visits as per detailed design to identify potential	
IR impacts, completion and submission of IR	
assessment checklist	
Review of IR assessment checklist, coordination	MDSC national resettlement specialist
with design engineers to avoid and minimize IR	
impacts, and design of detailed measurement	
surveys	
Socioeconomic survey and full census of affected	PIU and MDSC regional resettlement specialist
persons and inventory of affected assets (including	
strip maps). Appendix 9 provides a template for	
inventory of losses.	
Conduct meetings, consultations, and FGDs	PIU and MDSC regional resettlement specialist
Computation of entitlements	PIU and MDSC regional resettlement specialist
Finalization of entitlements and rehabilitation	PIU and MDSC regional resettlement specialist
packages for all affected persons	PMU and MDSC national resettlement specialist
	(provide support)
Preparation of resettlement plan	PIU and MDSC regional resettlement specialist
Review of resettlement plan and send to ADB for	PMU with assistance of MDSC national
approval	resettlement specialist
Clearance and disclosure of resettlement plan on	ADB
website	
Disclosure of relevant information of resettlement	PMU (website, offices, and public places)
plan in language and form understandable to	PIUs (public places, APs, stakeholders, worksites)
affected persons	GICDC may be requested to assist in information
	dissemination at pourashava level
3. RP Implementation and Other Recurring	
Activities	DILL and MDCC realization of the control of the con
Delivery of entitlements	PIU and MDSC regional resettlement specialist
	PMU and MDSC national resettlement specialist
Insulance at all an attended and an insulant an insulant and a	(close supervision)
Implementation of mitigation and rehabilitation	PIU and MDSC regional resettlement specialist
measures	PMU and MDSC national resettlement specialist
Open Matter will affect to	(close supervision)
Consultations with affected persons during	PIU and MDSC regional resettlement specialist
construction and/or rehabilitation activities	Contractors
Grievance redressal (see section on GRM)	1st level–WLCC, PIU, MDSC regional resettlement
	specialist, and contractors
	2 nd level–TLCC, PIU and MDSC regional
	resettlement specialist

Activities	Agency Responsible	
	3rd level–PMU and MDSC national resettlement	
	specialist	
	4 th level–Project Steering Committee	
Preparation and submission of monthly monitoring	PIU and MDSC regional resettlement specialist	
report		
Preparation and submission of semi-annual	PMU and MDSC national resettlement specialist	
monitoring report to ADB. Appendix 12 provides a		
template for semi-annual social monitoring report.		
Clearance and disclosure of semi-annual	ADB	
monitoring report on website		
Disclosure of semi-annual monitoring report	PMU (website, offices, and public places)	
	PIUs (public places, APs, stakeholders, worksites)	
Assist PIU/ DSC to prepare DDR for subprojects	PIUs safeguard person	
with no involuntary resettlement impacts	MSDC/ DSCs safeguard specialist	
Capacity Building	MDSC national resettlement specialist	
Induction course to contractors prior to mobilization	PMU and MDSC national resettlement specialist	
of workers	PIU and MDSC regional resettlement specialist	

B. Capacity Building

- 95. MDSC national resettlement specialist will be responsible for development of a training program based on a capacity assessment of target participants (PMU, PIUs, contractor/s, and other stakeholders). The training program will aim to build capabilities on resettlement policy, planning, mitigation measures and safeguards. Typical modules include (i) sensitization to social safeguards, gender and vulnerability issues; (ii) introduction to social safeguards policy, planning and implementation issues, monitoring methods and tools; (iii) review of RP; and (iv) monitoring and reporting on RP implementation. The suggested outline of the training program is presented in **Table 3**.
- 96. PMU, PIUs, and MDSC will also organize an induction course for contractors preparing them on RP implementation including ADB policy, GRM, and social safeguards monitoring requirements and mitigation measures. This will be conducted prior to mobilization of workers to construction sites.
- 97. The GICDC will support PMU and PIUs in implementing urban governance improvement action plan (UGIAP). GICDC will provide capacity development, community mobilization and other facilitation services. There will be one regional coordinators at each regional office²⁴ and two community mobilizers in each project pourashava:
 - (i) Regional coordinators will assist pourashavas and the local capacity development experts in the activities related to community participation and inclusive developments; and
 - (ii) local capacity development experts will be posted at the pourashava and will (a) have to work maintaining close liaison with the mayor, councilors, pourashava staffs and communities, (b) provide assistance and support to PIU regarding planning and implementation of community and participation plan, equity and inclusiveness of women and urban poor.

_

²⁴ There will be 4 GICDC regional offices.

Table 3: Indicative Capacity Building and Training Program

Description	Contents	Schedule	Participants
Program 1 Orientation Workshop	Module 1 Orientation on ADB SPS and applicable Government of Bangladesh laws and policies Module 2 Identification and assessment of environmental and social impacts Avoidance and mitigation measures EE and resettlement plan preparation Incorporation of EMPs and social safeguards into bid documents and contracts Implementation of EMPs and	Schedule 1 day for Module 1 At least 2 days for Module 2 (1 day for lectures and 1 hands-on)	Participants LGED and DPHE officials involved in project implementation PIUs
Program 2 Induction Course for Contractors and Supervisory staff	RPs - Monitoring requirements - Environmental and social issues during construction - Applicable environmental laws - Applicable labor laws - EMP requirements as per IEE and contracts - Avoidance of impacts and implementation of mitigation measures - Monitoring and reporting requirements - Grievance redressal	1 day	PIUs Contractors
Program 3 Experiences and Best Practices Sharing	Experiences on safeguards implementation - Issues and Challenges - Best practices followed - Way forward	Towards end of Phase 1 implementation Towards end of Phase 2 implementation Additional sessions to be determined during UGIIP-3 implementation stage	PMU PIUs MDSC GICDC Contractors Other government agencies involved in the project implementation (example Department of Environment)

ADB = Asian Development Bank, EMP = environmental management plan, GICDC = governance improvement and capacity development consultants, PIU = project implementation unit, PMU = project management unit.

Note: The above sessions will cover both environmental and social safeguards. Costs are included in MDSC costs.

VIII. BUDGET AND FINANCING

98. Where IR will be unavoidable, detailed budget estimates for each subproject will be prepared and included in the RP. The budget shall include: (i) detailed costs of land acquisition

- (i.e. compensation of all affected assets, and if applicable, relocation and transitional allowance), as well as (ii) livelihood and income restoration (this includes compensation of current and future loss of income); (iii) administrative costs; (iv) monitoring cost; (v) GRM establishment; (vi) source of funding; and (vii) the flow of funds and contingency arrangements.
- 99. All land acquisition, compensation, relocation and rehabilitation, administrative, monitoring, and consultant costs as well as income and livelihood restoration costs will be borne by the government, which will ensure timely disbursement of funds to the district commissioner's office for land acquisition and PIU for disbursement of resettlement assistances.

IX. MONITORING AND REPORTING

A. Internal Monitoring

- 100. The project director will carry out internal monitoring through the PMU and PIUs with the support of the MDSC. Internal monitoring will comprise monitoring the process indicators and the output indicators. The internal monitoring mechanism is as follows:
 - (i) PIUs with assistance of MDSC regional resettlement specialists will monitor RP implementation in respective pourashavas and will submit monthly progress reports to PMU:
 - (ii) PMU with assistance of MDSC national resettlement specialist will develop progress and performance monitoring software to get monitoring output on a regular basis;
 - (iii) an information system containing the database on resettlement planning and implementation will be established and updated periodically by PMU and MDSC national resettlement specialist. The database will include but not limited negotiated settlements, land donations, land acquisition, socioeconomic data, census results, inventory of affected assets, compensations/ benefits payments, etc.; and
 - (iv) PMU and PIUs will monitor progress and evaluate intended outcomes of RP implementation.
- 101. The internal monitoring by PMU and PIUs will include: (i) administrative monitoring to ensure that all compensation as per RP is paid, implementation is on schedule, and problems/ grievances are dealt with on a timely basis; (ii) socioeconomic monitoring during and after the relocation process to ensure that people are settled and are better off at the new locations; and (iii) overall monitoring as to whether recovery has taken place successfully and on time.
- 102. The indicators for achievement of objectives during RP implementation include (i) process indicators, indicating project inputs, expenditure, staff deployment, etc.; and (ii) output indicators, indicating displaced persons compensated, number of displaced persons provided with skills training, etc.
- 103. Monitoring and evaluation of RP implementation will be taken up at all stages of the project. Some of the key indicators at different stages of RP implementation are as follows:

1. Preparatory Stage

- (i) baseline survey, including 100% in-depth baseline and needs assessment study of displaced persons;
- (ii) established inventory of losses, including private assets, government land

- and buildings, and common property resources impacted;
- (iii) consultations with displaced persons, stakeholders;
- (iv) identification of entitlements for displaced persons;
- (v) collection of gender disaggregated data and preferences of women;
- (vi) identification of resettlement sites and finalization in consultation with displaced persons;
- (vii) identification of locations for temporary relocation, especially for mobile vendors and hawkers:
- (viii) interactions with government agencies, including the deputy commissioner office, union parishads;
- (ix) preparation/updating of RP based on changes in project design;
- (x) information dissemination and disclosure of final RP, after approval from ADB:
- (xi)\ institutional capacity assessment and staffing of PIUs;
- (xii) implementation schedule and items of expenditure; and
- (xiii) operating the GRMs in the project.

2. Resettlement Plan Implementation Stage

- (i) payment of compensation;
- (ii) delivery of entitlement;
- (iii) grievance redressing;
- (iv) preparation of resettlement site, including civic amenities (water, sanitation, drainage, paved streets, electricity supply);
- (v) consultations with the displaced persons and facilitating grievance redressal;
- (vi) relocation of businesses and residential squatters;
- (vii) payment of resettlement benefits;
- (viii) income and livelihood restoration assistance, including training and capacity building;
- (ix) support towards initiation of income generation activities; and
- (x) restoration of public utilities and common property resources impacted in the project.

3. Resettlement Plan Evaluation Stage

(i) once displaced persons have settled down at the new sites, the focus of monitoring shifts to issues of economic recovery programs, including whether the displaced persons have been benefitted by the income generating schemes, whether they have established their businesses at the new location, impact of the RP entitlements and schemes on living standards, and the sustainability of the new livelihood patterns.

4. Construction Stage

- (i) monitoring during the construction stage shall ensure ongoing monitoring of displaced persons and resettlement activities, and
- (ii) other focus will be on labor issues, including child labor, equal opportunities for men and women, and priority of displaced persons in the project construction activities, apart from implementation of all statutory provisions on labor, including workers' health, welfare, sanitation, and safe working conditions.

B. External Monitoring

- 104. ADB requires that the borrower retain qualified and experienced external experts to verify monitoring information for projects with significant impacts and risks IR impacts on single subproject is considered significant (category A); or accumulated IR impacts in subprojects towns of subsequent phase is meeting category A project (more than 200 affected persons will be relocated/ physically displaced or loss more than 10% of their income generating assets).
- 105. An external resettlement monitoring expert will be engaged by the PMU to undertake resettlement monitoring and evaluation during RP implementation. The key responsibilities of the external monitor shall include the following: (i) verifying resettlement monitoring information for the project, (ii) monitoring the resettlement safeguard compliance issues in RP implementation, and (iii) assessing the overall implementation approach, process, and outcome of the RP, and providing inputs to the PMU for taking corrective actions to resolve any issues. Suggested TOR for the external monitoring expert is attached as **Appendix 12**.

C. Reporting

- 106. The PIUs will submit monthly progress reports to PMU. The PMU will review and send semi-annual monitoring reports to ADB for review and disclosure during the project implementation period. The suggested outline for semi-annual monitoring report is attached as **Appendix 13** and will contain: (i) accomplishment to date, (ii) objectives attained and not attained during the period, (iii) problems encountered, (iv) suggested options for corrective measures, (v) GRM status, (vi) RP progress, and (vii) unanticipated IR impacts.
- 107. LGED and DPHE will document monitoring results, identify the necessary corrective actions, reflect them in a corrective action plan, and for each quarter, will study the compliance with the action plan developed in the previous quarter. Compliance with loan covenants will be screened by ADB.
- 108. ADB will review project performance against the commitments as agreed in the legal documents. The extent of ADB's monitoring and supervision activities will be commensurate with the project's risks and impacts. Monitoring and supervising of social safeguards will be integrated into the project performance management system. ADB will monitor the project on an ongoing basis until a project completion report is issued. ADB will carry out the following monitoring actions to supervise project implementation:
 - (i) conduct periodic site visits for projects with adverse environmental or social impacts;
 - (ii) conduct supervision missions with detailed review by ADB's safeguard specialists/ officers or consultants for projects with significant adverse social impacts:
 - (iii) review the periodic monitoring reports submitted by PMU to ensure that adverse impacts and risks are mitigated, as planned and as agreed with ADB;
 - (iv) work with PMU to rectify to the extent possible any failures to comply with their safeguard commitments, as covenanted in the legal agreements, and exercise remedies to re-establish compliance as appropriate; and
 - (v) prepare a project completion report that assesses whether the objective and desired outcomes of the safeguard plans have been achieved, taking into account the baseline conditions and the results of monitoring.

APPENDIX 1: COMPLETE LIST OF UGIIP-3 POURASHAVAS

Table A1.1: Current Project

1	Chapai Nawabganj	16	Rangamati				
2	Kishorgonj	17	Ishwardi				
3	Habiganj	18	Bera				
4	Moulvibazar	19	Meherpur				
5	Netrokona	20	Nabinagar				
6	Laxmipur	21	Lalmonirhat				
7	Naogaon	22	Panchagarh				
8	Shahazadpur	23	Bandarban				
9	Sherpur	24	Khagrachari				
10	Rajbari	25	Jessore				
11	Magura	26	Benapole				
12	Joypurhat	27	Nilphalmari				
13	Muktagacha	28	Chuadanga				
14	Laksham	29	Kotalipara				
15	Chatak	30	Charghat				

Table A1.2: Towns to be included under Additional Financing

1	Cox's Bazar	4	Kushtia
2	Faridpur	5	Mymensingh
3	Gopalgani		

APPENDIX 2: REPORT ON RAPID REVIEW OF UGIIP-2 AND UGIIP-3 (CURRENT PROJECT) SOCIAL SAFEGUARDS IMPLEMENTATION

A. UGIIP-2 Social Safeguards Implementation

- 1. Highlight of the rapid review (complete report included in PPTA Final Report) of UGIIP-2 Social Safeguards Implementation include:
 - i. No Category-A subproject considered in UGIIP-2;
 - ii. IR impacts are generally due to demolition/removal of structures encroaching ROWs, cutting of trees, and temporary livelihood impacts;
 - iii. Short Resettlement Plans (SRPs) were prepared as per ARIPO and ADB Involuntary Resettlement Policy, 1995 (pre-SPS, 2009) for category-B IR impacts;
 - iv. subprojects that were considered category C and those that involved land/nonland donations and voluntary resettlement were not required to have SRPs but were monitored closely by PMU;
 - v. no independent third party involved in any of land/non-land donations, voluntary resettlement, and negotiated land acquisition;
 - vi. information on formal establishment of Grievance Redressal Committee at each participating *pourashava* is not available;
 - vii. need for logistical and administrative support for social safeguard team to conduct subproject social assessment prior to final design, census of affected persons and consultations prior to commencement of civil works; and regular monitoring including consultations during civil works; and
 - viii. need to further improve information dissemination about the project and disclosure of relevant information to affected persons.
- 2. The lessons learned from UGIIP-2 safeguards implementation include:
 - as local community and stakeholders acceptance of the project is high, willingness to donate land/non-land assets for the project is generally expected in UGIIP-3 participating pourashavas—as per ADB SPS, 2009 Appendix 2 para 25 these does not trigger the policy requirements; however an independent third party should be engaged to supervise and validate these procedures;
 - ii. participating pourashavas may opt to consider negotiated land acquisition/willing seller willing buyer approach to fulfil land requirements of the subprojects UGIIP-3 RF should include a clear procedures on negotiated land acquisition and donation of land and/or non-land assets;
 - iii. screening and categorization of proposed subprojects should be conducted as part of subproject approval by PMU to ensure mitigation measures and costs due to IR impacts rehabilitation and compensation will be included in the cost estimates:
 - iv. participating pourashavas should provide written confirmation of establishment of GRC including composition of members; and
 - v. disclosure of project-related information in form and language understandable to local community and affected persons.

B. UGIIP-3 (current project) Social Safeguards Implementation

- 3. A rapid review of social safeguard implementation and compliance under the current UGIIP-3 was conducted. The rapid review revealed that the GRM has proved accessible to people and was effective in immediately addressing small IR issues, which comprised the bulk of complaints. Social safeguard monitoring reports were regularly prepared and submitted to ADB.
- 4. Lessons learned from current UGIIP-3 social safeguards implementation include:
 - (i) An effective GRM provides an accessible forum for the public smoothens the process of project implementation.
 - (ii) Project GRM and overall safeguard implementation and compliance should be further strengthened through regular training/briefing on safeguards to all PIUs, pourashava staff and contractors' personnel to ensure their understanding on safeguard policy and requirements.
 - (iii) Safeguards capacity building should focus on: (a) introduction and sensitization on ADB SPS on IR and indigenous peoples policies and requirements, the RF and safeguard-related loan covenants, (b) review, updating and preparation of Resettlement Plans upon completion of detailed design, (c) social safeguard monitoring and reporting requirements, and (d) project GRM.

APPENDIX 3: TERMS OF REFERENCE OF INDEPENDENT EXTERNAL PARTY

- 1. As per ADP SPS, 2009 Appendix 2 para 25, an independent external party will be engaged to document the negotiation and resettlement process.
- 2. The indicative TOR are as follows:
 - i. the independent third party will be composed of three members;
 - ii. they should be members of the TLCC and representing civil society;
 - iii. the independent third party should be composed of at least one female member;
 - iv. for land and non-land donations, the party will review the process by checking the criteria as specified in Appendix 4 and form signed between the land/ non-land owner and pourashava, and keep a record of the consultation;
 - v. for negotiated land acquisition and negotiated resettlement, the party will review the process by checking the criteria as specified in Appendix 5 and form signed between the land owner and pourashava, and keep a record of the consultation;
 - vi. the party will keep records of meetings, prepare minutes of meetings, and be prepared to submit these if required. The minutes of all the meetings will be recorded for transparency, and will be sent along with a note on negotiated land price to the PMU; and
 - vii. the independent third party should ensure balanced information is provided to both parties on the value of the affected land and assets. An agreement stating intent to sell/purchase will be entered into by pourashava and landowner.

APPENDIX 4: VOLUNTARY LAND DONATION

A. Criteria for Voluntary Land and/or Non Land Donations

- 1. Voluntary donation of land by beneficiary households is acceptable where:
 - (i) the impacts from the donation activity are marginal (based on percentage of loss and minimum size of remaining assets) and the donor's understand the value of the donated assets;
 - (ii) impacts do not result in physical displacement of households or cause significant loss of household's incomes and livelihood;
 - (iii) the households making voluntary donations are direct beneficiary of the project;
 - (iv) land thus donated is free from any dispute on ownership, free from any informal or formal land users; or any other encumbrances;
 - (v) consultations with the affected households is conducted in a free and transparent manner:
 - (vi) land transactions are supported by transfer of titles;
 - (vii) proper documentation of consultation meetings, grievances and actions taken to address such grievances is maintained; and
 - (viii) Donor families are not categorized as poor or vulnerable families.

B. Steps to be to be followed and measures to be taken by the participating pourashavas for voluntary land donation according to ADB SPS, 2009:

- (i) **Step 1:** The land requirement will be explained by the executing and implementing agencies to the interested donor/s. ADB SPS, 2009 Safeguard Requirements 2: IR will also be explained to the interested donor/s. An independent third party (such as an NGO or legal authority will be engaged who will confirm and assess that the donated land/s will not bring any significant impact/ impoverishment to the donor/s and/or displace tenants.
- (ii) **Step 2:** The pourashava will initiate formalization of land donation by issuing one letter to the interested donor(s) with details of public purpose for which land is required. The donor(s) will then reciprocate by responding to the intent of donation for the said specific purpose. Then the pourashava will take necessary legal steps to formalizing the donation of land.
- (iii) **Step 3:** The Deed of Gift/Donation will be registered in the name of the pourashava and all necessary fees, stamp duties will be borne by the pourashava. Henceforth the land ownership will be transferred to the pourashava and the land record will be revised/ amended with Record of Rights showing the changed ownership.

C.	Sample Vo	oluntary Donatio	n of Land Agreeme	ent (can be m	odified as re	elevant)
----	-----------	------------------	-------------------	---------------	---------------	----------

The following agreement h		•		
(the owner) and	•		•	
1. That the land with eastern side by, southern side by	western side by	-		

That the Owner testifies that the land/structure is free of squatters or encroachers and subject to any other claims.				
this nefit				
sset d be				
cept				
e all				
this				
re				

APPENDIX 5: NEGOTIATED LAND ACQUISITION OR NEGOTIATED SETTLEMENT

A. Steps to be to be followed and measures to be taken by the participating pourashavas for negotiated settlement according to ADB SPS, 2009:

- (i) **Step 1:** Pourashava will start identifying required land portions for proposed infrastructure, preferably a suitable government-owned plot. If such land is not available, identification of private land owned by individuals, families, or organizations willing to sell that piece of land will be carried out, and preliminary negotiation started with the legal titleholders. Pourashava will also search for the land title, if there are any legal or other critical issues involved (such as, jointly owned land, land under legal dispute, etc.).
- (ii) **Step 2:** If legal title is clear, a detailed measurement survey of the land parcel proposed for negotiation will be conducted by government surveyor, supervised by pourashava engineer, and monitored by the project management unit (PMU), or, local staff of LGED, in the event that the PMU is not yet set up. The survey will cover detailed measurement of the land parcel and inventory and status/condition of all other assets on the land e.g. trees, irrigation infrastructure etc.
- (iii) **Step 3:** The valuation committee will arrive at the current value of the land and structures or assets, if any based on the market price. This process helps define the amount that can be offered to the landowner.
- (iv) **Step 4:** Negotiated settlement process will start between the willing landowners and other partners (in case of joint ownership) and the pourashava to arrive at a consensus. During negotiation, the requirements, the purpose for which the land is sought, provisions under Government of Bangladesh policy (ARIPO) and ADB policy will be explained to the landowner. Prior to the negotiation meeting, pourashava will engage an independent third party in consultation with the concerned district commissioner. The independent third party will keep records of meetings, prepare minutes of meetings, and be prepared to submit these if required. The minutes of all the meetings will be recorded for transparency, and will be sent along with a note on negotiated land price to the PMU. The independent third party should ensure balanced information is provided to both parties on the value of the affected land and assets. An agreement stating intent to sell/purchase will be entered into by pourashava and landowner.
- (v) Step 5: If negotiated price for sale of land is not accepted by the land owner(s) or fails to lead to an agreement within 2 months from date of initiation of negotiation, the pourashava will seek at least two alternative plot(s) of land and follow the steps/ process described above. In the event that negotiations for these fail in the subsequent 2 months as well, pourashava will adopt the involuntary land acquisition approach/ route, which will require resettlement plan preparation/ updation.

B. Sample Negotiated Settlement Agreement

0 0	n made on , resident of	•		
	 (the rec			
	ate nois	•	-	

southern side by						
	That the owner holds the transferable rights of land(area in sqm), with plot at the above location (include a copy of the certified map, if available).					
3. That the Owner testifies that the land/s not subject to any other claims.	· ·					
` '	3.1 That the owner(s) agree to sell above assets for the negotiated price in accordance with the attached schedule.					
3.2 That the project owners agree assets within two weeks from the confidence of assets/ PMU.	e to pay the agreed price for the date of getting approval for the					
In case of any delay in paym become null and void and the recipie assets.	nent within the stipulated time, the nt will no longer have any claim					
4. That the recipient shall construct a possible precautions to avoid damage to adja	•	and take all				
5. That the provisions of this agreement deed.	will come into force from the dat	e of signing of this				
Name and Signature of the Owner S	Signature of subproject proponen					
Witnesses:						
1						
2(Signature, name and address)						
Schedule of Assets and Price/Compensati	on in the Case of Negotiated S	ettlement				
Summary of Affected Units/Item	Units to be Purchased	Agreed Price				
Land - agricultural, residential, etc. (sqm) House/structure to be Demolished (unit/sqm)						
Description of structures (type of material etc.)		Not applicable				
4. Trees or crops affected		1 tot applicable				
Other fixed assets affected (well, electric metestructures)	er, other					
(signature of owner)	(signature of subproject pr	oponent)				
(signature of village head)	(signature of NGO/CBO re	epresentative)				
Include record of any complaint raised by the Attach map of the area showing location of af						

APPENDIX 6: COMPARISON BETWEEN GOVERNMENT OF BANGLADESH LAWS AND ADB SAFEGUARD POLICIES ON LAND ACQUISITION AND RESETTLEMENT

	ADB SPS, 2009 Policy Principle	ARIPO, 1982 and amendments	Gap/s between ARIPO and ADB SPS	Action taken to Bridge the Gap/s
1	Involuntary resettlement should be avoided wherever possible.	Not defined in the ARIPO	ARIPO does not meet ADB SPS policy principle.	Like with other donor- funded projects in Bangladesh the approach of avoiding involuntary resettlement has already been considered during project preparation. This will be further practiced during design and implementation.
2	Minimize involuntary resettlement by exploring project and design alternatives	Not so clearly defined in the ARIPO-Sections 3 and 18 exempt the acquisition of property used by the public for religious worship, public or educational institutions, graveyards, and cremation grounds.	Minimization of involuntary resettlement not defined in ARIPO	Resettlement plans (RPs) will clearly define procedures on how to minimize the involuntary resettlement (through proper alternate engineering design and adequate consultation with stakeholders).
3	Conducting census of displaced persons and resettlement planning	ARIPO spells out that upon approval of the request for land by the office of the deputy commissioner, its own staff will conduct the physical inventory of assets and properties found on the land. The inventory form consists of the name of person, area of land, the list of assets affected, and the materials used in the construction of the house. The cut-off date is the date of publication of notice that land is subject to acquisition, and that any alteration or improvement thereon will not be considered for compensation.	ARIPO does not specify requirements for conduct of census survey. It only reflects the inventory of losses (IOL), which is more in physical terms and only includes the names of the owners, etc. ADB SPS spells out a detailed census through household surveys of displaced persons in order to assess the vulnerability and other entitlements.	RPs will be prepared based on the data collected through socioeconomic survey, 100% census of affected persons (APs), and inventory of losses. The end of the census will be considered the cut-off date, and APs listed before the cut-off date will be eligible for assistance.
4	Carry out meaningful	Section 3 provides that whenever it appears to	ARIPO does not directly meet ADB	This RF (i) identifies project stakeholders;

	consultation ²⁵ with displaced persons and ensure their participation in planning, implementation, and monitoring of resettlement plans.	the deputy commissioner that any property is needed or is likely to be needed for any public purpose or in the public interest, he will publish a notice at convenient places on or near the property in the prescribed form and manner, stating that the property is proposed for acquisition.	SPS policy principle. ARIPO establishes an indirect form of public consultation. However, it does not provide for public meetings and project disclosure, so stakeholders are not informed about the purpose of land acquisition, its proposed use, or compensation, entitlements, or special assistance measures.	(ii) outlines the mechanisms that will be adopted for conducting meaningful consultation with APs and for enabling their informed participation in preparing, implementing, and monitoring RPs; and (ii) describes disclosure arrangements, such as information to be disseminated and method of dissemination.
5	Establish grievance redress mechanism (GRM)	Section 4 allows the occupant of the land to raise objections in writing. These should be filed with the deputy commissioner within 15 days after the publication. The deputy commissioner will then hear the complaints and prepare a report and record of proceedings within 30 days following expiry of the 15-day period given to APs to file their objections.	ARIPO provision is consistent with ADB SPS policy principle on GRM.	This RF incorporates ARIPO into the measures to establish GRM at pourashava level and outlines the composition, areas of jurisdiction, consultation arrangements, record keeping, and information dissemination methods of the mechanism.
6	Improve or at least restore the livelihoods of all displaced persons.	ARIPO only deals with compensation for loss of land, structures, buildings, crops and trees, etc. for the legal titleholders. ARIPO does not cover loss of property and/or, livelihood of non-titleholders.	ARIPO provision does not meet ADB SPS policy principle to include all displaced people.	This RF specifies an entitlement matrix to improve, or at least restore, the livelihoods of all displaced persons.

²⁵ A process that (i) begins early in the project preparation stage and is carried out on an ongoing basis throughout the project cycle; (ii) provides timely disclosure of relevant and adequate information that is understandable and readily accessible to affected people; (iii) is undertaken in an atmosphere free of intimidation or coercion; (iv) is gender inclusive and responsive, and tailored to the needs of disadvantaged and vulnerable groups; and (v) enables the incorporation of all relevant views of affected people and other stakeholders into decision making, such as project design, mitigation measures, the sharing of development benefits and opportunities, and implementation issues.

7	Land-based resettlement strategy	The ARIPO does not address these issues.	ARIPO does not meet ADB SPS policy principle.	Though this option may be a difficult proposition, given the lack of government land and the difficulties associated with the acquisition of private lands, this RF proposes (i) land-forland compensation as priority, if feasible; and/or (ii) attempt will be made to find alternate land for the loss of land, in case it is available and if it is feasible, looking at the concurrence of host community and land value.
8	All compensation should be based on the principle of replacement cost.	ARIPO states that the deputy commissioner determines the amount of compensation by considering: (i) the market value of the property based on the average value during the 12 months preceding the publication of notice of acquisition; (ii) the damage to standing crops and trees; (iii) damage by severing such property from the other properties of the person occupying the land; (iv) adverse effects on other properties, immovable or movable, and/or earnings; and (v) the cost of change of place of residence or place of business. The deputy commissioner also awards a sum of 50% on the market value of the property to be acquired.	ARIPO is largely consistent with ADB SPS policy principle. However, there are differences in the valuation of land and prices of affected assets, where ADB prescribes the use of current market rates/replacement cost in the project area. ARIPO does not ensure replacement cost or restoration of pre-project incomes of the affected persons.	This resettlement framework addresses all these issues, and spells out a mechanism to fix the replacement cost by having an independent evaluator (committee) who will be responsible for deciding the replacement costs.

9	Provide relocation assistance ¹ to displaced persons.	ARIPO does not mention relocation assistance to APs	ARIPO does not meet ADB SPS policy principle.	This resettlement framework provides for the eligibility and entitlement for relocation of APs, in the form of (i) relocation assistance which includes shifting allowances, (ii) right to salvage materials, and (iii) additional transitional assistance for loss of business and employment.
10	Ensure that displaced persons without titles to land or any recognizable legal rights to land are eligible for resettlement assistance and compensation for loss of non-land assets.	ARIPO does not have this provision. ARIPO only takes into consideration the legal titleholders and ignores the non-titleholders.	ARIPO does not meet ADB SPS policy principle. This is a major drawback of the national law/policy compared to that of ADB.	This resettlement framework ensures compensation and assistance to all APs, whether physically displaced or economically displaced, irrespective of their legal status.
11	Disclose the resettlement plan, including documentation of the consultation in an accessible place and a form and language understandable to affected persons and other stakeholders.	ARIPO only specifies initial notification for the acquisition of a particular property. Resettlement plan is not required.	ARIPO does not meet ADB SPS policy principle.	This resettlement framework ensures that RPs and necessary eligibility and entitlement will be disclosed to APs in a form and language understandable to them. This resettlement framework and RPs will be posted in relevant project locations (LGED, DPHE and pourashava offices), and disclosed in LGED and ADB websites.
12	Conceive and execute involuntary resettlement as part of a	ARIPO has a provision to include all the costs related to land acquisition and compensation of legal property and	ARIPO partially meets ADB SPS policy principle, as it only deals with costs pertaining to land	This resettlement framework provides eligibility to both titleholders and non-titleholders. The

Support provided to persons who are physically displaced by a project. Relocation assistance may include transportation, food, shelter, and social services that are provided to the displaced persons during their relocation. It may also include cash allowances that compensate displaced persons for the inconvenience associated with resettlement and defray the expenses of a transition to a new locale, such as moving expenses and lost work days.

	development project or program. Include the full costs of resettlement in the presentation of project's costs and benefits.	assets. However, it does not take into account the cost related to other assistance and involuntary resettlement.	acquisition.	entitlement matrix specifies compensation and various kinds of assistances as part of the resettlement packages, and the entire cost will be part of the project cost.
13	Pay compensation and provide other resettlement entitlements before physical or economic displacement.	ARIPO has a provision that all the compensation will be paid prior to possession of the acquired land.	ARIPO meets ADB SPS policy principle	This resettlement framework incorporates ARIPO provisions in income restoration and rehabilitation.
14	Monitor and assess resettlement outcomes, and their impacts on the standards of living of displaced persons.	This is not clearly defined in the ARIPO.	ARIPO does not meet ADB SPS policy principle.	This resettlement framework specifies (i) mechanisms for internal and external monitoring and evaluation of resettlement; and (ii) provides monitoring indicators for internal monitoring and external monitoring.

В.

APPENDIX 7: INVOLUNTARY RESETTLEMENT IMPACTS ASSESSMENT CHECKLIST

Note: This is an expanded checklist based on ADB IR Impact Assessment Checklist. The modifications are indented to facilitate quick IR assessment by PIUs of a proposed subproject. The checklist may be modified as deemed necessary during project implementation

A. Introduction

Each subproject/component needs to be screened for any involuntary resettlement impacts which will occur or have already occurred. This screening determines the necessary action to be taken by the project team/design consultants.

Information on proposed scheme/ subproject:

a. District/administrative name:								
b. Location:c. Proposed scheme considered in								
roads street lighting market water supply community center/auditorium bus and truck terminals river ghats (toilets, septage management, etc.) Others (please specify)								
C. Screening Questions for Invol	luntar	y Res	ettlement Not	•				
Involuntary Resettlement Impacts	Yes	No	Known	Remarks				
Will the project include any physical construction work?								
Does the proposed activity include upgrading or rehabilitation of existing physical facilities?								
A. Land (not applicable for public ROWs)				<u> </u>				
Ownership of land known?				(if yes, check appropriate) government private trust/community traditional (IPs/tribal) Others (specify)				
2. Land purchase/acquisition (answer required e	even for	land d	onation and/					
a. permanent (owner/s required to transfer ownership/rights to pourashava)				(if yes, provide purpose)				
b. temporary (owner/s retain rights/ownership)				(if yes, provide purpose)				
c. not required 3. Current usage of the land known?				(check appropriate)land owned by pourashavaland owned by other government agency proposal will not require land (scheme will be along right of way or existing facility) if yes, check as appropriate:				

agricultural

Involuntary Resettlement Impacts	Yes	No	Not Known	Remarks
				residential
				commercial/business
				community use
				vacant/not used
				private access road
				others (specify)
4. Are there any non-titled people who live or				(if yes, provide description)
earn their livelihood at the site/land?				
5. Are there any existing structures on land?				
(if yes, complete the following information)				
- Residential				(if yes, provide number)
- Business/shops/stalls				(if yes, provide number)
- Fences				(if yes, provide description - brick,
				bamboo, wired, etc.)
- Water wells				(if yes, provide number)
- Sanitation facility				(if yes, provide description)
				(1. 900, p. 01.100 0000. p. 101.)
- Others (specify)				(if yes, provide description)
6. Are there any trees on land?				(if yes, provide number)
7. Are there any crops on land?				(if yes, provide riumber) (if yes, provide if perennial or seasonal)
7. Are there any crops on land?				(ii yes, provide ii pererinal or seasonal)
8. Will people lose access to:				
- any facility				(if yes, provide description)
- services				(if yes, provide description)
- natural resources				(if yes, provide description)
9. Will any social or economic activities be				
affected by land use-related changes?				
10. Are any of the affected persons (AP) from				(if yes, provide description)
indigenous or ethnic minority groups?				() = 0, p. = 0.000 accompany
B. Linear Works			I.	
1. Within public ROW?				(if no, provide description and ensure
T. Wilding public FCCVV.				answer questions on land)
2. Structures on ROW? (applicable to full or				(if yes, provide description)
partial parts, applicable to permanent/semi-				(1. 900, p. 01.100 0000p. 10.1.)
permanent structures)				
- Residential				
- Commercial/business/stalls				
- Fence/boundary walls				
- Sanitation facility				
- Community facility				
- School/educational facility				
- Religious structure				
- Service provision (light poles, water wells,				
1 (0)				
etc.)	-	-		
- Others (specify)	1	-		
3. Any mobile vendors/hawkers using ROW?	1	-		(if you provide description)
4. Will there be loss of agricultural plots?				(if yes, provide description)
5. Will there be loss of trees?				(if yes, provide description)
6. Will there be loss of crops?				(if yes, provide description)
5. Will people lose access to:				
- any facility				(if yes, provide description)

Involuntary Resettlement Impacts	Yes	No	Not Known	Remarks
- services				(if yes, provide description)
- natural resources				(if yes, provide description)
6. Are any of the affected persons (AP) from indigenous or ethnic minority groups?				(if yes, provide description)

D. Attachments

1. Subproject with land requirement:

- a. Photograph/s of site/s
- b. Photograph/s of existing structure/s (permanent/semi-permanent)

2. Subproject along ROWs:

- a. Photograph/s of each alignment (chainage-wise at least 200 meters)
- b. Photograph/s of existing structure/s (permanent/semi-permanent)
- c. Photograph/s of trees/crops

Prepared by:	Verified by:
Signature:	Signature:
Name:	Name:
Position:	Position:
Date:	Date:

THIS PORTION IS FOR PMU AND MDSCSAFEGUARD TEAM USE ONLY

Date Checklist Received:	
Database/Record Number:	
Assigned category and further actions	Category C Category B (tentative) for verification of land purchase/acquisition for verification of land donation for verification of non-land donation for verification of voluntary resettlement Category B

Assessed by:	Noted by:
Signature:	Signature:
Name:	Name:
Position:	Position:
Date:	Date:

APPENDIX 8: SUGGESTED OUTLINE OF DUE DILIGENCE REPORT (SOCIAL IMPACT ASSESSMENT REPORT FOR CATEGORY C)

- I. Project Description
- II. Map showing alignment and location of sites as per Detailed Engineering Design
- III. Completed IR Checklist (see Appendix 7 of this Resettlement Framework)
- IV. Findings
- V. Conclusion

Pourashava:

APPENDIX 9: SUGGESTED FORM FOR CENSUS OF AFFECTED PERSONS AND INVENTORY OF ASSETS

The purpose of this census is to record the losses on your properties, income and any kind of loss due to the proposed subprojects implementation of UGIIP-3.

This will assess and measure loss to determine the amount of compensation that you will receive. The project will be financed by Asian Development Bank (ADB) and the Executing Agency is the Local Government and Engineering Department (LGED).

We will greatly appreciate your cooperation in this census and we will consult you again after the plan has been completed. (If there are two families living in the house or employees working in affected business shop that would be affected, use separate questionnaire for each).

Reference number:

District:						
Village:	Union/Ward:	Mouza:				
Thana:						
I. PROJECT	COMPONENT (Cross the appropriate box).					
road town centre development bridge public market water supply upgrading of low low cost sanitat solid waste man drainage others (please s	w income community ion nagement					
II. SOCIO-DE	MOGRAPHIC CHARACTERISTICS					
1. Name of the	e respondent:					
2. Relation to	household head: [] self [] son [] daughter [] relative [] other				
3. Household	Profile (fill up the appropriate column and cross the	he appropriate box)				
	Household Head	Spouse				
Name						
Age						
Occupation						
Sex	[] Male [] Female	[] Male [] Female				
Head of the Family	[]Yes []No	[]Yes []No				
Ethnicity						
Civil Status	[] Single [] Married [] Widow [] Separated/Divorced					
Education	[] none [] elementary [] high school [] college [] others (please specify)	[] none[] elementary[] high school[] college[] others (please specify)				
Monthly Income						
Monthly Expenses						
Religion	[] Muslim [] Hindu [] Buddhism [] Christian [] Others (specify)					

4. For Transect Walks/Preliminary Survey (May be modified as required for ROW or for Site)

Date of Survey	Serial/Record No:							
Pourashava								
Subproject								
Name of road								
Type of road (by width)	< 2 m	2 m to		>	> 4 m	Ma	ajor road	VIP road
	4 m							
Name of affected person								
Father's/mother's name								
Address /location								
Number of HH members								
Type of business	Permanent		Ser	mi-p	permanent		Hawker	/movable
Type of merchandise	Fruits and ve	getables	Foo	od			Books/s	tationery
	Clothes		Sho	oe i	repair		Others	
							(Specify)	
Status of ownership	Owner				Tenant			
Since when has the person								
operated in that location?								
Frequency of operating in a week	Every day		Most days				1-2 days per week	
	Less than 1 day per		Seasonal			Others		
	week		(Specify)				(Specify)	
Person/s employed, if any	No:							
Rent per month, if any	Tk.							
Average profit per day	Tk.							
Will the person be affected?	Yes				No			
Type of vulnerability/distress	None		BPI	L			Disable	d
	WHH		Minority/child worker		r	Others		
						(Specify)		
Date when work will start on road			•					
Structure/s present?	Yes				None			
Use of permanent structure	Boundary wa	II/s	Res	side	ential		Comme	rcial/business
Others (permanent)	•							
Use of semi-permanent structure	Fence	Res	side	ential		Comme	rcial/business	
Others (semi-permanent)								
If structure is present, type of	Owner				Rental			
ownership					How much pe	er mo	onth?	Tk.
Document prepared by:	Supervised by:				Document ch	ecke		
DDI =holow poverty line: WUU=wer		مر مین الملم مام		نطم	of			-

BPL=below poverty line; WHH=woman-headed household/woman as chief wage earner

4.a. Photograph Numbers:

4.b. Strip Map:

The following information will be completed during final design (complete census of affected household)

Members of the family other than the husband and wife (indicate only the members living with the household).

Name	Age	Relationship	Number	r of family m	embers	Occupation/Type	Monthly Income
			Male	Female	Total	of Work	
	Total						•

Water and Sanitation Practic	ce							
1. In general what is the source of the	drinking water that your	[] Tube well/ Deep Tube well						
household uses?		[] Piped water						
	[] Supplied jar water							
		[] Pond [] River						
		Surface water						
		Other (specify)						
2. Do you share drinking water source	with others?	[] Yes						
		[] No						
		If yes, Number of Households						
3. What are the sources of water used		[] Tube well/ Deep Tube well						
other purposes such as cooking, bathir	ng cleaning, utensil,	[] Piped water						
washing, etc.?		[] Supplied jar water						
		[] Cart with small tank/drum [] Surface water (river, stream, dam, lake	Dond					
		canal, irrigation channel)	, Foliu,					
		[] Other (specify)						
4. Do you share that source water with	others?	[]Yes						
		[]No						
		If yes, Number of Households						
5. What kind of toilet facility is available	e for your household use?	[] Flush to septic tank						
		[] Pit latrine with slab and water seal						
		[] Pit latrines with no water seal						
		[] Hanging toilet/hanging latrine [] No facilities or bush or field						
		Other (specify)						
6. Do you share latrine with others?		[] Yes						
		[] No						
		If yes, please specify						
III. THE AFFECTED LAND								
1. Ownership of Affected Land (cross the appropriate box)							
owned by occupant	cross the appropriate box)							
owned by occupant under lease	cross the appropriate box)							
owned by occupant under lease khas	cross the appropriate box)							
owned by occupant under lease khas government land								
owned by occupant under lease khas government land private owner (other than relative)								
owned by occupant under lease khas government land private owner (other than relative) Pourashava land								
owned by occupant under lease khas government land private owner (other than relative) Pourashava land owned by a relative								
owned by occupant under lease khas government land private owner (other than relative) Pourashava land								
owned by occupant under lease khas government land private owner (other than relative) Pourashava land owned by a relative others (please specify: 2. Use of Land, Total Area and A)							
owned by occupant under lease khas government land private owner (other than relative) Pourashava land owned by a relative others (please specify:	Area to be Acquired Total Size of the land	To be taken						
owned by occupant under lease khas government land private owner (other than relative) Pourashava land owned by a relative others (please specify: 2. Use of Land, Total Area and A Use of the Land) Area to be Acquired	To be taken In Sq. meters % of the total size of th	e land					
owned by occupant under lease khas government land private owner (other than relative) Pourashava land owned by a relative others (please specify: 2. Use of Land, Total Area and A Use of the Land Residential	Area to be Acquired Total Size of the land		e land					
owned by occupant under lease khas government land private owner (other than relative) Pourashava land owned by a relative others (please specify: 2. Use of Land, Total Area and A Use of the Land Residential Commercial	Area to be Acquired Total Size of the land		e land					
owned by occupant under lease khas government land private owner (other than relative) Pourashava land owned by a relative others (please specify: 2. Use of Land, Total Area and A Use of the Land Residential Commercial Industrial	Area to be Acquired Total Size of the land		e land					
owned by occupant under lease khas government land private owner (other than relative) Pourashava land owned by a relative others (please specify: 2. Use of Land, Total Area and A Use of the Land Residential Commercial Industrial Others, please specify	Area to be Acquired Total Size of the land		e land					
owned by occupant under lease khas government land private owner (other than relative) Pourashava land owned by a relative others (please specify: 2. Use of Land, Total Area and A Use of the Land Residential Commercial Industrial	Area to be Acquired Total Size of the land		e land					
owned by occupant under lease khas government land private owner (other than relative) Pourashava land owned by a relative others (please specify: 2. Use of Land, Total Area and A Use of the Land Residential Commercial Industrial Others, please specify Total (i) If owned, with legal t (ii) If owned by other pri land? [] Yes [] None (iii) If occupier with perm	Area to be Acquired Total Size of the land (in sq. meters)	In Sq. meters % of the total size of the s						
owned by occupant under lease khas government land private owner (other than relative) Pourashava land owned by a relative others (please specify: 2. Use of Land, Total Area and A Use of the Land Residential Commercial Industrial Others, please specify Total (i) If owned, with legal t (ii) If owned by other pri land? [] Yes [] None (iii) If occupier with perm (iv) How long have you the	Area to be Acquired Total Size of the land (in sq. meters) itle? [] Yes (attach certific vate person, do you have the person, attach contract of leading the person is size of the land (in sq. meters)	In Sq. meters % of the total size of the s						
owned by occupant under lease khas government land private owner (other than relative) Pourashava land owned by a relative others (please specify: 2. Use of Land, Total Area and A Use of the Land Residential Commercial Industrial Others, please specify Total (i) If owned, with legal t (ii) If owned by other pri land? [] Yes [] None (iii) If occupier with perm (iv) How long have you to	Area to be Acquired Total Size of the land (in sq. meters) itle? [] Yes (attach certific vate person, do you have the person, attach contract of leading the person is size of the land (in sq. meters)	In Sq. meters % of the total size of the s						
owned by occupant under lease khas government land private owner (other than relative) Pourashava land owned by a relative others (please specify: 2. Use of Land, Total Area and A Use of the Land Residential Commercial Industrial Others, please specify Total (i) If owned, with legal t (ii) If owned by other pri land? [] Yes [] None (iii) If occupier with perm (iv) How long have you the	Area to be Acquired Total Size of the land (in sq. meters) itle? [] Yes (attach certific vate person, do you have the person, attach contract of leading the person is size of the land (in sq. meters)	In Sq. meters % of the total size of the s						

60	Appendix 9			
	shop gate or frontage			
	boundary fence			
	common property struct	ure		
	fruit trees	 0		
	wood trees			
	crops			
	loss of business			
	loss of livelihood (rent)			
	loss of income			
	others (please specify:			
IV.	INVENTORY OF A	FECTED IMMOVABLE ASS	SETS (cross the appropriate b	oox)
	house structure			
	commercial business			
	shop			
	gate or frontage			
	boundary fence			
	common property struct fruit trees	ure		
	wood trees			
	crops			
	others (please specify:			
				
1.	Affected house or			Lo, cass , la ,
	cted house and/or	Total Area (in sq.m.)	Affected Area (in sq.m.)	% of Affected Area to Total Area
Hou	ness Shop se			TOTAL ALEA
	ness Shop			
(i) C	ross the appropriate colu	mn opposite each statement	as to the nature of occupancy	by the AP:
110	Owned by the Affected Pe	areon		
	lot leased but with permi			
	Vithout permission from t			
[](n lease or rental arrange	ement		
[] [1	lease or rent, indicate th	e monthly payment.		
(ii) C	cross the appropriate box	that indicate the types of ma	terials used in building the affe	cted structure.
Γ 1 va	ood and bamboo			
	ricks and concrete			
	IS (mild steel)			
[]s	traw			
[]o	ther light materials			
	ndicate the estimated nu	mber of days needed for the	dismantling and reconstruction	of affected house and/or
	•			
Nun	iber of days to dismantle	:		
Nun No	iber of days to reconstru-	ા		
No.	of persons needed for re	ct:smantling: construction:		
Wha	it is the daily rate of skille	ed carpenter? Tk		
	daily rate of helper or un			

(iv) Required replacement materials for the affected house or business structure.

Replacement Construction M for the Affected House or Bu Shop		Unit of Measure	Unit Price	Volume	Total Amount				
Total									
(v) Affected utilities in the house electricity connections water connections sewerage connections others (please specify:									
What is the estimated cost of reir	nstallation of t	he affected uti	lities? Tk						
2. Affected Other Structure gate or frontage common property structure boundary fence others (please specify: Number of days to dismantle: Number of days to reconstruct: No. of persons needed for disma No. of persons needed for recons What is the daily rate of skilled ca The daily rate of helper or unskill	ntling:	tify		_					
3. Crops Crops/plants Grown in the Affected Land	Unit of Measure	No. of har	rvest per	Ave. yield per harvest	Unit Price				
		7							
4. Trees									
	ge	Nu	mber		Unit Price				
Nata The effects to the control of		taalt	4	to do and a set of the	- th - AD-				
Note: The affected trees will not I	oe compensa	ted unless the	trees are plan	ted and nurtured by	tne APs.				
5. Loss of Business									
The information required should	only be asked	t to AP who is	engaged in bu	siness					
·	,		J. J. a	Answer					
Nature of business:									

Number of helpers:	
Average monthly sales	
Average monthly expenses	
6. Loss of Livelihood	

The following questions should only be asked to AP whose house shall be relocated or who are employed in affected business shop

	Answer
How many members of your family, including yourself, would lose jobs if the project is implemented?	
How many are dependent on employment?	
How many are self-employed?	
How many are engaged in agriculture?	
Is there any member of your household who works elsewhere or relative that provides financial assistance	[] Yes
to your family?	[] No

7. Options on Resettlement

The following questions should only be asked if the house or business shop of the AP will be fully or greatly affected that would be transferred elsewhere. However, this should not be asked to AP whose losses are only trees.

	Answer
Willing to relocate voluntarily	[] Yes [] No
Not willing to relocate	[] Yes [] No

V. ASSESSMENT OF THE AFFECTED PERSON

/ulnerability (cross the appropriate boxes that apply to AP
Elderly (62 years old for female and 65 years old for male)
Heads a very poor family
Physically disabled person who heads the family
A woman who heads her family
A widowed/separated woman who heads the family
An indigenous person within the IP community
A young orphan who fends for her young siblings
None of the above

(ii) Socioeconomic status

	Answer
Do you have existing debts	[] Yes [] No
From whom do you borrow money	[] relatives [] bank [] cooperative [] usurers
What social services do you need most?	[] water connection [] artesian well [] sanitary
	latrine
	[] public school [] road [] solid waste disposal
	[] medical services
How many school children do you have?	
How many of your school children have stopped schooling?	
Where do you get your drinking water?	
Do you have own toilet in your house?	[] Yes [] No
If no toilet in the house, what toilets do you use?	
Which of the following are the roles of women in your	[] fetching of drinking water
household?	[] taking care of children
	[] gathering of wood for fuel
	[] vending
	[] domestic help
	[] work in construction
	[] work in grocery shops
	[] work in office
	[] practice profession (teachers, doctors, nurses,
	dentist, etc.)
	others, please specify
Are women in your house contribute to household income?	[] nrimary

																Λ,	νþι	SHUIZ	l 9		00
]]]] secor] collect] techn] none	ge nica	-			scho	ool							
							ij] other		ple	as	e sp	eci	fy _							
Are women giver]] Yes [_	No											
What are the edu your household?		s ac	hieve	d b	y women memb	er of	[] Yes []	No	0										
(iii) Details of oth 1. Do you posses If 'Yes', please gi	ss any other	ass	ets el	se	where?[]Yes[] No)														
Land	Measurem	ent	(5	Use (sale/consumption/ Both				Income from the asset (Tk.)				Apprx. replacement cost/ Market value (Tk.)					st/				
Irrigated																					
Non-irrigated																					
Barren																					
Orchards																					
Trees																					
Well																					
Tube/Bore well																					
Any other																					
Details of house a) Do you have for		-	ı your	hc	ouse?																
Items								Iten	_												
Television		[] Yes] No			ing mach						[-	'es	•] No			
Refrigerator		[] Yes] No			cycle / S	co	ote	er			['es	_] No			
Computer		[] Yes] No	Ca	r/Je	еер						_[_] Y	'es	[] No			
Do you receive any benefits from government (under social welfare programs, food [] Yes [] No security programs, BPL benefits etc.)? If yes, please specify program and benefit received VII. OPTIONS FOR RESSETLEMENT AND REHABILITATION																					
The following que only losses are tr		d be	aske	d t	o vulnerable APs	who	will	be relo	cat	ted	l el	sew	her	e, k	out	not	tc	APs	3 who	se	

	Any Need of	Mode of	Mode of	Preference type of	Remarks
	Relocation or	Compensation for	Compensation for	assistance for income	
	Reorganization	Affected land	Structure	rehabilitation	
	Yes/No	[USE CODE]	[USE CODE]	[USE CODE]	
01.		-			
02.					

Do you want to acquire skills other than what you have now?	[]Yes []No
What skills do you want to be trained?	

What is your opinion(priority wise) about resettlement and rehabilitation option:

In case of Structure Loss		Priority No		In case of Land Loss	Priority No.
1.	Constructed structure		1.	Land for land	
2.	Land for structure		2.	Cash compensation	
3.	Cash compensation		3.	Assistance for allied activities	
4.	Others (specify):		4.	Others (specify):	

64 Appendix 9

Name of Interviewer/Enumerator:						
Date of Census:						
Noted by: (name and signature of MDS regional specialist) Date:						
Noted by: (name and signature of PIU representative)						
Date:						

APPENDIX 10: SUGGESTED RESETTLEMENT INFORMATION LEAFLET

I. Background

- 1. Local Government Engineering Department (LGED) with the financial assistance of Asian Development Bank (ADB) have been implementing UGIIP-3 in selected *pourashavas* over a period of six years (2014 to 2021). The UGIIP-3 supports strengthening of urban governance and improvement of urban infrastructure and service delivery in *pourashavas* by providing investment support to *pourashavas* based on their governance performance.
- 2. UGIIP-3 outcome will be improved municipal service delivery and urban governance in project towns. UGIIP-3 outputs are municipal infrastructure improved and made sustainable in target *pourashavas*, community participation, accountability, and financial management systems strengthened with emphasis on gender equity and social inclusion and project management. UGIIP-3 will improve existing and provide new municipal infrastructures including (i) roads; (ii) drainages; (iii) water supply system; (iv) solid waste management facilities; (v) markets, community center/auditorium, bus and truck terminals; (vi) public toilets; and (vii) others such as provision for street lighting and improvement of slums.

II. Executing and implementing agencies

3. LGED and the Department of Public Health Engineering (DPHE) will be the executing agencies of the project. The participating *pourashavas* are the implementing agencies.

III. Project safeguard category as per ADB SPS, 2009

- 4. During project preparation stage, alignment and sites of proposed subprojects were assessed and results indicate that UGIIP-3 is considered to be a low risk category project with safeguard category B (environment and involuntary resettlement) and C (indigenous people/small ethnic communities).
- 5. Involuntary resettlement impacts due to the subproject are addressed in the resettlement plans (RPs) prepared for each *pourashava* as per Government of Bangladesh's ARIPO and ADB SPS, 2009. The RPs will be updated during detailed design stage and will be disclosed to affected persons. In case of any discrepancy between the policies of ADB and the government, ADB SPS, 2009 will prevail.
- 6. A Resettlement Framework (RF) has been prepared to provide guidance in the updating the RPs, and for preparation of new RPs for subprojects to be identified after ADB board approval. The basic objectives of the RF are to: (i) guide the executing agency and implementing agencies in properly compensating project-displaced persons; (ii) serve as binding document to ensure displaced persons will be assisted and paid compensation; and (iii) provide direction in preparing, implementing, and monitoring the RPs. The executing agency and the implementing agencies will be responsible for ensuring the preparation and implementation of RPs is consistent with this RF. The RF is a formally agreed document between Government of Bangladesh and ADB.

IV. Involuntary resettlement impacts

7. UGIP-3 considers involuntary resettlement²⁷ due to physical and economic displacement as a result of (a) involuntary acquisition of land, or (b) involuntary restrictions on land use or on access to legally designated parks and protected areas; (ii) permanent or temporary displacement; (iii) full or partial displacement; (iv) all affected persons (APs) with land to be affected permanently or temporarily due to any project activity, including purchase and temporary use during construction.

V. Eligibility

- 8. APs are those who are physically relocated, or lose residential land, or shelter and/or economically displaced (with loss of structure, assets, access to assets, income sources, or means of livelihood). The absence of formal and legal title to the land should not prevent the AP to receive compensation and resettlement assistance from the project.
- 9. UGIP-3 will recognize three types of displaced persons, including: (i) persons with formal legal rights to land lost in its entirety or in part; (ii) persons who lost the land they occupy in its entirety or in part who have no formal legal rights to such land, but who have claims to such lands that are recognized or recognizable under national laws; and (iii) persons who lost the land they occupy in its entirety or in part who have neither formal legal rights nor recognized or recognizable claims to such land. The budgetary provision of will specified in each RP.

VI. Entitlement

- 10. The entitlement matrix (Table 1 of the resettlement framework and also included in each resettlement plan) summarizes the main types of losses and the corresponding nature and scope of entitlements in accordance with government and ADB policies. Where the entitlement matrix does not cover a particular impact, it can be enhanced in the RPs based on the findings of the socioeconomic assessment and detailed census survey. Standards described will not be lowered, but can be enhanced in the subproject RPs as required.
- 11. The entitlement matrix specifies that any displaced person will be entitled to (i) compensation for loss of land at the replacement cost; (ii) compensation for loss of structure (residential/commercial) and other immovable assets at their replacement cost (without counting the depreciation value); (iii) compensation for loss of business/wage income; (iv) assistance for shifting of structure; (v) rebuilding and/or restoration of community resources/facilities; (vi) livelihood/ transitional cash assistance for 6 months for all physically displaced persons at official minimum wage of the appropriate AP's occupation for each head of the affected family.

VII. Institutional Arrangement

12. A project management unit (PMU) has been established in LGED headed by a Project Director from LGED. The PMU will be staffed by a safeguard officer to oversee safeguards implementation and monitoring of the project. The PMU will be responsible for implementing and monitoring safeguards compliance activities, public relations activities, gender mainstreaming activities, and community participation activities. The participating *pourashavas*

²⁷ ADB SPS, 2009 considers resettlement involuntary when the displaced persons have no right to refuse the land acquisition by the state that result in their displacement. This occurs when land is acquired through (i) expropriation by invoking the eminent domain power of the state, or (ii) land is acquired through negotiated settlement when the pricing is negotiated in a process where expropriation will be the consequence of a failure in the negotiation.

will establish a project implementation unit (PIU) within the *pourashava* structure. The PIUs will each designate a safeguard focal person. Consultant teams (management, design and supervision consultants [MDSC] and governance improvement and capacity development consultants [GICDC]) have been engaged to provide assistance to PMU and PIUs. MDSC will have one national resettlement specialist and three regional resettlement specialist. GICDC will support PMU and PIUs in implementing urban government improvement action plan (UGIAP). GICDC will provide capacity development, community mobilization and other facilitation services.

13. The contractor/s will be required to designate a resettlement supervisor to (i) ensure compliance with resettlement plan and resettlement framework during civil works, and to (ii) carry out all mitigation and monitoring measures outlined in the environmental management plan and their contract. Contractor/s will be required to repair/ rehabilitate damaged properties to pre-work condition or compensate properties which cannot repaired/ rehabilitated.

VIII. Grievance Redress Mechanism

- 14. A project-specific grievance redress mechanism (GRM) will be established in each PIU to receive, evaluate, and facilitate the resolution of AP's concerns, complaints, and grievances about the social and environmental performance at the level of the project. The GRM will aim to provide a time-bound and transparent mechanism to voice and resolve social and environmental concerns linked to the project.
- 15. Pourashava-wide public awareness campaigns will ensure that awareness on grievance redress procedures is generated through the campaign. The PIU designated safeguard focal person and GICDC will conduct pourashava-wide awareness campaigns to ensure that poor and vulnerable households are made aware of grievance redress procedures and entitlements, and will work with the PMU and MDSC to help ensure that their grievances are addressed.
- 16. APs will have the flexibility of conveying grievances/suggestions by dropping grievance redress/suggestion forms in complaints/suggestion boxes that have already been installed by *pourashavas* or through telephone hotlines at accessible locations, by e-mail, by post, or by writing in a complaints register in pourashava offices. **Figure 1** shows the grievance redress process and further explained in the RF and RPs.
- 17. In the event that the established GRM is not in a position to resolve the issue, the affected person also can use the ADB Accountability Mechanism through directly contacting (in writing) the Complaint Receiving Officer at ADB headquarters or the ADB Bangladesh Resident Mission. The complaint can be submitted in any of the official languages of ADB's Developing Member Countries. The ADB Accountability Mechanism information will be included in the Project Information Document to be distributed to the affected communities, as part of the project GRM.

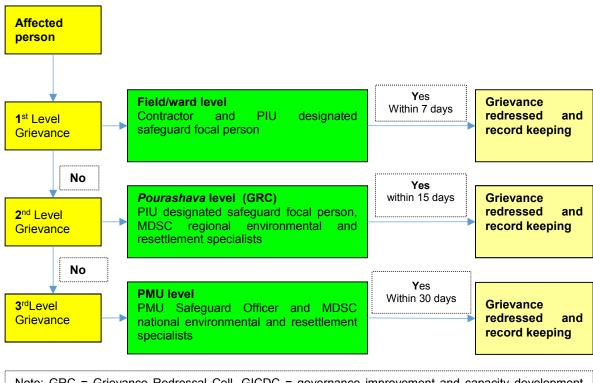


Figure 1: Grievance Redress Process

Note: GRC = Grievance Redressal Cell, GICDC = governance improvement and capacity development consultants, PIU = project implementation unit, MDSC = management design and supervision consultants, PMU =project management unit.

IX. Disclosure

- 18. The project resettlement framework and other relevant documents will be made available at public locations in the *pourashava* and posted on the websites of LGED and ADB. The consultation process will be continued and expanded during the project implementation to ensure stakeholders participate fully in project execution, as well as to implement comprehensive information, education, and communication plan.
- 19. Public consultation and disclosure with all interested and affected partied will remain a continuous process throughout the project implementation, and shall include the following:
 - (i) consultations during detailed design stage: (a) public meetings with affected communities to present final design and alignment of the components; (b) smaller-scale meetings with APs to discuss involuntary resettlement impacts and resettlement plan implementation.
 - (ii) consultations during construction phase: (a) public meetings with affected communities to discuss and plan work programs and allow issues to be raised and addressed once construction has started; and (b) smaller-scale meetings to discuss and plan construction work with individual communities to reduce disturbance and other impacts, and to provide a mechanism through which stakeholders can participate in project monitoring and evaluation; and
 - (ii) project disclosure: (a) public information campaigns (via flyers, billboards, and

local media) to explain the project to the wider city population and prepare them for disruptions they may experience once construction is underway; (b) public disclosure meetings at key project stages to inform the public of progress and future plans, and to provide copies of summary documents in local language; (c) formal disclosure of completed project reports by making copies available at convenient locations in the study areas, and informing the public of their availability; and (d) providing a mechanism through which comments can be made.

- 20. A consultation and participation plan is prepared for UGIIP-3. Consultation activities will be coordinated by the PMU, PIU and consultant teams to ensure that the communities are fully aware of the activities at all stages of the project implementation.
- 21. To provide for more transparency in planning and for further active involvement of APs and other stakeholders, relevant information from this RP will be translated to Bangla made available at (i) offices of LGED and *pourashava*, (ii) area offices, (iii) consultant teams' offices and (iv) contractor's campsites. It will be ensured that the hard copies of this resettlement plan are kept at places which are conveniently accessible to people, as a means to disclose the document and at the same time creating wider public awareness. An electronic version of this resettlement plan will be placed in the official website of LGED and *pourashava*, and ADB's website after approval of the resettlement plan by ADB.

X. Monitoring and Reporting

- 22. **Internal monitoring.** The internal monitoring by PMU and PIUs will include: (i) administrative monitoring to ensure that all compensation as per RP is paid, implementation is on schedule, and problems/grievances are dealt with on a timely basis; (ii) socioeconomic monitoring during and after the relocation process to ensure that people are settled and are better off at the new locations; and (iii) overall monitoring as to whether recovery has taken place successfully and on time.
- 23. **External monitoring.** ADB requires that the borrower retain qualified and experienced external experts to verify monitoring information for projects with significant impacts and risks. An external resettlement monitoring expert will be engaged by the PMU to undertake resettlement monitoring and evaluation during RP implementation.
- 24. **Reporting.** The PIUs will submit monthly progress reports to PMU. The PMU will review and semi-annual monitoring reports to ADB during the project implementation period.

APPENDIX 11: SAMPLE GRIEVANCE REDRESS FORM

(To be available in Bangla and English)

The project welcomes complaints, suggestions, queries and comments regarding project implementation. We encourage persons with grievance to provide their name and contact information to enable us to get in touch with you for clarification and feedback. Should you choose to include your personal details but want that information to remain confidential, please inform us by writing/typing *(CONFIDENTIAL)* above your name. Thank you.

Place of registration

Date

Contact Information/Personal Details									
Name		Gender	* Male	Age					
			* Female						
Home Address									
Place									
Phone no.									
E-mail									
Complaint/Suggestion/Comment/Question Please provide the details (who, what, where									
and how) of your grievance below:									
	achment/note/letter, please tick			t/aria	maa?				
How do you want us to reach you for feedback or update on your comment/grievance?									
FOR OFFICIAL USE ONLY									
Registered by: (Name of Official registering grie	evance)							
		•							
Mode of commu	nication:								
59. Note/Lette	er e e e e e e e e e e e e e e e e e e								
60. E-mail									
61. Verbal/Telephonic									
Reviewed by: (N	lames/Positions of Official(s) re	viewing grievance)							
Action Taken:									
Whether Action Taken Disclosed: Yes									
62.	ianon bisolosca.	No							
Means of Disclosure:									
mound of Diodiodion									

APPENDIX 12: SUGGESTED TERMS OF REFERENCE FOR EXTERNAL RESETTLEMENT MONITORING EXPERT

A. Objective of Monitoring

- 1. Monitoring and Evaluation are important activities of resettlement plan (RP) implementation as that can address to compliance of the agreement outlined in the Plan and particularly fulfilment of objective of ADB SPS, 2009 Safeguard Requirement 2: Involuntary Resettlement.
- 2. The main task of the external resettlement monitoring expert will be to (i) carry out impact assessment of resettlement plan implementation and accordingly lay down process documentation; (ii) ensure the achievement of the resettlement goal, livelihood and living standards of the physically displaced households pre- and post-relocation; (iii) also ensure recording of affected person/s view on resettlement, compensation, and grievance redress procedure; (iv) evaluate the progress of the rehabilitation process; and (v) in case of economical displacement, critically appraise post-resettlement economic standard of the displaced households, particularly of the vulnerable groups.
- 3. The expert shall also identify the best practices and factors responsible for the success of the implementation of resettlement plan, and simultaneously, the factors responsible where matters related to rehabilitation and restoration are not been successfully implemented.

B. Scope of Work

- 2. The key activities to be focused during external monitoring are:
- (i) Verify and review internal monitoring reports prepared by the project.
- (ii) Comparative study between pre and post relocation.
- (iii) Identification and selection of impact indicators.
- (iv) Impact assessment through methods discussed in the next section.
- (v) Assess the efficiency, effectiveness, impact and sustainability of the resettlement procedures.
- (vi) To help in future resettlement policy formulation and planning.

C. Methods

- (i) Key informant interviews: with select local leaders, community representatives, *pourashava* officials about resettlement activities and implementation.
- (ii) Focus group discussion: on specific topics on compensation, services at resettlement areas, income restoration, gender to be discussed in groups of displaced persons.
- (iii) Structured direct observations: field observations on status of resettlement implementation, individual and group interviews.
- (iv) Case studies: on displaced persons or communities from various social classes to assess impact of resettlement.

D. Reporting

5. An inception report describing the work plan, time frame and resettlement site visit must be provided within a fortnight after the contract is signed. The external monitoring agency will

submit half yearly reports during project implementation. External monitoring will verify the results of internal monitoring, and evaluate whether the objectives of the plan are being met. He/she will submit reports to ADB and the PMU. One completion report will be prepared after resettlement plan implementation is complete. The completion report will consist of evaluation of RP implementation, its efficacy and whether resettlement objectives are met with. The report will advise on improvement means of RP implementation.

E. Minimum Necessary Qualifications

- (i) with prior experience in the field of resettlement and rehabilitation; and
- (ii) must have the ability to hold discussions both with the decision-makers and at the grass-root level.

APPENDIX 13: SUGGESTED OUTLINE FOR SEMI-ANNUAL SOCIAL MONITORING REPORT

1. Following requirements of the ADB Safeguard Policy Statement (2009) and the Operations Manual section on safeguard policy (OM F1), borrowers/clients are required to establish and maintain procedures to monitor the status of implementation of safeguard plans and ensure progress is made toward the desired outcomes. For projects categorized as A or B in Involuntary Resettlement and/or Indigenous People, the Borrowers/clients are required to submit biannual monitoring reports for ADB review. The level of detail and comprehensiveness of a monitoring report is commensurate with the complexity and significance of social safeguards impacts (IR and IP). A safeguard monitoring report may include the following elements:

A. Executive Summary

2. This section provides a concise statement of project scope and impacts, key findings and recommended actions.

B. Background of the Report and Project Description

- 3. This section provides a general description of the project, including:
 - a) Background/context of the monitoring report which includes the information on the project, project components, safeguards categorizations, and institutional requirements
 - b) Information on physical progress of project activities, scope of monitoring report and requirements, reporting period, including frequency of submission and changes in project scope and adjusted safeguard measures, if applicable
 - c) Summary table of identified impacts and the mitigation actions.

C. Scope of Impacts

4. This section outlines the detail scale and scopes of the project's safeguards impacts, vulnerability status of the affected people/communities, entitlements matrix and other rehabilitation measures, as applicable, as described in the approved final RP(s) /IPP(s).

D. Compensation and Rehabilitation

5. This section describes the process and progress of the implementation of the safeguards plan and other required activities as determined in the plan. This includes (i) payment of the affected assets compensation, allowances, loss of incomes, etc. to the entitled persons; (ii) provisions of other types of entitlement as described in the matrix and (iii) implementation of livelihood rehabilitation activities as determined in the plan. Quantitative as well as qualitative results of the monitoring parameters, as agreed in the plan, should be provided.

E. Project disclosure, public participation and consultation

6. This section describes project disclosure mechanism, public participation and consultations activities during the project implementation as agreed in the plan. This includes, numbers of activities conducted, issues raised during consultation and responses provided by the project team, implementing NGOs, project supervision consultants, contractors, etc.

F. Grievance Redress Mechanism (GRM)

7. This section described the implementation of project GRM as design in the approved RP/IPP. This includes evaluations of its effectiveness, procedures, complaints receive, timeliness to resolve issues/ complaints and resources provided to solve the complaints. Special attentions should be given if there are complaints received from the affected people or communities.

G. Institutional Arrangement

8. This section describes the actual implementation or any adjustment made to the institutional arrangement for managing the social safeguards issues in the projects. This includes the establishment of safeguards unit/ team and appointment of staff in the executing agency/ implementing agency; implementation of the GRM and its committee; supervision and coordination between institutions involved in the management and monitoring of safeguards issues, the roles of NGO and women's groups in the monitoring and implementation of the plan, if any.

H. Monitoring Results - Findings

9. This section describes the summary and key findings of the monitoring activities. The results are compared against previously established benchmarks and compliance status (e.g., adequacy of IR compensation rates and timeliness of payments, adequacy and timeliness of IR rehabilitation measures including serviced housing sites, house reconstruction, livelihood support measures, and training; budget for implementing EMP, resettlement plan, or IPP, timeliness and adequacy of capacity building, etc.). It also compared against the objectives of safeguards or desired outcomes documented (e.g. IR impacts avoided or minimized; livelihood restored or enhanced; IP's identity, human right, livelihood systems and cultural uniqueness fully respected; IP not suffer adverse impacts, environmental impacts avoided or minimized, etc.). For FI projects this includes the effectiveness of the Environmental and Social Management System (ESMS) managed by the FI and its participating institutions. If noncompliance or any major gaps identified, include the recommendation of corrective action plan.

I. Follow up Actions, Recommendation and Disclosure

10. This section describes recommendations and further actions or items to focus on for the remaining monitoring period. It also includes lesson learned for improvement for future safeguards monitoring activities. Disclosure dates of the monitoring report to the affected communities should also be included. A time-bound summary table for required actions should be included.

Appendix 1

- i. List of Affected Persons and Entitlements
- ii. Summary of Resettlement Plan/ IPP with entitlement matrix

Appendix 2

- i. Copies of AP's certification of payment (signed by the APs)
- ii. Summary of minutes of meetings during public consultations
- iii. Summary of complaints received and solution status