



MINISTRY OF FOOD AND AGRICULTURE

Ghana Commercial Agriculture Project (GCAP)

ENVIRONMENTAL AND SOCIAL MANAGEMENT FRAMEWORK (ESMF)

UPDATED REPORT





EXECUTIVE SUMMARY

Introduction

The Government of Ghana in 2012 received a credit from the International Development Agency (IDA - World Bank Group) to finance the preparation and implementation of Ghana Commercial Agriculture Project (GCAP). The project's implementation is under the overall responsibility of Ministry of Food and Agriculture (MoFA). The original project development objective (PDO) was to improve the investment climate for agri-business and establish inclusive PPPs aimed at increasing on-farm productivity and value addition in selected value chains in the Accra Plains and the Northern regions (SADA). However, in November 2015 the project was restructured and that resulted in changes in the PDO as well as the project components which increased from four to seven.

Currently, due to new developments, challenges and changes in Government of Ghana priorities, a second restructuring is being proposed for GCAP and that will entail the following: (i) Provision of additional IDA credit; (ii) An extension of the project closing date by fifteen (15) months from September 30, 2019 to December 31, 2020; (iii) Simplification of the structure of the project by reducing the number of components from the current seven (7) to four (4) components; (iv) Simplification of the project disbursement categories from the current fourteen (14) to four (4); (v) Reallocation of credit proceeds; (vi) Changes to some of the outcome indicators and targets in the Results Framework; and (vii) An amendment in the Financing Agreement for the IDA Credit to provide 100% IDA financing

The proposed second restructuring suggests to remove the reference to increased access to reliable water, land, finance and agricultural input and output markets from the current Project Development Objective (PDO) as these mainly define the interventions undertaken by the project to achieve the development objective. The proposed PDO for the second restructuring is therefore "to improve agricultural productivity and production of both smallholder and nucleus farms in selected project intervention areas of Ghana".

Some of the sub-project activities will trigger the environmental assessment policy (OP/BP 4.01). The anticipated impacts will range from small scale and site specific to larger infrastructure investment projects associated with category A projects of the World Bank as well as trigger sections of the Environmental Assessment Regulations, 1999 (LI 1652) of the Ghana Environmental Protection Agency (EPA).

Purpose of the ESMF

The general framework for the assessment and management of environmental and social safeguards of developments/projects in Ghana is provided in the Environmental Assessment (EA) Regulations, 1999 - Legislative Instrument (LI 1652). Some development partners however, have their respective Environmental and Social (E&S) safeguards procedures and policies which must be followed for projects funded by them. As part of the funding arrangements for the GCAP therefore, eight (8) World Bank's E&S safeguards policies apply. This requires that the Environmental and Social Management Framework (ESMF) is prepared and updated as and when necessary.

For the GCAP, the ESMF remains relevant because of the following features about the project:

- A number of sub-projects and components are involved;
- Sub-projects spread over a wide geographic area;
- Implementation phases and duration spread over 5 years (NB: approximately 3 years remain for the project); and
- Design of some sub-projects and exact locations for implementation, as well as impacts are not yet determined at this stage.

The ESMF spells out the E&S safeguards, institutional arrangements and capacity required to use the framework. This ensures that sub-projects under the GCAP meet the national and local E&S requirements, and also consistent with OP/BP 4.01 and OP/BP 4.12 (of the Bank). The ESMF sets out basic principles and processes within which the sub-projects are implemented agreeable to all parties. The other objectives of the ESMF include:

- Assessment of potential adverse E&S impacts commonly associated with the sub-projects and the way to avoid, minimize or mitigate them;
- Establishment of clear procedures and methodologies for the E&S planning, review, approval and implementation of sub-projects;
- Development of an ESA screening/initial assessment system to be used for sub-projects; and
- Specification of roles and responsibilities and the necessary reporting procedures for managing and monitoring sub-project E&S concerns.

The Proposed Restructuring

The proposed restructuring will have four (4) components:

- 1. <u>Component 1</u>: Facilitating investment promotion in commercial agriculture: This component has three sub-components/key activities: (i) Investment promotion and investment climate; (ii) improving land governance in support of inclusive land access; and (iii) support for out-grower arrangements.
- 2. <u>Component 2</u>: Promoting private sector investments and small-holder linkages in selected areas: This component has three sub-components: (i) Securing PPPs and Smallholder Linkages in the Accra Plains; (ii) Securing PPPs and Smallholder Linkages in the SADA Zone; and (iii) Support for Planting for Food and Jobs (PFJ) Campaign of the Government of Ghana
- <u>Component 3</u>: Rehabilitation and modernization of irrigation schemes and reforming of irrigation institutions and management: This component has three subcomponents: (i) Rehabilitation/modernization of Irrigation and Drainage Infrastructure; (ii) Restructuring and Strengthening of Public Irrigation and Drainage Institutions; and (iii) Development of Water-Users Associations and Private Scheme Management Entities
- 4. <u>Component 4</u>: Project management and monitoring and evaluation

Policy, Legal and Administrative Framework

The policy, legislation and institutional procedures of Ghana and those of the World Bank, which are relevant to the sector and GCAP and therefore considered included are:

- National environmental requirements;
- National labour, safety and health requirements;
- International and regional requirements; and
- World Bank Operational Safeguards requirements.

The major national policy documents comprise the Medium Term National Development Policy Framework (Ghana Shared Growth and Development Agenda- GSGDA), 2010 to 2013 and the PPP Policy Document (MoFEP, 2011). The regulatory framework is underpinned by the Constitution of the Republic of Ghana 1992, and the Ministry of Food and Agriculture is spearheading the institutional effort.

The EPA Act 1994 (Act 490) and Environmental Assessment Regulations 1999 (LI 1652) establish procedures for an ESIA process in Ghana. The World Bank is guided by policies/ procedures to ensure the safe development of projects it is funding. The relevant WB safeguards policies triggered by the projects include: OP/BP 4.01 Environmental Assessment , OP/BP 4.04 Natural Habitats, OP/BP 4.09 Pest Management , OP/BP 4.11 Physical Cultural Resources , OP/BP 4.12 Involuntary Resettlement , OP/BP 4.36 Forests , OP/BP 4.37 Safety of Dams , and OP/BP 7.50 Projects on International Waterways .

The World Bank safeguard policies override the Ghana policies should there be any discrepancy.

Project Areas

The sub-project activities will mainly be located within the Accra Plains and Savannah Accelerated Development Authority (SADA) Regions of Ghana. The Accra Plains transcend Volta Region, Eastern Region and Greater Accra Region while the SADA Regions comprise Upper East Region, Upper West Region, Northern Region and northern parts of the Volta and Brong Ahafo Regions.

Accra Plains Project Area

The project area called Accra Plains is located south of the country. It is bounded on the west by the river Dechidaw crossing Dawhenya that extends to Kpong dam. On the south, it is bounded by Accra-Ada Highway and on the North and East by Volta region. The plains are an advantageous area for irrigation because of its proximity to major agricultural products markets and also its easy access to the port and airport facilitates export. In addition, Accra plains are drained from their eastern border by Volta River downstream of Kpong hydropower dam. The Districts concerned by Accra Plains Irrigation Project are: Yilo Krobo District, South Tongu District, North Tongu District, Dangbe East District and Dangbe West.

The entire project area of 11,000 ha falls under two customary settings. They are; the Osudoku Traditional Area and the North Tongu Traditional Area. Customary land ownership in the form of family lands is the main type of land ownership within the project area. Family lands are vested in the head of the family and is not under government control. They are governed by customary laws

prescribed by the local community. Other forms of land ownership within the project area include public land and individual land owners.

The SADA Regions

The Northern Savanna forms more than half of the total Ghana land surface cover of about 239,000 square km (23.9 million ha). The project area lies between latitudes 8^0 and 11^0 N and longitude 1^0 E and 3^0 W. Togo bound it to the east, Burkina Faso to the north, Cote d'Ivoire to the west and the high forest ecological zone to the south. The economy of the northern savanna ecological zone is based mainly on agriculture, which is the basis of livelihood for a majority of the population. The small-scale family holding is the basic unit of production. Most of the project area falls within the Guinea Savanna zone, although activities may extend into a small area of Sudan Savanna in the extreme northeast corner of the country.

Gender Issues

As part of the STUDI study in 2009, a gender survey was conducted in the Accra Plains project area which concluded that the main challenges women face are in respect of access to credit, land acquisition, high illiteracy rate among women, disparity in education between boys and girls, reproductive health issues, market for produce, storage, and property rights. These concerns are even more important in the SADA regions. Some recommendations made were in respect of women farmers to be fully involved in the planning and implementation of the project, Chiefs and elders of the community to be sensitised to involve women in decision making; various land policies should be gender friendly and accessible, and the project to consciously prioritise women in employment opportunities.

Potential Environmental and Social Impacts

The following major stakeholders among others were consulted for role identification and for potential environmental and social impacts likely to arise from the GCAP implementation:

- Environmental Protection Agency (EPA);
- Affected District and Municipal Assemblies;
- Ministry of Health (MoH);
- Project catchment communities;
- Lands Commission (LC);
- Ministry of Food and Agriculture (MoFA);
- Forestry Commission/Wildlife Division (WD);
- Ministry of Environment, Science, Technology and Innovations (MESTI); and
- NGOs, CBOs
- GIDA

The expected facilities to be provided under the proposed second restructuring will include provision of irrigation facilities, post-harvest infrastructure and agro- processing. The likely associated activities will comprise rehabilitation of existing irrigation canals, drains and dams; construction of new canals and drains; rehabilitation of existing roads and construction of new ones, extension of power supply from the existing national grid, water abstraction, plantation development (agricultural fields), construction of processing and storage facilities. Also, feasibility studies will be conducted on selected six small irrigation schemes and a proposed Water Transmission Pipeline Irrigation System. These new activities do not deviate from the original project activities except that the focus and approach is now for the Government of Ghana to solely finance the construction of these facilities as opposed to the original project in which the private sector was to finance the construction of the irrigation schemes through a Public-Private Partnership (PPP).

The impacts have been categorized into beneficial and adverse impacts.

Beneficial impacts include:

- Flood Control,
- Water Resources Conservation,
- Improved soil conservation,
- Increased farm incomes from crop output, Food Security,
- Poverty Alleviation,
- Raised Rural Income,
- Improved nutrition,
- Employment creation for community members, and Empowerment of farmers

Adverse Impacts and their significance

Some of the potential environmental issues/impacts arising from project activities and their impacts significance are listed in the table below.

No	Projects and	Potential Major Environmental and	Environmental
	Associated Activities	Social Impact Issues	Significance
1.	Dams	Water pollution	Moderate
		Soil erosion	Moderate
		Flooding	Major
		Alteration of hydrological regime	Major
		Destruction of flora and fauna habitat	Major
		Changes in biodiversity	Major
		Resettlement related issues	Major
		Land take	Major
		Spread of disease	Major
		Altered downstream water uses	Major
		Micro climate changes	Moderate
		Dam failure	Moderate
2	Diversion of rivers	Water pollution	Moderate
		Flooding	Moderate
		Alteration of hydrological regime	Major
		Destruction of flora and fauna habitat	Major
		Changes in biodiversity	Major
		Resettlement related issues	Moderate
		Land take	Moderate

Potential project activities and associated p	otential adverse environmental and social impact issues
i otomina project activities and associated p	

No	Projects and	Potential Major Environmental and	Environmental
	Associated Activities	Social Impact Issues	Significance
3	Irrigation canals	Water pollution	Moderate
		Flooding	Moderate
		Alteration of hydrological regime	Moderate
		Destruction of flora and fauna habitat	Moderate
		Changes in biodiversity	Moderate
		Resettlement related issues	Moderate
		Water related diseases	Major
		Land take	Moderate
4	Access roads	Dust and noise pollution	Major
		Water pollution	Moderate
		Solid waste disposal	Moderate
		Waste oil/ fuel disposal	Moderate
		Public health and safety	Major
		Traffic congestion and delays	Minor
		Land take	Minor
5	Power supply	Land take	Minor
		Resettlement related issues	Minor
		Air quality deterioration	Minor
		Noise/ vibration	Moderate
		Public safety	Minor
		Fire management	Moderate
6	Plantation	Water pollution	Major
	development	Soil erosion	Major
	(agricultural fields)	Flooding	Moderate
	(C)	Alteration of hydrological regime	Moderate
		Destruction of flora and fauna habitat	Major
		Changes in biodiversity	Major
		Resettlement related issues	Major
		Soil and land degradation	Major
		Agro chemical usage	Major
		Pest management	Major
		Groundwater pollution	Moderate
		Micro climate changes	Moderate
		Salinization	Major
		Fire management (bush fire)	Major
7	Agro-processing	Land clearing- vegetation loss	Moderate
-	facilities	Air quality deterioration	Minor
		Noise	Moderate
		Water pollution	Major
		Changes in aquatic life and habitat	Major
		Occupational safety	Major
		Public safety	Major Moderate
		Solid waste disposal	Major
	l Impact	sona wasa aisposa	major

No	Projects and	Potential Major Environmental and	Environmental
	Associated Activities	Social Impact Issues	Significance
8	General	Livelihood loss	Major
		Community disruption	Moderate
		Cultural heritage site	Moderate
		Increase in women work burden	Moderate
		Loss of land for women	Moderate
		Loss of land for land-poor	Major
		Loss of access to non-cash or food crops-	Moderate
		medicinal plots	
		Exclusion of community voice in	Major
		transactions between investors and	
		traditional authorities	

Environmental and Social Mitigation Principles

This ESMF considers a number of mitigation and enhancement measures and also principles for implementation to ensure that GCAP becomes socially acceptable, environmentally sound and sustainable. The measures include:

- Mitigation principles for the effects of land acquisition
- Rural economy enhancement principles;
- Population influx control principles;
- HIV / AIDS prevention and management principles;
- Socio-cultural conflicts prevention principles;
- Gender and vulnerable groups impacts mitigation principles;
- Air quality control principles;
- Health and safety principles;
- Water resources protection principles;
- Wildlife habitat protection principles;

ESMF Implementation

The successful implementation of the ESMF depends on the commitment of MoFA and related institutions, the capacity within the institutions and the appropriate and functional institutional arrangements among others. The MoFA, GIDA, Lands Commission, MESTI, MoF and EPA have been involved in the preparation and the review of the ESMF. The key ESMF implementation areas and the relevant institutional roles as well as the institutional arrangement and collaboration for successful implementation of the ESMF of the GCAP have been determined and outlined. The E&S monitoring and reporting roles and responsibilities within institutions and among the stakeholders have been mapped out.

Environmental and Social Management Plan

A social and environmental screening process, selection and evaluation of GCAP sub-

projects are required to manage both environmental and social aspects of these activities, preferably in a participatory manner with beneficiary communities, including women and vulnerable groups. MoFA will use this checklist to screen all potential projects and report accordingly as part of the usual project formulation (feasibility phase) exercise.

No.	Stage	Institutional responsibility	Implementation responsibility
1.	Screening of sub-projects to assist in	MoFA	Social and
	determining level of environmental and		Environmental
	social assessment required		Specialists
2	Statutory Registration of projects with EPA	MoFA	Social and
			Environmental
			Specialists
3.	Determination of appropriate	EPA/ MoFA	Social and
	environmental and social assessment level/		Environmental
	category		Specialists
4	Selection validation	World Bank	Social and
			Environmental
			Specialists
5.	If ESIA is necessary		
5.1	Preparation of Terms of Reference (TOR)	MoFA	Social and
5.1	reparation of remis of Reference (TOR)	WOLA	Environmental
			Specialists
5.2	Selection of Consultant	MoFA/GCAP	Procurement
5.2	Selection of Consultant	Procurement Unit	Specialist,
			Social and
			Environmental
			Specialists
5.3	Realization of the ESIA, Public	Consultancy firm/	Social and
	Consultation and participation, Integration	Contractor	Environmental
	of environmental and social issues and		Specialists
	mitigations into project designs, and in		Procurement
	tendering/bidding documents		Specialists
6.	Review and Approval	EPA/ World Bank	-
7.	Participatory Public Consultation and	MoFA/EPA/World	Social and
	disclosure	Bank	Environmental
			Specialists, ESIA
			Consultant
8.	Implementation of environmental and	Sub-project	Social and
	social assessment and management plan	beneficiaries	Environmental
			Specialists
9.	Development of participatory monitoring	MoFA	Environmental and
	indicators		Social Specialists,

No.	Stage	Institutional responsibility	Implementation responsibility
			M&E Specialist, ESIA
			Consultant
10.	Surveillance and participatory monitoring	MoFA//EPA/ World	Social and
		Bank	Environmental
			Specialists, M&E
			Specialist

Participatory Monitoring Plans and Indicators

Participatory Monitoring Plans have been developed to support the implementation at the project level. These are given in the report and include description of the impact issues, proposed mitigation actions, monitoring indicators, verification, and responsibilities of all parties involved in the GCAP projects.

Institutional capacity

The capacity building requirements will mostly be in the form of training programs. Training will target staff of GIDA, MoFA, Private Irrigation Scheme Managers, Water Users Associations as well as GCAP beneficiary farmers. A number of key capacity building areas have been identified which are aimed at enhancing sustainable performance of GCAP investments once the project folds up. Among others, trainings will include the following areas:

- EPA permitting processes;
- Environmental and Social Screening Checklist
- Completion of EPA EA Registration Forms
- Preparation of Terms of Reference for ESIA;
- Health and Safety;
- Emergence Responses;
- Environmental and Social Clauses in Contractors' contract and bidding documents.

The original ESMF made budgetary allocations for the full implementation and that budget will continue as this AF does not include new activities outside of the original scope of the project. Per the original arrangements, the amounts needed will be financed as part of the relevant project component.

Public consultation and Participation / Citizen Engagement

Two sets of consultations have so far taken place on this ESMF. The first was during the preparation of the original project which involved one-on-one consultation with persons and institutions and additional two (2) public consultation workshops held in the Accra Plains and Tamale (SADA regions). The workshops alone recorded over 105 attendees including representatives from farming communities, NGOs and the EPA.

The second set of consultations occurred as part of the second restructuring of the project to inform stakeholders of proposed changes to the original project and how that affect the original ESMF. Updates made on the original ESMF were discussed and stakeholders were

granted the opportunity to express their concerns. This set of consultations has so far been done with a few stakeholders comprising the Ghana Irrigation Development Authority (GIDA) and some project communities within the Accra Plains. A plan for further stakeholder consultations has been included in this report.

LIST OF ABBREVIATIONS

EC	Energy Commission
ESIA	Environmental and social impact Assessment
EPA	Environmental Protection Agency
ESMF	Environmental and Social Management Framework
ESMP	Environmental and Social Management Plan
GCAP	Ghana Commercial Agriculture Project
GIDA	Ghana Irrigation Development Authority
GIPC	Ghana Investment Promotion Councli
GoG	Government of Ghana
IEA	Institute for Economic Affairs
IFF	Infrastructure Finance Facility
LVB	Land Valuation Board
MDAs	Ministries, Departments and Agencies
MESTI	Ministry of Environment, Science, Technology and Innovations
MoFA	Ministry of Food and Agriculture
MoFEP	Ministry of Finance and Economic Planning
NDPC	National Development Planning Commission
NGO	Non-Governmental Organisation
PPP	Public Private Partnership
PURC	Public Utilities Regulatory Commission
RCC	Regional Coordinating Council
RPF	Resettlement Policy Framework
SADA	Savannah Accelerated Development Authority
VRA	Volta River Authority
WB	World Bank
WRC	Water Resources Commission

Table of Contents

EXECUTIVE SUMMARY	1
LIST OF ABBREVIATIONS	11
List of Figures	13
List of Tables	13
 1.0 INTRODUCTION 1.1 Purpose of the ESMF 1.2 Rationale for the ESMF	15 16
 2.0 DESCRIPTION OF THE GHANA COMMERCIAL AGRICULTURE PROJECT (GCAP 2.1 Background 2.2 Development Objective and Rationale	18
 3.0 POLICY, LEGAL AND INSTITUTIONAL FRAMEWORK	22 22 24 26 28 29
 4.0 ENVIRONMENTAL AND SOCIAL BASELINE CONDITIONS OF PROJECT AREAS 4.1 Methodology for Data Collection	31 31 32
 5.0 POTENTIAL ENVIRONMENTAL AND SOCIAL IMPACTS AND SIGNIFICANCE 5.1 Methodology for Impact Identification	66 66 67
6.0 MITIGATION GUIDELINES6.1 Mitigation considerations and options	72
 7.0 ENVIRONMENTAL AND SOCIAL MANAGEMENT FRAMEWORK 7.1 The Environmental and Social Screening Process 7.2 ESIA Procedure to be followed for GCAP Projects 7.3 Environmental and Social Monitoring and Reporting 	79 80
8.0 INSTITUTIONAL CAPACITY FOR ESMF IMPLEMENTATION	

8.1 Institutional roles and responsibility in the ESMF Implementation	93
8.2 Capacity Building Requirements	
8.3 Budgetary provisions	
9.0 PUBLIC CONSULTATIONS AND PARTICIPATION AND INFORMATION	
DISCLOSURE	97
9.1 Stakeholder consultations and Participation/ Citizen Engagement	
9.2 ESMF Disclosure	
10.0 GRIEVANCE REDRESS MECHANISM	99
11.0 REFERENCES AND BIBLIOGRAPHY	101
ANNEXES	102

List of Figures

Figure 1: Project Regions under GCAP	
Figure 2: Annual Rainfall (1961-200) for Ada Station	
Figure 3: Annual Rainfall Akuse (1945-1990).	
Figure 4: Land uses in the 5000 hectare portion of the Project Area covered by the STUI	OI Study.

List of Tables

Table 1: Summary of World Bank Safeguards Policies	.29
Table 2: Mean monthly temperature recorded in the project area (°C)	
Table 3 Monthly evaporation recorded in the project area (mm/day)	
Table 4: Monthly potential evapotranspiration recorded in the project zone (mm/day)	.35
Table 5: Average monthly sunshine recorded by the project area synoptic stations (hours/day)	.35
Table 6: Monthly relative humidity recorded in the project area (%)	.35
Table 7: Fish Species in the Water Bodies in the Project Zone.	.42
Table 8: Livestock population in the North Tongu District	.44
Table 9: Estimated Birth, Mortality and Growth rates for Livestock Species Reared in the North	
Tongu District in 2008	.45
Table 10: Average Herd and flock sizes of livestock in the Project Area	.45
Table 11 Population of settlements within the 5,000ha studied by STUDI (2009)	.47
Table 12: Population Projections for the Project Zone (2014 - 2044)	.48
Table 13 Land uses within the 5000ha portion of the Project Area covered by the STUDI study	48
Table 14 Enrolment in Primary Schools in the Project Zone	.49
Table 15 Enrolment in Junior High Schools in the Project Zone	.50
Table 16 Project associated activities	.66
Table 17: Potential project activities and associated potential adverse environmental and social	
impact issue	.70
Table 18: Mitigating Potential Environmental and Social Impacts/Concerns	.73
Table 19: Summary of the Social and Environmental Screening Process and Responsibilities	.83
Table 20: Project monitoring indicators and responsibilities	.89
Table 21: Planned Consultations on the ESMF	
Table 22: Grievance Redress Mechanism 1	00

1.0 INTRODUCTION

Modernizing agriculture remains the overarching theme of Ghana's agricultural policy as well as the new Public Private Partnership (PPP) programme. It focuses on a stronger role for the private sector in transforming agriculture from a low-productivity subsistence- based sector to one characterized by high-productivity, integrated value chains, and extensive value addition. Government interventions are focused on the enabling environment and other targeted measures to facilitate such investment, alongside more direct interventions targeted at food insecure areas.

A major thrust of the new approach centres on enhancing the role of commercial agriculture and strengthening agricultural value chains. Under the programme the Government is seeking to broaden and deepen private sector investment in agriculture - noting that it is already occurring but can be augmented - in the following ways:

- Additional large-scale commercial farms in the cereals sector has the potential to utilize large tracts of unutilized land to meet domestic consumer demand (rice, white maize) and as lower-cost imports to the poultry industry (yellow maize) and, ultimately, for export to the region.
- There are additional opportunities for multinational investors to expand the horticulture sector, given Ghana's established market presence in Europe and favorable geographical position, to raise export revenues.
- Additional agro-processing especially in the horticulture sector can provide alternative markets to local production that is unable to meet European requirements (tastes or standards) and create jobs.
- More private input dealers can extend the availability of seeds and fertilizer to raise productivity across the sector.
- Additional private enterprises engaged in the marketing and processing of food staples for local consumption, for instance by aggregating output from small-holders for bulk distribution and processing to generate economies of scale in the value chain.

The Government of Ghana in 2012 received a credit from the International Development Agency (IDA - World Bank Group) to finance the preparation and implementation of the Ghana Commercial Agriculture Project (GCAP). The project implementation is under the overall responsibility of the Ministry of Food and Agriculture (MoFA). The original project development objective (PDO) was to improve the investment climate for agri-business and establish inclusive PPPs aimed at increasing on-farm productivity and value addition in selected value chains in the Accra Plains and the Northern regions comprising the Savannah Accelerated Development Authority (SADA).

In November 2015, GCAP was restructured and the PDO was revised as "to improve agricultural productivity and production of both smallholder and nucleus farms in selected project intervention areas with increased access to reliable water, land, finance, and agricultural

input and output markets". Consequently, project components were increased from four (4) to seven (7) with components 5, 6 and 7 being the additional ones as follows: (i) Component 1: Strengthening investment promotion infrastructure, facilitating secure access to land; (ii) Component 2: Securing PPPs and small-holder linkages in the Accra Plains; (iii) Component 3: Securing PPPs and small-holder linkages in the SADA Zone; (iv) Component 4: Project management, monitoring and evaluation; (v) Component 5: Investments in physical rehabilitation and modernization of selected public irrigation and drainage infrastructure; (vi) Component 6: Restructuring and strengthening of public irrigation and drainage institutions; and (vii) Component 7: Development of Water Users' Associations and private scheme management entities.

Currently, due to new developments, challenges in project implementation, and changes in the priorities of the Government of Ghana, a second restructuring is proposed to enable the project fully complete the rehabilitation and modernization of four main irrigation schemes and selected high impact small-scale schemes to ensure it achieves its development objectives.

The proposed restructuring will entail the following changes: (i) Provision of additional credit; (ii) An extension of the Closing Date by fifteen (15) months from September 30, 2019 to December 31, 2020; (iii) Simplification of the structure of the project by reducing the number of components from seven (7) to four (4) components; (iv) Simplification of the project disbursement categories from the current fourteen (14) to four (4); (v) Reallocation of credit proceeds; (vi) Changes to some of the outcome indicators and targets in the Results Framework; and (vii) An amendment in the Financing Agreement for the IDA Credit to provide 100% IDA financing.

The anticipated sub-project activities under the proposed restructuring will have impacts ranging from small scale and site specific to larger infrastructure investment projects associated with category A projects of the World Bank. Also, they may trigger sections of the Environmental Assessment Regulations of the Ghana Environmental Protection Agency (EPA).

Since an Environmental and Social Management Framework (ESMF) was prepared at the commencement of the GCAP, it is important that the original report is updated to reflect and respond to new demands of the current proposed restructuring.

This updated ESMF takes into consideration the range of project activities and institutional arrangements for project implementation. Specifically, the focus is on project components and associated activities and institutional and implementation arrangements for the ESMF.

1.1 Purpose of the ESMF

The general framework for the assessment and management of environmental and social safeguards of developments/projects in Ghana is provided in the Environmental Assessment (EA) Regulations - Legislative Instrument (LI) 1652. Some development partners however, have their respective Environmental and Social (E&S) safeguards procedures and policies which must be followed for projects funded by them. As part of the funding arrangements for the GCAP therefore, the World Bank's E&S safeguards policies (OP/BP 4.01) must apply. This requires the preparation of an Environmental and Social Management Framework (ESMF).

The features of the GCAP which make an ESMF the appropriate requirement under the Bank's OP/BP 4.01 are listed below. The GCAP has:

- A number of sub-projects and components;
- Various developmental stages to be carried out in modules;
- Sub-projects spread over a wide geographic area (at least regions components);
- Implementation phases and duration spread over years; and
- Design of some of the sub-projects and exact locations for implementation, as well as impacts are not yet determined at this stage.

These attributes are typical of a program-type undertaking for which the appropriate level of EA is the Strategic Environmental and Social Assessment (SESA) under the Ghana EA Procedures. The term ESMF is used by the World Bank to depict operations with multiple sub-projects, various phases and spread over a long period - similar in concept to SESA.

According to the EA Regulations of Ghana "provision of irrigation facilities, post-harvest infrastructure and agro-processing and the likely associated activities comprising dam and road construction, extension of power supply from the existing national grid, river diversions, water abstraction, construction of irrigation canals, plantation development (agricultural fields), construction of storage facilities, installation of machinery and waste disposal" are undertakings that require registration and an environmental permit [LI 1652: Schedule 1, Regulation 1, Sub-Section 23 (a)]. The GCAP is classified as Category A under the World Bank's EA Procedures.

The ESMF spells out the E&S safeguards, institutional arrangements and capacity required to use the framework. This ensures that sub-projects under the GCAP meet the national and local E&S requirements, and also consistent with OP/BP 4.01 and OP/BP 4.12 (of the Bank). The ESMF sets out principles and processes within which the sub-projects are implemented agreeable to all parties. The other objectives of the ESMF include:

- Assessment of potential adverse E&S impacts commonly associated with the subprojects and the way to avoid, minimize or mitigate them;
- Establishment of clear procedures and methodologies for the E&S planning, review, approval and implementation of sub-projects;
- Development of an EA screening/initial assessment system to be used for subprojects; and
- Specification of roles and responsibilities and the necessary reporting procedures for managing and monitoring sub-project E&S concerns.

1.2 Rationale for the ESMF

The Ghana Environmental Assessment Regulation 1999, LI 1652 provides the list of projects for which Environmental and Social Impact Assessment (ESIA) is mandatory. A number of sub-projects under GCAP mostly fall under this category. In addition, they are also World

Bank Category A Projects. Currently, not all sub-projects have been clearly identified, hence an ESMF provides a general impact identification framework to assist project implementers to screen sub-projects and institute measures to address adverse environmental and social impacts. Specific information on country- wide project locations, land requirements, biophysical features etc. when known at a later stage will trigger the preparation of Environmental and Social Impact Assessment (ESIA) reports.

1.3 Approach for the preparation of ESMF

This ESMF has been prepared in accordance with applicable World Bank safeguards policies and Ghana environmental assessment guidelines, which involve the following activities:

- Data gathering;
- Participatory public consultations and discussions with relevant sector institutions, including non- governmental organizations (NGOs);
- Data collection and analysis consisting of literature reviews; environmental and social screening and scoping studies; determination of potential impacts; identification of impacts mitigation measures; preparation of an Environmental and Social Management Plan (ESMP); and preparation of sub-project guidelines.
- Workshops
- Review of comments from stakeholders; and
- Preparation and submission of reports.

2.0 DESCRIPTION OF THE GHANA COMMERCIAL AGRICULTURE PROJECT (GCAP)

2.1 Background

The Government of Ghana is adopting a new approach of public-private partnerships (PPPs) in which complementary and targeted public support serves to facilitate private investment in the agriculture sector. A major thrust of the new approach centres on enhancing the role of commercial agriculture and strengthening agricultural value chains. Under the program the Government is seeking to broaden and deepen private sector investment in agriculture - noting that it is already occurring but can be augmented in many ways.

Innovative institutional arrangements between large(r) scale investors and small-holders can generate mutual benefits and provide effective mechanisms for bolstering smallholder productivity. For instance, out-grower schemes provide linkages between vertically integrated plantations and surrounding small-holders. Contract farming arrangements can provide benefits for input and output dealers and small-holder farmers. To this end, the Government is keen to develop the agricultural sector through public private partnership and provide support to encourage the development of nucleus investment arrangements for the benefit of local smallholder farmers.

2.2 Development Objective and Rationale

The proposed second restructuring suggests to remove the reference to increased access to reliable water, land, finance and agricultural input and output markets from the current Project Development Objective (PDO) as these mainly define the interventions undertaken by the project to achieve the development objective. The proposed PDO for the second restructuring is therefore "to improve agricultural productivity and production of both smallholder and nucleus farms in selected project intervention areas of Ghana".

The main outcome of the project would be an improved investment climate that delivers more - and more inclusive - private sector investment in agriculture.

The proposed project is based on the following key rationale:

- Support and strengthen the Government's ability to promote a sound enabling environment for commercial agriculture investment (large and small; foreign and domestic)
- Address the fragmented nature of existing policy and capacity by consolidating core functions into a streamlined institutional structure (perhaps a one-stop-shop).
- Adoption of an inclusive nucleus-outgrower model of farming with commercial orientation.
- Social and environmental issues to be at the core of the project, with all commercial agriculture investments to adhere to national and World Bank standards.

2.3 Project Scope

The proposed second restructuring will have four (4) components:

1. <u>Component 1</u>: Facilitating investment promotion in commercial agriculture: This component has three sub-components/key activities: (i) Investment promotion and investment climate; (ii) improving land governance in support of inclusive land access; and (iii) support for out-grower arrangements.

No changes are envisaged under this component. However, activities aimed at attracting private sector investment in the rehabilitated irrigation schemes will be strongly promoted with the help of the International Finance Corporation (IFC) working in collaboration with the Ghana Investment Promotion Agency (GIPC), the Ministry of Food and Agriculture (MOFA) and the Ghana Irrigation Development Authority (GIDA).

2. <u>Component 2</u>: Promoting private sector investments and small-holder linkages in selected areas: This component is the result of the merger of the current components 2 and 3 and the new proposed component will have three sub-components as follows: (i) Sub-component 2.1: Securing PPPs and Smallholder Linkages in the Accra Plains; (ii) Sub-component 2.2: Securing PPPs and Smallholder Linkages in the SADA Zone; and (iii) Sub-component 2.3: Supporting the Planting for Food and Jobs (PFJ) Program.

The interventions supported under this component are meant to promote sustainable land use and enhanced food security (i.e. through improved rainfed crop production technologies, rehabilitation and construction of agricultural storage infrastructure and support for commercial seed production, including targeted support for climate smart agricultural technologies focusing on the drier parts of the northern regions of the country.

For the second restructuring, the following interventions are proposed under this component:

- Financing of feasibility studies for the Government's proposed Pipeline Irrigation Water Transmission Project which Government would like to explore as part of its efforts to scale-up irrigation development in the country;
- Provision of additional support to farmers under the matching grants scheme to complement the completed interventions which have been successful;
- Provision of technical assistance to improve the capacity of farmers who have been supported with matching grants to construct storage infrastructure to ensure best practices in post-harvest management;
- Enhancement of business development services, including developing private sector agricultural service provision capacity in such services as mechanical cultivation, access to off-grid energy sources (on demand-driven basis and on a small-scale pilot basis to learn lessons for further scaling-up) and provision of technical advisory services;
- Support to activities that focus on supporting commercial seed production, including climate-smart agriculture (CSA) technologies and monitoring & evaluation of PFJ to ensure that activity implementation is in line with the sector goals and objectives.

3. Component 3: Rehabilitation and modernization of irrigation schemes and reforming of irrigation institutions and management: This component is made up of the merger of components 5, 6 and 7 under the current project. The original project design entailed that the rehabilitation and modernization of the selected public irrigation and drainage infrastructure would be undertaken by Government and the private sector (under PPP arrangements). During the first restructuring, when it was clear that the idea of the PPPs would not materialize, this component was introduced to allow the Government to fully finance the rehabilitation and modernization of the selected irrigation and drainage infrastructure using the project resources. The project's support towards the rehabilitation and modernization of irrigation and drainage infrastructure will help to reduce farmers' exposure to the risk of drought. This component has three sub-components as follows: (i) Rehabilitation/modernization of Irrigation Sub-component 3.1: and Drainage Infrastructure; (ii) Sub-component 3.2: Restructuring and Strengthening of Public Irrigation and Drainage Institutions; and (iii) Sub-component 3.3: Development of Water-Users Associations and Private Scheme Management Entities

<u>Under the sub-component 3.1:</u> Rehabilitation/modernization of Irrigation and Drainage Infrastructure, the project has supported the preparation of detailed technical designs, cost estimates, construction drawings, bidding documents, safeguard documents (ESIAs and ESMPs) which are required for the physical rehabilitation/modernization of four large irrigation schemes namely Kpong Left Bank Irrigation Scheme (KLBIP), Kpong Irrigation Scheme (KIS), respectively located on the left and right banks of the Volta River below the Kpong dam in the Accra Plains; Tono and Vea Irrigation schemes both located in the Upper Eastern region (i.e. SADA Zone) of Ghana. The project will also support the preparation of detailed designs, cost estimates, construction drawings, bidding documents, safeguard documents for selected small-scale schemes in some parts of the country. For the six smallscale schemes proposed to be supported, the project will review their scope in view of the availability of resources and potential of the selected schemes to generate substantive returns. All the funds being requested form the Additional Financing (AF) are allocated to the activities under this sub-component.

Additional activities to be undertaken under Component 3 of the proposed second restructuring will include the following:

- Completion of outstanding activities towards the reforming of two public irrigation and draining institutions namely, the Ghana Irrigation Development Authority (GIDA) and Irrigation Company of Upper Region (ICOUR);
- > Establishment and operationalization of Water Users Associations; and
- Establishment and Operationalization of Private Scheme Management Entities

<u>Component 4</u>: Project management and monitoring and evaluation: This component will cater for salaries and operational expenses of the Project Implementation Unit (PIU). The existing structure will be maintained as much as possible, based on business need as the project progresses. In order to strengthen the project's oversight by MOFA, the

Ministry has proposed new arrangements to strengthen coordination and alignment of projects with the overall sector programs.

3.0 POLICY, LEGAL AND INSTITUTIONAL FRAMEWORK

The environmental policy and EA legislation and procedures of Ghana and those of the World Bank, which are relevant to the GCAP are outlined here. In principle, the two sets of policies and procedures on environmental and social assessment are similar in many respects.

3.1 Emergence of National Environmental Policies and Legislations

The environmental policy of Ghana formulated in the National Environmental Action Plan (NEAP) of 1991 hinges strongly on 'prevention' as the most effective tool for environmental protection. The policy aims at a sound management of resources and environment, and the reconciliation between economic planning and environmental resources utilization for sustainable national development. It also seeks among others, to institute an environmental quality control and sustainable development programs by requiring prior EA of all developments, and to take appropriate measures to protect critical eco-systems, including the flora and fauna they contain against harmful effects, nuisance or destructive practices. The adoption of the NEAP led to the enactment of the EPA Act 1994 (Act 490); and subsequently the passing of the Ghana EIA Procedures into the EA Regulations, 1999 (LI 1652).

3.2 National and Sector Policy Framework

Medium Term National Development Policy Framework (Ghana Shared Growth and Development Agenda- GSGDA)), 2010 to 2013

There have been several policies and programmes to accelerate the growth of the economy and raise the living standards of Ghanaians in the past which have been pursued with varying degrees of success. These include Ghana Vision 2020: The First Step (1996-2000); the First Medium-Term Plan (1997- 2000); Ghana Poverty Reduction Strategy (2003-2005); and the Growth and Poverty Reduction Strategy (2006-2009). In many respects, this medium-term development policy framework seeks to address the challenges and setbacks of the immediate past. It is also programmed to accelerate employment creation and income generation for poverty reduction and shared growth.

PPP Policy Document, 2011

The Ministry of Finance and Economic Planning (MoFEP) has developed a PPP policy document to guide the implementation of public-private partnership projects in Ghana. The document recognizes that Ghana urgently requires to improve upon its infrastructure to sufficiently fit into its middle-income status. The required investments are vast and the involvement of the private sector to share in some of the traditional responsibilities of the public sector is therefore vital. The required infrastructure may include roads, power, rail, water and sanitation, sea and airports, among others.

National Environment Related Policies

Although no one comprehensive legislation exists in Ghana dealing with the protection of

biodiversity, there are several pieces of biodiversity-related and natural/environment resources sector-based legislation. Since the 1990s Ghana has developed a number of policies and legislation, regulations and procedures aimed at ensuring that the management of biological resources and the environment is sound and sustainable. Among these are the Wildlife Conservation Regulations of 1971 (LI 685), National Environmental Policy (1991), National Environmental Action Plan (1991), Forestry and Wildlife Policy (1994), Environmental Protection Agency Act of 1994 (Act 490), Forestry Development Master Plan (1996), Draft National Biodiversity Strategy and Action Plan (1998), Environmental Assessment Regulations of 1999 (LI 1652), and National Land Policy (1999).

National Land Policy (NLP)

The National Land Policy is supportive of the Northern Savanna Biodiversity Conservation Project (NSBCP), providing a framework for most of the land conservation activities identified under the components of the project. The NLP provides for the full recognition of protected area systems (PAS) and lands outside PAS for ecosystem maintenance and biodiversity conservation.

Forest and Wildlife Policy

The Forest and Wildlife Policy of 1994 aims at conservation and sustainable development of the nation's forest and wildlife resources for maintenance of environmental quality and perpetual flow of optimum benefits to all segments of society. Specifically, the policy will, among others, ensure that the country's permanent estate of forest and wildlife resources are managed and enhanced for preservation of vital soil and water resources, conservation of biological diversity and the environment and sustainable production of domestic and commercial produce.

National Environmental Policy/Action Plan

The policy aims at ensuring a sound management of resources and the environment, and to avoid any exploitation of these resources in a manner that might cause irreparable damage to the environment. Specifically, it provides for maintenance of ecosystems and ecological processes essential for the functioning of the biosphere, sound management of natural resources and the environment, and protection of humans, animals and plants and their habitats. The policy objectives are clearly in line with the project component objectives.

Food and Agriculture Sector Development Policy (FASDEP II), 2007

The revised policy (FASDEP II) emphasizes the sustainable utilization of all resources and commercialization of activities in the sector with market-driven growth in mind. It however targets fewer commodities for food security and income diversification, especially of resource poor farmers. Enhancement of productivity of the commodity value chain, through the application of science and technology, with environmental sustainability is emphasized. Greater engagement of the private sector and collaboration with other partners will be pursued to facilitate implementation of policies.

Occupational Safety and Health Policy of Ghana (Draft)

The policy statement of the OSH Policy (draft 2004) is: 'to prevent accidents and injuries arising out of or linked with or occurring in the course of work, by minimizing as far as reasonably practicable the cause of the hazards in the working environment and, therefore the risk to which employees and the public may be exposed'. The policy is derived from provisions of the International Labour Organization (ILO) Conventions 155 and 161. The policy document has specific sections on objectives, scope, strategies, activities promotion and awareness creation.

National Workplace HIV/AIDS Policy

The broad objectives of the policy among others, are to provide protection from discrimination in the workplace to people living with HIV and AIDS; prevent HIV and AIDS spread amongst workers; and provide care, support and counselling for those infected and affected.

Medium Term Agriculture Sector Investment Plan (METASIP)

The METASIP is the investment plan to implement the medium term (2011-2015) programs of the Agriculture Policy. The METASIP is consistent with the ECOWAS Agriculture Policy and NEPAD's Comprehensive Africa Agriculture Development Program (ECOWAP/CAADP) which provide an integrated framework to support agricultural growth, rural development and food security in the African region.

National Irrigation Policy, Strategies and Regulatory Measures, 2011

This policy addresses the problems, constraints and opportunities, which cut across the whole irrigation sub-sector; and specifically, for informal, formal and commercial irrigation towards ensuring putting an area of 50,000ha under irrigation in the medium term. Thus, the policy is designed to open up the investment space for intensified and diversified irrigated crop production in Ghana where there is clear comparative and competitive advantage.

3.3 Regulatory Framework

Ghana Investment Promotion Centre Act 1994, Act 478

The Ghana Investment Promotion Centre Act 1994 (Act 478) requires that every investor wishing to invest in the country must in its appraisal of proposed investment projects or enterprises, "...have regard to any effect the enterprise is likely to have on the environment and measures proposed for the prevention and control of any harmful effects to the environment...".

Environmental Protection Agency Act 1994, Act 490

The Environmental Protection Agency (EPA) Act 1994 (Act 490) gives mandate to the Agency to ensure compliance of all investments and undertakings with laid down Environmental Assessment (EA) procedures in the planning and execution of development projects, including compliance in respect of existing ones.

Environmental Assessment Regulations 1999, LI 1652

The Environmental Assessment Regulations 1999 (LI 1652) enjoins any proponent or person to register an undertaking with the Agency and obtain an Environmental Permit prior to commencement of the project.

Fees and Charges (Amendment) Instrument 2015, LI 2228

The Fees and Charges (Amendment) Instrument, 2015 (LI 2228) stipulates the fees and charges to be paid by proponents with respect to Environmental Permits and Certificates.

Water Resources Commission Act 1996, Act 522

The Water Resources Commission (WRC) Act 1996 (Act 522) establishes and mandates the WRC as the sole agent responsible for the regulation, management and utilization of water resources and for the co-ordination of any policy in relation to them. The Commission does this through the granting of water rights to potential water users.

Water Use Regulations 2001, LI 1692

The Water Use Regulations 2001 (LI 1692) enjoins all persons to obtain Water Use Permits from the Water Resources Commission for commercial water use. The Commission is also mandated to request for evidence that an environmental impact assessment or an environmental management plan has been approved by the EPA before issuance of the Water Use Permit.

Ghana Water Company Limited Act 1993, Act 461

The Ghana Water Company Limited (GWCL) Act 1993 (Act 461) mandates the GWCL to provide, distribute and conserve the supply of water in Ghana for public, domestic and industrial purposes

The Local Governnce Act 2016, Act 936

The Local Governance Act 2016 (Act 936) empowers the Assemblies to establish Waste Management Departments to be responsible for the development and management of waste disposal sites within their areas of jurisdiction.

Factories, Offices and Shops Act 1970, Act 328

The Factories, Offices and Shops Act of 1970 (Act 328) requires all proponents to register every factory with the Chief Inspector of Factories Inspectorate Division.

The New Labour Act 2003, Act 651

Section 118(1) of the New Labour Act 2003 (Act 651) stipulates that it is the duty of an employer to ensure that every worker employed works under satisfactory, safe and healthy conditions.

The Fire Precaution (Premises) Regulations 2003, LI 1724

The Fire Precaution (Premises) Regulations 2003 (LI 1724) requires all premises intended for use as workplaces to have Fire Certificates.

The Constitution of the Republic of Ghana 1992

The Constitution of the Republic of Ghana 1992 makes provisions that protect the right to private property and sets principles under which citizens may be deprived of their property in the interest of the public.

The State Lands Act 1962, Act 125

The State Lands Act 1962 (Act 125) has vested authority in the President of the Republic of Ghana to acquire land for the public interest via an executive instrument.

Labour Act

The purpose of the Labour Act, 2003 (Act 651) is to amend and consolidate existing laws relating to labour, employers, trade unions and industrial relations. The Act provides for the rights and duties of employers and workers; legal or illegal strike; guarantees trade unions and freedom of associations, and establishes the Labour Commission to mediate and act in respect of all labour issues. Under Part XV (Occupational Health, Safety and Environment), the Act explicitly indicates that it is the duty of an employer to ensure that every worker works under satisfactory, safe and healthy conditions.

3.4 Institutional framework

Ministry of Food and Agriculture (MoFA)

The Ministry of Food and Agriculture (MoFA) is the ministry responsible for the development and growth of agriculture, including fisheries, in the country. The primary roles of this ministry are the formulation of appropriate agricultural policies, planning and coordination, monitoring and evaluation within the overall economic development. The Ghana Irrigation Development Authority (GIDA) falls under this ministry.

Ministry of Environment, Science, Technology and Innovations (MESTI)

The Ministry of Environment, Science, Technology and Innovations exists to establish a strong, national scientific and technology base for accelerated sustainable development of the country to enhance the quality of life for all. The EPA is part of this ministry.

The Environmental Protection Agency (EPA)

The EPA was established under the Environmental Protection Agency Act (Act 490 of 1994) as the leading public body responsible for the protection and improvement of the environment in Ghana. It is responsible for enforcing environmental policy and legislation, prescribing standards and guidelines, inspecting and regulating businesses and responding to emergency incidents. It is responsible for issuing environmental permits and pollution abatement notices for controlling waste discharges, emissions, deposits or others sources of pollutants and issuing directives, procedures or warnings for the purpose of controlling noise. The EPA has the authority to require an ESIA and is responsible for ensuring compliance with ESIA procedures.

Ministry of Local Government and Rural development (MLGRD)

The Ministry of Local Government and Rural Development exists to promote the

establishment and development of a vibrant and well-resourced decentralized system of local government for the people of Ghana to ensure good governance and balanced rural based development.

The National Sustainable Land Management Committee (NSLMC)

The National Sustainable Land Management Committee (NSLMC) was established in 2007 to have a policy leadership and coordination role for sustainable land management issues at the national level. It brings together senior technical representatives of the Ministry of Environment, Science, Technology and Innovations (represented by the Environmental Protection Agency), the Ministry of Finance & Economic Planning, the Ministry of Food & Agriculture, the Ministry of Land & Natural Resources (represented by the Forestry Commission), the Water Resources Commission, the Ministry of Energy (represented by the Energy Commission), and an NGO representative from Friends of the Earth, Ghana. The Environmental Protection Agency acts as the Secretariat to the NSLMC.

Ghana Environmental Conventions Coordinating Authority (GECCA)

Ghana Environmental Conventions Coordinating Authority (GECCA) was established under a UNDP Global Environmental Facility (GEF) project to consolidate oversight and coordination of all international environmental conventions to which Ghana is party, including the United Nations Convention on Combating Desertification. GECCA has an operational secretariat within the Ministry of Environment, Science, Technology & Innovations (MESTI), and a Project Advisory Committee (PAC), comprising representatives of 14 key stakeholders, including all key Ministries involved in implementing sustainable land management activities. The PAC is empowered to establish sub-groups for oversight of specific conventions or technical areas. At the senior policy level, the PAC has recourse to the Inter-Ministerial Policy Committee on environment, including key ministers and chaired by the Vice President.

Savannah Accelerated Development Authority (SADA)

The Savannah Accelerated Development Authority (SADA) is to coordinate the sustainable Northern Development Initiative (NDI) for the Northern Savanna. Following severe flooding in the north in 2007, 2008 and 2009, the NDI strategy was approved by Parliament in December 2009 as a comprehensive strategy for closing the development gap with the rest of the country whilst increasing resilience to climatic extremes. SADA is overseen by a Board with a small secretariat, and have a strategy, policy and coordination mandate within the savannah ecological zone, including the three northern regions and areas of Brong-Ahafo Region. An Act establishing the Authority, its mandate and working arrangements with other MDAs will be elucidated in an Act expected to be passed by Parliament before Project Approval.

Public Institutions involved in Land Administration

The institutions include:

- Land Commission
- Land Title Registry

- Survey Department
- Land Valuation Board
- Department of Town and Country Planning
- Office of the Administrator of Stool Lands
- Ministry of Lands and Natural Resources

Customary land

Land owned customarily is governed by customary laws prescribed by the local community and therefore varies greatly from place to place. Allodial titles to stool and skin lands are vested in customary authorities and it is the highest right to ownership of land. Revenues from stool lands are administered by the Office of the Administrator of Stool Lands (OASL). Family land is vested in the head of the family, and is not subject to oversight by OASL. More details on Land acquisition are provided in the Resettlement Policy Framework (RPF).

Public land

State lands have been compulsorily acquired by government for public purposes or in the public interest and administered by the Lands Commission. Vested land is customarily owned but vested in the government which manages it on behalf of the owner (e.g. stool).

3.5 Environment and Social Assessment in Ghana

3.5.1 ESIA Procedures and Activities

The EPA Act 1994 (Act 490) provides for the establishment of an Environmental Protection Agency with functions among others, to 'advise the minister on the formulation of policies on all aspects of the environment and in particular make recommendations for the protection of the environment'. The other parts of the Act include Enforcement and Control which gives powers to the Agency to request for an ESIA; Part three establishes an Environment Fund and finally Part four describes the administration and general provisions of the Act.

Part 1 of the Environmental Assessment Regulations, 1999 LI 1652 on Environmental Permit describes undertakings requiring registration and issuance of environmental permit, as:

1. (1) No person shall commence any of the undertakings specified in Schedule 1 to these Regulations or any undertaking to which a matter in the Schedule relates, unless prior to the commencement, the undertaking has been registered by the Agency and an environmental permit has been issued by the Agency in respect of the undertaking.

2. No person shall commence activities in respect of any undertaking which in the opinion of the Agency has or is likely to have adverse effect on the environment or public health unless, prior to the commencement, the undertaking has been registered by the Agency in respect of the undertaking.'

The list of undertakings requiring environmental assessment is provided in the Annex 1 together with the list of environmentally sensitive areas (Annex 2) in which developments are to a large extent, prohibited.

The procedures establish an ESIA process to among others, provide enough relevant

information to enable the EPA to set an appropriate level of assessment of any proposed undertaking, investment or programme for the necessary review and to facilitate the decision-making process for the ESIA approval. The procedures comprise activities such as project Registration, Screening, Scoping, Environmental Impact Statement (EIS) preparation, and Public hearing. The administrative flow chart suggesting a total process time of 90 days is shown in the **Annex** 3. The procedures are statutorily recognised under the EPA Act 1994 (Act 490).

The Fees and Charges (Amendment) Instrument, 2015 (LI 2228) is an amendment to LI 1652 and provides for the substitution of regulations relating to 'fees and charges for environmental permits and certificates'.

3. 6 World Bank Safeguard Policies

The World Bank (WB) is guided by policies/ procedures to ensure a safe development of projects it is funding. The triggered WB safeguard policies are shown in **Table 1** and a summary of their core requirements is also provided. The project triggers the following safeguards policies: OPs/BPs 4.01, 4.04, 4.09, 4.11, 4.12, 4.36, 4.37, and 7.50.

Policy	Summary of core requirements	Triggered
OP 4.01 - Environmental Assessment	Screen early for potential impacts and select appropriate instrument to assess, minimise and mitigate potentially adverse impacts	Yes
OP 4.04 - Natural Habitats	Do not finance projects that degrade or convert critical habitats. Support projects that affect non- critical habitats only if no alternatives are available and if acceptable mitigation measures are in place	Yes
OP 4.09- Pest Management	Support integrated approaches to pest management. Identify pesticides that may be financed under the project and develop appropriate pest management plan to address risks	Yes
OP 4.11- Physical cultural resources	Investigate and inventory cultural resources potentially affected. Include mitigation measures when there are adverse impacts on physical cultural resources	Yes
OP 4.12- Involuntary Resettlement	Assist displaced persons in their effort to improve or at least restore their standards of living. Avoid resettlement where feasible or minimise. Displaced persons should share in project profits	Yes

Table 1: Summary of World Bank Safeguards Policies

OP 4.36- Forests	Support sustainable and conservation oriented forestry. Do not finance projects that involve significant conversion or degradation of critical forest areas	Yes
OP 4.37- Safety of dams	For existing large dams, conduct dam safety assessment, technical reviews and periodic safety inspections by independent dam safety professionals	Yes
OP 7.50- Projects on international waterways	Ascertain whether riparian agreements are in place, and ensure that riparian states are informed of and do not object to project interventions.	Yes
Access to Information	The World Bank policy on <i>Access to Information</i> sets out the policy of the World Bank on public access to information in its possession. The policy supersedes the World Bank policy on disclosure of information, and takes effect on July 1, 2010. As the Bank has long recognized, a sound, open access to information policy is fundamental to fulfilling its many roles. At the same time, the Bank has an obligation to protect the confidentiality of certain information. This policy endeavors to strike an appropriate balance. It is based on five principles: maximizing access to information; setting out a clear list of exceptions; safeguarding the deliberative process; providing clear procedures for making information available; and recognizing requesters' right to an appeals process. Following an introduction, part two sets out the core policy, and part three sets out how the Bank handles information relating to member countries and other parties, and part four sets out the implementation aspects of the policy.	Yes

3.7 WB Safeguard Policies and Ghana Regulations

If policy discrepancy exists, the World Bank policies will override that of GoG policies and regulations. The World Bank safeguards policies will be binding when implementing WB funded projects.

4.0 ENVIRONMENTAL AND SOCIAL BASELINE CONDITIONS OF PROJECT AREAS

This section presents a description of the existing environment, comprising the bio-physical and socio-economic conditions of the proposed project area.

4.1 Methodology for Data Collection

Various techniques were applied for collecting data on the project environment. These included document review, institutional consultations, focus group discussions and field surveys of the existing environment. An account of the existing physical and biological environment and socio-economic conditions (ethnic groups, culture, economic activities, etc.) were assembled. These formed a part of the baseline information and the information obtained used in the environmental analysis/assessment. Samples of the questionnaires and the outcomes of the consultations and stakeholder involvements are attached in the Annex

The description of baseline information relevant to the project covers:

- 1. The project areas;
- 2. Land use categories;
- 3. Land acquisition and tenure system;
- 4. Socio-economic;
- 5. Cultural resources;
- 6. Health;
- 7. Natural resources;
- 8. Wildlife and biodiversity;
- 9. Climate; and
- 10. Air Quality.
- 11. Hydrology of the Area
- 12. Physical environment

4.2 General

The Republic of Ghana is located between latitudes 5° 36'N and longitudes 0° 10'E. It has a total border of 2,093 km, including 548 km with Burkina Faso to the north, 688 km with Cote d'Ivoire to the west, and 877 km with Togo to the east. It has a coastline on the Gulf of Guinea, part of the Atlantic Ocean, measuring 539 km. It has an area of 239,540 sq km. The country is divided into 10 administrative regions and 170 districts.

The country is characterized by fairly low relief with few areas of moderate elevation in the north and east. The land is generally 600 meters above sea level. Physiographic regions include the coastal plains, the forest dissected plateau, and high hill tops which are important ecological subsystems in a generally undulating terrain. At the southern and northern margins of the Volta Basin, there are two prominent areas of highland – the Kwahu Plateau, and the Gambaga Escarpment. On the eastern margins of the Volta Basin is a relatively narrow zone of high mountains running in a south-west to north-east direction with the Akwapim, Buem, Togo Ranges registering the highest point (Mt. Afadjato) in the country.

Average rainfall over the country is about 1,260 mm/ year, but ranges from 890 mm/ year in

the coastal zone near Accra to 2,030 mm/year in the southwestern rainforests. The rainfall is bi-modal in the southwestern forest zone, giving a major and a minor growing season; elsewhere, a uni-modal distribution gives a single growing season from May to October. Except for the southwestern zone, the reliability of the rainfall, particularly after crop germination, is a major factor affecting crop growth and agriculture in general.

Ghana is drained by three (3) main river systems comprising the Volta, South western and Coastal River Systems. The Volta in Ghana occupies nearly two thirds (70%) of the land area of Ghana, the south western 22% and the minor coastal 8%. The areas covered by the respective river basins are described in the Table below. Global water resources are estimated at 53.2 km³ per year, consisting of 30.3 km³/year of internally produced water resource, and 22.9 km³/year of runoff from other countries.

4.3 Project Locations

The project locations are mainly within the Accra Plains and the Savannah Accelerated Development Authority (SADA) Regions. The SADA Regions comprise Upper East Region, Upper West Region, Northern Region and Upper Volta Region as demonstrated in **Figure 1**.

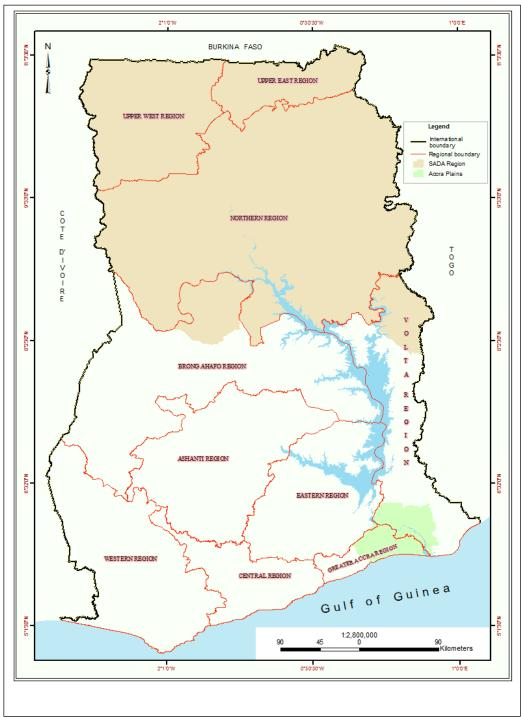


Figure 1: Project Regions under GCAP

4.3.1 Accra Plains Project Area

The Accra Plains is bounded on the west by the river Dechidaw crossing Dawhenya that extends to Kpong dam. On the south, it is bounded by Accra-Ada Highway and on the North and East by Volta region. The plains are an advantageous area for irrigation because of its proximity to major agricultural products markets and also its easy access to the port and airport facilitates export. In addition, Accra plains are drained from their eastern border by Volta River downstream of Kpong hydropower dam.

The Districts concerned by Accra Plains Irrigation Project are: Yilo Krobo District, South Tongu District, North Tongu District, Dangbe East District and Dangbe West.

Climatic Conditions

From Takoradi eastward to the Accra Plains, including the lower Volta region, rainfall averages only 750 millimeters to 1,400 millimeters a year. The average annual temperature for Ada and Akuse are 27.9°C and 22.4°C respectively. The warmest month is March with a mean monthly temperature of 29.4 °C in Ada and 23.9 °C in Akuse. The coldest month is August, corresponding to the rainy season, with an average temperature of 25.5 °C for Ada and 21.8°C for Akuse (see Table 2)

Location	Jan	Feb	Mar	Apr	May	Jun	Jul	Aug	Sept	Oct	Nov	Dec	Annual
													Average
Ada	28.1	29.3	29.4	29.1	29.5	27.2	26.1	25.5	26.3	27.7	28.7	28.3	27.9
Akuse	21.5	23.4	23.9	23.8	23.3	22.5	22	21.8	21.9	21.9	21.9	21.3	22.4

The average annual evaporation decreases from coastal station (Ada) to Akuse. Evaporation is high March for Ada and April in Akuse. The least loss of water to the atmosphere occurs in June and July for Ada and Akuse respectively. Monthly variations are very low (around 1mm/ day). These small differences indicate low seasonal variability.

Station	Jan	Feb	Mar	Apr	May	Jun	Jul	Aug	Sept	Oct	Nov	Dec	Annual
													Average
Ada	4.87	5.26	5.54	5.46	5.14	4.36	4.43	4.8	5.18	5.46	5.37	4.85	5.06
Akuse	4.11	4.59	4.87	4.9	4.77	4.11	3.94	4.06	4.3	4.75	4.62	4.15	4.43

Evapo-transpiration depends on several inter-dependant factors among which are sunshine duration, temperatures, vegetation, atmospheric circulation and continentality. The continental effect is very sharp between the coastal station (Ada) the continental stations (Akuse). The extent of the sea influence is limited to few kilometres inland (usually 6 to 9 km).

Station	Jan	Feb	Mar	Apr	May	Jun	Jul	Aug	Sept	Oct	Nov	Dec	Annual
													Average
Ada	159	159	183	169	161	134	136	140	151	173	165	155	1885
Akuse	125	131	150	139	131	107	112	118	116	125	119	115	1488

 Table 4: Monthly potential evapotranspiration recorded in the project zone (mm/day)

The annual average daily sunshine varies between 6 and 7 hours. The maximum is observed in March with 7.4 hours in Ada. The minimum occurs during the rainy season when nebulosity (cloud cover) and the relative humidity are maximum. The minimum, during the rainy season is 4.5 hours in July for Akuse and 5.4 hours in June at Akuse (see **Table 5**).

Table 5: Average monthly sunshine recorded by the project area synoptic stations (hours/day)

Station	Jan	Feb	Mar	Apr	Ma	Jun	Jul	Au	Sept	Oct	Nov	Dec	Annual
					У			g					Average
Ada	7.3	7.3	7.4	7.3	7.1	5.4	5.6	6.2	6.9	7.9	8.4	7.5	7
Akuse	6.5	6.8	6.7	6.7	6.8	5.1	4.5	4.5	5	6.8	7.5	6.8	6.1

The monthly relative humidity is consistent with the rainfall regime. It is highest (over 85%) during the major rainy season (July to September) for both weather stations as indicated in **Table 6**.

 Table 6: Monthly relative humidity recorded in the project area (%)

Station	Jan	Feb	Mar	Apr	May	Jun	Jul	Aug	Sept	Oct	Nov	Dec	Annual
													Average
Ada	80	80.5	81	82	83	85	86	86.5	85	82.5	81.5	81	82.9
Akuse	69	70	73	76	80	84	82	80	81	82	80	75	77.7

Over the 30-year period (1961-2007) annual rainfall for the Ada Station varies between 359.2 mm recorded in 1992 and 1695.0 recorded in 1968 (see **Figure 2**).

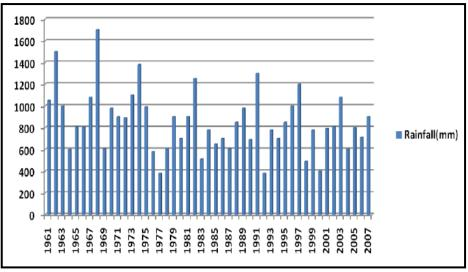


Figure 2: Annual Rainfall (1961-200) for Ada Station

The mean annual rainfall for the *station* is 853mm. From **Figure2** rainfall is unevenly distribution between years. The standard deviation from the mean is estimated to be 271.9 while the variation co-efficient and variability co-efficient are 0.32 and 4.72 respectively. There has been a general decline in annual rainfall recorded at the Akuse Station since 1998 with the notable exception being the year 2003 (see **Figure.3**).

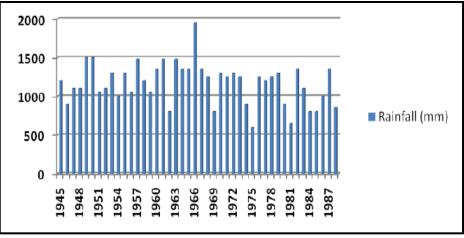


Figure 3: Annual Rainfall Akuse (1945-1990)

The mean annual rainfall over the period 1961-2007 is 1,148.4mm. The maximum and minimum annual rainfall is 1,961mm (1966) and 563mm (1975) respectively. The standard deviation, variation co-efficient and variability co-efficient are 254, 0.22 and 3.34 respectively. Based on Figures 2 and 3 there is a general decline in annual rainfall since 1960s. Annual rainfall recorded for both stations showed wide variations from the mean as indicated by the measures of dispersion. This implies an erratic rainfall pattern in the project catchment area. Under such erratic rain fall conditions irrigation systems become extremely important for crop production.

Irrigation will reduce the vulnerability of farmers to crop failure associated with unpredictable rainfall distribution.

Hydrological Conditions

The project area is well drained by account of the hydrological conditions. Major water bodies in the project sphere of influence are the Volta River, Lake Mlangui, Lake Keli, Lake Aklamador, Lake Blanor and Lake Blaque. There are a few seasonal brooks within the defined project zone with the most visible being one being River Gbabavum. The brooks are seasonal in nature. The construction of the Kpong and Akosombo dams upstream reduced the tidal level of the Volta River living behind lakes and creeks in natural depression within the original river bed.

The water bodies are drying up due to lack of flood water from the Volta River. The rivers, creeks and lakes are sources of fish, water for domestic purposes and a means of transportation for the local population. The water bodies which are infested with *biomphlaria sails* and other disease vectors serve as a source of drinking water for some households in the project zone. This is against the background that potable water is supplied to all the communities in the project area by the Community Water and Sanitation Agency (CWSA). *Nymphae spp.* (water lillies), *Murdannia keisak* (mash dayflower) and other aquatic weeds are invading the water bodies in the project area.

The command area is located along the Volta river with its stretch of about 86 km from immediately downstream of Kpong dam to the river mouth. Akosombo dam is located at 25km upstream of the Kpong dam site. The river discharge is dominant with released water for hydro power generation. The released water volume of both the Akosombo and Kpong dams is almost the same to efficiently generate electric power. Water level data observed at the Kpong dam and Volta river immediately downstream of the dam indicates that:

Water level of the Kpong dam reservoir

- Inflow of the Kpond dam is about 1,200 m³/sec.
- Water level of the Kpong dam is almost constant, but slightly fluctuated corresponding to inflow and outflow balance. The highest and lowest water level is 16.97 m (2010) and 13.92 m (1998), respectively.
- Lower water level period of the Kpong dam reservoir was recorded in 2007.

Water level of the Volta River

- Water level of the Volta River was constantly fluctuated from 2.5m to 4.0m in the observation period of 1984 to 2010.
- Higher water level was observed at WL. 6.28m in November 4, 2010 and continued for 21 days with water level of 4.0 m or higher. The rising of water level was mainly caused by flood inflow to the Akosombo dam as well as the Kpong dam.

Geology and Soils

Dahomenyian formations mostly unit underlie the project corridor. Rocks belonging to this

formation include schist and gneiss. These rocks weather to form clay and silty soils.

Types of Soils

The soil types in the project zone are:

i. Soils Developed over the Acidic Gneiss and Schist

a. Doyum series (Hapli-skeletic Luvisol WRB 2006)

The series occurs on gently sloping uplands over coarse grained granite gneiss. The top soil is made up of about 30cm grayish brown, sandy loam, underlain by brown to yellowish brown, sand, merging into pale yellowish brown, mottled reddish brown, sand containing iron stained quartz gravel and stones.

b. Agawtaw series (Calci mollic stagnic solonetz WRB, 2006)

Agawtaw series occur on middle to lower slope sites on very gentle to almost flat topography. The soil profile consists of poorly drained, dark grayish brown to grey, sandy loam overlying sandy clay loam with a hard clay plan at shallow depth. The topsoil consists of about 15cm of dark grayish brown, loamy sand to sandy loam with weak fine crumb structure. This overlies grey sandy clay loam to a depth of about 35cm, which in turn is underlain by a very hard compact sandy clay pan with a columnar structure. Below this, is a dark grayish brown to light grey, slightly mottled brownish yellow sandy clay loam to sandy clay containing common to frequent manganese dioxide and iron concretions and frequent lime coated quartz gravels.

c. Pejeglo series (Calci stagnic solonetz WRB, 2006)

Pejeglo series has a deep, poorly drained, dark grey sandy loam topsoil. This overlies a subsoil made up of very deep, dark grey clay loam to clay, exhibiting no hard clay pan as in *Agawtaw series*. It however, contains calcium carbonates and manganese dioxide concretions.

ii. Soil Developed over Old Terrace.

Aveyime series (Ferric Luvisol WRB, 2006)

Aveyime series are very deep (>100cm), reddish brown, porous silty or fine sandy loam and sandy clay loams, developed on the higher parts of the old river terrace remnants along the outer edge of the Volta floodplains. The general profile consists of 10 to 20cm of dark grey brown, sandy loam overlying 60cm of dark brown to yellowish brown, sandy clay loam to sandy clay; grading into uniform reddish brown to yellowish red, sub-angular blocky structure, firm, with loam or sandy clay loam extending to over 100cm.

iii. Soils Developed over Recent Mixed Alluvium

These soils occupy the Volta floodplain and adjoining intermittent streams of the area. These are alluvial materials transported from the higher catchments areas of the Volta basin and local tributaries from the black clay belt. Soils in this category are:

a. Amo series (Dystri-vertic Cambisol, WRB 2006)

Amo series are deep, gray mottled brown or red clays, occurring on lower levees. The profile is made of dark grayish brown, silty loam, underlain by 100cm of grayish brown, mottled prominent yellowish brown, silty clay, overlying silty clay mottled reddish brown and gray. The Amo series cover 60-70% of the project area.

b. Tefle series (Eutric Vertisol WRB, 2006)

Tefle series consists of dark gray brown, silty clay top soil which cracks vertically when dry. It overlies clay, mottled yellowish and olive brown, containing Manganese dioxide concretions and stains having moderate and medium very hard prismatic structure which breaks into sub-angular and angular blocks.

Soil Suitability

Amo series are deep, medium to heavy textured, fairly fertile, very suitable for maize and cowpea, and moderately suitable for rice, cotton, cassava, sweet potato and vegetables. For irrigated rice production, the major limitation is its medium surface and sub soil texture which results in a moderate to moderately rapid infiltration rate. Puddling will help to reduce infiltration rate and retains water for a longer time for rice production.

Tefle series is heavy clay in both top and sub soil and are very poorly drained. The soils are moderately suitable for irrigated rice production but not suitable for the other selected crops due to the poorly drained conditions of the soil.

Hake series soils are not suitable for irrigated rice but are suitable to marginally suitable for the selected upland crops.

Aveyime series are not suitable for irrigated rice production because of its texture which results in moderately rapid to rapid infiltration rates. The soils are however moderately or marginally suitable to selected upland crops which could be produced under sprinkler irrigation.

Doyum series are not suitable for irrigated rice and okro due to the light texture but marginally suitable for the selected upland crops. The limitation to crop production includes texture, low fertility and rapid infiltration.

Agawtaw series are moderately suitable for oko, marginally suitable for irrigated rice production, pepper and tomatoes and marginally to not suitable for maize, cowpea, cotton and sweet potato.

Pejeglo series are deep soils found in patches below *Agawtaw series*. They are marginally suitable for irrigated rice, maize and okro but not suitable for the selected upland crops.

Biological Environment

Vegetation (Flora)

The project area is part of the coastal savannah vegetation zone which is also referred to as the coastal scrub and grass. This zone is characterized by grass interspersed with scrubs and short trees.

The tree species found in project zone include:

Ceiba (kapoka) Bombax Antiavis Triplochitron scleroxylon (Wawa) Azadirachta indica (Nim Tree) Mangefira indica (Mango tree) Cassia spp. (Acasia)

Shrubs in the project zone include:

Albizia Milettia Dicrostachy Sarcocephalus xanthoxylon

The grass cover includes the following: Bracharia falcifera

> Dactyloctenium Chloris pilosa

Sedges Sporobolus pyramidalis Chamaecrista rotundifolia

Unidentified herbaceous legume Ximenia americana Combretum nigricans Vertiveria fulvibarbis Andropogon gayanus Axonopus compressus

Trees in the project area are the major source of fuel wood (fire wood) for households in the project zone. Charcoal burning is also undertaken on small scale by women in the project zone using the off cuts from these trees.

The trees also support the local building industry. Apart from these, some of the trees and shrubs have medical value. The leaves of *Azadirachta indica* (Nim Tree) are used to cure malaria/fever. Ceiba is used to cure asthma, dysentery and menstrual bleeding among others. The grass cover also supports livestock production as the grasses such as Brachiaria falcifera provide excellent grazing grounds for herbivores.

Fauna

The following animal species are found in project area:

Animals in the Wild

Birds: *Bubulcus ibis* (Cattle egret), *Corvus albus* (Hooded Crow), *Neophron monachus* (Hooded Vulture), Milvus milvus (Red Kite) and *M. Migrans* (Black Kite)

Mammals: Xerus erythropus (West African Ground Squirrel), Cricetomys gambianus (Giant Rat), Rattus rattus (House Rat), Lemniscomys striatus (Spotted Grass Mouse) and Heliosciurus gambianus (Gambian Sun Squirrel), Thryonomys swinderianus (Grass cutter)

Reptiles: *Agama agama* (Rainbow Lizard), *Naja nigricolis* (Spitting Cobra), *Dasypeltis fasciatus* (Egg eating Snake), *Bitis arietans* (Puff Adder), *Bufo regularis* (Common Toad). The local fauna tends to be symbiotic in character due to the rural nature of the immediate project environment.

Fish Species

The project area has a number of water bodies. These include lakes, creeks and seasonal streams. A section of the Volta River is also within the project zone. These water bodies have a number of fish varieties (see **Table 7**).

Fishing is one of the economic activities among the inhabitants of communities along the Volta River. The creeks, lakes and creeks also provide avenues fishing and aqua-culture but currently fish landings from these sources are significant due to siltation and invasion by aquatic weeds. Traditional methods of fishing including trapping, the use of cast nets and hook and line are used by the local population to fish.

Scientific Name	English Common Name	Ewe Name	Ga Adangbe Name	
Auchenoglanis	Catfish	Apolo	Kpor	
Alestes Baremose	Silversides/Characin	Asentiwoe	Tewoe	
Alestes Dentex	Silversides/Characin	Asentikplapa	Tewoe	
Alestes Chaperi	Silversides/Characin	Morganutewoe	Tewe Kpiti	
Alestes Nurse	Silversides/Characin	Dzaflafa	Dzaplapa	
Alestes Brevis	Silversides/Characin	Tewoe/Dzogbla	Tewe Kpiti	
Alestes Imberi	Silversides/Characin	Dzogla Dzevui	Tewe Kpiti	
Awaous Guineensis	Brown Goby	Kemegbee	Obiritifi	
Arius Jigas	Sea Catfish	Korkorte	Korkorte	
Atya Gabonensis	River Prawn	Aza	Osa	
Bagrus Bayad	Silver Catfish	Avedzeame/Yalefo	Yalefo	
Bagrus Docmao	Silver Catfish	Yalefo	Yalefo	
Barillus Spp	Barbels/Silver Fish	Torma Sakli	Torma Sakli	
Citharinus Citharus	Moon Fish	Vanoe/Vavi	Sleke	
Citharinus Latus	Moon Fish	Kebee/Vavi	Sleke	
Citharinus Distichodoides	Moon Fish	Vatsui/Vavi	Sleke	
Clarias Senegalensis	Catfish / Mudfish	Adewuyie	Donor	
Clarias Leaviceps	Catfish / Mudfish	Ndede	Donor	
Clarotes Laticeps	Catfish / Mudfish	Кро	Kportoe	
Chrysicthys Nigrodigitatus	Catfish / Mudfish	Blolo	Kportoe	
Chrysicthys Walkeri	Catfish	Blolofavimezi	Kportoe	
Chrysicthys Furcatus	Catfish	Deblolo	Kportoe	
Ctenopoma Kingsleyae	Climbing Perch	Klefoe	Tetepleki	

Table 7: Fish Species in the Water Bodies in the Project Zone.

Scientific Name	English Common Name	Ewe Name	Ga Adangbe Name	
Cynothrissa Mento	Sardine	Deyi		
Distichodus Engyeephalus	Grass Eater/Perch	Agbasrakorgloe	Agbasra	
Distichodus Rostratus	Grass eater/Perch	Konte-gbasra	Agbasra	
Utropius Niloticus	Butterfish	Gada Sofla	Tassa	
Epiplatys Chaperi	Toothed Carp	Dzorkpletoe/Tagbanae		
Epilatys Secfasciatus	Toothed Carp	Dzorkpletoe/Tagbanae		
Egeria Radiata	Glam/Oyster	Aforni/ Aforli	Adordee	
Epinephelus	Sea Perch/ Grouper	Afiha	Boano	
Elops Lacerta	Ten-pounder	Gbavi	Lanmao	
Gymnarchus Niloticus	Frankfish	Yor		
Gnathonemus Tamandua	Trunfish	Lelovemasdine	Balekete	
Gnathonemus Senegalensis	Trunfish	Atiadra	Balekete	
Hydrocyon Lineatus	Tiger fish	Avuwo Kordzeasa	Akao	
Hydrocyon Brevis	Tiger fish	Tsinu Vowo	Akao	
Hydrocyon Forskali	Tiger fish	Asentiwoe Vuwo	Akao	
Hydrocyon Cuvier	Tiger fish	Avuwo	Akao	
Hepsetus Odoe	African Pike	Lixe	Akao	
Hyperopisus Bebe	-	Liwoe Gokpo	Menyu	
Hemichromis Faciatus	Ciclid	Boryi	Loku	
Herchromis Bimaculatus	Jewel fish	Adzorvi	Mprabedi	
Heterobranchus Logfilis	Catfish	Wonyi	Denor	
Heterobranchus Bidorsalis	Catfish	Adewudzea	Denor	
Heterotis Niloticus	Catfish	Fa	Denor	
Irvinea Voltae	Butter fish	Gada-agborhor	Tassa-Agborhor	
Lates Niloticus	Nile Perch	Lesi	Dzo	
Labeo Coubie	African Carp	Agbongboyibor	Agbonmo	
Labeo Senegalensis	African Carp	Agongboyie	Agbonmo	
Labeo Parvus	African Carp	Nylete	Agbonmo	
Labeo Bracypoma	African Carp	Adzadasu	Agbonmo	
Leptotilapia Irvinei	Ciclid	Dempe	Odeme	
Mormyrus Rume	Mormyrids	Liwoe Gordorgor	Menyu	
Mormyrus Macropthalmus	Mormyrids	Liwoe Agamata		
Mormyropsdeliciosus	Mormyrids	Noagbe	Nuagbemazu	
Mormyrops Oudoti	Mormyrids	Noegbeyibor	Nuagbemazu	
Malapterurus Electricus	Electric Catfish	Nii/Dzidzi	Dzidzi	
Mugil Faleipinnis	Grey Mullet	Akporloe	Laga	
Marcusenius Psittaaus	Mormyrida	Lobokoe	Mumeli	
Marcusenius Isidori	Mormyrida	Lobokoe	Mumeli	
Megalops Atlanticus	Tarpon	Madzorrfloe	Manyofle	

Latin	English Common	Ewe Name	Ga Adangbe
	Name		Name
Mustelus Canis	Smooth Hound	Agbloloe	Lele-akal
Maslacembelus	Spiny Eel	Ladi-dekae	Lale-akal
Nigromarginatus			
Mannaethiops Unilaeniatus	Carp	Agbongbo-korfua	Denor

Source: Volta Lake Research Project

Livestock Production

The presence of grass and water bodies in the project district supports the production of livestock. In view these, households in the project zone rear livestock such as goats, local poultry and sheep mostly on subsistence basis. Pastoralists also rear cattle and goat on the plains to supply markets in the Accra-Tema metropolis. An estimated 62% of the livestock farmers are males. Most of the livestock farmers are agro-pastoralist. The livestock population in the North Tongu District is presented in **Table 8**.

Species Type	2000	2001	2002	2003	2004	2005	2006	2007	2008	Average (2000 2008)	0/ % Chang e- 2000/ 2008
Cattle	33,732	35,422	37,714	40,810	41,165	45,632	45,632	46,205	46,872	41,465	39.0
Sheep	7,124	10,714	9,270	10,624	12,086	9,110	9,110	9065	9,344	9,605	31.2
Goat	8,240	11,234	10,110	12,314	9,701	6,964	1,077	1130	1,107	6,875	-86.6
Guinea fowl	1,200	1,577	1,566	1,770	2,739	3,411	3,411	3,485	3,590	2,528	199.2
Local chicken	27,725	25,410	25,721	26,941	29,680	23,812	23,814	24,716	25,667	25,943	-7.4

Table 8: Livestock population in the North Tongu District

Source: MoFA, North Tongu District Directorate, Adidome-August 2009

The livestock population census for the North Tongu District between 2000 and 2008 revealed increases in the number of cattle (39%), sheep (31.2%) and guinea fowl (199.2%) between 2000 and 2008. The number of goats (-86.5%) and local poultry (-7.4%) however declined over the same period.

Livestock statistics from the Livestock Development Project (2008) indicates that the birth and mortality rates of cattle were the least in the district with the highest in both cases recorded for guinea fowl. The growth rate was least for sheep and highest for guinea fowl (see **Table 9**). Major diseases among the livestock are Newcastle disease, foot and mouth disease, worm

infestation and diarrhea.

Species Type	Birth Rate (%)	Mortality Rate	Average growth rate
		(%)	(%)
Cattle	12.7	1.8	7.5
Sheep	22.4	3.7	6.7
Goat	30.6	4.1	12.3
Guinea fowl	63.6	7.6	23.5
Local chickens	52.0	7.0	21.6

Table 9: Estimated Birth, Mortality and Growth rates for Livestock Species Reared in the North Tongu District in 2008

Source: Livestock Development Project of the Animal Production Department, Accra

The Aveyime National Cattle Ranch is located within the project zone. The ranch was established in 1973 with 59 cattle. The herd increased to 2,200 in 1990 before declining to the current figure of 316. The decline in the herd is due to inadequate funding. There is a resident veterinary officer at the ranch.

The average holdings for the major livestock per pastoralist are presented in **Table 10** below. Generally, holdings are small.

Type of Livestock	Herd/Flock sizes
Cattle	30
Sheep	11
Goat	7
Local Fowl	28
Guinea Fowl	42

Source: Livestock Survey -August 2009

Social Environment

The ethnic groups in the project zone are the Mafis. There are other settler ethnic groups. These include Dangmes, Krobos, Ewes and Akans. STUDI (2009) studied the 5,000ha within the Plains which included profiling eighteen (18) communities in the project zone with a total population of 35,715. The average annual growth rate is 7.3%. Most of settlements in that project zone are rural by population and function. The only exceptions to this general classification are Battor (13,203) and Mepe (8,096) which are urban by population and function. Aveyime (7,258) is urban by population but elements of a rural agrarian economy manifest within the spatial configuration, housing characteristics' and economic life of the town. There are also farmstead within the project catchment area such as Hekpo and Depkoe.

Table 11 presents the current population size and household structure of the communities in the project zone. This based on the exponential growth model which is summarised as:

 $Pt = Poe^{rt}$ Where Po = Base Year Population Pt = Given Year Population e = 2.718 r = Growth Rate (annual) t = Time (years)

		2000				2009*				
Community	1984	Total Population	Total Household Size	Average Household Size	Growth Rate (%)	Total Population	Male	%	Female	%
Aveyime	787	3262	580	5.6	8.8	7258	3509	48.3	3689	50.8
Mangoase	162	318	15	6.5	4.2	465	219	47.2	246	52.8
Manya	266	779	110	7.1	6.7	1426	688	48.3	738	51.7
Kekpoe	207	693	124	5.6	7.6	1367	629	46.0	738	54.0
Battor	1506	6043	979	6.2	8.7	13203	6181	46.8	7022	53.2
Mepe	1813	4724	956	4.9	6.0	8096	3667	45.3	4428	54.7
Dekpoe	65	24	2	6.3	-6.2	14	9	62.5	5	37.5
Lasivenu	46	446	67	6.7	14.2	1601	768	48.0	833	52.0
Hekpo	24	52	10	5.2	4.8	80	34	42.3	46	57.7
Kelekor	31	79	12	6.6	5.8	134	68	50.6	66	49.4
Afalikpo	48	196	45	4.5	8.8	432	174	40.3	258	59.7
Degorme	190	183	44	4.2	-0.2	179	77	43.2	102	56.8
Nuwloe	21	45	8	5.6	4.8	69	31	44.4	38	55.6
Aklamador	100	278	38	7.3	6.4	494	226	45.7	268	54.3
Bla	97	296	52	5.7	7.0	554	238	42.9	317	57.1
Botikope										
Atitekpo	61	88	14	6.3	2.3	108	52	47.7	57	52.3
Avegonu	13	29	9	3.2	5.0	46	17	37.9	28	62.1
Kumikpo	89	144	28	5	3.0	189	72	38.2	117	61.8

Table 11 Population of settlements within the 5,000ha studied by STUDI (2009)

Source: 2000 Population and Hosing Census Report *Projected Populations based on 1984-2000 growth rates and sex structure

The population in the project zone at the end of the thirty-year life span is presented in **Table 12** below based on various growth scenarios.

Years	High V ariant	Medium Variant	Low Variant
2014	71,681	50,515	35,599
2024	194,830	106,932	58,689
2034	529,549	226,357	96,757
2044	1,439,313	479,160	159,517

 Table 12: Population Projections for the Project Zone (2014 - 2044)

Key

High Variant	Estimated growth rate of 10% over the planned period
Medium Variant	Estimated growth rate 7.5% over the planned period
Low Variant	Estimated growth rate of 5% over the planned period
Staggered Scenario	2.5% point reduction in growth rate from an initial of 10%

Land Uses

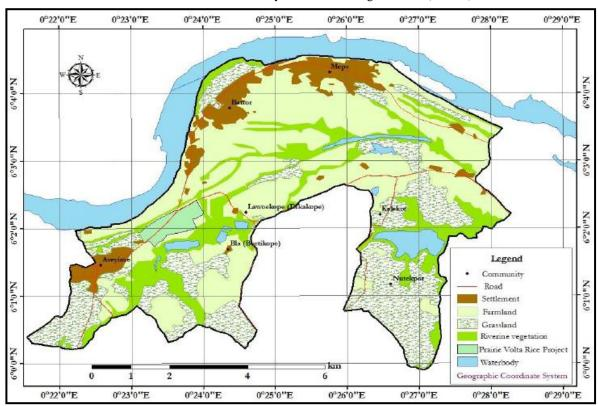
Majority of the lands are farm and fallow lands (see **Table 13**). There are vast grasslands in between settlements that support open grazing in the project zones.

 Table 13 Land uses within the 5000ha portion of the Project Area covered by the

 STUDI study

Land use	Area(ha)
Riverine Areas	883.65
Water bodies (Lakes/Creeks/rivers)	153.2
Cropland	2,692.24
Grassland	1,352.26
Settlements	430.02
Aveyime Rice Project (GIDA)	88.63
Total	5,600.00

There are eighteen (18) settlements within the project zone with an estimated total land area of 430.02 hectares. All the urban settlements are found along the northern boundary of the project. They are beads settlement whose growth towards the north has been constrained by the Volta River.



Ministry of Food and Agriculture (MoFA)

Figure 4: Land uses in the 5000 hectare portion of the Project Area covered by the STUDI Study.

Social Amenities

Education

There are 31 public primary and 17 junior high schools within the catchment area of the proposed project. The enrolment levels are presented in **Table 14** and **Table 15** below.

Table 14 Enrolment in Primary Schools in the Project Zone

Primary School 2008/2009						
Circuit	Name of School	Pupil	Pupil			Total
		Male	%	Female	%	
Mepe-Dove	Mafi Dove D.A.P	143	54.4	120	45.6	263
	MafiDugame Presby Primary	90	46.2	105	53.8	195
	Mafi Atitekpo D.A Primary	111	87.4	106	83.5	127
	Zikponu D.A Primary	52	55.9	41	44.1	93
	Mafi Kpogadzi D.A	72	46.2	84	53.8	156
	Mepe Presby Primary	445	52.7	399	47.3	844

	Primary School 2008/2009						
Circuit	Name of School	Pupil	Total				
		Male	%	Female	%		
	Mepe R.C Primary A & B	399	53.1	353	46.9	752	
	Aklamador DA	130	56.0	102	44.0	232	
	Degorme D/A	34	46.6	39	53.4	73	
	Mafi Devime Presby	126	49.8	127	50.2	253	
	Mafi-Amidoekor Presby	43	43.0	57	57.0	100	
	Mepe Holy Christ Com	173	49.6	176	50.4	349	
	Torgbe Aho Memorial	161	56.5	124	43.5	285	
	Mafi-Kumikpo D.A Primary	15	50.0	15	50.0	30	
	Circuit Total	1,994	53.1	1,848	49.3	3,752	
Aveyime	United D.A/Meth. Primary	135	50.0	135	50.0	270	
	Agbetikpo D.A Primary	36	46.2	42	53.8	78	
	Aveyime Methodist Primary	132	53.2	116	46.8	248	
	Aveyime R.C Primary	150	50.8	145	49.2	295	
	Sikor D.A Primary	51	50.5	50	49.5	101	
	Dedukope D.A Primary	163	54.5	136	45.5	299	
	Manya D.A/Methodist	153	52.8	137	47.2	290	
	Battor R.C Primary	294	52.5	266	47.5	560	
	Battor D.A Primary	101	54.6	84	45.4	185	
	Battor D.A/Methodist Primary	132	43.4	172	56.6	304	
	Mafi-Luta D.A Primary	31	60.8	20	39.2	51	
	Bla D.A Primary	63	50.0	63	50.0	126	
	Three Kings Special	61	62.9	36	37.1	97	
	Circuit Total	1,502	51.7	1,402	48.3	2,904	
Grand Total		3,496	52.5	3,250	48.8	6,656	

Ministry of Food and Agriculture (MoFA)

Source: Ghana Education Service, North Tongu District Directorate, August 2009

Table 15 Enrolment in Junior High Schools in the Project Zone

Circuit	MEPE DOVE	CIRCUIT PUBLIC SCHOOLS (JHS) 2008/2009							Grand		
	Name of	Pupil	Pupil Teachers				Total				
	School	Male	%	Female	%	Total	Trained		Untrair	ned	
							Male	Female	Male	Female	
Mepe Dove	Mafi Dugame	24	60.0	16	40.0	40	3	-	1	-	4
	DA JHS										

Circuit	ircuit MEPE DOVE CIRCUIT PUBLIC SCHOOLS (JHS) 2008/2009						Grand				
	Name of	Pupil					Teachers			Total	
	School	Male	%	Female	%	Total	Trained	l	Untrair	ned	
							Male	Female	Male	Female	
	Mafi	21	55.3	17	44.7	38	2	-	-	-	2
	Kpogadzi D.A JHS										
	Mafi Devime Presby	82	61.2	52	38.8	134	3	-	1	-	4
	Mafi Atitekpo D.A JHS	50	54.9	41	45.1	91	2	-	3	-	5
	Mepe DA JHS	66	63.5	38	36.5	104	2	2		1	5
	Mepe RC JHS A and B	155	59.6	105	40.4	260	5	-	1	-	6
	Mepe Presby JHS	143	58.6	101	41.4	244	6	1	1	-	8
	Mafi Dove DA JHS	48	63.2	28	36.8	76	3	-		-	3
	Mepe Holy Christ Com	68	56.2	53	43.8	121	2	-	4	-	6
	Degorme D/A	62	56.9	47	43.1	109	1	-	2	-	3
	Circuit Total	719	59.1	498	40.9	1,217	29	3	13	1	46
Aveyime	Aveyime Methodist Primary	99	54.1	84	45.9	183	3	2	1	-	6
	Mafi- Dedukope JHS	44	57.9	32	42.1	76	3	-	1	-	4
	Manya D.A/Methodis t	72	54.1	61	45.9	133	3	-		-	3
	Battor D.A/Methodis t Primary	60	53.1	53	46.9	113	3	2	1	1	7
	United DA/Methodist	21	50.0	21	50.0	42	1	-	2	-	3
	Battor R.C JHS	179	58.7	132	43.3	305	4	3	1	-	8
	Aveyime R.C. JHS	45	51.7	42	48.3	87	4	1	1	-	6
	Total	520	55.4	425	45.3	939	21	8	7	1	37

Ministry of Food and Agriculture (MoFA)

Source: Ghana Education Service, North Tongu District Directorate, August 2009

Health

The Catholic Hospital located at Battor is the only health facility in the project zone. This specialised facility serves communities within the project sphere of influence and as well as patients from the Accra-Tema metropolis and other settlements on the Accra Plains. The hospital has four (4) specialist doctors, three (3) medical officers, one (1) house officer, one (1) resident and 37 nurses. The total bed capacity of the hospital is 210 with seven wards namely:

- Male Medical 20 beds;
- Male Surgical 29 beds;
- Female Medical 25 beds;
- Female Surgical 12 beds;
- Maternity 22 beds;
- Children's Ward 80 (including 20cots).

There were 7,058 admissions during the year 2008 as against 6,964 in 2007. Total inpatient days were 45,770 and 51,707 for 2008 and 2007 respectively. The Bed Occupancy rate for 2007 was 63.8% as compared to 74.17% in 2006. The National Health Insurance Scheme is contributing towards the lowering of the inpatient days. Out-patient visits are earlier than before when patients wait till their condition is critical before reporting to the hospital. The hospital provides maternity, radiology (x-ray), pharmaceutics, obstetrics and gynecology, optical/ eye and out- patient services. Voluntary Counseling and Testing (VCT) services are also available for People Living with HIV-AIDS (PLWHA).

Water and Sanitation Services

All the communities in the project catchment area have access to pipe borne water through community standpipes provided under the Three District Water Project. The project is being implemented by the Community Water and Sanitation Agency in the North District, South Tongu District and Dangme East.

Standpipes in some of the communities were not in operation (disconnected). Vendors appointed by the community have defaulted in the payment of the water bills. Most of the households in the project catchment area depend on the lakes, creeks and the Volta River for their domestic needs. Some households drink water from these non-pipe sources. Only a few households use water based systems in the communities in the catchment area. In the urban communities, there are public KVIPs. User fees are charged for accessing these facilities. In the rural communities, the use of pit latrines and open defecation are widely practised. The lack of sanitation facilities and the use of natural water bodies for domestic purposes are linked to the incidence of diarrheal diseases in the project catchment area.

Land Related Issues

The entire project area of 11,000 ha falls under two customary settings. They are; the Osudoku Traditional Area and the North Tongu Traditional Area. Customary land ownership in the form of family lands is the main type of land ownership within the project area. Family lands are vested in the head of the family and is not under government control. They are governed by customary laws prescribed by the local community. Other forms of land ownership within the project area include public land and individual land owners.

The government has acquired three (3) key areas within the project area. They comprise:

- Kpong Irrigation Project (KIP) area;
- Asutuare Irrigation Project area; and
- Aveyime Irrigation Project (AIP).

The 5,000ha under the STUDI (2009) area falls under three (3) traditional areas; Mepe, Battor and Mafi. The total number of Twenty (20) farmlands were identified and demarcated. They are; Nyamidikope, Bla-Botikope, Aveyime cattle ranch, Manya, Battor, Lasivenu- Lawoekope, Dekpoe, Kumikpo, Kelekor, Nutekpor, Kpogadzi, Aflokope/ Aklawaya, Dove, Devime and Afalikpo/Aklamador/Atitekpo.

Cadastral survey was carried out to identify the land owners of the area. The Soil survey was done to determine the crop suitability in the Plains. From the cadastral survey, fifteen (15) individual family lands were identified covering the 5000ha portion of the project area that was covered by the STUDI report.

These are as follows;

- Anyawofoe family farm lands from Aklawaya to Dekpoe
- Kwame Kumah family lands from Aveyime to Bla-Botikope
- Bosomprah family lands at Mepe
- Gevie family lands at Devime
- Akrobor family lands at Dove
- Gasoe family lands at Manya-Battor
- Kwasi Akwetey family land at Manya -Battor
- Atsu /Tse lands at Lowekope
- Mankralo Xevi stool lands at Battor
- Dzagbaku Clan lands at Mepe
- T odiba/ Kwadwo Asamani lands at Aveyime
- Atitusi, Dogbadzi, Kuwornu and Gakpo lands at Devime

The Major stakeholders in the project area are Land owners, chiefs, youth, four (4) District Assemblies, smallholder farmers, commercial farmers and other indentified government institutions and NGOs. The Resettlement Policy Framework explains in more detail the land tenure arrangements in the project area and how these will be addressed during project implementation.

4.3.2 The SADA Regions

The Northern Savanna forms more than half of the total Ghana land surface cover of about 239,0 square km (23.9 million ha). The project area lies between latitudes 8^0 and 11^0 N and longitude 1^0 E and 3^0 W. Togo bound it to the east, Burkina Faso to the north, Cote d'Ivoire to the west and the high forest ecological zone to the south. The economy of the northern savanna ecological zone is based mainly on agriculture, which is the basis of livelihood for a majority of the population. The small-scale family holding is the basic unit of production. Most of the project area falls within the Guinea Savanna zone, although activities may extend into a small area of Sudan Savanna in the extreme northeast corner of the country.

Climate and Meteorology

The three regions fall within the Guinea savannah climatic zone (also known as the Tropical continental or savannah climatic zones). The climate is influenced by the movement of two air masses; Northeast Trade Winds and the Southwest Monsoons. These air masses converge at the inter-Tropical Boundary (ITB) which, depending on the season determines the rainfall pattern over the district. The Guinea and Sudan Savanna zones are both characterized by a unimodal rainfall regime lasting from April to October, although mean annual rainfall is higher in the Guinea Savanna zone (1000-1200 mm), than in the Sudan Savanna (900-1000 mm) The period between November and March is dry and characterized by the desiccating harmattan winds, rendering the zone prone to bush fires. The mean annual maximum temperature ranges from 33°C to 35°C with a minimum of about 22°C. During the dry season, the harmattan prevails, causing high rate of evapo- transpiration and soil moisture deficiency. Relative humidity is high during the rainy season but falls to about 20 % in the dry season.

Geology and Topography

The Upper East and the Upper West regions are underlain by granitoids of post Birimian age while the Northern region is underlain by sandstones, shales and limestones of the Voltaian system fringed at the west part by the post Birimian granitoids. The granitoids include granitic and gneissic rocks of grey colours and shades of pink. The gneisses are folded and also jointed with the rest of the formation. These rocks tend to be hard and less weathered due to the drier climatic conditions prevailing in the Northern Savanna Zone. They undergo less severe weathering compared to the southern part of Ghana. There are two main physiographic regions recognisable in the zone viz. the Savanna High Plains and the Voltaian Sandstone Basin. *Savanna High Plains*

This is a gently rolling plain with average heights between 180 and 300 metres above sealevel. Small rounded hills or inselbergs of Birimian origin can be found occasionally. This zone is found north of the forested dissected intermediate belt.

With the exception of the Mole National Park, part of which is in the Voltaian sandstone basin, the rest of the pilot sites for the project are located within this topographic region. They are: Gbele Resource Reserve, Kenikeni, Nuale, Naaha, Ambalara, Kulpawn Tributaries, Kulpawn Headwaters, Mawbia, Sisili Central, Chiana Hills, Tankwidi West, Tankwidi East, Red Volta and Morago forest reserves.

The soils of these areas include ground-water laterites and savanna ochrosols, which are widely distributed. Less widely distributed are various lithosols and brunosols as well as acid gleisols and some tropical black earth. The soils of the high plains are more fertile compared to those of the Voltaian Basin but erosion is a serious problem.

Voltaian Sandstone Basin

This is an almost flat and extensive plain covering more than 80% of the Northern Region. The bulk of the area falls within heights between 60 and 150 metres above msl. Gentledipping or flat-bedded sandstones, shales and mudstone underlie it, which generally speaking are easily eroded, resulting in almost flat and extensive plain. In this basin soils are relatively poor. Laterite is the most extensively distributed soil, covering 75% of the basin. The upper horizons of the soil become waterlogged during the rainy season but dry up in the dry season. The texture ranges form silty to sandy loam when developed on shales and coarse sand when developed over sandstone. The soils, including the savanna ochrosols (a prominent soil group in the basin) are generally low in organic matter and nutrients and sometimes highly acidic and very susceptible to erosion. The river valleys of the region are generally associated with acid gleisols (Acheampong, 2001).

Soils

The most extensive soil type in the study area is the Groundwater Lateritic Soil which covers approximately 75 percent of the area. The principal characteristic of this soil type is the presence of a well cemented layer of iron stone (iron pan) at a relatively shallow depth below the surface. This layer is largely impervious to infiltrating rainwater resulting in the top soil becoming water logged right up to the surface in the wet season, but dry out completely in the dry season. Soils in the UER and UWR are generally formed by weathering of the bedrock although some drift of soil transported by wind and water is also found. The soils have predominantly light textured surface horizons with heavy textured soils confined to valley bottoms. There are extensive areas of shallow concretionary and rocky soils which have low water holding capacities and limited suitability for agriculture

Surface and Groundwater Hydrology

The Northern Savanna Zone is mainly drained by the White Volta and its tributaries Morago, Red Volta, Atankwindi and Asibelika in the Upper East Region, Kulpawn with its tributary, Sisili in the Upper West Region and the Black Volta, Nasia and Oti in the Northern Region. All the principal tributaries of the Volta are perennial. In the dry season the volume of water in the rivers of the two upper regions reduce considerably, breaking into pools or drying up at the peak of the dry period. The Volta with its tributaries is an important source of surface water in the Northern Savanna Zone. Ground water is the most important source of potable water in the project area. However, the yields are in general insufficient to meet the needs of large communities or irrigation agriculture. Water supply thus becomes one of the key demands of the project pilot areas. In all the communities visited, water supply was one of the major concerns raised by the people (Acheampong, 2001).

Biological Environment

Ecology

There are six broad ecological divisions in Ghana that are rich and varied. The project area has savanna ecology, which extends into the neighbouring countries. It is classified into the Guinea savanna and the Sudan savanna ecological zones.

Flora

The Guinea savanna covers more than 90% of the land surface area of the Northern Savanna Zone but not restricted to it. It stretches from the upper regions down south to the forest fringes. The zone includes the grassland of the north and the derived savannaon the fringes of the forests.

The interior savanna contains 1,519 vascular species known to be indigenous or naturalised to the savanna zones of Ghana. Six species including *Ceropergia gemmifera, Commiphora dalzielii, Ptleopsis habeensis* and *Eugenia coronta* are rare in Ghana and internationally. The Guinea Savanna consists generally of fire tolerant, deciduous, broad-leaved trees interspersed in a ground flora of mainly grass, sometimes more than 1.5m high. The more important grasses of grazing value include Andropogon gayanus and in densely populated areas, *Diectomis fastigiata, Pennisetum pedicellatum* and *Loudetia togoensis* are common. Other species that occur are *Hetropogon contortus, Schoenfeida gracilis and Aristidaa hordeacea*. The common trees include Vitellaria paradoxa (shea), Parkia biglobosa (dawadawa), Piliostigma thonningli, Combretum glutinosum, Anogeissus sp., Detariums p., Afzelia sp., Prosopiss p., Pterocarpuss p., Butyrospermums p., Antiaris sp., Vitex sp., Piliosstigmas p., Lonchocarpuss p. and Acacias p.

The Sudan savanna occurs mainly in the Bawku East, Bawku West and Bolgatanga districts at the extreme northeastern corner of the Northern Savanna Zone. Its total coverage is less than 10% of the zone. The vegetation is made up generally of open savanna with short grass interspersed with relatively short low branching deciduous, broad and thin-leave trees. The common trees include species of *Adansonia, ButyrospermumA, cacia* and *Parkia*. The vegetation in most of the project area is characterised by a mosaic of forest, savanna, marshes and grassland. The ecology is for the most part severely altered. This is a reflection of prolonged unregulated grazing, burning, and intensive cultivation.

There are 72 forest reserves in the northern savanna made up of 23, 33 and 16 in the Northern, Upper East and Upper West in that order. They range in size from 0.4km2 to 1,116 km2. However, many of these areas are under pressure from subsistence farmers, livestock herders and others who engage in illegal activities in the reserves (Acheampong, 2001).

Fauna

Many of the large wildlife species, which are common to tropical Africa, are also found in Ghana. They live mostly in the savanna eco-system and include *Panthera leo* (lions), *Panthera pardus* (leopards), *Loxodonta aficana* (elephants), *Syncerus caffer* (buffalo), *Neotrigus*

pygmaeus (royal antelope) and Colobus and Cercopithecus sp (monkeys), Hippopotamus amphibius and Crocodilus sp. Snakes include pythons and poisonous ones such as Naja nelanoleuca (cobra), Bitis gabonica (gaboon viper), Lizards, e.g. Veranus niloticus, often of striking colours are common, as are large snails, spiders and scorpions which are found in large numbers. The insect fauna is also very rich. The bird species include Francolinus sp (bush fowl) Falconidae sp (falcons, hawks, and eagles) Psittacus erithacus (grey parrot), Neophron sp. (vultures), Guttera edouardi (guinea fowl) and many more. Savanna fauna comprises at least 93 mammal species, about half of which can be considered to be large ones, over 350 bird species, 9 amphibians and 33 reptiles. About 13% of the 860 recorded butterfly species in Ghana are associated with the savanna. The Wildlife Conservation Regulations of 1971, (LI. 685) has schedules which contain lists of wild animals found in Ghana. Fifty-five of these are completely protected (Acheampong, 2001)

Rare or Endangered Species

Populations of many wildlife species found in the savanna have dwindled as a result of humaninduced interventions, mainly through over hunting, inappropriate agricultural practices and expansion of agricultural land, road construction and bush burning (Appendix IV). The demand for wild animal meat (popularly called bushmeat in Ghana) is ever increasing, resulting in widespread hunting. As human populations in the northern parts of the country increases, exerting enormous pressure on the finite good "land" and creating land hunger among mostly the rural people, intact savanna woodlands and secondary groves which provide wild animals refuge and source of food become fragmented and unable to hold large populations of animals (Acheampong, 2001).

Wild Animal Migration

Wild animal movement between reserves, groves and sanctuaries in the northern savanna may be limited because these are either fragmented or interspersed with farmlands. Studies have shown that wild animals move from Togo into Ghana and vice versa, using gallery forests along the Red Volta River. It is also on record that wild animals move from the GEF supported Nazinga Game Ranch in Burkina Faso to farms on the Ghana side of the Ghana- Burkina Faso border. Communities outlying protected areas have occasionally had their farms and property destroyed by wild animals mainly elephants that move outside the reserves, particularly in the dry season, in search for water and food. In 1997 elephants invaded some villages including Widinaba, Zongoiri, Nangodi, Sekoti and Datoko, all at the fringes of the Red Volta Forest Reserve, which is a natural trail for elephants moving from Togo into Ghana. Where villages received no help from the staff of Wildlife Division in driving these animals back into the reserves (or gallery forests) they resorted to killing the rampaging animals (Acheampong, 2001).

Socio-Cultural Environment

According to provisional results on the 2000 Population and Housing Census released by the Ghana Statistical Services Division, the population of the three northern regions (Northern, Upper East and Upper West) stands at 3,346,105. The Northern region carries the highest human population of 1,854,994, followed by the Upper East region with 917,251 and the Upper

West region with 573,860 in that order. However, population densities follow the reverse order-104 persons/km² for Upper East, 31persons/km² for Upper West and 26 persons/km² for the northern region. Land hunger is greatest in the Upper East, where soil productivity is lower and climate harsher than in the two other regions. Most areas in the three regions are food deficient, but food security situation is worse in the Upper East region than in the Upper West and Northern regions. The main ethnic groups in the project pilot areas include the Dagbani, Mamprusi and Gonja in the Northern Region, Dagaaba and Sisala in the Upper West Region, Builsa, Kassena, Nankani, Grunnie, Nabdam and Kussasi in the Upper East Region. In all these ethnic patrilineal inheritance is the norm and traditional authority is vested in the chief, who sits on a skin, an acknowledgeds ymbol of identity of the group and authority (Acheampong, 2001).

On-farm livelihood activities

The majority of people in the three northern regions are traditionally crop and livestock farmers, growing cereals, root and tubers and keeping livestock, mainly goats, cattle and sheep for subsistence and gain. Outside farming season activities include farm produce processing and marketing, livestock grazing and "pastoralling", bush fire prevention and control and rehabilitation of residential accommodation. Cattle husbandry plays an important role in the socio-economic life of people of the three regions. Wealth is mostly invested in cattle. The number of cattle a person owns determines one's wealth. Cattle are used for bride price and on other important social occasions. Most cattle owners, therefore, put greater emphasis on the herd size, rather than the quality of their stock. To them large herds mean security, wealth and prestige in the community. This leads to overstocking in many parts of the northern savanna area. With respect to range tenure, grazing is on communal basis and anyone with animals may graze his/her animals on communal lands in the community where he/ she lives. On the contrary, herders from other communities will have to obtain grazing rights from the village chief or head of the land-owning group before putting their animals on communal lands to graze. For inhabitants of a village or community there are no restrictions to the use of the communal grazing lands provided that the user of the land does not change the land use form, for instance, into human habitation.

Traditionally, forage crops are not grown and livestock graze on communal pastures, for which no one has management responsibility. Communal lands are "common good" and are rather taken for granted as limitless gift of nature available to be used. Even in the communities, there is growing concern about the rate of deterioration of pastures, particularly in heavily populated areas (Acheampong, 2001).

Culture and Religion

Each region consists of at least three ethnic groups and spoken languages are varied accordingly. The major ethnic groups are each represented by a paramount chief. The Northern Region has four paramount chiefs who represent four major ethnic groups. Islam is the dominant religion in the Northern Region, whereas Traditional and Christian religions are

prominent in the Upper East and Upper West Regions respectively. Aside agriculture, the people engage in the manufacture and sale of traditional artifacts and musical instruments. Blacksmithing and pottery are also common (CEHRT, 2010).

Disaster Risk Exposure

Risk sources range from erratic climatic conditions, limited opportunities for off-farm economic activities, poor planning and implementation of development policies to frequent incidence of bushfires, floods and droughts, which are the bane of the area's underdevelopment. Additionally, persistent inter- and intra-ethnic conflicts result in heavy loss of lives and property, with resources redeployed into conflict resolution (CEHRT, 2010). Land Tenure

In the Upper West and Upper East regions, ownership of land is vested in the Tindanas (Landowners), while in the Gonja area of the Northern Region the land-owning authority are the "skins" or chiefs. In most parts of the three northern regions undeveloped and unoccupied land may be described as communal lands and subject to common rights. These may be termed as local 'public' lands since they are for the benefit of the whole community. Land that may appear to be unoccupied is in many cases land that is utilized by local communities for a variety of livelihood activities.

The essential principle is that all lands, including wasteland and unoccupied land, are owned by the community or group on a communal basis. The Tindana determines new areas that are to be put under cultivation every farming season. Once a plot is allocated to an individual the person obtains a user's right and continues to till it for any number of years. An individual acquires land user's rights by purchase, gift or through inheritance but he cannot sell it to anyone outside the group. A person who obtains a user right to land cannot be deprived of the land without his/her consent - even by the owner of the allodial title. A person who does not belong to the land owning group can acquire stool or family land only by some form of grant; license or contract irrespective of whatever use it will be put to (Acheampong, 2001). The Resettlement Policy Framework for the project addresses land tenure issues in more detail.

4.4 Gender and Vulnerable Groups Issues

Role of Women in Ghana's Economy

In Ghana, although women's roles and participation in economic activity have been defined and shaped along biological and cultural lines, women have made significant strides in all aspects of the Ghanaian economy especially in the agricultural and service sectors. Presently, more Ghanaian women are now getting out of their home jobs into paid jobs and are forced to combine their work at home as homemakers and their jobs outside the home. Amu, 2006 has investigated the role of women in the Ghanaian economy especially their participation in economic activities, to identify factors that hinder their development, to shed light on how women affect and are affected by policies, programs and projects that are instituted by the government, domestic and otherwise, how best to take advantage of some of these programs and policies, and how best to minimize their negative impact on women.

Although females make up about 51 percent of the Ghanaian population as at 2000, illiteracy is more prevalent among women than men. The GLSS4 survey for instance found out that twice as many females as males have never been to school. This among other factors implies that in Ghana more males have access to education than women. This situation explains why the concentration of women in skill and knowledge based industries is low, as against the high concentration of women in the informal private sector employment and informal self-employment.

The gender characteristics of the unemployed indicate that the unemployment rate among women is lower than among males. Women's participation in the labour force and economic activity, the study finds that women although they make up almost half of the economically active population they are mostly in the lower echelons of economic activity especially the private informal sector where women are predominantly entrepreneurs of small and medium scale businesses. Women are found to be mainly employed in agriculture and allied fields, sales work and to a lesser extent production and transport and professional and technical. These women in recent times have increasingly become the backbone of their families as breadwinners.

Existing programs to enhance women's participation in economic activities have covered financial assistance in the form of micro credit as well as skills training and retraining through workshops, seminars, etc. However due to various operational constraints, financial assistance from micro-financial institutions has been poor and woefully inadequate.

Some general recommendations given include the following:

- Identify diverse types of potential borrowers within the entire population of women in micro-enterprise to ensure that loan outreach extends to a diverse group of potential borrowers, including poor women with little or no education and women in the informal sector.
- Identify the scope of lending opportunities to women by assessing the size and regional distribution of the population of women in micro-enterprise and also identify needs in high-potential sub-sectors and strategize loan outreach by assessing differences in women's businesses between the commercial, services, and production sectors.
- Identify the needs and characteristics of both home-based enterprises and enterprises based outside the home, recognize the development potential of both types of enterprises, and design appropriate lending strategies for each type of enterprise.
- Devise strategies for addressing women's concerns about the high cost of credit, access to collateral and high interest rates, such as by increasing their access to information about credit and lending processes.
- Consider expanding the sectoral scope of the micro-finance programs to incorporate women's agricultural enterprises.
- Supplement lending programs with other forms of business support that are essential for

the effective development of women's enterprises as a way of looking beyond credit and rather concentrating on non-financial support needs.

Women in Agriculture

Within the agriculture sector, Amu, 2006 indicates that, given the unique relationship that exist between women and nature, women are predominant in all the sub-sectors namely farming, processing and distribution. As farm owners, farm partners and farm labourers, women are estimated to account for 70% to 80% of food consumed in Ghana. The predominant role of women in agriculture has enabled most women farmers to become increasingly responsible for the educational and other material needs of their wards, especially for female headed households.

On the problems women face in carrying out economic activities, include the following:

- Access to and control over land due to traditional/ cultural factors;
- Access to credit due to lack of collateral, inadequate savings needed for equity payment required for loans, cumbersome bureaucratic procedures for accessing formal credit facilities;
- Access to training due to ignorance on the awareness of training programs and low educational qualification;
- Access to hired labour on their farms due to rural-urban migration;
- Access to other inputs: fertilizer, extension services, information, technology, etc;
- Time constraints.

On access to and control of land it appears that most of the problems facing women in this area are associated with customary laws that are discriminatory to women as well as inefficiencies in land administration that tends to impact negatively women and other on minority groups. Thus, the following recommendations have been made which are consistent with suggestions given in the Women's Manifesto for Ghana, 2004 document:

- Customary laws of access to land and inheritance, which are discriminatory and unconstitutional, be reformed. Furthermore, Customary and other tenancies are reformed to ensure that rents are affordable and accessible to both men and women.
- The government should ensure that achieving equity in access to and control of land becomes an integral component of the Land Administration Project (LAP).
- Measures should be put in place to ensure that land registration and titling processes promote joint registration of conjugal family farmlands to enhance women's land tenure security.
- Women's contribution to the development of farms be recognized and compensated at divorce and on death of their spouses.
- The state takes steps, in conjunction with national house of chiefs and traditional councils to address customary laws and practices of access to and control over land that are discriminatory to women.

To address access to labour, technology and extension services the following are

recommended:

- Provide women with labour and time saving machinery through the setting up of plant pools within reach such as districts and communities through the collaboration of the Ministries of Agriculture, Trade and Industry, and Women and Children.
- Access to improve variety of seeds and seedlings as well as fertilizers and other chemicals needed to improve agricultural methods, should be enhanced by making them affordable to women farmers.
- Women farmers must be educated on new variety of crops that are being introduced as well as on other new and improved methods of farming through extension services.
- Furthermore, more women extension services workers should be allocated to districts and communities where women farmers predominate as this will enhance their interaction, especially in areas where married women are traditionally barred from being friendly with other men.
- Extension services must also be provided for women in manufacturing and other processing activities in the form of how to maintain standards both locally and internationally which will enhance marketability of the product in and outside Ghana.
- Access to business sensitive information and technology could also be improved by improving rural telephony and Internet services.
- Furthermore, women's time constraints need to be taken into consideration when designing programmes for them, be it training or otherwise.

Gender Issues in the Project Area

As part of the STUDI study in 2009, a gender survey was conducted in the Accra Plains project area. The objective of the gender assessment study included:

- Ascertain the social, economic, legal and development constraints faced by women farmers at the project area
- Identify and describe in detail women's' activities on the farm and within the household
- Assess the role and status of women in agriculture particularly, in the acquisition of land, access to credit, fertilisers and extension services
- Examine the social facilities and amenities available and accessible to the women farmers
- Assess the level of illiteracy among women and the rate of school dropouts among girls
- Examine the health challenges facing the women i.e. Family planning, maternal and child mortality and mobility, HIV / AIDS
- Analyse the effects of the project on women's' activities and social life
- Ascertain the knowledge and involvement of the women in the project
- Create awareness about the project and solicit support from the entire community
- Build capacity of women based on the skills they possess and the requirements of the opportunity available

A total of 112 questionnaires were administered to groups that were predominantly women (94.6%) and the study concluded that the main problems faced by women in the study area include:

- Access to credit
- Land acquisition
- Unreliable rainfall pattern
- High illiteracy rate among women, and disparity in education between boys and girls
- Reproductive health issues
- Market for produce
- Storage
- Property rights

Main recommendations included the following:

- Women farmers should be fully involved in the planning and implementation of the project
- Chiefs and elders of the community to be sensitised to involve women in decision making
- Various land policies should be gender friendly and accessible
- Special credit scheme with focus on women

Women's Rights to Own and Use Land

Gender challenges may be tackled from traditional point of view. In the Accra Plains, women are involved in farming, harvesting, marketing and all aspect of irrigation farming. They are allowed to own land and usually priority is given to community members including women. Women mostly cultivate rice and vegetables.

In many parts of the SADA Regions, women do not have the right to own land. However, they do have a long-established right to borrow land from their husbands or male partners skin to cultivate a crop of their own. If a woman is unable to obtain land from these men, she will negotiate the loan of land from another compound (Abaka-Yankson, 2009). With the introduction of the Water Users Association, women are increasingly getting involved in dry season irrigation farming which to a large extent represents a change in cultural behavior towards women. In Bongo Central for instance, women participation in dry season irrigation increased by 64% in four years (Abaka-Yankson, 2009).

Other vulnerable groups in the project area include: Children, Orphans, Elderly, Widows, Female Heads of Households, Migrant/Settler farmers, and Nomadic cattle herders.

Concerns about Participation of Women and other vulnerable groups in the Project Issues of concern arising from public consultation include:

Issues of concern arising from public consultation include:

- The need for the project to streamline processes for land acquisition by women;
- Women involvement in the Market -Value -Chain;
- Involvement of women in decision making;
- Youth involvement and their roles;
- Knowledge and understanding of the out growers scheme;
- Extension services available to women or just men;
- Women understanding and knowledge of the project;
- Negative impacts of the projects on women, youth and children;
- In case of disaster, floods or drought which group will be mostly affected;
- Possible barriers preventing women from accessing aspects of the project;

- Verification that the project will not make women worse off;
- Project support to improve project objectives to the beneficiaries;
- Will the project affect their current food security?
- There is the need to educate the women on the usage of chemicals since some of them are illiterates

5.0 POTENTIAL ENVIRONMENTAL AND SOCIAL IMPACTS AND SIGNIFICANCE

5.1 Methodology for Impact Identification

The potential environmental and social impacts likely to arise as a result of the GCAP were identified by matching the project components with the surrounding environmental and sociocultural resources. This section presents both the likely positive and negative impacts that can arise from the project. Information regarding the social, cultural, natural and coastal resources, etc., was sourced from related literature, visits to the project site and consultation with relevant stakeholders.

Stakeholders were identified using a stakeholder identification matrix and were involved in the identification of the potential impacts of the GCAP. The key stakeholders include:

- Ministry of Food and agriculture
- Lands Commission;
- Environmental Protection Agency (EPA);
- Affected District Assemblies;
- Ministry of Health (MoH);
- Project catchment communities;
- Ministry of Food and Agriculture (MoFA);
- Forestry Commission/Wildlife Division (WD);
- Ministry of Environment, Science, Technology and Innovations (MESTI); and
- NGOs and CBOs.

5.2 GCAP and Associated Activities

The potential interactions between various project activities and environmental and social receptors are identified for analysis. At the project phase, these will be evaluated against site-specific conditions using information gathered from existing baseline conditions and site observations. The interactions/project phase activities will be 'screened out' if the potential for impact does not exist or is negligible.

The potential GCAP facilities and associated activities are summarized in the table below. The activities are later assessed for their potential impact on the physical and social environment.

-	able 10110jeet associated activities						
	Potential GCAP Areas	Associated Projects and Activities					
	Irrigation facilities	Construction of dams					
	-	Diversion of rivers					
		Water abstraction					
		Construction of irrigation canals					
		Development of Plantations (agricultural fields)					
		Construction of access roads					
		Provision of power supply					

Table 16 Project associated activities

Potential GCAP Areas	Associated Projects and Activities
Post-harvest infrastructure	Construction of storage facilities
Agro-processing	Installation of machinery
	Waste treatment and disposal

5.3 Project activities and potential environmental and social impacts

The project is associated with many positive impacts which will include:

- Soil Conservation
- Flood Control
- Water Resources Conservation
- Improved soil conservation
- Improvement of previously water-logged areas
- Increased farm incomes from crop output
- Food Security
- Poverty Alleviation
- Raise Rural Income
- Improved nutrition
- Employment creation for community members
- Empowerment of farmers

Improved Regional Economy

Constructional Phase

It is expected that the project will accelerate the pace of regional development. This will occur in both the construction and operational phase of the project. During construction, work on the project will provide market for local goods and service including food and housing. Local businesses will take advantage of the situation to increase the supply of basic goods and services to meet the increase in demand.

The trend is expected to continue in the operational phase of the project. Over 2,000 farmers will be working on the plains and SADA regions after the completion of the project. There will be other people engaged in ancillary services in areas such as transport. The influx of migrants into the regions to farm and provide other ancillary services to support the irrigation scheme will expand markets for local goods and services. New business opportunities will also be created for the local people. The expansion of business activities in the districts will enhance the revenue base of the Assemblies through increase receipts from local taxes (tolls) and ground rent. In the long term the project will contribute to the poverty reduction and wealth creation efforts of the beneficiary districts.

Improved National Economy

Operational Phase

The intended project will reduce food dependent inflation and food imports. The food basket accounts for 50% of the consumer price index while food imports accounts for about 5% of Gross Domestic Product. The project will increase the output of rice, maize, vegetables and livestock in Ghana. For example, after fourth years in operation the project is expected to produce over 2,000 metric tonnes of rice as well as vegetables and livestock. The direct impact of the project impact will be a reduction in rice and other food imports. The increase in food production will positively impact on food prices all things being equal. Inflation attributable to the escalating food prices will be controlled. The project will support government efforts to achieve single digit inflation.

Improved Food Security Profile

Operational Phase

Ghana is generally described as food secure. This notwithstanding, pockets of food insecurity occur across regions, among social groups and in between seasons. It is estimated that the incidence of food insecurity in Ghana is between 5-9% (FAO, 2008). The incidence of food insecurity has been exacerbated by escalating food prices globally since 2007. The inability of local farmers producing under unstable weather conditions to meet domestic demand at all times is major contributory factor to seasonal for food shortages experienced across the country. The project proposal to make water available for farming all year round through irrigation is expected to improve productivity and output of farmers by removing the constraints associated with rain fed agriculture. With improved productivity and output unit production costs will reduce leading to a reduction in food prices all things being equal. As prices of food fall it will have a positive impact on affordability. The incidence mal nutrition in Ghana will be reduced. The increase in food stocks will also enhance the country's emergencies preparedness. In sum, the proposed project will support government efforts to improved food security and emergency preparedness of the nation.

The project will add to the food stocks in the country and contribute to government initiatives aimed at achieving the Millennium Development Goal One. That is reducing the incidence of hunger by 50% by 2015. In view of this the project impact is significant. It is long term and regional because the agriculture products will be distributed across the country.

Improved Land and Environmental Management

Operational Phase

Land use and land management reforms proposed under the project are expected to ensure sustainable use of land resources. This will encourage investment into farming practices that support land conservation in the long term. In addition, the introduction of scientific methods of farming through sustained extension services will ensure the intensive use of land. The effect of these reforms will be minimal land erosion, improved fertility and ultimately higher yields and productivity. The expected output per hectare of the selected crops will compare

favourably with achievable yields. This makes the project impact significant localised and long term.

Employment Opportunities and Improved Income Profiles

Constructional Phase

During the construction phase, people will be employed directly as labourers, drivers, engineers etc. Women from the local communities will sell food and provide other services for the work force at various sites.

Operational Phase

Over 2000 farmers of various categories will be working on the irrigated fields when the project is fully operational. Again, the post construction phase will see a rapid influx of migrants into the project area. As in the case of most infrastructure projects in Ghana, women and men engaged in trading activities in the communities within the project zone will experience increase in their daily sales. The existing low levels of income will improve during the operational phase of the project. More importantly, the opportunity to farm three or four times a year using scientific methods of farming and animal husbandry will improve agricultural output and productivity. The marketing and processing models proposed as part of the project activities will reduce marketing bottlenecks. The effect of these interventions is an improved income profile of beneficiary farmers.

5.4 Determination of environmental and social significance of impacts

The actual impact significance rating depends on a lot of factors, including:

- the magnitude of the impact;
- the sensitivity and value of the resource or receptor affected;
- compliance with relevant laws, regulations and standards;
- views and concerns of stakeholders;
- overall worker/public comfort; and
- likelihood of occurrence.

5.4.1 Categories of impact significance

A 'negligible or nil impact' or an impact of negligible significance is where a resource or receptor will not be affected in any way by a particular activity, or the predicted effect is deemed to be imperceptible or is indistinguishable from natural background levels. A 'minor impact' or an impact of minor significance is one where an effect will be experienced, but the impact magnitude is sufficiently small and well within accepted standards, and/ or the receptor is of low sensitivity/value. In such instances, standard construction/ operational practices can address such impacts. A 'moderate impact' or an impact of moderate significance is where an effect will be within accepted limits and standards. Moderate impacts may cover a broad range, from a threshold below which the impact is minor, up to a level that might be just short of breaching an established (legal) limit. In such cases, standard construction practices can take

care of these impacts but mitigation measures may also be required. A 'major impact' or an impact of major significance is one where an accepted limit or standard may be exceeded, or large magnitude impacts occur to highly valued/sensitive resource/receptors. In such cases, alternatives are required to address such impacts otherwise mitigation measures should be adopted with strict monitoring protocols.

The above classification used in the tables below is largely subjective at this stage, and may be overruled by new site-specific issues or information and detailed project activities not captured in this framework. In the course of project implementation, ESIAs will be prepared for sub-project activities that require that instrument at commencement and this will provide more specific details.

Some of the major potential environmental issues/impacts arising from project activities at the construction, operation and decommissioning stages are listed in the table below.

Table 17: Potential project activities and associated potential adverse environmental and social
impact issue

No	Projects and	Potential Major Environmental and	Environmental
	Associated Activities	Social Impact Issues	Significance
1.	Dams	Water pollution	Moderate
		Soil erosion	Moderate
		Flooding	Major
		Alteration of hydrological regime	Major
		Destruction of flora and fauna habitat	Major
		Changes in biodiversity	Major
		Resettlement related issues	Major
		Land take	Major
		Spread of disease	Major
		Altered downstream water uses	Major
		Micro climate changes	Moderate
		Dam failure	Moderate
2	Diversion of rivers	Water pollution	Moderate
		Flooding	Moderate
		Alteration of hydrological regime	Major
		Destruction of flora and fauna habitat	Major
		Changes in biodiversity	Major
		Resettlement related issues	Moderate
		Land take	Moderate
3	Irrigation canals	Water pollution	Moderate
		Flooding	Moderate
		Alteration of hydrological regime	Moderate
		Destruction of flora and fauna habitat	Moderate
		Changes in biodiversity	Moderate
		Resettlement related issues	Moderate
		Water related diseases	Major
		Land take	Moderate
4	Access roads	Dust and noise pollution	Major

No	Projects and	Potential Major Environmental and	Environmental
	Associated Activities	Social Impact Issues	Significance
		Water pollution	Moderate
		Solid waste disposal	Moderate
		Waste oil/ fuel disposal	Moderate
		Public health and safety	Major
		Traffic congestion and delays	Minor
		Land take	Minor
5	Power supply	Land take	Minor
		Resettlement related issues	Minor
		Air quality deterioration	Minor
		Noise/ vibration	Moderate
		Public safety	Minor
		Fire management	Moderate
6	Plantation	Water pollution	Major
	development	Soil erosion	Major
	(agricultural fields)	Flooding	Moderate
		Alteration of hydrological regime	Moderate
		Destruction of flora and fauna habitat	Major
		Changes in biodiversity	Major
		Resettlement related issues	Major
		Soil and land degradation	Major
		Agro chemical usage	Major
		Pest management	Major
		Groundwater pollution	Moderate
		Micro climate changes	Moderate
		Salinization	Major
		Fire management (bush fire)	Major
7	Agro processing	Land clearing- vegetation loss	Moderate
	facilities	Air quality deterioration	Minor
		Noise	Moderate
		Water pollution	Major
		Changes in aquatic life and habitat	Major
		Occupational safety	Major
		Public safety	Moderate
		Solid waste disposal	Major
Socia	l Impact	•	. v
8	General	Livelihood loss	Major
		Community disruption	Moderate
		Cultural heritage site	Moderate
		Increase in women work burden	Moderate
		Loss of land for women	Moderate
		Loss of land for land-poor	Major
		Loss of access to non-cash or food crops-	Moderate
		medicinal plots	
		Exclusion of community voice in	Major
		transactions between investors and	
		traditional authorities	
	1	u autional autionues	

6.0 MITIGATION GUIDELINES

6.1 Mitigation considerations and options

The mitigation measures are applied to impacts of environmental and social significance and in this case to all moderate and major adverse impacts. Specific measures have been suggested in this regard where practicable. With regard to negligible and minor impacts (i.e. where the project activity is not expected to cause any significant impacts) best practical measures have also been recommended where appropriate to improve the environmental and social performance of the Project.

The mitigation options considered include project modification, provision of alternatives, project timing, pollution control, compensations and relocation assistance. In cases where the effectiveness of the mitigation is uncertain, monitoring programmes are introduced.

6.2 Recommended mitigation measures

The mitigation measures or guidelines have been designed in order to avoid, minimize and reduce negative environmental and social impacts. The project will conform with the Bank's Environmental, Health and Safety Guidelines. The mitigation measures are presented in the following tables in a descriptive format.

Impact issues	Description of mitigation measures					
Physical Environment						
Waste disposal	 sposal Solid non toxic waste Adequate waste reception facilities should be provided at project sites/camp sites Final disposal should be at dump sites approved by the local District Assembly Waste oil /fuel Spent or waste oil from vehicles and equipment should be collected and temporarily stored in drums or containers at site Waste oil should be disposed of by oil marketing companies or agents approved or recognized and have the capacity to undertake oil disposal 					
Air pollution	 The Projects should require that construction contractors operate only well-maintained engines, vehicles, trucks and equipment. A routine maintenance program for all equipment, vehicles, trucks and power generating engines should be in place. The project should ensure the use of good quality fuel and lubricants only If dust generation at the project/construction site becomes a problem, limited wetting of sites and or unloading and reloading points should be done to reduce dust raising Construction traffic speed control measures should be enforced on unpaved roads (speed limits through communities should be ≤50km/hr on unpaved or untarred roads and near or at project site should be ≤30 km/hr). Engines of vehicles/trucks and earth-moving equipment should be switched off when not in use. 					
Noise and vibration	 Engines of vehicles/trucks and earth-moving equipment should be switched off when not in use. The Projects should require contractors to use equipment and vehicles that are in good working order, well maintained, a that have some noise suppression equipment (e.g. mufflers, noise baffles) intact and in working order. This will be achie by making it a component of contractual agreements with the construction contractors. Contractors will be required to implement best driving practices when approaching and leaving the site (speed limit of ≤ km/hr) to minimize noise generation created through activities such as unnecessary acceleration and breaking squeal. Engines of vehicles/trucks and earth-moving equipment should be switched off when not in use. 					
Impacts on Landscape and Visual Receptors	 Project sites should be boarded off from public view during construction Good house-keeping at construction sites should be ensured 					
Impact on traffic and	Only road worthy vehicles and trucks should be used to avoid frequent breakdowns on the roads					

Table 18: Mitigating Potential Environmental and Social Impacts/Concerns

Impact issues	Description of mitigation measures						
Public safety	Only experienced drivers should be employed						
Water use	Obtain water abstraction permit from the WRC						
Water pollution	• No garbage/refuse, oily wastes, fuels/waste oils should be discharged into drains or onto site grounds						
	Fuel storage tanks/sites should be properly secured to contain any spillage						
	• Maintenance and cleaning of vehicles, trucks and equipment should take place offsite especially where project sites are close						
	to water bodies.						
	• Toilet facilities should be provided for construction workers to avoid indiscriminate defecation in nearby bush or local water						
	bodies						
Soil and Land	• Minimize land clearing areas as much as possible to avoid unnecessary exposure of bare ground to the elements of the						
degradation	weather						
	Revegetate cleared areas as early as possible						
	• As much as possible, avoid construction work in the rainy season						
Impact on fauna and	 Avoid unnecessary exposure and access to sensitive fauna habitat areas 						
habitat	• For identified or suspected sensitive habitats (swamps/ wetlands), regular inspection or monitoring should be carried out in the						
	area prior to start and during work.						
	If sensitive habitats are encountered, Project activities should cease and the Project should consult Wildlife Division to						
	determine the appropriate course of action.						
	If the project site is discovered as a sensitive habitat area, the Project should engage the Wildlife Division to develop a						
	suitable plan.						

Impact issues	Description of mitigation measures
Impacts on water bodies and aquatic life	 The Projects should require that contractors implement a hazardous materials management plan that includes specification for proper storage and handling of fuels, oil, wastes, and other potentially hazardous materials as well as a plan for containment and cleanup of accidental spills into the aquatic environment. During pre-installation and installation of project facilities, spotting of sensitive aquatic life should form part of the project activities. Should these species be observed in the vicinity of the work area, the project should execute measures to avoid destruction or disturbance. Project staff must report sightings of any injured or dead aquatic life (fishes) immediately, regardless of whether the injury or death is caused by a Project activity. The report should include the date and location of the animal/strike, and the species identification or a description of the animal. The report should be made to the EPA or Wildlife Division. The Project workforce and local communities should be educated to ensure that the importance of environmental protection and nature conservation are effectively communicated and that wider appreciation of environmental issues and construction best practice are fostered. Areas close to water environment that are disturbed during construction activities (such as trench digging) should be rehabilitated areas should be surveyed on weekly basis for the first month after rehabilitation, and a monthly basis for the subsequent five months, to monitor levels of erosion in the vicinity of the development. If observations indicate that significant erosion and sediment transport is taking place (i.e. that rehabilitation has been unsuccessful) additional mitigation should be employed to reduce erosion.
Decommissioning of projects	• Social and Environmental Contract Clauses should be added in bidding documents such as the imperative and conditional agreement to clean up land before handing it over to either the Government/Local community.
Social Environment	
Involuntary displacement	 As much as possible, project should avoid areas with potential displacement/involuntary resettlement issues. Screening should be done at the onset of each sub-project to determine potential areas where displacement/involuntary resettlement may occur. Prepare and implement Resettlement Action Plan (RAP) where there is a likelihood of displacement/involuntary resettlement. Commensurate compensation should be paid to project affected persons (PAPs)

Impact issues	Description of mitigation measures					
Local economy,	• If a site is acquired, all project affected persons should be provided with livelihood assistance based on their current income					
Employment and loss	levels or the project should assist such persons obtain new jobs immediately without any loss of income. It should be done in					
of livelihood	accordance with the Resettlement Policy Framework (RPF) or the Resettlement Action Person whichever is applicable.					
	• Contractors should use local labour as much as possible and where available.					
	Alternative grazing fields should be provided for pastoralists in case project activities impacts on grazing fields					
Deprivation of use of	• Due process should be followed to establish the true owner of any land, be it family or stool land. Once established, the					
land	project should acquire the site by paying appropriate compensation. Recognition of customary land ownership structure that					
	would require putting in measures (participation of community in consultation, dissemination of payment information) to					
	ensure that compensation and lease payments are utilized by communities. The land compensation should be in accordance					
	with the resettlement policy framework (RPF)					
Loss of structures/	For a project site to be used, irrespective of the land compensation, appropriate compensation should be paid to the owner for any					
properties	structures/ properties which are permanent structures at the site. Depreciation should not be factored during valuation of these					
	properties. The compensation process should satisfy the RPF developed for the project.					
	Appropriate compensation should be paid for any damaged or destroyed propriety that belongs to affected persons. No					
	depreciation during valuation of these properties.					
Impacts on recreation	Appropriate notices and warning signs will be erected around working areas and public areas to warn prospective trespassers of					
and public areas	any danger or risk					
Impacts on Human	• Trucks carrying construction materials such as sand, quarry dust, laterite etc. will have the buckets covered with tarpaulin or					
Health/ Safety and	appropriate polythene material from or to project site					
sanitation	Only road worthy vehicles/trucks should be used					
	Only experienced drivers/operators should be employed					
	• Except for areas secured by fencing, all active construction areas will be marked with high-visibility tape to reduce the risk					
	accidents involving pedestrians and vehicles.					
	• All open trenches and excavated areas will be backfilled as soon as possible after construction has been completed. Access to					
	open trenches and excavated areas will be secured to prevent pedestrians or vehicles from falling in.					
	• Adequate sanitary facilities will be available for workers and open range defecation will not be countenanced.					
	• Construction workers will be provided with and educated to wear suitable Personal Protective Equipment (PPE) including					
	hard hats, overalls, high-visibility vests, safety boots, earplugs, gloves etc.					

Impact issues	Description of mitigation measures					
	• Construction workers should be educated to adhere to basic rules with regard to protection of public health, including most importantly hygiene and disease (HIV) prevention.					
Impacts on cultural heritage/archaeologic al interest /existing ecologically sensitive areas	 The pre-construction surveys should identify cultural heritage resources and existing ecologically sensitive areas that the project should avoid and by-pass these resources. The Project should implement a chance find procedure and reporting system to be used by contractors in the event that a cultural heritage feature or ecologically sensitive item/issue is encountered. 					
Impacts on Human Health and Public Safety	 The Project will require all contractors to implement an Environmental, Health and Safety (EHS) plan which will outline procedures for avoiding health and safety incidents and for emergency medical treatment. This will be achieved by making it a component of contractual agreement. Contractors will be required to wear suitable Personal Protective Equipment (PPE) including hard hats, high-visibility vests, safety boots and gloves and life vests as appropriate in accordance with the EHS plan. All construction and other workers will be sufficiently trained in the safe methods pertaining to their area of work to avoid injuries. 					
Marginalisation of women	 Provide women with labour and time saving machinery through the setting up of plant pools within reach such as districts and communities through the collaboration of the Ministries of Agriculture, Trade and Industry, and Women and Children. Access to improved variety of seeds and seedlings as well as fertilizers and other chemicals needed to improve agricultural methods, should be enhanced by making them affordable to women farmers. Women farmers must be educated on new variety of crops that are being introduced as well as on other new and improved methods of farming through extension services. More women extension services workers should be allocated to districts and communities where women farmers predominate as this will enhance their interaction, especially in areas where married women are traditionally barred from being friendly with other men. Women's time constraints need to be taken into consideration when designing programmes for them, be it training or otherwise. More women participation in consultations and separate women-only meetings to be established. Women- suitable timing for consultations so that attendance does not clash with other priorities. 					

Impact issues	Description of mitigation measures					
Community disruption	Schedule regular meetings with the community					
usiuption	Continuous engagement of communities using Participatory Rural Appraisal (PRA) methods					
	Implement grievance redress mechanisms					
Cultural heritage site	Inventorying of cultural heritage sites					
	Discuss and agree with community to relocate if necessary					
Increase in women	Education programmes on time management should be instituted					
work burden	Adequate compensation for work done by women					
Loss of land for women	Implement RPF/RAP					
Loss of land for land- poor	• Implement RPF/RAP					
Loss of access to non-	• Implement RPF/RAP					
cash or food crops- i.e. medicinal plots						
Exclusion of	Schedule regular meetings with the community					
community voice in	Continuous engagement of communities using Participatory Rural Appraisal (PRA) methods					
transactions between investors and	Implement grievance redress mechanisms					
traditional authorities						

7.0 ENVIRONMENTAL AND SOCIAL MANAGEMENT FRAMEWORK

Environmental and social planning, implementation and management are undertaken by MoFA for its development projects to cover environmental and social assessment (ESA) and the pre-project/project planning processes. Key stages of the ESA include proposal screening, ESIA and mitigation measures, while the pre-project/planning process involves project concept, identification, design and appraisal. The ESA process links up with the pre-project/planning process signifying the importance of the two processes (i.e. EA and feasibility) to influence one another in the development of the GCAP. In the context of the ESMF, environmental and social planning identifies and assesses the potential concerns and implications that may arise with the implementation of the GCAP, in order to influence the design and other engineering feasibility options and decisions, for informed and sustainable project development. The successful implementation of the ESMF depends on the commitment of MoFA and related institutions, the capacity within the institutions and the appropriate and functional institutional arrangements among others.

The MoFA, Lands Commission, and EPA as well as MESTI were identified as directly associated with the preparation, review and the implementation of the ESMF. The Ministry of Food and Agriculture (MoFA), Wildlife Division (WD), Lands Commission (LC) and the project communities were involved for their inputs regarding the appropriate environmental, social and health safeguards to be observed when the sub-projects are being implemented. The contractor(s) to be employed to undertake construction works will also have a role to play in the implementation of the sub-projects. This section addresses the following key areas of the ESMF implementation:

- Roles of Key Stakeholders in the ESMF implementation;
- Capacity building;
- Environmental and social monitoring and reporting; and
- ESMF implementation budget.

Thus, the ESMF implementation provides guidance on procedures to be followed and standards to be met in implementing the GCAP which should be in agreement with national and World Bank safeguard provisions. Roles and responsibilities are clearly defined as well as monitoring protocols to be followed to ensure that the required provisions are adhered to.

7.1 The Environmental and Social Screening Process

A screening process, selection and evaluation of GCAP projects are required to manage environmental and social aspects of these activities. The extent of environmental assessment that might be required prior to the commencement of the projects will depend on the outcome of the screening process (see checklist in Annex 4). MoFA will use this checklist to screen all potential projects and report accordingly as part of the usual project formulation (feasibility phase) exercise. The purpose of the screening process is to determine whether projects are likely to have potential negative environmental and social impacts; to determine appropriate mitigation measures for activities with adverse impacts; to incorporate mitigation measures into the project design; to review and approve projects proposals and to monitor environmental parameters during implementation. The extent of environmental and social work that might be required for the projects prior to implementation will depend on the outcome of the screening process. This process should include screening for possible resettlement impacts.

7.2 ESIA Procedure to be followed for GCAP Projects

The World Bank safeguard policy OP/BP 4.01 provides guidance on the environmental assessment procedures for WB funded projects. The Ghana EIA procedures (EPA, 1995) have also established a process to screen and evaluate all developments, undertakings, projects and programmes which have the potential to give rise to significant environmental impacts. The two processes are largely similar and the Ghanaian procedures are therefore given in the following sections. GCAP will ensure the project activities fall within the provisions under the World Bank policies that have been triggered by the project whilst ensuring that the Ghana EPA regulations and guidelines relevant for the sub-activity are complied with.

A GCAP project will only commence when an environmental permit has been procured from the EPA. The Agency has provided the list of projects for which ESIA is mandatory. These have been given in the Annex and are consistent with the World Bank categorization of projects.

The following steps will be followed by MoFA, the implementing agency, to ensure environmental and social compliance of the GCAP project.

Step 1: Environmental Registration of the GCAP sub-project

The project's Environmental Safeguards Specialist will provide safeguards supervision over all GCAP associated projects. The specialist will be directly responsible for the registration of GCAP sub-projects with the EPA as required by law. The Environmental Assessment Registration Forms are available at all EPA offices to register every project/ development that may have an impact on the environment.

A sample copy of the EA1 Form is provided in the Annex and the mitigation measures suggested in this ESMF as well as the checklist used in the screening exercise should assist to complete this Form. For projects for which EIA are mandatory, the Environmental Safeguards Specialist will register with Form EA1 otherwise Form EA2 will be used. This is a requirement under the Environmental Assessment Regulations LI 1652 (1999).

Step 2: Screening

This activity in accordance with the Environmental Assessment Regulation, 1999 (LI1652) is the responsibility of the EPA. The Agency, within 25 days of receiving the Registration Form take a decision by placing the project at the appropriate level of environmental assessment. The results will be communicated to the implementing agency with reasons, which could be any of the following:

- Objection to the project
- No objection to the project (equivalent to World Bank Category C Project)
- Preliminary Environmental Assessment (PEA) will be required
- Environmental and Social Impact Assessment (ESIA)

For projects receiving the 'no objection' from the EPA (equivalent to WB Category C project) and therefore have only minor environmental and social risks, the implementing agency may move to implementation in accordance with pre-approved standards or codes of practices or pre-approved guidelines for environmental and social management.

Step 3: Conduct environmental and social assessment studies

For sub-projects for which the decision is to conduct a Preliminary Environmental Assessment (PEA) or Environmental and Social Impact Assessment (ESIA), stand-alone reports will be prepared. For projects requiring PER or ESIA, a standalone Environmental and Social Management Plan (ESMP) will also be prepared.

The Environmental Safeguards Specialist will prepare the Terms of Reference (TOR) for the PER and ESIA studies, consult with stakeholders and seek the World Bank's No Objection on the TOR. After the Bank clears the TOR, the Specialist will work with the project's procurement unit to recruit a suitable consultant(s) for the ESIA studies following the procurement rules. The ToR may be prepared using issues identified during the screening exercise and also the registration of the project with the EPA. Also, the impact mitigation measures provided in this ESMF may provide some basis for the design of the ToR.

The ESIA will identify and evaluate potential environmental and social impacts for the proposed activities, evaluate alternatives, and design mitigation measures. It will also analyze any cumulative impacts, where applicable. The preparation of the ESIA will be done in consultation with stakeholders, including people who may be affected. Public consultations are critical in preparing a proposal for the activities of the projects likely to have impacts on the environment and population. The public consultations should identify key issues and determine how the concerns of all parties will be addressed in the ESIA. When an ESIA is necessary, the administrative process enacted by the EPA will be followed and executed.

Proced	lures for projects requiring an ESIA
First s	tage : Preparation of Terms of Reference The results of identification, and extent of the ESIA (scoping), the terms of reference will be prepared by the Environmental Specialist.
Secon	d stage: Selection of consultant
	stage: Preparation of the ESIA with public consultation
	stage: Preparation of the ESIA with public consultation port will follow the following format:

- Executive Summary
- Introduction
- Institutional Frameworks Related to ESIA Preparation (policy, legal and administrative framework)
- Study methodology
- Description of Project (including interventions/activities)
- Analysis of Alternative Approaches
- Environmental Baseline Information
- Stakeholder Consultations
- Assessment of Potential Environmental and Social Impacts (identification, prediction and evaluation of significance).
- Mitigation Program
- Monitoring Plan
- Costed Environmental and Social Management Plan
- Bibliography
- Appendices

Step 4: Review and approval of the ESIA for the sub-project; Publication / Dissemination of ESIA

The Environmental Specialist will submit the draft ESIA to EPA. The report will be reviewed by a cross-sectoral National Environmental and Social Impact Assessment Technical Review Committee (ESIA/TRC) which is expected to:

- Assist the Agency in screening/reviewing all Environmental Assessment Applications and Reports (Environmental Impact Statements, Annual Environmental Reports, Environmental Management Plans and other related reports)
- Make recommendations to the Executive Director of the EPA for final decision-making
- Provide technical advice on conduct of assessments and related studies on undertakings and the reports submitted on them;
- Make recommendations on the adequacy of the assessment and any observed gap;
- Advice on the seriousness of such gaps and the risks or otherwise to decisions required to be made recommend whether the undertakings as proposed must be accepted and under what conditions, or not to be accepted and the reasons, as well provide guidance on how any outstanding issue/ areas may be satisfactorily addressed.

Copies of the ESIA will be placed at vantage points including the EPA Library, relevant District Assembly, EPA Regional Offices and MoFA head office and regional offices of project areas. EPA serves a 21-day public notice in the national and local newspapers about the ESIA publication and its availability for public comments.

Step 5: Public Hearing and Environmental Permitting Decision (EPD)

Regulation 17 of the LI 1652 specifies three conditions that must trigger the holding of a public hearing on a project by the Agency. These are:

- Where notice issued under regulation 16 results in great public reaction to the commencement of the proposed undertaking;
- Where the undertaking will involve the dislocation, relocation or resettlement of communities; and
- Where the Agency considers that the undertaking could have extensive and farreaching effects on the environment.

Where a public hearing is held, the processing of an application may extend beyond the prescribed timelines required for EPA's actions and decision-making.

Environmental Permitting Decision (EPD)

Where the draft ESIA is found acceptable, MoFA will be notified to finalise the reports and submit hard copies and an electronic copy. Following submission to EPA, the implementing agency shall be issued an Environmental Permit within 15 working days and issue gazette notices.

Where the undertaking is approved, MoFA shall pay processing and permitting fees prior to collection of the permit. The fees are determined based on the Fees and Charges (Amendment) Instrument 2015, LI 2228.

Responsibilities for the Implementation of the Screening Process

The ESMF will be implemented by MoFA that would establish a team of Environmental and Social Officers who will collaborate with the EPA and the World Bank safeguards team to ensure effective execution. Table 20 provides a summary of the stages and institutional responsibilities for the screening, preparation, assessment, approval and implementation of the GCAP project activities.

No.	Stage	Institutional responsibility	Implementation responsibility
1.	Screening of sub-projects to assist in determining	MoFA	Social and
	level of environmental and social assessment required		Environmental Specialists
2	Statutory Registration of projects with EPA	MoFA	Social and
			Environmental Specialists
3.	Determination of appropriate environmental and	EPA/ MoFA	Social and
	social assessment level/ category		Environmental Specialists
4	Selection validation	World Bank	Social and
			Environmental Specialists

Table 19: Summary of the Social and Environmental Screening Process and Responsibilities

No.	Stage	Institutional responsibility	Implementation responsibility		
5.	If ESIA is necessary				
5.1	Preparation of Terms of Reference (TOR)	MoFA	Social and Environmental Specialists		
5.2	Selection of Consultant	MoFA/GCAP Procurement Unit	Procurement Specialist, Social and Environmental Specialists		
5.3	Realization of the ESIA, Public Consultation and participation, Integration of environmental and social issues and mitigations into project designs, and in tendering/bidding documents	Consultancy firm/ Contractor	Social and Environmental Specialists Procurement Specialists		
6.	Review and Approval	EPA/ World Bank	-		
7.	Participatory Public Consultation and disclosure	MoFA/EPA/World Bank	Social and Environmental Specialists, ESIA Consultant		
8.	Implementation of environmental and social assessment and management plan	Sub-project beneficiaries	Social and Environmental Specialists		
9.	Development of participatory monitoring indicators	MoFA	Environmental and Social Specialists, M&E Specialist, ESIA Consultant		
10.	Surveillance and participatory monitoring	MoFA//EPA/ World Bank	Social and Environmental Specialists, M&E Specialist		

Other relevant World Bank provisions

The national provisions for the management of resettlement related issues are not fully developed and therefore do not comply fully with the World Bank safeguards policy on Involuntary Resettlement (OP/BP 4.12). Thus, it is expected that the WB OP/BP 4.12 will be mostly applied if any of the sub-projects triggers resettlement or displacement. In this case, a Resettlement Action Plan (RAP) or its Abbreviated version (ARAP), will be prepared as a standalone report to guide the management and implementation of resettlement/displacement issues.

The World Bank OP/BP 4.04 and OP/BP 4.36 have been triggered in this project. While the project is not expected to affect natural habitats, ESIAs prepared during implementation will address any impacts to natural habitats. The project will avoid adverse impacts on natural habitats and, where necessary, appropriate plans will be prepared and/ or offsets established to mitigate any impacts. Similarly, for forests, the project may involve some forestation activities. Management plans will be prepared as and when necessary.

The World Bank OP/BP 4.09 has also been triggered and a Pest Management Plan (PMP) has been prepared as a standalone report.

The project also triggers OP/BP 4.11 and thus GCAP, contractors and all partners involved in project implementation will follow the chance find procedures below:

Chance Find Procedures Cultural Resources

Should the project encounter a cultural, historic or archaeological property or cultural resources in the form of historic and archaeological relics or if any cultural resources are found, the following principles and procedures will be followed:

- Execution of work will stop as soon as cultural sites are found;
- Important cultural sites will be marked and fenced during construction period;
- MoFA will collaborate with the Museums and Monuments Board in determining and avoiding damage to cultural sites and resources and also determine appropriate place to relocate as well as means of relocation;
- Cultural resources uncovered during the project construction works will be handed over to the National Museums and Monuments Board for preservation or preservation of the site;
- Salvage excavation and relocation of artifacts or ruins from a cultural site will be undertaken in consultation with Museums and Monuments Board

Notwithstanding the above procedures, the following Clauses are proposed to be <u>added in</u> <u>contractors' contract:</u>

Protection of archaeological and historical sites

- a) Upon discovery of ancient heritage, relics or anything that might be or is believed to be of archaeological or historical importance during the execution of works, immediately suspend activity and report such findings to the Site Engineer so that the National Museums and Monuments Board may be expeditiously contacted for fulfillment of the measures aimed at protecting such historical or archaeological resources.
- b) The contractors shall take the necessary measures to prevent any person or equipment that may damage the article or things and shall provide barricades, fences, and signals and, if necessary, protect against atmospheric agents, as directed by the engineer, also guard service may be required by the engineer.
- c) The supervising engineer shall take the following measures to:
 - Notify the National Museums and Monuments Board.
 - Request that a representative make a site inspection.
 - Cessation of work in the vicinity of the find until the visit of the representative.

The decision by the National Museums and Monuments Board on possible salvage or excavation shall be undertaken within 48 - 72 hours of notification.

The project triggers OP/BP 4.37. The World Bank distinguishes between small and large dams for application of its Policy on Safety of Dams, OP/BP 4.37, as follows:

- a. Small dams are normally less than 15 meters in height. This category includes, for example, farm ponds, local silt retention dams, and low embankment tanks.
- b. Large dams are 15 meters or more in height. Dams that are between 10 and 15 meters in height are treated as large dams if they present special design complexities-for example, an unusually

large flood-handling requirement, location in a zone of high seismicity, foundations that are complex and difficult to prepare, or retention of toxic materials. Dams under 10 meters in height are treated as large dams if they are expected to become large dams during the operation of the facility.

GCAP has earmarked four major gravity irrigation schemes for rehabilitation and modernization namely the Kpong Irrigation Scheme (KIS), Kpong Left Bank Irrigation Project (KLBIP), Tono Irrigation Scheme, and Vea Irrigation Scheme. Design works have been completed for all the four schemes and for the KLBIP, a contractor has been selected and construction works are likely to start in March 2018.

The KIS and KLBIP receive water supply from the Kpong Hydro-electric Dam which was constructed to serve two purposes of power generation and irrigation. The Volta River Authority (VRA) is the operator of the dam and they regularly carry out dam safety assessments. The recent dam safety assessment was in 2015 which the project (MoFA) and the World Bank have assessed the report prior to commencement of the design works and found it to be satisfactory.

Both Tono and Vea Irrigation Schemes also have dams and that necessitate dam safety assessments. The project has engaged an independent firm to carry out dam safety assessments on the schemes and the recommendations have been incorporated into the designs. At the moment, the project has submitted the Dam Safety Assessment reports to the World Bank for clearance.

Under the second restructuring, MoFA will carry out feasibility studies for selected six-small irrigation schemes at different location of the country. Due to constraints on funds, it is proposed that interventions will end at the study level for now. MoFA will ensure that the necessary safeguards documents including dam safety assessment, ESIA and ESMP are prepared for these facilities in compliance with national regulations and World Bank safeguards policies. Currently, the TORs for Dam Safety Assessment and ESIA studies have been cleared by the Bank.

The project also triggers OP/BP 7.50 Policy on Projects on International Waterways. Before commencement of GCAP, the Government of Ghana (GoG), through the Volta Basin Authority (VBA) submitted a Notification Letter to all the riparian countries informing them of the proposed project activities and the anticipated impact on water extraction and use, seeking a No-Objection which was obtained. The exception to the Notifications covers all the irrigation schemes to be rehabilitated by the project.

The project also triggers Policy on Forestry (OP/BP 4.36) and Natural habitats (OP/BP 4.04). Should there seem to be impact on forestry and/or critical habitat, MoFA will write to Game and Wildlife Division of the Forestry Commission with a map of the project to ascertain that the area in question is not a protected area or an area of Global Significant Biodiversity Area. These issues will be captured in the ESIAs to be prepared for sub-projects.

Technical Specifications and Standards

7.2.1 Technical specifications

MoFA with technical support from its department and agencies, will be responsible for the development and presentation of clear guidelines for the design and provision of technical specifications and standards to assist the private sector to plan for projects. These will ensure the streamlining of approaches and activities for sound implementation of projects. These will include adequate reference to sector norms and prescribed national codes of practice. The private sector will be well aware of applicable technical provisions and fit their projects into these accordingly.

7.2.2 Environmental standards

The EPA is responsible for setting environmental standards and has in place both general and sector specific guideline values. These standards and in some cases guidelines are required for the management of pollutant emissions. In situations where standards which therefore have legal backing are available then these must be followed. Otherwise, national guidelines or the World Bank guidelines could be used. In most cases, these are practically similar.

7.3 Environmental and Social Monitoring and Reporting

Monitoring is a key component of the ESMF during project implementation. Monitoring should be undertaken at the GCAP sub-projects implementation phase to verify the effectiveness of impact management, including the extent to which mitigation measures are successfully implemented. Monitoring should involve three areas namely:

- Compliance monitoring;
- Impact monitoring; and
- Cumulative impact monitoring.

The aim of monitoring would be to:

- Improve environmental and social management practices;
- Check the efficiency and quality of the EA processes;
- Establish the scientific reliability and credibility of the EA for the project; and
- Provide the opportunity to report the results on safeguards and impacts and proposed mitigation measures implementation.

7.3.1 Compliance Monitoring

This is to verify that the required mitigation measures, which are the environmental and social commitments agreed on by the MoFA and EPA (main environmental regulator) are implemented. Compliance monitoring would include inspections during construction of the project's components such as the various parts of the planned irrigation schemes as well as the right of way to verify the extent to which conditions based on which licenses are issued are adhered to. The operational/ decommissioning phase of the sub-projects of the GCAP will also be monitored. Compliance monitoring will be done by the EPA.

7.3.2 Impacts Monitoring

Monitoring of sub-projects impacts mitigation measures should be the duty of the Project Safeguards specialists. The Environmental and Social (E&S) safeguards given to the contractor in the contract specifications (in the Annex) should be monitored to ensure that works are proceeding in accordance with the laid down mitigation measures. The MoFA should ensure that the contractor submits report on work progress and any challenges in observing the E&S safeguards. The monitoring results should form a major part of the reports to be submitted to the EPA, the World Bank and other stakeholders.

7.3.3 Cumulative Impacts Monitoring

The impacts of the GCAP on the environmental and social resources within the Project's area of influence should be monitored with consideration to other developments which might be established. There should be collaboration between MoFA and other proponents to compare E&S safeguards guiding the individual projects implementation to ensure comprehensive management of cumulative impacts.

Table 20: Pro	ject monitoring	indicators and	responsibilities

Impact issue	Proposed Action/ Measures	Implementation tool/ criteria	Monitoring/ indicators	Verification	Project stage	Responsibility
Solid waste disposal	-Provide adequate waste reception facilities at construction/work camp sites -Dispose of waste at District	-EHSP/Waste Management Plan/Construction site management plan	Number of site waste bins Final disposal	Weekly checks by project engineers	Construction Operation	Contractors Project engineers
	Assembly approved waste dump sites		records		`	
Waste oil/fuel disposal	Provide drums or containers for temporarily storage of spent or waste oil from vehicles and equipment	EHSP/Spill prevention and control plan	Waste oil drums or containers on site Waste oil collection	Monthly checks by project engineers	Construction	Contractors
	Dispose of waste oil through recognized oil marketing company or approved agent		and disposal records		Operation	Project engineers
Air/noise pollution	 -Purchase sound equipment/ machinery for project -Operate well maintained engines, vehicles, trucks and equipment. -Use good quality fuel and lubricants -Suppress dust generation at project sites -Reduce traffic speed on unpaved roads through communities and at project sites -Switch off engines of vehicles/trucks and earth-moving equipment when not in use. 	 Part of contract agreement with contractor -A routine maintenance program or plan for equipment/ machinery -Purchase fuel at recognized fuel/ filling stations Speed limits on unpaved roads through communities should be ≤50km/hr and near or at project site should be ≤30 km/hr 	-Maintenance plan implementation -Grievances recorded	 -Independent checks by project engineers -Maintenance records verified by project engineers -Self check by contractor 	Construction	Contractors / Project engineers
Impacts on Landscape and Visual Receptors	Project sites should be fenced off from public view and ensure good house-keeping at construction sites	Construction site management plan	Implementation of Plan	-Self check by contractor	Construction	Contractors / Project engineers
Impact on traffic	-Use only road worthy vehicles and trucks -Use experienced drivers	Purchase sound vehicles and trucks /machinery for project Driver qualification	-Traffic incidence records -Grievances recorded	Project engineers to verify Self check by contractor	Construction	Contractors / Project engineers
Water pollution	-No garbage/refuse, oily wastes,	EHSP/ waste management	-Visibility of oil on	-Daily self checks by	Construction	Contractors /

Impact issue	Proposed Action/ Measures	Implementation tool/ criteria	Monitoring/ indicators	Verification	Project stage	Responsibility
	fuels/waste oils should be discharged into drains or water bodies -Fuel storage tanks/sites should be properly secured -Maintenance and cleaning of vehicles, trucks and equipment should take place offsite. -Provide toilet facilities for construction workers	plan Spill prevention and control plan/EHSP Construction site management plan EHSP	water bodies -On site erosion features Proposed actions implemented	contractors -Periodic reports on performance by contractor to project engineers -Spot checks/audits by project engineers	Operation	Project engineers Investor Project engineers
Impact on fauna and habitat	-avoid unnecessary exposure or access to sensitive habitat. -Regular inspection or monitoring should be carried out in sensitive areas eg. swamps/ wetlands the area prior to start of work.	If a sensitive habitat is discovered in the work area or vicinity, Project activities should cease. The contractor should notify project engineers who will consult Wildlife Division to determine the appropriate course of action.	Presence of sensitive habitat at project area/beach	-Regular self-checks by contractor -	Construction	Contractors / Project engineers/Wildlife Division/ EPA
Impacts on inland water bodies and Fauna/ habitat	-Ensure proper storage and handling of fuels, oil, wastes, and other potentially hazardous materials. -Regular monitoring of suspected or known sensitive areas should form part of the project activities. -Project activities should avoid disturbance of habitat or sensitive areas in working area. -Project must report sightings of any injured or dead aquatic life (fishes).	-Hazardous material management plan/ oil spill prevention and control plan -Regular fauna observation report -Awareness raising for contractor personnel	Implementation tools Water accidents/incidents recorded	-Daily self-checks by contractor -Periodic reports on performance by contractor to client -Spot checks and audit by project engineers -Grievances recorded	Pre-construction, construction and maintenance	Contractors / Project engineers

Social Impact Assessment

Type of impact	Description of mitigation	n Implementation tool/	Monitoring indicator	Verification	Project stage	Responsibility
	measures	criteria				
Physical displacement	For acquired sites, the affect		PAPs removed and	Records to confirm		MoFA Social
	persons to be given relocati	n RPF	absent from site	PAPs received or	construction	Safeguards
	assistance (cash or kind)			provided with		Specialist

Type of impact	Description of mitigation measures	Implementation tool/ criteria	Monitoring indicator	Verification	Project stage	Responsibility
	For acquired sites, to relocate communities and properties	Resettlement Action Plan (RAP or ARAP)		relocation assistance Resettlement plan implemented		
Employment and loss of livelihood	PAPs provided with livelihood assistance or assisted to get new jobs immediately without any loss of income.	RPF, RAP/ARAP	Caretaker complaints	PAPs employed elsewhere or evidence of livelihood assistance given	Pre- construction	MoFA Social Safeguards Specialist
	<u>General</u> Use local labour as much as possible and where readily available.	Contractor labour policy	Complaints from local communities	Project engineers to verify quota to locals prior to recruitment of construction workers	Construction	Contractors / Project engineers/ MoFA Social Safeguards Specialist
Deprivation of use of land	Land acquisition	RPF, RAP/ARAP	Resettlement plan implementation	Evidence of acceptable compensation paid Resettlement plan	Pre- construction	MoFA Social Safeguards Specialist
				implemented		
Loss of structures/ properties	Compensation for loss of permanent structures and assist to relocate other properties.	RPF, RAP/ARAP	RPF implementation, Resettlement Action Plan implementation	Evidence of acceptable compensation paid Evidence of Resettlement plan implemented	Pre- construction	MoFA Social Safeguards Specialist
Impacts on recreation and public areas	Place notices and warning signs at working areas	EHSP	Grievance records	Warning signs/ notices in place	Construction	Contractors / Project engineers
Impacts on Human Health/ Safety and sanitation	-Cover buckets of trucks carrying construction materials such as sand, quarry dust, etc -Use road worthy vehicles/trucks and experienced drivers/operators -Active construction areas to be marked with high-visibility tape -Backfill and or secure open trenches and excavated areas.	EHSP Vehicle maintenance programme/plan in place Construction site management plan	-Health and safety incident register -Grievance records	Health and safety plan under implementation -Daily self-checks and verification by contractor -Spot checks by project engineers -Periodic reports by	Construction	Contractors, Project engineers, Environmental Safeguards Specialist

Type of impact	Description of mitigation measures	Implementation tool/ criteria	Monitoring indicator	Verification	Project stage	Responsibility
	 -Provide adequate sanitary facilities -Provide PPEs for construction workers. -Educate construction workers on site rules/regulation and hygiene and disease (HIV) prevention. 	EHSP EHSP EHSP		contractor to project engineers		
Impacts on cultural heritage/ archaeological interest /existing marine infrastructure and services	-Identify cultural heritage resources and existing ecologically sensitive areas.	Pre-construction surveys / Chance finds procedure	Cultural/ archaeological resources/ existing infrastructure encounter incidence register	-Chancefindsprocedureunderimplementation-Daily self -hecks andverificationbycontractorPeriodicreportspoint of projectengineers	Pre- construction and construction and repairs/ recovery	Contractors, Project engineers, MoFA Safeguards Specialists
Impacts on Human Health and Safety	-Use Suitable Personal Protective Equipment (PPE). -Train all construction workers in safe methods of working.	EHSP	-Health and safety incident register -Grievance records	-EHSPunderimplementationSpotchecksandobservationsbyprojectengineers-Periodicreportsonperformancebycontractortoprojectengineers	Pre- construction and construction, and repairs/ recovery	Contractors, Project engineers, MoFA Safeguards Specialists
Marginalisation of women	 -Prioritise women in labour offers and job opportunities More women extension service workers should be allocated to areas where women work -Women's time constraints need to be taken into consideration when designing programmes for them, be it training or otherwise. 	ESMF	-no of women benefitting from project interventions (jobs) -no of women extension workers serving women farmers -no of women attending training	-periodic survey and assessment reports	Operation	MoFA, GIDA

8.0 INSTITUTIONAL CAPACITY FOR ESMF IMPLEMENTATION

8.1 Institutional roles and responsibility in the ESMF Implementation

The ESMF provides the environmental and social safeguards for the GCAP and its successful implementation, will depend largely on the key stakeholder institutions. This will ensure that the sub-projects are undertaken with due regard for the integrity of the resources to be affected by the project development activities. The roles of the major stakeholders are identified in an institutional role identification matrix in which the various components of the GCAP were matched with the institutions which have jurisdiction in the areas of licensing, permitting, assessment, monitoring, etc. The main institutions to implement the program and projects and to ensure sound management of the environmental and social aspects include:

- MoFA
- GIDA
- Government Regulatory Agencies

Ministry of Food and Agriculture (MoFA)

The Ministry of Food and Agriculture (MoFA) has established a unit with focus on environmental issues. The Land and Water Management Unit (LWMU) collaborates strongly with the EPA to mainstream environment into policy decisions. MoFA is the government ministry spearheading the GCAP effort and therefore plays a coordinating role among all the main stakeholders to ensure project success. The environmental and social management capacity at the head and regional offices in terms of ensuring compliance with World Bank safeguards policies, is however limited and this will need to be enhanced and utilized for the environmental success of the project. Also, the Agricultural Extension Unit/Department plays a critical role in disseminating sustainable agricultural practices to farmers. The project has already trained a number of Agricultural Extension Agents (AEAs) at the project districts in certain aspects of national environmental regulation and World Bank safeguards policies applicable to the project. MoFA will continuously strengthen environmental and social safeguards management capacity of the LWMU and Agriculture Extension Unit to ensure the sustainability of safeguards intervention once the project folds up.

Ghana Irrigation Development Authority (GIDA)

Additionally, sector agencies like GIDA have their environmental outfits. Again, this is not adequately equipped and will require some support to be capable of playing a full role in the environmental and social management of the irrigation schemes earmarked for rehabilitation under the project. More important is the fact that GIDA will be solely responsible for regulating and supervising the new irrigation management regime comprising private scheme management entities and Water Users Association. At the moment, the environmental unit of GIDA lacks staff and logistics because most GIDA staff have been retrenched and the institution faces financial constraints as a result of insufficient budgetary allocations. During the first restructuring, the project was mandated to support GIDA to build capacity in a number of areas identified in their strategic plan. Emphasis will be placed on environmental and social safeguards trainings to enable them carry out their new mandate which includes ensuring environmental and social sustainability of the irrigation schemes.

Regulatory Agencies

Regulatory agencies mainly involved in the GCAP project are the Environmental Protection Agency (EPA), Water Resources Commission (WRC) and the Lands Commission and their roles are detailed below:

Environmental Protection Agency (EPA)

The EPA is responsible for ensuring compliance with laid down ESIA procedures in Ghana in accordance with the EPA Act 1994 (Act 490) and its amendment, and the Agency is expected to give environmental approval for Projects. The ESIA is being applied in Ghana to development projects as well as other undertakings as an environmental permitting prerequisite and a major environmental management tool. The EPA is represented in all the ten (10) regions of the country and will support the project by exercising its permitting and monitoring powers. Though the Agency's technical capacity may be adequate there are issues with regard to logistics especially transport which therefore limits its monitoring and enforcement functions.

GCAP at the initial stages supported the Agency with a vehicle to enhance their mobility and supervision of GCAP interventions. However, there were operational challenges as additional costs including fuel and other field trip expenses could not be absorbed by the project. Given that MoFA is statutory not mandated to enforce environmental regulations as that function is the preserve of the EPA, it is important that the project strengthens its collaboration with the EPA. EPA's failure to enforce environmental compliance will send wrong signals to project beneficiaries and that may be disincentive and counter-productive to the project.

MoFA will strengthen collaboration with the EPA and will involve EPA staff as facilitators in safeguards training especially those that border on compliance with national regulations e.g. project registration processes, ESIA procedures/processes, permitting process, environmental monitoring, Annual Environmental Reporting etc.

Water Resources Commission (WRC)

The WRC is responsible for granting licenses for any water use activity and the procedures as laid down in the WRC Act 1998 (Act 526) will be followed. All project activities requiring such license will receive assistance from the WRC and the Commission will therefore provide adequate guidance to ensure that the proper procedures are used.

Lands Commission

The Land Valuation Board (LVB) is the statutory body ensuring that land required for projects are properly acquired and also transparent procedures are followed and fair and adequate compensation is paid. Though private firms may be invited to participate in the process, in case of disputes, the LVB would assist to ensure prompt settlement. Currently, a staff of the Lands Commission is attached to the project to advise on Land and Compensation matters.

8.2 Capacity Building Requirements

Competence of government i.e., the ability of active government parties to carry out their respective design, planning, approval, permitting, monitoring and implementation roles will, to a large extent, determine the success and sustainability or otherwise of the GCAP.

The objectives and provisions of this ESMF therefore cannot be achieved in the absence of relevant competencies on environmental and social management within MoFA, GIDA and other stakeholders such as the beneficiary nucleus and outgrower farmers as well as the proposed private scheme management entities. The following sections provide recommendations on capacity building to support the program's environmental and social management objectives.

Identification of Capacity Building Needs

GIDA

The Environmental Unit of GIDA, when well equipped and operational, will oversee the environmental and social sustainability of all functional irrigation schemes including the rehabilitated and modernized schemes. This includes compliance with EPA permit conditions and other applicable environmental regulations. This is important given that GCAP will phase out and there will be the need to sustain safeguards activities started by the project. MoFA will support staff of GIDA to undertake courses in the following areas which are in line with GIDA's Strategic Plan:

- Sustainable Environmental and Social Management;
- Pollution Management;
- Grievance Redress Mechanism;
- Alternative Dispute Resolution (ADR);
- Resettlement and Compensation Issues;
- Water Resources Management;
- Occupational Health and Safety
- Others: EPA permitting process, ESIA/ESMP procedures, annual environmental reporting etc.

Agricultural Extension Department of MOFA

GCAP has so far trained a number of selected AEAs in the following areas:

- Preparation and implementation of Environmental and Social Management Plan (ESMP);
- Annual Environmental Reports (AER);
- > Completion of agrochemical usage and management log books.

The AEAs are expected to provide assistance to farmers during routine visits. Since the AEAs are constantly being transferred, the project will continuously organize refresher trainings for them including these additional areas:

- Occupational health and safety;
- Emergency responses;
- > Integrated Pest and Disease Management etc.
- Environmental monitoring

Private Scheme Management Entities (SMEs) and Water Users Associations (WUAs)

Given that the rehabilitated and modernized irrigation schemes will be operated and managed by private scheme managers, they will be responsible for renewing EPA permits, water abstraction/use permit and also update safeguards instruments including the ESIA and ESMP when the need arises. The project will build capacity of the scheme managers and WUAs in the following areas:

- Environmental and Social Screening Checklist
- Completion of EA and Water Abstraction Registration Forms;
- EPA permitting process
- Preparation of Terms of Reference for ESIA/ESMP studies
- ESIA processes/procedures;
- Grievance Redress Mechanisms etc.

Additionally, GCAP beneficiary farmers (both nucleus and outgrowers) especially those on irrigation schemes will be trained in environmental and social safeguards so as to effectively implement their ESMP.

8.3 Budgetary provisions

The parent ESMF made budgetary provisions for the implementation of capacity building aspects of this ESMF. This budget is still valid for the additional Finance. The only new activities likely to require some finances for implementation are the environmental assessment studies for development of safeguards instruments that may be necessary in the course of project implementation of six small irrigation schemes that will need ESIAs, ESMP, Dam Safety Assessments. The costs of these will be determined during implementation and financed from the relevant project component.

9.0 PUBLIC CONSULTATIONS AND PARTICIPATION AND INFORMATION DISCLOSURE

9.1 Stakeholder consultations and Participation/ Citizen Engagement

The 2011 ESMF preparation included extensive stakeholder consultations. The AF will be dealing with the same stakeholders and hence no further consultations were carried out for this ESMF however plans for additional consultations will be carried out as outlined below. In the ESMF for the parent project, key project stakeholders were identified for consultations and these included Government Ministries, State Agencies/ Organizations/ and Departments, Project offices, Non-governmental organization and local communities, both the affected and host communities, including women, the poor and most vulnerable groups.

The consultations involved discussions with stakeholders about the content of the ESMF, additional safeguards instruments to be developed during project implementation, potential environmental and social impacts associated with the project and mitigations to resolve adverse impacts. Stakeholders were given the opportunity to express concerns and prescribe appropriate mitigations for the potential adverse impacts.

In all, two sets of consultations took place on this ESMF. The first was during the preparation of the original project which involved one-on-one consultation with persons and institutions and additional two (2) public consultation workshops held in the Accra Plains and Tamale (SADA regions). The workshops alone recorded over 105 attendees including representatives from farming communities, NGOs and the EPA. A report on this set of consultation is attached as **Annex 8**.

The second set of consultations occurred as part of the second restructuring of the project to inform stakeholders of proposed changes to the original project and how that affect the original ESMF. Updates made on the original ESMF were discussed and stakeholders were granted the opportunity to express their concerns. This set of consultations has so far been done with a few stakeholders comprising the Ghana Irrigation Development Authority (GIDA) and some project communities within the Accra Plains. Reports on this set of consultation are attached as **Annex 9A and 9B**. Consultations are still on-going on this updated ESMF and will continue till a larger audience is reached. The project proposes the following plan for further engagement with stakeholders on this updated ESMF:

Table 21: Planned Consultations on the ESMF

S/N	Name of Stakeholder	Form of	Where	When
		Engagement		

1.	Project communities in Accra Plains	Forum	Accra Plains	Feb – Mar, 2018
2.	Project Communities in SADA Zone	Forum	SADA	Feb – Mar, 2018
3.	Ministries, EPA, GIDA, Lands Commission, Traditional Authorities, District Assembly, NGOs, Water Resources Commission etc.	Workshop	Accra Plains	March, 2018
4.	Ministries, EPA, GIDA, Lands Commission, Traditional Authorities, District Assembly, NGOs, Water Resources Commission etc.	Workshop	SADA	March 2018

9.2 ESMF Disclosure

The World Bank policies require that environmental reports for projects are made available to project affected groups, local NGOs, and the public at large. Public disclosure of ESIA documents or environmental reports is also a requirement of the Ghana ESIA procedures. However, there is no limitation as to the extent and scope of disclosure. MoFA in collaboration with the line agencies and EPA will make available copies of the updated ESMF in selected public places as required by law for information and comments. Public notice in the media should be served for that purpose before project appraisal.

The notification should be done through a newspaper or radio announcement or both. The notification should provide:

- a brief description of the Project;
- a list of venues where the ESMF report is on display and available for viewing;
- duration of the display period; and
- contact information for comments.

The EPA will assist to select display venues upon consultation with MoFA as these would-be project sites specific and very much informative to beneficiaries.

10.0 GRIEVANCE REDRESS MECHANISM

Grievance mechanisms provide a formal avenue for affected groups or stakeholders to engage with the project implementers or owners on issues of concern or unaddressed impacts. Grievances are any complaints or suggestions about the way a project is being implemented. They may take the form of specific complaints for damages/injury, concerns about routine project activities, or perceived incidents or impacts. Identifying and responding to grievances supports the development of positive relationships between projects and affected groups/communities, and other stakeholders.

The World Bank outline requirements for grievance mechanisms for some projects. Grievance mechanisms should receive and facilitate resolution of the affected institutional or communities' concerns and grievances. The World Bank/IFC states the concerns should be addressed promptly using an understandable and transparent process that is culturally appropriate and readily acceptable to all segments of affected communities, at no cost and without retribution. Mechanisms should be appropriate to the scale of impacts and risks presented by a project.

Grievances can be an indication of growing stakeholder concerns (real and perceived) and can escalate if not identified and resolved. The management of grievances is therefore a vital component of stakeholder management and an important aspect of risk management for a project.

Projects may have a range of potential adverse impacts to people and the environment in general, identifying grievances and ensuring timely resolution is therefore very necessary. As such the ESMF has developed a grievance management process to serve as a guide during project implementation. This Grievance Redress Mechanism (GRM) builds pretty much on the one provided in the Resettlement Policy Framework (RPF) where much more details could be found.

The grievance management guide to be followed by MoFA is provided in Table 23 below:

Step	Process	Description	Time frame	Other information
1	Identification of	Face to face; phone; letter, e-mail; recorded during	1 Day	Email address; hotline number
1	grievance	public/community interaction; others		
2	Grievance assessed	Significance assessed and grievance recorded or	4-7 Days	
	and logged	logged (i.e. in a log book)		Significance criteria
				Level 1 -one off event; Level 2 - complaint is
				widespread or repeated; Level 3- any complaint
				(one off or repeated) that indicates breach of law
				or policy or this ESMF/RPF provisions
3	Grievance is		7-14 Days	
		appropriate medium		
4		-Grievance assigned to appropriate party for	-	
	response		Days	
		-Response development with input from		
~		management/ relevant stakeholders	1.5.5	
5		Redress action approved at appropriate levels	4-7 Days	MoFA should sign off
	Response signed off		10.14 D	
6	Implementation	Redress action implemented and update of progress	10-14 Days	
		on resolution communicated to complainant		
	communication of			
7	response		470	
7	Complaints		4-7 Days	
	Response	Redress action recorded in grievance log book		
		Confirm with complainant that grievance can be		
8		closed or determine what follow up is necessary	4.7 Devic	Chief Director, MoFA
0	Close grievance	Record final sign off of grievance If grievance		Chief Director, MOFA
		cannot be closed, return to step 2 or refer to sector		
		minister or recommend third- party arbitration or		
		resort to court of law		

Table 22: Grievance Redress Mechanism

11.0 REFERENCES AND BIBLIOGRAPHY

Acheampong, A. B., 2001. Environmental Assessment of Northern Savanna Biodiversity Conservation Project (NSBCP)-Draft Report. Ministry of Lands and Forestry, Republic of Ghana.

Abaka-Yankson, E, 2009. Impact of Management and Policies on Small Reservoirs for Irrigation in the Upper East Region of Ghana.

Centre for Environmental and Health Research and Training (CEHRT), 2010. *Environmental and Social Management Framework*, Social Opportunity Project-Draft Report. MLGRD, Republic of Ghana.

Environmental Protection Agency (EPA), 2004. Ghana State of Environment Report. Ghana

Ghana Irrigation Development Authority (GIDA), 2011. *Report on Right of Entry Agreements,* Accra Plains Irrigation Project.

AYA & Royal Haskoning (2004). *Resettlement Policy Framework*, Ghana Water Sector Restructuring Project.

Government of Ghana, 2004. *Environmental and Social Management Framework, Ghana* Community Based Rural Development Project. Ghana

MoFA and FAO, 2007. *Draft Irrigation Policy, Strategies and Regulatory Measures*. Ministry of Food and Agriculture and Food and Agricultural Organisation of the United Nations, pp. 127.

MoFA, 2007. Food and Agricultural Sector Development Policy (FASDEPII) First Draft-Second Revision. Ministry of Food and Agricultural, Government of Ghana, pp. 1-56.

NDPC/ EPA (2002). *Strategic Environmental Assessment of the Ghana Poverty Reduction Strategy*. Handbook for District Development Plan Sustainability Appraisals

STUDI International *et al* (2009). Environmental Impact Assessment, Draft Report. Feasibility Study of the Accra Plains Irrigation Project.

MoFA/GIDA (2011). *Field Report*, Preparatory Study on Accra Plain Irrigation Development Project. Japan International Cooperation Agency (JICA)

ANNEXES

List of Annexes

- Annex 1A: Undertakings requiring Registration and Environmental Permit
- Annex 1B: Undertakings for which ESIA is mandatory
- Annex 2: Environmentally Sensitive Areas
- Annex 3: Administrative flowchart of Ghana ESIA Procedures
- Annex 4: Criteria for Environmental and Social Screening to be used by MoFA
- Annex 5: Ghana Environmental Assessment Registration Form 1
- Annex 6: Template of Terms of Reference for ESIA
- Annex 7: General Environmental Management Conditions for Construction Contracts
- Annex 8: Report of Stakeholder Engagement on Original ESMF submitted as a standalone report
- Annex 9A: Report of Stakeholder Engagement on the Updated ESMF at KIS
- Annex 9B: Report of Stakeholder Engagement on the Updated ESMF at Fodzoku

ANNEX 1 A: UNDERTAKINGS REQUIRING <u>REGISTRATION</u> and <u>ENVIRONMENTAL PERMIT</u> (EPA LI 1652 (1999)

SECTOR	Sub sector	Description
AGRICULTURE	Community Pastures	Involving the clearing of land greater than 40 ha Involving the clearing of land located in an environmentally sensitive area
	Fruit and other vegetable farms	Management areas: Involving the clearing of land greater than 40 ha Involving the clearing of land located in an environmentally sensitive area
FISHING AND TRAPPING	Fishing	a. fish or shell fish farming in salt water, brackish water or fresh water, where the proposal includes the construction of shore-based facilities other than wharves;b. permanent traps or weir fisheries, salt water.
	Services incidental to fishing	Fish or shellfish breeding and propagating services, or fish or shellfish hatchery services, where the proposal includes the construction of shore based facilities other than wharves.
LOGGING AND FORESTRY	Logging	Management of forested land for the primary purpose of harvesting timber in a contract area.
	Forestry services	a. application of pesticides;b. introduction of exotic species of animals, plants or microbial agents.
MINING	Metal mines Non-metal mines	-
CRUDE OIL AND NATURAL GAS	Crude oil or petroleum production facilities Natural gas production facilities	
QUARRIES AND SAND PITS	Stone quarries	Where the total area is greater than 10ha, OR Where any portion is to be located within an environmentally portioned area
	Sand and gravel pit	a. where the total area is greater than 10 hectares, or b. where any portion is to be located within an environmentally sensitive area.
FOOD	Meat and poultry products	a. abattoirs;b. meat, fat or oil processing facilitiesc. poultry processing facilities.
	Fish products Flours, prepared cereal foods and feeds Feed mills	-
BEVERAGES	Distillery products Brewery products Wines	-
RUBBER PRODUCTS	a. tyres and tubes;b. rubber hoses and beltings;c. other rubber products	-
PLASTIC PRODUCTS	a. tyres and tubes;b. rubber hoses and beltings;c. other rubber products	-

SECTOR	Sub sector	Description
	Man made fibres and	-
	filament yarns	
	Spun yarns and woven cloths	
	Broad knitted fabrics	
TEXTILE	Natural fibres processing and	-
	felt products	
	Carpets, mats and rugs	
	Canvas and related products	
	Other textile products	
	Sawmill, planning mill and	-
	shingle mill products	
	industries	
	Veneers and plywoods	
	Other wood products	
	Wood preservation facilities which use hazardous	
	chemicals or similar chemical	
	processes	
	Particle board or wafer board	
	production	
	Pulp and paper	-
	Asphalt roofing	
	Other converted paper	
	products	
PRIMARY METALS		-
FABRICATED		-
METAL PRODUCTS		
TRANSPORTATION		-
EQUIPMENT		
	Agricultural chemicals Plastics and synthetic resins	-
	Paints and varnishes	
INODUCID	Soaps and cleaning	
	compounds	
	Other chemical products	
	Scientific and professional	Photographic films and plates manufacturing
	equipment	Floor tiles, linoleum and coated fabrics
		manufacturing
		Other manufacturing products
	Industrial construction (other	a)Construction of pipelines for the transmission of
	than buildings)	oil, natural gas and other related products from the
		source to the point of distribution, where:
		Any portion of the pipeline is to be located at a
		distance greater than 500m from an existing right of
		way; or
		Any portion of the pipeline is to be located in an environmentally sensitive area
		b)diesel electric power generating plants having
		capacity greater than 1 megawatt
		a gas turbine electric power generating plants having
		capacity greater than 1 megawatt
		c)nuclear electric power generating plants
	i i i i i i i i i i i i i i i i i i i	conducted electric power generating plants
HIGHWAYS AND	Roads	-

SECTOR	Sub sector	Description
CONSTRUCTION		•
	Waterworks and sewage system	Construction of trunk pipelines for transmission of water from the source to the point of distribution Construction of trunk sewer pipelines Construction of trunk sewer pipeline outfalls
	Hydroelectric power plants and related structures	Construction of dams and associated reservoirs Inter or intra basin water transfers Construction of hydroelectric power developments
UTILITIES		Establishment of waste disposal sites Establishment of facilities for the collection or disposal of hazardous waste materials
WHOLESALE TRADE	Petroleum products	Wholesale establishment of petroleum products storage facilities
	Waste materials, wholesale	Establishment of facilities for the purpose of assembling, breaking up, sorting or wholesale trading of scrap, junk or waste material of any type
SERVICES	Economic services administration	Resource conservation and management programmes involving introduction of exotic species of animals or plants for any purpose; Resource conservation and management programmes involving introduction of native species of animals or plants into areas where those species do not occur at the time of the proposed introduction Designation of land for cottage development or other recreational development
ACCOMMODATION SERVICES	Establishment of recreation and vacation camps	-
AMUSEMENT AND RECREATIONAL SERVICES	Commercial spectator sport	Establishment of horse racetrack operations Establishment of racetrack operations for motorized vehicle sports and recreation clubs and services Establishment of facilities, including trails Establishment of outdoor firearm ranges Establishment of marina operations Establishment of facilities, including trails for mortised recreational vehicles Other amusement and recreational services

ANNEX 1B:

UNDERTAKINGS FOR WHICH ESIA IS MANDATORY

SECTOR	SUBSECTOR	DESCRIPTION
AGRICULTURE	-	Land development for agricultural purposes not less than
		40 ha
		Agricultural programmes necessitating the resettlement
		of 20 families or more
AIRPORT	-	Construction of all airport or airstrips as well as the
		enlargement of existing airports or airstrips
DRAINAGE AND	-	Construction of dams and man- made lakes;
IRRIGATION		Drainage of wetlands;
		Irrigation schemes
LAND	-	Coastal land reclamation
RECLAMATION		Dredging of bars, estuaries
FISHERIES	-	Construction of fishing harbours
		Harbor expansion
		Land based aquaculture undertaking
FORESTRY	_	Conversion of hill forest land to other use
		Logging or conversion of forest land to other land use
		within the catchment area of reservoirs used for water
		supply, irrigation or hydropower generation or in areas
		adjacent to forest, wildlife reserves
		Conversion of wetlands for industrial, housing or
		agricultural use
HOUSING	-	Human settlement development undertaking
noobiito		Housing development
INDUSTRY	Chemical	Production capacity of each product or combined
		products is greater than 100 tonnes/ day
	Petrochemical	All sizes or raw material requirements of 100 tonnes/ day
		or greater
	Non- ferrous smelting	Aluminum- all sizes
	8	Copper- all sizes
		Others- producing 50 tonnes/ day and above product
	Non- metallic	10 tonnes/ day and above burnt lime rotary kiln or 50
	Cement lime	tonnes/ day and above vertical kiln
	Iron and steel	
	Shipyards	
	Pulp and paper	
INFRASTRUCTURE	-	Construction of hospitals
in the birth of of the		Industrial estate development
		Construction of roads and highways
		Construction of new townships
		Construction of railways
PORT	-	Construction of ports
		Port expansion involving an increase of 25% or more in
		handling capacity per annum
MINING	-	Mining and processing of minerals in areas where the
		mining lease covers a total area in excess of 10ha
	Quarries	Proposed quarrying of aggregate, limestone, silica,
		quartzite, sandstone, marble and decorative building
		stone within 3km radius of any existing village,
		residential, commercial or industrial areas, or any area
	I	ressentiui, commercial of industrial alcus, of any alcu

SECTOR	SUBSECTOR	DESCRIPTION
		earmarked for residential, commercial or industrial development
	Sand dredging	
PETROLEUM	OilandgasfieldsdevelopmentConstruction of off- shoreand on- shore pipelinesConstruction of oil and gasseparation,processing,handlingandstoragefacilitiesConstruction of oil refineries	Construction of product depot for the storage of petrol, gas, diesel which are located within 3km of any commercial, industrial or residential areas.
POWER GENERATION AND TRANSMISSION	-	Construction of steam generated power stations; Dams and hydroelectric power schemes; Construction of combined cycle facilities in national parks Construction of nuclear fueled power stations Erection of power transmission lines
RESORT AND RECREATIONAL DEVELOPMENT	-	Construction of coastal resort facilities of hotels with more than 40 rooms Hilltop resort or hotel development Development of tourist or recreational facilities in national parks Development of tourist or recreational facilities on island waters
WASTE TREATMENT AND DISPOSAL	Toxic and hazardous waste	Construction of incineration plant Construction of recovery plan (off site) Construction of wastewater treatment plant (off site) Construction of secure land fill facility Construction of storage facility (off iste)
	Municipal solid waste	Construction of incineration plant Construction of composting plant Construction of recovery recycling plant Construction of municipal solid waste landfill facility Construction of waste depots
	Municipal sewage	Construction of wastewater treatment plant Construction of marine outfall Night soil treatment
WATER SUPPLY	-	Construction of dams impounding reservoirs Groundwater development for industrial, agricultural or urban supplies
ENVIRONMENTAL CONSERVATION AND MANAGEMENT	Activity to remove 'designated' status from an area designated for wildlife conservation and management	Activities relating to: Wildlife conservation and management Forest conservation and management Watershed conservation and management Commercial exploitation of flora and fauna

ANNEX 2:

ENVIRONMENTALLY SENSITIVE AREAS

ENVIRONMENTAL ASSESSMENT REGULATIONS, 1999 SCHEDULE 5 (Regulation 30 (2))

1. All areas declared by law as national parks, watershed reserves, wildlife reserves and sanctuaries including sacred groves.

2. Areas with potential tourist value.

3. Areas which constitute the habitat of any endangered or threatened species of indigenous wildlife (flora and fauna).

4. Areas of unique historic, archaeological or scientific interests.

5. Areas which are traditionally occupied by cultural communities.

6. Areas prone to natural disasters (geological hazards, floods, rainstorms, earthquakes, landslides, volcanic activity etc.)

7. Areas prone to bushfires.

8. Hilly areas with critical slopes.

9. Areas classified as prime agricultural lands.

10. Recharge areas of aquifers.

11. Water bodies characterized by one or any combination of the following conditions

a. water tapped for domestic purposes;

b. water within the controlled and/or protected areas; c. water which support wildlife and fishery activities.

12. Mangrove area characterised by one or any combination of the following conditions

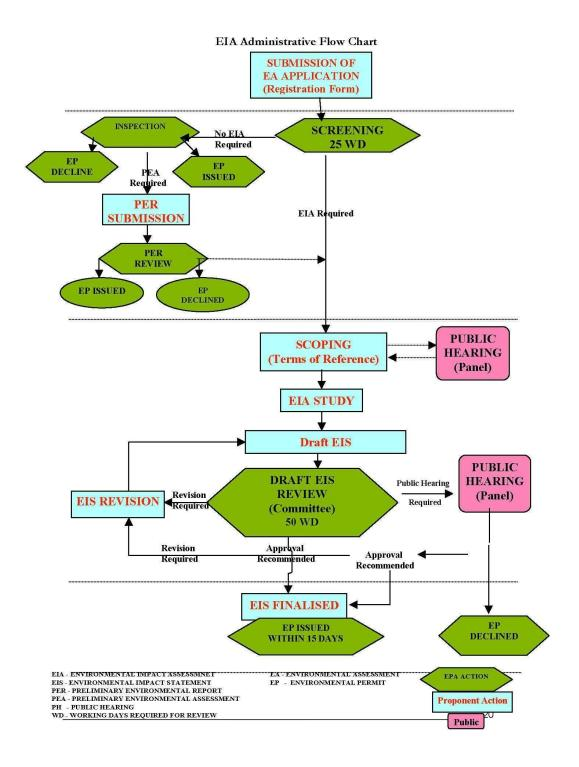
a. areas with primary pristine and dense growth;

b. areas adjoining mouth of major river system;

c. areas near or adjacent to traditional fishing grounds;

d. areas which act as natural buffers against shore erosion, strong winds or storm floods.

ANNEX 3: ADMINISTRATIVE FLOWCHART FOR GHANA ESIA PROCEDURES



ANNEX 4:

ITTEL		Simulai and Social Sc.	reening of r rojects to be used by	TATOL 1	1	
No	Impact area	Impact issue	Impact description	Yes	No	Don't Know
1.	Natural/	Protected areas and	Will vehicular traffic and noise scare			
	Physical	wildlife	away wildlife			
	resources	Protected areas and	Will access road pass through protected			
		wildlife	areas			
		Flora and fauna loss	Will vegetation clearance lead to loss of			
			exceptional flora/ fauna			
		Surface water and aquatic	Will access road and land preparation			
		flora and fauna loss	affect surface water and aquatic flora			
			and fauna			
		Groundwater vulnerability	Is the local water table high			
		to pollution				
		Environmental media	Are there human activities already			
		vulnerability to human	impacting on environmental media (air,			
		activities	land, water, noise)			
		Increased erosion risks	Do you have drains in the project area			
		Surface water quality	Is there a local stream in your			
			community (less than 15 min walk)			
			Does it flow throughout the year			
		Surface water and	Do you have public sanitary facilities			
		groundwater pollution	for migrant workers			
		Disposal of waste oil	Is there a local fuel filling station			
		Solid waste disposal	Do you have properly designated sites			
			for waste disposal			
2.	Social and	Health and well- being	Is there any HIV- AIDS education			
	cultural		groups in the project area			
	conditions	Gender	Are there any women groups in the			
			project area			
			Is there a woman leader in any group			
		Work for local people	Are there local people available to			
			provide unskilled labour			
		Community participation	Has there been any community projects			
			previously			
		Access of poor to	Will all sections of the project			
		community assets e.g.	communities be able to access land			
		farming opportunities	Will the project enhance access of poor			
	1			1	1	1

Criteria for Environmental and Social Screening of Projects to be used by MoFA

ENVIRONMENTAL PROTECTION AGENCY, GHANA

ENVIRONMENTAL ASSESSMENT REGISTRATION FORM

(To be completed in Duplicate)

FEE: **⊄50,000** Serial No.

FORM EA1

PROPONENT:

Address for correspondence:

Contact person:

Phone No.:

Fax No.:

Position:

Email:

ASSESSMENT NO:	FILE NO:	
----------------	----------	--

Environmental Protection Agency P.O. Box M 326 Accra, Ghana

 Tel:
 664697/8, 664223, 662465

 Fax:
 662690

 Email:
 <u>support@epagghana.org</u>

 Web-site:
 <u>www.epa.gov.gh</u>

*This form shall be submitted to the relevant EPA Regional Office. It is important that you read carefully the guide for completing the form before starting.

1. PROPOSED UNDERTAKEN/DEVELOPMENT

Title of proposal (General Classification of undertaking)

Description of Proposal (nature of undertaking, unit processes [flow diagram], raw materials, list of chemicals (source, types and quantities), storage facilities, wastes/ by-products (solid, liquid and gaseous)

Scope of Proposal (size of labour force, equipment and machinery, installed/production capacity, product type, area covered by facility/proposal, market)

2. PROPOSED SITE

Location (attach a site plan/map)

Plot/House No.

Street/Area Name

District/Region

Town

Major Landmarks (if any)

Current zoning

Distance to nearest residential and/or other facilities

Adjacent land uses (existing & proposed)

Site description (immediate activities should be described)

3. INFRASTRUCTURE AND UTILITIES

Structures (buildings and other facilities proposed or existing on site)

Access to water (source, quantity)

Access to power (type, source & quantity)

Drainage provision in the project area

Nearness to water body

Access to project site:

Other major utilities proposed or existing on site(e.g. sewerage, etc)

4. ENVIRONMENTAL IMPACTS

Potential environmental effects of proposed undertaking (Both constructional and operational phases)

5. OTHER ENVIRONMENTAL ISSUES

Potential significant risks and hazards associated with the proposal (including occupational health and safety). State briefly relevant environmental studies already done and attach copies as appropriate.

6. CONSULTATIONS

Views of immediate adjourning neighbours and relevant stakeholders (provide evidence of consultation)

7. MANAGEMENT OF IMPACTS AND ENVIRONMENTAL ENHANCEMENT MEASURES

ATTACHMENTS

Tick appropriate boxes below indicating that the following required documents have been attached:

- Authentic site plan (signed by a licensed surveyor and certified by Survey Dept.)
- Block plan of the site
- Photographs of the site
- Fire report from the Ghana National Fire Service
- Zoning letter from Town & Country Planning Department

DECLARATION:

I,, hereby declare that the information provided on this form is true to the best of my knowledge and shall provide any additional information that shall come to my notice in the course of processing this application. I also declare that information provided is true.

Signature

Date

* Use additional sheets where spaces provided in 3, 4 and 5 are inadequate.

Annex 7: General Environmental Management Conditions for Construction Contracts

General

- In addition to these general conditions, the Contractor shall comply with any specific Environmental Management Plan (EMP) or Environmental and Social Management Plan (ESMP) for the works he is responsible for. The Contractor shall inform himself about such an EMP. and prepare his work strategy and plan to fully take into account relevant provisions of that EMP. If the Contractor fails to implement the approved EMP after written instruction by the Supervising Engineer (SE) to fulfil his obligation within the requested tune, the Owner reserves the right to arrange through the SE for execution of the missing action by a third party on account of the Contractor
- 2. Notwithstanding the Contractor's obligation under the above clause, the Contractor shall implement all measures necessary to avoid undesirable adverse environmental and social impacts wherever possible, restore work sites to acceptable standards, and abide by any environmental performance requirements specified in an EMP. In general these measures shall include but not be limited to.
 - a) Minimize the effect of dust on the surrounding environment resulting from earth mixing sites, vibration equipment, temporary access roads, etc.to ensure safety, health and the protection of workers and communities living within the vicinity dust producing activities.
 - b) Ensure that noise levels emanating from machinery, vehicles and noisy construction activities (e g. excavation, blasting) are kept at a minimum for the safety, health and protection of workers within the vicinity of high noise levels and nearby communities.
 - c) Ensure that existing water flow regimes in rivers, streams and other natural or irrigation channels is maintained and or re-established where they are disrupted due to works being carried out.
 - d) Prevent oils, lubricants and waste water used or produced during the execution of works from entering into rivers, streams, irrigation channels and other natural water bodies reservoirs, and also ensure that stagnant water in uncovered borrow pits is treated to the best way to avoid creating possible breeding grounds for mosquitoes.
 - e) Prevent and minimize the impacts of quarrying, earth borrowing, piling and building of temporary construction camps and access roads on the biophysical environment including protected areas and arable lands; local communities and their settlements. In as much as possible restore /rehabilitate all sites to acceptable standards.
 - f) Upon discovery of ancient heritage, relics or anything that might or believed to be of archaeological or historical importance during the execution of works, immediately report such findings to the SE so that the appropriate authorities may be expeditiously contacted for fulfilment of the measures aimed at protecting such historical or archaeological resources.
 - g) Discourage construction workers from engaging in the exploitation of natural resources such as hunting; fishing, and collection of forest products **or** *any* other activity that might have a negative impact on the social and economic welfare of the local communities
 - h) Implement soil erosion control measures in order to avoid surface run off and prevents siltation, etc.
 - i) Ensure that garbage, sanitation abd drinking water facilities are provided in construction workers camp.
 - j) Ensure that, in as much as possible, local materials are used to avoid importation of foreign material and long distance transportation.
 - k) Ensure public safety, and meet traffic safety requirements for the operation of work to avoid accidents,
- 3 The Contractor shall indicate the period within which he/ she shall maintain status on site after completion of civil works to ensure that significant adverse impacts arising from such works have been appropriately addressed.
- 4 The Contractor shall adhere to the proposed activity implementation schedule and the monitoring plan/ strategy to ensure effective feedback of monitoring information to project management so that impact management can be implemented properly, and if necessary, adapt to changing and unforeseen conditions.
- 5 Besides the regular inspection of the sites by the SE for adherence to the contract conditions and specifications, the Owner may appoint an Inspector to oversee the compliance with these environmental conditions and any proposed mitigation measures. State environmental authorities may carry out similar inspection duties. In all cases, as directed by the SE, the Contractor shall comply with directives from such inspectors to implement measures required to ensure the adequacy rehabilitation measures carried out on the bio-physical environment and compensation for socio-economic disruption resulting from implementation of any works.

Worksite/Campsite Waste Management

6 All vessels (drums, containers, bags, etc.) containing oil/ fuel/ construction materials and other hazardous

chemicals shall be bunded in order to contain spillage. All waste containers, litter and any other waste generated during the construction shall be collected and disposed off at designated disposal sites in line with applicable government waste management regulations.

- 7 All drainage and effluent from storage areas, workshops and camp sites shall be captured and treated before being discharged into the drainage system in line with applicable government water pollution control regulations.
- 8 Used Oil from maintenance shall be collected and disposed-off appropriately at designated sites or be re-used or sold for re-use locally.
- 9. Entry of runoff to the site shall be restricted by constructing diversion channels or holding structures such as banks, drains, dams, etc. to reduce the potential of soil erosion and water pollution.
- 10. Construction waste shall not be left in stockpiles along the load, but removed and reused or disposed of on a daily basis.
- 11. If disposal sites for clean spoil are necessary, they shall be located in areas, approved by the SE. of low land use value and where they will not result in material being easily washed into drainage channels. Whenever possible, spoil materials should be placed in low-lying areas and should be compacted and planted with species, indigenous to the locality.

Material Excavation and Deposit

- 12. The Contractor shall obtain appropriate license/ permits from relevant authorities to operate quarries or borrow areas.
- 13. The location of quarries and borrow areas shall be subject to approval by relevant local and national authorities, including traditional authorities if the land on which the quarry or borrow areas fall in traditional laud
- 14. New extraction sites:
- a) Shall not be located in the vicinity of settlement areas, cultural sites, wetlands or any other valued ecosystem component, or on high or steep ground or in areas of high scenic value, and shall not be located less than 1km from such areas.
- b) shall not be located adjacent to stream channels wherever possible to avoid siltation of river channels where they are located near water sources, borrow pits and perimeter drains stall surround quarry sites.
- c) shall ret be located In archaeological areas, Excavations in the vicinity of such areas shall proceed with great care and shall be done in the presence of government authorities having a mandate for their protection.
- d) shall not be located in forest reserves, However, where there are no other alternatives, permission shall be obtained from the appropriate authorities and an environmental impact study shall be conducted.
- e) shall be easily rehabilitated, Areas with minimal vegetation cover such as flat and bare ground, or areas covered with grass only or covered with shrubs less than 1.5m in height; are preferred.
- f) shall have clearly demarcated and marked boundaries to minimize vegetation clearing.
- 15. Vegetation clearing shall be restricted to the area required for safe operation of construction work. Vegetation clearing shall not be done more than two months in advance of operations.
- 16. Stockpile areas shall be located in areas where trees can act as buffers to prevent dust pollution. Perimeter drains shall be built around stockpile areas. Sediment and other pollutant traps shall be located at drainage exits from workings.
- 17. The Contractor shall deposit any excess material in accordance with the principles of these general conditions, and any applicable EMP, in areas approved by local authorities and or the SE
- 18. Areas for depositing hazardous materials such as contaminated liquid and solid materials shall be approved by the SE and appropriate local and/or national authorities before the commencement of work. Use of existing, approved sites shall be preferred over the establishment of new sites.

Rehabilitation and soil Erosion Prevention

- 19, To the extent practicable, the Contractor shall rehabilitate the site progressively so that the rate of rehabilitation is similar to the rate of construction.
- 20, Always remove and retain topsoil for subsequent rehabilitation. Soils shall not be stripped when they are wet as this can lead to soil compaction and loss of structure.
- 21, 21. Topsoil shall not be stored us large heaps. Low mounds of no more than 1 to 2m high are recommended.
- 22, Re-vegetate stockpiles to protect the soil from erosion, discourage weeds and maintain an active population of beneficial soil microbes.
- 23, Locate stockpiles where they will not be disturbed by future construction activities.
- 24, To the extent practicable, reinstate natural drainage patterns where they have been altered or impaired.
- 25, Remove toxic materials and dispose of them in designated sites. Backfill excavated areas with soils or overburden that is free of foreign material that could pollute groundwater and soil.

- 26, Identify potentially toxic overburden and screen with suitable material to prevent mobilization of toxins.
- 27, Ensure reshaped land is formed so as to be inherently stable, adequately drained and suitable for the desired long-term laud use. and allow natural regeneration of vegetation.
- 28, Minimize the long-term visual impact by creating landforms that are compatible with the adjacent landscape.
- 29, Minimize erosion by wind and water both during and after the process of reinstatement.
- 30, Compacted surfaces shall be deep ripped to relieve compaction unless subsurface conditions dictate otherwise.
- 31, Re-vegetate with plant species that will control erosion, provide vegetative diversity and. Through succession, contribute to a resilient ecosystem. The choice of plant species for rehabilitation shall be done in consultation with local research institutions, forest department and the local people.

Water Resources Management

- 32, The Contractor shall at all costs avoid conflicting with water demands of local communities.
- 33, Abstraction of both surface and underground water shall only be done with the consultation of the local community and after obtaining a permit from the relevant Water Authority.
- 34, Abstraction of water from wetlands shall be avoided. Where necessary, authority has to be obtained from relevant authorities.
- 35, Temporary damming of streams and rivers shall be done in such a way to avoid disrupting water supplies to communities downstream and maintains the ecological balance of the river system.
- 36, No construction water containing spoils or site effluent, especially cement and oil, shall be allowed to flow into natural water drainage courses.
- 37, Wash water from washing out of equipment shall not be discharged into water courses or road drains.

38, Site spoils and temporary stockpiles shall be located away from the drainage system, and surface runoff shall be directed away from stockpiles to prevent erosion.

Traffic Management

39, Location of access roads/ detours shall be done in consultation with the local community especially in important or sensitive environments. Access roads shall not traverse wetland areas.

40, Upon the completion of civil works, all access roads shall be ripped and rehabilitated.

41, Access roads shall be sprinkled with water at least five times a day in settled areas, and three times in unsettled areas, to suppress dust emissions.

Blasting

42, Blasting activities shall not take place less than 2km from settlement areas, cultural sites, or wetlands without the permission of the SE.

43, Blasting activities shall be done during working hours, and local communities shall be consulted on the proposed blasting times

44, Noise levels reaching the communities from blasting activities shall not exceed 90 decibels.

Disposal o1 Unusable Elements

- 45 Unusable materials and construction elements such as electro-mechanical equipment, pipes, accessories and demolished structures will be disposed of in a manner approved by the SE. The Contractor has to agree with the SE which elements are to be surrendered to the Client's premises, which will be recycled or reused, and which will be disposed of at approved landfill sites.
- 46. As far as possible, abandoned pipelines shall remain in place. Where for any reason no alternative alignment for the new pipeline is possible, the old pipes shall be safely removed and stored at a safe place to be agreed upon with the SE and the local authorities concerned.
- 47 AC-pipes as well as broken parts thereof have to be treated as hazardous material and disposed of as specified above.

48. Unsuitable and demolished elements shall be dismantled to a size fitting on ordinary trucks for transport.

- Hearth and Safety
- 49. In advance of the construction work, the Contractor shall mount an awareness and hygiene campaign Workers and local residents shall be sensitized on health risks particularly of AIDS.
- 50. Adequate road signs to warn pedestrians and motorists of construction activities, diversions, etc. shall be provided at appropriate points.
- 51. Construction vehicles shall not exceed maximum speed limit of 40km per hour.

Repair of Private Property

- 52. Should the Contractor, deliberately or accidentally, damage private property, he shall repair the property to the owner's satisfaction and at his own cost. For each repair, the Contractor shall obtain from the owner a certificate that the damage has been made good satisfactorily in order to indemnify the Client from subsequent claims.
- 53 In cases where compensation for inconveniences, damage of assets etc. are claimed by the owner, the Client has to be informed by the Contractor through the SE. This compensation is in general settled under the responsibility of the Client before signing the Contract. In unforeseeable cases, the respective administrative entities of the Client will take care of compensation.

Contractor's Health, safety and Environment Management Plan (HSE-MP)

- 54 Within 6 weeks of signing the contract, the Contractor shall prepare an EHS-MP to ensure the adequate management of the health, safety environmental and social aspects of the works, including implementation of the requirements of these general conditions and any specific requirements of an EMP for the works The Contractor's EHS-MP will serve two
 - For the Contractor, for internal purposes, to ensure that all measures are in place for adequate HSE management, and as an operational manual for his staff.
 - For the client support where necessary by a SE, to ensure that the contractor is fully prepared for the adequate management of the HSE aspects of lie project, and as, a basis for monitoring of the contractor's HSE performance.

55 The contractor's EHS-MP shall provide at least:

- a description of procedures and methods for complying with these general environmental management conditions, and any specific conditions specified in an EMP;
- a description of specific mitigation measures that will be implemented in order to minimize adverse impacts,
- a description of all planned monitoring activities (e g. sediment discharges from borrow areas) and the reporting thereof; and
- the internal organisational management and reporting mechanisms put in place for such.

56The Contractor's EHS-MP will be reviewed and approved by the Client before start of the works. This, review should demonstrate if the Contractor's EHS-MP covers all of the identified impacts, and has defined appropriate measures to counteract any potential impacts.

HSE Reporting

- 57 The Contractor shall prepare bi-weekly progress reports to the SE on compliance with these general conditions, the project EMP if any and his own EHS-MP. An example format for a Contractor HSE report is given below. It is expected that the Contractor's reports will include information on:
 - HSE management actions/measures taken, including approvals sought from local or national authorities;
 - Problems encountered in relation to HSE aspects {incidents, including delays, cost consequences etc. as a result thereof),
 - Lack of compliance with contract requirements on the part of the Contractor.
 - Changes of assumptions, conditions, measures, designs and actual works in relation to HSE aspects; and
 - Observations, concerns raised and/or decisions taken with regard to HSE management during site meetings

58. It is advisable that reporting of significant HSE incidents be done "as soon as practicable". Such incident reporting shall therefore be done individually. Also, it is advisable that the Contractor keeps his own records on health, safety and welfare of persons, and damage to property. It is advisable to include such records, as well as copies of incident reports, as appendixes to the bi-weekly reports Example formats for an incident notification and detailed report are given below. Details of HSE performance will be reported to the Client through the SE's reports to the Client.

Training of Contractor's Personnel

59. The Contractor shall provide sufficient training to his own personnel to ensure that they are all aware of the relevant aspects of these general conditions, any project EMP, and his own EHS-MP and .are able to fulfil their expected roles and functions. Specific training should be provided to those employees that have particular responsibilities associated with the implementation of the EHS-MP.

General topics should be:

• HSE in general (working procedures),

- emergency procedures, and
- social and cultural aspects (awareness raising on social issues)

Cost of Compliance

60. It is expected that compliance with these conditions is already part of standard good workmanship and state of art as generally required under this Contract. The item "Compliance with Environmental Management Conditions" in the Bill of Quantities covers these costs. No other payments will be made to the Contractor for compliance with any request to avoid and/or mitigate an avoidable HSE impact.

Example Format HSE Report

Contract:

Period of reporting:

HSE management actions/measures:

Summarize HSE management actions/measures taken during period of reporting, including planning and management activities (e.g. risk and impact assessments), HSE training, specific design and work measures taken, etc.

HSE incidents:

Report on any problems encountered in relation to HSE aspects, including its consequences (delays, costs) and corrective measures taken. Include relevant incident reports.

HSE compliance:

Report on compliance with Contract HSE conditions, including any cases of non-compliance.

Changes:

Report on any changes of assumptions, conditions, measures, designs and actual works in relation to HSE aspects.

Concerns and observations:

Report on any observations, concerns raised and/or decisions taken with regard to HSE management during site meetings and visits

Signature (Name, Title Date): **Contractor Representative Example Format: HSE incident Notification** Provide within 24 hrs to the Supervising Engineer **Originators Reference No:** Date of incident: Time: Location of incident: Name of Person(s) involved: **Employing Company. Type of incident: Description of Incident:** Where, when, what, how, who, operation in progress at the time (only factual) **Immediate Action:** Immediate remedial action and actions taken to prevent reoccurrence or escalation Signature (Name, Tittle, Date): Contractor Representative

Annex 8: Report of Stakeholder Engagement On Original ESMF – Submitted as a Standalone Report

(Please see the stand-alone report)

Annex 9A: Report of Stakeholder Engagement on the Updated ESMF at KIS

MINUTES ON PRESENTATION OF WATER USERS ASSOCIATION ESTABLISHMENT PROCESS AND STAKEHOLDER CONSULTATION WORKSHOP ON GCAP UPDATED ESMF VENUE: KIS CONFERENCE HALL, ASUTSUARE DATE: THURSDAY, 1ST FEBRUARY, 2018.

PROCEEDINGS

The meeting commenced at 10:50 am with an opening prayer by Regina Mensah. Members present were representatives from KIS operational area, made up of managers and farmers, GIDA, JICA, BRLi and GCAP. Participants introduced themselves after which the KIS Scheme Manager, Mr. Joseph Nartey gave the welcome address and addressed some outstanding issues between the farmers. The agenda for the meeting was to present how the WUA in the KIS area will be established, the processes involved and how to make the WUA effective. Also, the meeting was used to discuss the updated GCAP Environmental and Social Management Framework (ESMF) and Resettlement Policy Framework (RPF)

ITEM	ACTIVITY	RESPONSIBILITY
1.	The KIS Scheme Manager, Mr. Joseph Nartey gave a welcome address and stated the reason for gathering.	KIS
2.	WUA Establishment Madam Mathilde Mary of BRLi gave a message on the WUA establishments that have been made (using AK/C1 and AK/C2 as pilots), what the farmers should expect and the processes in the formation of the WUAs. She also explained that GIDA is to	BRLi
3.	supervise and approve all works to be done by BRLi Knowledge Sharing 1 The chairman of AK/C1 shared his experience on the WUA formation process. He explained that they had two main committees (Agric Committee and Welfare Committee). He also stated that the funds generated from the WUA cannot sustain the Scheme hence communal labour was made compulsory for the AK/C1 WUA. He added that without a strong base sanction, the WUA cannot stand firm and work adequately.	
4.	Knowledge Sharing 2 The Secretary for AK/C2 spoke on behalf of the AK/C2 WUA. He explained that their WUA had only one committee and that new committees would be formed as and when the need arises to solve issues.	
5.	Knowledge Sharing 3 The Social Safeguards Specialist of GCAP, Mr. Adu Andorful laid more emphasis on the WUA formation process and why it was important to have WUAs. He encouraged that all WUAs to be formed should learn from the model of AK/C1 by	

	establishing a Sanitation Sub-Committee to enforce sanitation to enforce regular practice. This he added will ensure that the situation does not degenerate before trying to effect it.	
6.	WUA Registration Mr. Chris K. Feruta- Benee from GIDA presented on the WUA registration process based on the pilot WUAs that have been formed. He stated that those in good standing are eligible for membership and that he anticipates 95% to 98% success in the collection of ISCs when the WUAs are formed. He added that GIDA is responsible for issuing certificates for WUAs that will be formed.	
7.	WUA Constituents Mad. Juliet Adjei-Kyere from GIDA further explained the constituents of the founder's committees. She stated that to be identified as a WUA the members should demarcate their boundaries, have a workplan and a constitution.	
8.	Updated GCAP ESMF and RPF GCAP Social Specialist explained to the particpants the content of the updated GCAP ESMF and RPF amid the proposed second restructuring and the Additional Financing requested by the Ministry of Food and Agriculture (MoFA). The Specilaist informed the stakeholders that the sustainability of the project is very critical and it is important that GCAP's project endpoint is extended to oversee the completion and implementation of the schemes to be rehabilitated and modernized. He added that Additional Funding has been sought for from the World Bank awaiting their final approval. With this, GCAP therefore will continue to operate till 2019 but certain activities may extend to the end of December, 2020. He took particpants through portions of the updated ESMP and RPF and their implication for the project. He mentioned that no additional risks are presented as a results of the restructuring and additional financing.	GCAP
9.	 Matters Arising Equity in distribution in the formation of WUAs. How to select leaders from already existing farmers unions to represent equally in the WUAs to be formed since there will be a lot of farmers unions under one WUA; The need to continuously involve stakeholders in subproject designs and safeguards studies; The need to conintue monitoring safeguards issues 	
10.	Closing Remarks and Prayer Mr. Chris gave the closing remarks, urging all the farmers to participate fully in the formation of WUA in their operational areas, assuring them of continuous and sustained engagements.	

This was followed by a closing prayer by Madam Dorothy
Aryeetey. The meeting was brought to a close at 1:55pm.

ATTENDANCE					
S/N	NAME	ORGANISATION/	CONTACT		
		DESIGNATION			
1.	BENJAMIN AGBLEZE	PRISONS (C1/3)	0501630371		
2.	ACO CONSTANCE	PRISONS (C1/3)	0244403043		
3.	SIMON OKOTO	C2/8B	0242084699		
4.	ADU NYARKO ANDORFUL	GCAP (SSS)	0202810522		
5.	LILIAN DARKOAH	GCAP (NSP)	0261313682		
	KORANTENG				
6.	DORIS AYATEY	C2/5A	0248508506		
7.	EMMANUAL SEDDAFIA	C2/4	0242707038		
8.	FRANCIS AMARTEY	C4/19A	0549681353		
9.	PHILLIP KWAME DOGBEY	CZ/12	0249341065		
10.	AKORSU MOSES	NLLC(1B/10)	0242919926		
11.	PETER AWUME	C4/2A	0247691429		
12.	PRINCE MATHIAS QUARSHIE	C2/6A	0541368346		
13.	JOSEPH AGBEDAM	C4/8B	0246402333		
14.	E. T. JOHN KORLEY	C2/7B	0249008979		
15.	SAMUEL DJANGMATEY	C3/8B	0209145824		
16.	EVANS AMANOR	SLLC/V3	0246828911		
17.	STEPHEN DOE	M7/1A	0248316186		
18.	EMMANUEL TEYE AKPEM	C1/2A	0243869292		
19.	STEPHEN CAGBLAH	C2/9A	0540550810		
20.	TETTEH ISAAC	C2/8B	0546382209		
21	SETH ODONKOR	C4/4A	0240931938		
22.	EMMANUEL AGBESHIE	WSC/W311	0266339276		
23.	SAMUEL AMARTEY	C2/3	0242780472		
24.	GATSRIKU DAVID	C2/B1	0246663000		
25	ISAAC ADZAMADEH	CZ/17B	0545117486		
26.	ISAAC K. AMANOR	SLLC/B42	0242859995		
27.	JOSEPH LARWEH QUARSHIE	SLLC/W3	0241914917		
28.	DOUGLAS NORTEY	C4/A	0540700693		
29.	RICHARD K. TETTEH	MC/M9	0248389379		
30.	PHILLIP AKPOKA	C5	0200735119		
31.	REGINA BOKOR	WSC/2/3	0247159008		
32.	SAMUEL DOEKPOR	CZ/11	0249518581		
33.	JOHANNES K. EGBLI	WSC/3/2	0249524335		
34.	GODWIN KWADWO	M1/A	0245796570		
35.	PETER APAFO	SLLC/V1A	0240723581		
36.	THEOPHILUS LARWEH	C4/10C	0242026182		
37.	ESTHER NOKOTEYE	C3/6D	0274537362		
38.	TEKERTEY NARTEY	M6/C	0208493745		

ATTENDANCE

39.	MATHIAS NUNEKPEKU	WSC/A16	00243636641
40.	ESTHER OGBEY	MCB/10	0546635894
41.	NICHOLAS APATO	NLLC/A7	0243215508
42.	FRANCIS GUAMEH	C4/4A/5	0243350758
43.	EMMANUEL APPIAH	C6/4A	0209338800
44.	JOHN T. GUANDI	SLLC	0244749231
45.	S. K. ABAKLE	SLLC	0248559504
46.	NOI ABRAHAM	C16	0207490519
47.	REGINA A. MENSAH	C1/24	0276942208
48.	WILLIAM K. NRI	C1/6B	0246699683
49.	AMARTEY ALEX	C3/11B	0207125723
50.	GEORGE KWAMEWAYO	CZ9	0540265181
51.	FRANCIS ASANGMOR	M4/B	0242252233
52.	BOATENG EBENEZER	M5/9	0209498835
53.	REBECCA TETTEH	M9/C24/B	0276592008
54.	GABRIEL KWESI	SLLC/V5	0555119055
55.	ASSIM MAHAMUDU	C4/1A2	0249473312
56.	DANIEL KORLLEY	NLLC/B8	0247531769
57.	NICHOLAS TEYE ASILEVI	M3B/14	0579120115
58.	EVANS ABOAGYE	NLLC/B/64	0244424499
59.	JOHN TEYE KOFI	C4/6A	0248436365
60.	NORTEH N. NARH	C21	0246440573
61.	AKUMARH N. JAMES	CZ/10B	0249309244
62.	GODWIN GOZAH	C7/4A	0246254422
63.	LAWERH MOSES KORLA	SLLC/V	0249070898
64.	LARWEH GABGLAH	C3/10A	0246880458
65.	PHILIP ADDIGBO	C5/2B	0242736479
66.	SAMUEL I. AKPERH	SLLC/B/V4	0240958864
67.	MOSES KORTEY KORTOR	M6/D25	0277562681
68.	KWADWO TETTEH	C1/5D	0577795808
69.	BEN ANONGOR	C1/2C	0204540139
70.	AFI DJINODO	C2/14	0545034973
71.	SOLOMON AKUNARH	CZ/10A	0249280371
72.	TAULETEY AGOE	C4/A1	0245216481
73.	MICHAEL AIDOO	NLLC/B11	0244864429
74.	KORLEY TEYE SIMON	CY/6A/P1	0553241017
75.	DOUGLAS AVIE	CY/6A/P8	0505692894
76.	PHILIP NARTEY	NLLC/A	0246657061
77.	MARTIN OTU	CY/2C	0246113208
78.	SIMON TETTEHFIO	NLLC/B	0243675994
79.	TAMALIY A. YAHAYA	CZ	0541106871
80.	CHRIS K. FERUTA-BENNE	DIRECTOR, SCHEME	
		OVERSIGHT	
81.	JULIET ADJEI-KYERE	PRINCIPAL AGRONOMIST	
82.	JOSEPH NARTEY	SCHEME MANAGER	

83.	SOLOMON BUERNOR	AGRIC EXTENSION AGENT	
84.	ANTHONY SEDDOH	MAINTENANCE MANAGER	
85.	PROMISE AMEGAH	IRIGATION ENGINEER	
86.	FIAHO XOESE KORKU	ASSISTANT ENGINEER	
87.	TONG KURUNG KENNETH	CIVIL ENGINEER	
88.	JUNYA YAMAUCHI	WATER MANAGEMENT	
89.	TAKAO HATTORI	CHIEF ADVISOR	
90.	VICENTIA COFFIE	MARKETING OFFICER	
91.	RAPHAEL EDIFOR	ASSIZSTANT AGRONOMIST	
92.	MASAMI CHINEN	PROJECT COORDINATOR	
93.	GABRIEL K. AGBESI	AK/C2	0244838664
94.	STEPHEN AMARTEY LAFIE	AK/C3	0548752179
95.	PHILIP AKPOKA ANOMAH	C5	0200735919
96.	MOSES GUAMAH ADIMEH	C6	0242887074
97.	JOHN TAMAKLOE	WSC/2/2	0240763112
98.	LAWER AYETEY	NLLC/5	0546816402
99.	NEIZER NARH FIO	CZ/1	0246812118

Annex 9B: Report of Stakeholder Engagement on the Updated ESMF at Fodzoku

STAKEHOLDER MEETING

Engagement of Kpong Left Bank Communities on Formation of Community Grievance Redress Committees and Updated GCAP ESMF and RPF

MEETING WITH FODZOKU COMMUNITY

DATE: 14th FEBUARY, 2018

VENUE: NEW COVENANT APOSTOLIC CHURCH

As continuation of community engagements to inform the people of the need to form and strengthen their community grievance redress committee (CGRC) ahead of the upcoming KLBIP rehabilitation and modernization works, a further consultation was done with the community of Fodzoku. The meeting was also used to engage the community on the updated GCAP Environmental and Social Management Framework (ESMF) and Resettlement Policy Framework (RPF) which have been necessitated by the Additional Financing (AF) being sought by the Ministry of Food and Agriculture (MoFA) from the World Bank. In attendance, apart from the community people, was also the District Chief Executive and the District Planning Officer. Issues discussed are presented below.

NO.	ISSUE	CONTENT		
1	Opening	The meeting was started with a prayer said by C.K. Asare followed		
		by self-introduction of the GCAP Team.		
2 Statement on the project by Soci Safeguard Specialist		 The Social Safeguard Specialist gave a general overview of what GCAP does with respect to its core mandate. He added the activity for the day were: Formation of the Grievance Redress Committee; 		
		 Discuss with the people about the content of the updated ESMF and RPF; Deployment of some of the GCAP team to various towns to do local business survey 		
3	Announcement	The Social Safeguard Specialist informed the community about the signing of contract for construction of the Kpong Left Bank Irrigation Project He also informed the community about the arrival of the contractors in the community and the possible commencement of the construction by March.		
4	Formation of the Grievance Redress Committee	The Social Safeguard Specialist explained the need to establish the Community Grievance Redress Committee (CGRC). He also talked about the composition of the committee. <u>Composition of the Grievance Redress Committee</u>		
		 1 member from the traditional council 1 member from Unit committee 2-member representatives from the out growers whereby 1 will be a female and the other a male 		

			4 1 0	1 0
			1 member from the Nuc	
		\rightarrow	1 member from the opin	
		\checkmark	1 member from the Re	• •
		\succ	1 member from Comm	unity based Organization
		\succ	2-member representativ	ves from the Youth whereby 1
		will b	be a female and the other a	
		\succ		so nominate 1 member.
5	Finalization of		<u> </u>	
C	the grievance	CATEGOR	Y OF REPRESENTATI	VE
	redress	NAME		
	committee		Traditional council -	Toghe Noaghedze III
	committee		Traditional council -	Togbe Noagbedze III
		\triangleright	Unit Committee Memb	or Tokna Manunaga
			Unit Committee Memo	er - Tokpa Mawunega
		~		Defining Adalance
		\succ	Representative (2) out g	growers - Patience Adebona
				Dzissah Lincoln
		×		
		\checkmark	Opinion Leader	C.K. Asare
		\rightarrow	Religious bodies	Vondee Promise
		\succ	Community based Orga	anisation Elder Moses Abledu
		\succ	Youth leader (male) -	Ababio Gameli
			(female) -	Beatrice Adzamade
		\succ	Women group leader -	Rebecca Dutenya
				-
		\checkmark	Nucleus farmer -	Richard Nunekpeku
				1
6	Updated ESMF	Participants	were briefed about the fol	lowing:
Ũ	and RPF	1	ponents of GCAP as a re	6
			g and restructuring;	
				he undertaken by CCAP
			al Activities/mandates to	
		-		ocial impacts associated with
7	OURGERONIC		and new project activities/	
7.	QUESTIONS	-	-	ere be new environmental and
	AND		nd if that is so what meas	ures is the project proposing to
	ANSWERS	curb them?		
		ANS: No add	ditional safeguards risk co	omes with the proposed
			-	re largely going to remain the
		-	1 0	ced as part of the restructuring
			•	1
		are:		1

		support for feasibility studies for the Government of Ghana (GoG) proposed Irrigation Water Transmission Pipeline in the SADA Zone; and
		 Support for GOG's Planting for Food Job which will mainly be in the form of assistance on seed/inputs surply. For all sub-projects, the ESMF recommends preparation of ESIA and ESMP whereby the community will be deeply consulted. More so, the RPF recommends preparation of Resettlement Action Plan (RAP) whenever the need arises.
		Q2. Indicate to us some of the potential adverse impacts we are likely to face as a result of the project.
		ANS : Adverse impacts are specific to sub-projects. For instance, for irrigation sub-projects, these are some of the potential adverse impacts:
		Infux of migrant workers, increment in sexually transmitted infections, water contamination, road accidents, teenage preganacies, etc.
		 Mitigation measures have been discussed with you in our previous engagements and these include: For Sexually Transmitted Diseases, people should avoid being promiscuous or protect themselves any time they engage in such acts. Also, people resist the temptation of being lured with money and parents should be careful and advise their teenagers Other mitigation measures were mentioned for the adverse impacts enumerated above.
8.	Closing Remarks	The DCE inaugurated the newly elected grievance redress committee and thanked the community for representing in their numbers. He added that the community should support the project in all ways because the irrigation scheme is for them and the success of the scheme will be to their advantage. He advised that on the issue of influx of migrant workers the people need to be patient because the contractor will bring to site people with skills that are not readily available in the community to work on the project. However necessary steps will be taken to ensure the recruitment of local with requisite skills to work on the project as well.

ATTENDANCE



GHANA COMMERCIAL AGRICULTURE PROJECT (GCAP)

FORMATION OF COMMUNITY GRIEVANCE REDRESS COMMUNITY AT THE KLBIP FROM 13TH TO 17TH FEBRUARY, 2018

ATTENDANCE SHEET

NO.	NAME OF COMMUNITY: Foolzo NAME	DESIGNATION/ORGANISATION	CONTACT	EMAIL	SIGNATURE
	Raphale Fumador		0745344228		Find
	Patience Adeborng	-	0245600682		HP-
	Freeman Kini		0240707685	-	F.K
	Tere Lusi		0545087925		81
	Angela Asela AKPO	5	0546097090		Coo
	Pace Anudi		0549258711		pudo
	Bestrice Adramad		0553232302		Ball
	Assor William		0544692972	-	chf.
	Akpadzi Rejaina		054674800	7	m
	Actomotozi malewine		0245384765		tastefie

		GOVERNMENT OF GHANA – MINIST GHANA COMMERCIAL AGRIC			
	FORMATION OF COMMU	NITY GRIEVANCE REDRESS COMM			FEBRUARY, 2018
		ATTENDAN	CE SHEET		
	NAME OF COMMUNITY: Fod	20 KU		DATE:	14/02/2018
NO.	NAME	DESIGNATION/ORGANISATION	CONTACT	EMAIL	SIGNATUR
	Ben Seworny		0240551155		BS
	Ben Seworny Janet Fosyh		8542445221		
	Ben Jenuklar		0541541310		Bens
	Kly Samet		-		Ru
	Adro brisg		1		
	AmIEDZRO Kudzo		0543874142		April
	Kudshor Rebeels				
	Rose Aklip		0241342878		FRC
	Mary Awydi		0543257212		MA
	Aleti Detioce		0241/02504		a1

	GOVERNMENT OF GHANA – MINISTRY OF FOOD AND AGRICULTURE GHANA COMMERCIAL AGRICULTURE PROJECT (GCAP) FORMATION OF COMMUNITY GRIEVANCE REDRESS COMMUNITY AT THE KLBIP FROM 13 TH TO 17 TH FEBRUARY, 2018							
	NAME OF COMMUNITY: Fodz	ATTENDANO			14/02/2018			
NO.	NAME OF COMMUNITY: 1042	DESIGNATION/ORGANISATION	CONTACT	EMAIL	SIGNATURE			
	Tage Lacos		0243987975		Tity			
	Amedicake Patrick		0543949484		A A			
	Paul Gabrien		0553569620		CHE			
	Bagah Vicent		0544009239		Se.			
	Ben Afeti		0247519099		Aufint			
	Atati John		0559814663					
	Boni Moses		0558721807		Bryt			
	Alorse Agener		0553277450		T			
	Dama Sewonny		0241848729					
	Dzasani Samuel		0554776489	7	- See-			

GCAP

GHANA COMMERCIAL AGRICULTURE PROJECT (GCAP)

FORMATION OF COMMUNITY GRIEVANCE REDRESS COMMUNITY AT THE KLBIP FROM 13TH TO 17TH FEBRUARY, 2018

DATE: 14/02/2018	DATE.	14	102	1201	8
------------------	-------	----	-----	------	---

NO.	NAME	DESIGNATION/ORGANISATION	CONTACT	EMAIL	SIGNATURE
(Dzs.ssah Linada Cabida		02466/2679		hmataty
	Velsni John		024567183	8	pulpy.
	Joseph Mensah Kporto	·	0548766692		Impensal.
	Tege Razak		0241998075		Cms
	Mercy Amemasor		0 2444749926		menn
			0		a state
	Rebeaca Achemixe Micent Hotor		0548546638		ana
	Tego Eric		0540864843		HA
	Adzagli Daniel		0556055017 0559571377		the
4	Joduris Baba		0559571377		



GHANA COMMERCIAL AGRICULTURE PROJECT (GCAP)

FORMATION OF COMMUNITY GRIEVANCE REDRESS COMMUNITY AT THE KLBIP FROM 13TH TO 17TH FEBRUARY, 2018

ATTENDANCE SHEET

DATE: 14/02/2018

NO.	NAME	DESIGNATION/ORGANISATION	CONTACT	EMAIL	SIGNATURE
	Nicolas Seworn		024915-3308		R
	Papa Azisah		0552732/52		*
	Makintor Godagae		0543485298		al fait
	Berth Kpoto		0553240591		
	Atsy Madee	-	0247700431		
	Wisdom Atitsofbe		0242274270		
	Ababio Gameli		0245944702		Ziti,
	Hadidi John	Participant -	0241594746		Thut
	OSyman Anegazo		0245944698		April 1
	Alpelelay Frankhi	n	0046908084		C though



GOVERNMENT OF GHANA - MINISTRY OF FOOD AND AGRICULTURE

GHANA COMMERCIAL AGRICULTURE PROJECT (GCAP)

FORMATION OF COMMUNITY GRIEVANCE REDRESS COMMUNITY AT THE KLBIP FROM 13TH TO 17TH FEBRUARY, 2018

NO.	NAME	DESIGNATION/ORGANISATION	CONTACT	EMAIL	SIGNATURE
	Kwami Vordrogbe		0558709183		9
	Kwami Vovdrogbe trock Sedo		82757162		TR
	Alex Hodor		02418589714		Alex
	Agbe Filip		0246949117		Filip
	Afeiti Geogres		0245788134		T
	Killiam Abiuly		0247133052		An
	Matery Samunel		0245431174		B
	Sohn Tege		02411/1311		And
	AGBAVOR Emmanuel		0553885962		Aur
	Nogh Duantoffor		0242957810		2



GHANA COMMERCIAL AGRICULTURE PROJECT (GCAP)

FORMATION OF COMMUNITY GRIEVANCE REDRESS COMMUNITY AT THE KLBIP FROM 13TH TO 17TH FEBRUARY, 2018

	The second	DATE:	14/02/2018		
10.	NAME OF COMMUNITY: Fod 20	DESIGNATION/ORGANISATION	CONTACT	EMAIL	SIGNATURE
	Kini patrick		0245026975		Kather
	Afeletrey Joseph		0546754801		Too
	brekle Agber		05\$3262684		Au
	Kusasi Vuadre				
	Water Dadzie		0547863709		~
	Adiva Moses Victor		024955130		VATAn
1	Koti Avorli		0553234160		mo
	Ababio Benard	and the second	0248109256		Parp
	Awudi Ameuryak		0242617618		1 Les
	Ganagodo Daniel		0243718418	-	at l



GOVERNMENT OF GHANA - MINISTRY OF FOOD AND AGRICULTURE

GHANA COMMERCIAL AGRICULTURE PROJECT (GCAP)

FORMATION OF COMMUNITY GRIEVANCE REDRESS COMMUNITY AT THE KLBIP FROM 13TH TO 17TH FEBRUARY, 2018

ATTENDANCE SHEET

ATE. 14/02/2018

NO.	NAME OF COMMUNITY: Todro	DESIGNATION/ORGANISATION	CONTACT	EMAIL	SIGNATURE
	Casmus ASan .		0748551691		ATTE CO
	Mawymyegah Ameurisie		0249093942		Alt
	Vyadze Peter	•	0549165146		otte
	Asava Prince	Ħ	0248905721		\$JUMpor
	Reportate Forsts		0557179701		Alter
	mordz: Hoppy		024547314	6	XIER
	A abeleli christian		0241472855		0.00
	Ative ky 100000				Allos
	Appreh milliam		024175999	2	TASES
	Fan say Godestin		024754960.	3	- Tangig



GHANA COMMERCIAL AGRICULTURE PROJECT (GCAP)

FORMATION OF COMMUNITY GRIEVANCE REDRESS COMMUNITY AT THE KLBIP FROM 13TH TO 17TH FEBRUARY, 2018

ATTENDANCE SHEET

DATE: 14/02/2018

NO.	NAME	DESIGNATION/ORGANISATION	CONTACT	EMAIL	SIGNATURE
-					- 8-
	Kulame Nane Asare		0243308605		,
	Kugsadzor Martha		0540713728		W
	Amedzro Lengen	•	05-42366999		Servin
	Tamakloe Happy		0248322273		Ftt Ammy Co
	Tamikloa Rese		0558405867		De
	HINA di FAMA		0558A086	2	Gasura
	Vometsor Acelusi		0551495665		B
	Yaq Vermetser		0555785655		det -
	Hughdi stephen		0248219154		- AD
	Funya Patrick		0542552291		Ū



GOVERNMENT OF GHANA - MINISTRY OF FOOD AND AGRICULTURE

GHANA COMMERCIAL AGRICULTURE PROJECT (GCAP)

FORMATION OF COMMUNITY GRIEVANCE REDRESS COMMUNITY AT THE KLBIP FROM 13TH TO 17TH FEBRUARY, 2018

ATTENDANCE SHEET

NAME OF COMMUNITY: Fodzaka

NAME OF COMMUNITY: Fodzoku

DATE: 14/02/2018

NO.	NAME	DESIGNATION/ORGANISATION	CONTACT	EMAIL	SIGNATURE
					60
	Afeti Dorg		0245684870		4
	Thomas Hello		02432229/3		Hauto
	Dotre Elizobette	·			X.
	Doulo cynthig		0249475685		ĐB
	arace solar		05-49610897	-	Grad
	salapale chamity		0556915705		Ry
	Elizabelt Acrto		0542/33507		EAL
	Amever Heper		05-41099687		Hatty.
	Vudze Emerg		0553233298		to
	Yigah Eventya				12mm

	GOVERNMENT OF GHANA – MINISTRY OF FOOD AND AGRICULTURE GHANA COMMERCIAL AGRICULTURE PROJECT (GCAP)							
	FORMATION OF COMMUN	ITY GRIEVANCE REDRESS COMM		<u>OM 131" TO 17" F</u>	EBRUART, 2018			
	NAME OF COMMUNITY: Fod 20	κ»		DATE:	14/02/2018			
NO.	NAME	DESIGNATION/ORGANISATION	CONTACT	EMAIL	SIGNATURE			
	Blikaka paul		024473547		00			
	Famekle Gudutin		0247861831		Bol			
	Gborglah Jonas	•	0241807041		Salle			
	Vigbedor michoal		2541497681		400			
	Finga Daniel		0245091717		(Eau)			
	Kporte fe Millicent		05-44650065		pactor			
	Ame kuste Mavis		0551443362		Part			
	Mikese Jonaltian		0549206339		Gitte			
	Afelitery Pater		0249702920		Kon			
	AZIENE Fausting		0242864933	A second	XX			



GHANA COMMERCIAL AGRICULTURE PROJECT (GCAP)

FORMATION OF COMMUNITY GRIEVANCE REDRESS COMMUNITY AT THE KLBIP FROM 13TH TO 17TH FEBRUARY, 2018

ATTENDANCE SHEET

DATE: 1402/2018

NO.	NAME	DESIGNATION/ORGANISATION	CONTACT	EMAIL	SIGNATURE
	Zoklaky Foster		024/072339	Chest .	C
	Bagah Laurson		0240783053		Kore
	Tsikudo Victoria		0558405819		the
	BZekle Evndet		0542195659		atulato
	Gborglah Bright		0557872184		Court S
	Acuadi Sefene		0243610997		2
	59959 land 20		0551495665		,101
	Adone audersin		0553580591		Are
	Bude acouty		05-46667680		An.
	Korley serge		0246692780		antifice #



GHANA COMMERCIAL AGRICULTURE PROJECT (GCAP)

FORMATION OF COMMUNITY GRIEVANCE REDRESS COMMUNITY AT THE KLBIP FROM 13TH TO 17TH FEBRUARY, 2018

0.	NAME	DESIGNATION/ORGANISATION	CONTACT	EMAIL	SIGNATURE
	Zoklaky Foster		024/072339	Chest .	e
	Bagah Lawson		0240783053		Korz
	Terlando Victoria	•	0558405819		tae
	BZekle Evndet		0542195859		atulato
	Gborglah Bright		0557872184		Court C
	Acurd' Seferre		0243610997		2
	59955 land 20		0551495665		1404
	Adone auderin		0553580591		(Jeo
	Bude acouty		05-46667680		them.
-	Korley serye		0246692780		Cantringentt



GOVERNMENT OF GHANA - MINISTRY OF FOOD AND AGRICULTURE

GHANA COMMERCIAL AGRICULTURE PROJECT (GCAP)

FORMATION OF COMMUNITY GRIEVANCE REDRESS COMMUNITY AT THE KLBIP FROM 13TH TO 17TH FEBRUARY, 2018

	NAME OF COMMUNITY: Fod	DESIGNATION/ORGANISATION	CONTACT	EMAIL	SIGNATURE
0.	NAME	DESIGNATION/ORGANIS			MART
	Blikalen Abel		0244534347		
	Ukar Holly		0240145192		202
	Asara stephen	•	0243645332		alima
	christopher k. Aseto		0249652423		Cory-
	Icpobi Emmanual		0242274192		-st
	Awusay Leyran		0201947792		Pite:
	Adzalapa Godubi		0249391078		A CON
	ALLE Gabreal You		0540558181		85
	Amedzro Pauling		0240691716		Ro
	Maltery Bright-		054420544	3	monut



GHANA COMMERCIAL AGRICULTURE PROJECT (GCAP)

FORMATION OF COMMUNITY GRIEVANCE REDRESS COMMUNITY AT THE KLBIP FROM 13TH TO 17TH FEBRUARY, 2018

	ATTEN	DANCE	SHEET
--	-------	-------	-------

DATE: 14/02/2018

NO.	NAME	DESIGNATION/ORGANISATION	CONTACT	EMAIL	SIGNATURE
	Khe Moses Kopi	Connail Secretary	0246167986		Monigh
	Blikaky AKerfo		540554776		Alamint
~	Agbetawokpa Gilbert	•	0543231607		Acn
	Aradzi David		0248102460	2	Dunt The
	Peter sengo		0541432918		artitiky.
	Asare Ernest		024858970		From
	Ablech Moses		0244452270		1 Ar
	J.K. Tsalm		024472272		D.
	Edmind Dumeny #		024840003		ZGD.
	Gamagodo Grabiel		0542971118		Sand S-



GHANA COMMERCIAL AGRICULTURE PROJECT (GCAP) FORMATION OF COMMUNITY GRIEVANCE REDRESS COMMITEES AT THE KLBIP PDUARY, 2018

	Fodzoku	ORGANISATION	A Number	AMOUNT	SIGNATURE
NO	NAME	ORGANISATION			all
			0249654924		Suldel
	Tolopa Mawunyagah	and the second se	0247828196		MA
	12/ag/20 Moses				1200
	QUARCOO COURASI		0542179102		ZARA
	Nate Engonaus		0544660500	-	the
	Matty Anita Vudze vicent		0558405781		+
	Asara Godfred		0242850691		Int.

	NITY GRIEVANCE REDRESS COMM			
		CE SHEET		
AME OF COMMUNITY: Fod	20ku		DATE:	14/02/2018
NAME	DESIGNATION/ORGANISATION	CONTACT	EMAIL	SIGNATURE
Dovlo Doris		0558405834		De l
Blikgley pape		0541196733	-	than
		0245254845		Son
		0547687885	-	Drug
sidduh Enoch		0208982946		Editor.
	1.3	*		
G	DVERNMENT OF GHANA - MINISTRY	OF FOOD AND AGRICUL	TURE	
	Y GRIEVANCE REDRESS COMMUN		A A ATH TO ATTH CER	PLIARY 2018
+ / ,	Dovlo Doris Blikaku papo Banase misdom Delane Wonde Endoh Enoch	Bovlo Doris Blikgku papa Banase misdom Bulape wonde Edduh Enoch	BOVIO DONIS 0558405834 BLITEGIEU PAPE OS411/96733 BANASE INISDOM 0245254845 BUTAPE Wonde as47687885 Eddoh Enoch 0208982946 	Device Desidention of order Desidention of order Dovlo Deris 0558405834 Blikegicu 0554/1/96733 Bgngse Invisdom Delepe 0245254845 Delepe 0547887885

	NAME OF COMMUNITY: todze	oku		DATE: 17/021	210
NO.	NAME	DESIGNATION/ORGANISATION	CONTACT	EMAIL	SIGNATURE
1	Stella E. Kpod	District Planing officer Ni	BA 0547809102	e Drnam 2008 gms	1. 01.
2	Stella E. Kpod Richard Callins ARCK	DUTRICT CHIEF EXECUTI	CR08147775	richasta mail.a	n And
	Godfind prante		0242850691	-	chang-
1					



GHANA COMMERCIAL AGRICULTURE PROJECT (GCAP)

FORMATION OF COMMUNITY GRIEVANCE REDRESS COMMUNITY AT THE KLBIP FROM 13TH TO 17TH FEBRUARY, 2018

ATTENDANCE SHEET

	NAME	DESIGNATION/ORGANISATION	CONTACT	EMAIL	SIGNATURE
	Promise Vondee		0241120326		Vouth
	Asave James		0548235776		proc.
1	C.K. Asare	•	0242988879		and
	Torde Noadbedzi	Divisional chief	02-18430594		N Ant
	Torde Neadedsi Toumarder prospo, J.K. Apetete		05-41092943		A
	Apeti Christian		0548303042		CH.
	Eyans Emporor		0541450163		Maps
1	Asaro Nicholas		0540238235		and a
	Fausting Amemason				Omonso
	Dutenya Reperco		0245044382		the