September 2015

IND: Green Energy Corridor and Grid Strengthening Project

Prepared by Power Grid Corporation of India Limited for the Asian Development Bank.

This initial environmental examination is a document of the borrower. The views expressed herein do not necessarily represent those of ADB's Board of Directors, Management, or staff, and may be preliminary in nature. Your attention is directed to the "terms of use" section on ADB's website.

In preparing any country program or strategy, financing any project, or by making any designation of or reference to a particular territory or geographic area in this document, the Asian Development Bank does not intend to make any judgments as to the legal or other status of any territory or area.

Initial Environmental Examination (Draft) for

Project 44426-016 (IND): Green Energy Corridor and Grid Strengthening Project

03 September 2015

Prepared by Power Grid Corporation of India Ltd. for the Asian Development Bank

The initial environmental examination is a document of the borrower. The views expressed herein do not necessarily represent those of ADB's Board of Directors, Management, or staff, and may be preliminary in nature.

Table of Contents

S.No.		Page No.
	EXECUTIVE SUMMARY	1
1.0	INTRODUCTION	3
1.1	BACKGROUND	3
1.2	THE PROJECT	3
2.0	POLICY, LEGAL AND ADMINISTRATIVE FRAMEWORK	6
2.1	NATIONAL ENVIRONMENTAL REQUIREMENTS	6
2.2	POWERGRID'S ENVIRONMENTAL AND SOCIAL AND POLICY AND PROCEDURES (ESPP)	8
2.3	ASIAN DEVELOPMENT BANK'S ENVIRONMENTAL REQUIREMENTS	9
2.4	COMPARISON OF POWERGRID'S ESPP AND ADB'S SPS 2009	9
SECTION A	DEVELOPMENT OF GREEN ENERGY CORRIDOR ISTS PART-D	12
3.0	DESCRIPTION OF THE PROJECT	12
3.1	PROJECT JUSTIFICATION	12
3.2	OBJECTIVE AND BENEFITS OF THE PROJECT	13
3.3	PROJECT HIGHLIGHTS	13
3.4	SCOPE OF WORK	13
3.5	LOCATION	14
4.0	DESCRIPION OF EXISTING ENVIRONMENT	17
4.1	RAJASTHAN STATE	17
4.2	HARYANA STATE	26
4.3	PUNJAB STATE	30
5.0	ANTICIPATED ENVIRONMENTAL IMPACTS AND MITIGATION MEASURES	40
5.1	PROJECT'S AREA OF INFLUENCE	40
5.2	IMPACTS AND MITIGATION MEASURES DUE TO LOCATION AND DESIGN	40
5.3	IMPACTS AND MITIGATION MEASURES DUE TO CONSTRUCTION PHASE	45
5.4	IMPACTS AND MITIGATION MEASURES DURING OPERATION PHASE	47
6.0	ANALYSIS OF ALTERNATIVES	50
6.1	ENVIRONMENTAL CRITERIA FOR ROUTE SELECTION	50
6.2	EVALUATION OF ALTERNATIVE ROUTE ALIGNMENT OF AJMER - BIKANER 765 KV D/C LINE	50
6.3	EVALUATION OF ALTERNATIVE ROUTE ALIGNMENT OF BIKANER- MOGA 765 KV D/C LINE	52
6.4	EVALUATION OF ALTERNATIVE ROUTE ALIGNMENT OF BIKANER (NEW)- BIKANER (RVPN) 765 KV D/C LINE	54
SECTION B	HVDC BIPOLE LINK BETWEEN WESTERN REGION (RAIGARH, CHHATTISGARH) AND SOUTHERN REGION (PUGALUR, TAMIL	60

	NADU) - NORTH TRICHUR (KERALA)	
7.0	DESCRIPTION OF THE PROJECT	60
7.1	PROJECT JUSTIFICATION	60
7.2	PROJECT HIGHLIGHTS	60
7.3	SCOPE OF WORK	60
7.4	LOCATION	63
8.0	DESCRIPION OF EXISTING ENVIRONMENT	66
8.1	CHHATTISGARH STATE	66
8.2	TAMIL NADU STATE	68
8.3	KERALA STATE	70
9.0	ANTICIPATED ENVIRONMENTAL IMPACTS AND MITIGATION MEASURES	74
9.1	PROJECT'S AREA OF INFLUENCE	74
9.2	IMPACTS AND MITIGATION MEASURES DUE TO LOCATION AND DESIGN	75
9.3	IMPACTS AND MITIGATION MEASURES DUE TO CONSTRUCTION PHASE	77
9.4	IMPACTS AND MITIGATION MEASURES DURING OPERATION PHASE	78
10.0	ANALYSIS OF ALTERNATIVES	81
10.1	SUBSTATION SITE SELECTION	81
10.2	ENVIRONMENTAL CRITERIA FOR ROUTE SELECTION OF ASSOCIATED FACILITIES	85
11.0	INFORMATION DISCLOSURE, CONSULTATION, AND PARTICIPATION	86
12.0	GRIEVANCE REDRESS MECHANISM	88
13.0	ENVIRONMENTAL MANAGEMENT PLAN	90
13.1	INSTITUTIONAL MECHANISM FOR MITIGATION AND MONITORING REQUIREMENTS	90
13.2	ENVIRONMENTAL MONITORING AND MANAGEMENT PLAN	92
13.3	INSTITUTIONAL MECHANISM FOR REPORTING AND REVIEW	92
14.0	CONCLUSION	106

ABBREVIATIONS

APs	_	Affected Persons
ASI	_	Archaeological Survey of India
ADB	_	
CEA	_	
CPCB	_	Central Pollution Control Board
CPRI		Central Power Research Institute
CTU	_	Central Transmission Utility
Ckt-km	_	
DC	-	District Collector
D/C	-	Double Circuit
EPS		Electric Power Survey
EMF		Electro Magnetic Field
ESMC		Environment and Social Management Cell
ESMD		Environment and Social Management Department
ESMU		Environment and Social Management Unit
EMP		Environment Management Plan
ESPP	-	Environmental and Social Policy & Procedures
EIA	-	
EMP	-	Environmental Management Plan
EA	-	Executing Agency
EHV	-	Extra High Voltage
GIS	-	Gas Insulated Switchgear
GSHAP	_	Global Seismic hazard Assessment Program
Gol	_	Government of India
GRC	_	Grievance Redress Committee
HVDC	_	High Voltage Direct Current
IA	_	Implementing Agency
IPP	_	Independent Power Producers
IMD	_	India Metrological Department
IGNP	_	Indira Gandhi Nahar Project
IEE	_	Initial Environmental Examination
ISTS	_	Inter State Transmission Scheme
ICNIRP	_	International Commission on Non-Ionising Radiation Protection
J&K	_	Jammu & Kashmir
kV	_	Kilo Volt
LILO	_	Loop-In Loop-Out
MSL	_	Mean Sea Level
MSK	_	Medvedev Sponheuer Karnik
MVA	_	Mega Volt Ampere
MSME	_	Micro Small and Medium Enterprises
MoEF&CC	_	Ministry of Environment, Forests and Climate Change
MoP	_	Ministry of Power
NH	_	National Highway
NR	_	Northern Region
O & M	_	Operation & Maintenance
	_	Operation & Maintenance

POWERGRID or PGCIL/PG	-	Power Grid Corporation of India Ltd.
PTCC	_	Power Telecom Co-ordination Committee
PMU	_	Project Management Unit
RVPN	_	Rajasthan Vidyut Prasaran Nigam
RE	_	Renewable Energy
RoW	_	Right of Way
SPS	_	Safeguard Policy Statement
SC or S/C	_	Single Circuit
SSI	_	Small Scale Industry
SMP	_	Social Management Plan
SR	_	Southern Region
SCM	_	Standing Committee Meeting
SH	_	State Highway
STU	_	State Transmission Utility
S/S	_	Substation
SF6	_	Sulphur Hexafluoride
UMPP	_	Ultra Mega Power Project
VSC	_	Voltage Source Converter
WR	_	Western Region

WEIGHTS AND MEASURES

sq.mm.	_	square millimeter
Ha. (hectare)	-	10,000 square meter = 2.47105 Acres
GW	-	Giga watt
km (kilometer)	-	1,000 meters
kV	-	kilovolt (1,000 volts)
kW	-	kilowatt (1,000 watts)
MVA	_	Megavolt Ampere
MW	-	Megawatt

EXECUTIVE SUMMARY

1. To address the environmental and social issues related to its power transmission projects, POWERGRID has developed its corporate environmental and social policy and procedures (ESPP) based on the principles of avoidance, minimization, and mitigation. The ESPP had been updated and revised in 2009 consistent with the World Bank policy of Use of Country System policy, and applicable laws, legislation and guidelines of Government of India (Gol).

2. On 28 May 2014, the Screening Committee of the Department of Economic Affairs approved a proposal for \$500 million sovereign assistance and \$400 million from the non-sovereign arm from the Asian Development Bank for Power Grid Corporation of India Ltd ("PGCIL"). The project currently under preparation is slated for approval in 2015. The Project has the following outputs: (i) green energy corridor transmission system expanded in the northern region; (ii) expanded transmission interconnection capacity between the western and southern regions.

3. Environmental impacts associated with the project components are restricted to the clearing and maintenance of the right-of-way (RoW). With the development of innovative tower design being implemented by POWERGRID, the RoW requirements have been reduced from 85 m to 64 m for 765 kV S/C line and from 52 m to 46 m for 400 kV D/C line. Even with ESPP and innovative design, some residual impacts cannot be entirely avoided as about 4.8 hectares of land designated as forest (Plantation along road and canal crossing) by Gol will be affected by the project components.

4. Transmission line projects are considered environmentally-friendly in India and are exempted by the Ministry of Environment, Forests and Climate Change (MoEF&CC) from the requirements of the Environment (Protection) Act 1986. However, when transmission projects pass through forest land, clearance has to be obtained from relevant authorities under the Forest (Conservation) Act, 1980.

5. Under the Forest (Conservation) Act 1980, prior approval from the Regional Offices of MoEF&CC shall be obtained for affected areas classified as forest that will be traversed by the transmission line after detailed survey and finalization of route through forest area in consultation with local forest authorities. Most of the forests that will be traversed by the transmission line routes are plantations along road and canal crossings and are already degraded.

6. Public consultations were conducted in July 2015 and will continue throughout the project cycle. The grievance redress mechanism will be according to the ESPP procedures which are consistent with multilateral banks such as the World Bank and the relevant national regulations.

7. Potential impacts are mostly temporary. The route of transmission lines and substation sites have been finalized so that to avoid any sanctuary or protected areas and other environmentally-sensitive areas. Best available technology and best management practices are built-in to the project design. All project components will be implemented and monitored in line with the Environmental and Social Policy and Procedures of Power Grid Corporation of India Limited, which is in line with ADB SPS (2009).

8. An environmental management plan with cost estimates included in the budget as well as environmental monitoring plan is an integral part of this IEE. A semi-annual environmental monitoring report will be submitted to ADB and will be disclosed publicly at the ADB website.

9. According to ADB's *Safeguard Policy Statement, 2009* (SPS 2009), the project is classified as environment category B requiring an initial environmental examination (IEE). Following SPS 2009, an IEE was prepared for the project.

1.0 INTRODUCTION

1. In 2015, the Asian Development Bank (ADB) has approved a loan of \$900 million (\$500 million as sovereign and \$400 million as non-sovereign) to the Government of India (GOI) to support continued investment, specifically for strengthening interregional transmission system. The Power Grid Corporation of India Limited (POWERGRID) is the Executing Agency (EA) for the loan.

1.1 Background

2. POWERGRID, the Central Transmission Utility (CTU) of India is engaged in power transmission with the mandate for planning, coordination, supervision and control over complete Inter-State transmission system. As on 30th June 2015, POWERGRID has established about 1,17,323 circuit-kilometer (Ckt-km) of transmission lines at 765 kV, 400 kV, 220 kV and 132 kV extra high voltage alternating current (EHV AC), and 500 kV high voltage direct current (HVDC) levels and196 substations (S/S) with transformation capacity of about 2,37,709 MVA. This transmission network, spread over length and breadth of India, is consistently maintained at an availability of over 99% through deployment of state-of-the-art Operation & Maintenance techniques at par with global standards. About 50 % of total power generated in India is wheeled through transmission network.

3. POWERGRID has been contributing significantly towards the development of India power sector by undertaking coordinated development of power transmission network along with effective and transparent operation of regional grids and through continuous innovations in technical and managerial fields.

1.2 The Project

4. The Project has the following outputs: (i) green energy corridor transmission system expanded in the northern region; (ii) expanded transmission interconnection capacity between the western and southern regions.

5. The project is estimated to cost \$ 2,626.1 million. The Government of India (GoI) has requested a loan from ADB to help finance the project. The Executing Agency is the POWERGRID. POWERGRID has already established a Project Management Unit (PMU), functioning under the guidance of technical committee of experts and assisted as required by implementation consultants.

6. Specific details of project investments are as follows:

(i) Green Energy Corridor– Inter State Transmission Scheme (ISTS) - Part-D

7. About 33 GW renewable capacity addition has been envisaged in 12th plan in the eight (8) Renewable rich states viz. Tamil Nadu, Andhra Pradesh, Karnataka, Gujarat, Maharashtra, Rajasthan, Himachal Pradesh and Jammu & Kashmir (J&K). In order to facilitate integration of such large scale renewable capacity in 12th plan, a comprehensive transmission plan comprising intra state and inter-state transmission system strengthening was identified as a part of "*Green Energy Corridors*". Intra State strengthening of State Transmission Utility (STU) included transmission system within the host state for absorption of power through additional transmission system including transmission lines as well as substations.

8. In view of the quantum of envisaged Renewable capacity addition, associated challenges like volatility, as well as need to enlarge balancing area through strong grid interconnections, there is a need to strengthen Inter-state transmission system. Considering

this, High capacity transmission corridor, as part of Inter-state transmission system, connecting major renewable pockets is being proposed right from the Bhuj Pooling station in Gujarat, Western Region (WR) to Moga in Punjab, Northern Region (NR) via Chittorgarh/Ajmer/Bikaner in Rajasthan (NR). In addition, establishment of Tirunelveli Substation and its interconnection with already planned high capacity transmission corridors associated with other Independent Power Producers (IPP) Projects in Southern Region (SR) is also proposed as part of proposed ISTS strengthening of Green Energy Corridors. Above identified ISTS scheme is to be implemented simultaneously. However from funding point of view, scheme is divided in various parts. Part-A of above scheme covers establishment of 765/400 kV substation each at Chittorgarh & Ajmer in Rajasthan & 400/230kV substation at Tirunelvelli in Tamil Nadu whereas Part-B cover establishment of 765/400 kV Banaskantha S/s interconnected to Chittorgarh & Ajmer through High capacity transmission corridors. Part-C covers establishment of 765/400 kV Bhuj Pool S/s interconnected to Banaskantha through High capacity transmission corridors. For further dispersal of power from Ajmer onwards, interconnection are also planned to Moga via Bikaner as part of Green Energy Corridors-ISTS Part-D scheme. The above inter-state transmission scheme was discussed and agreed in 32nd Standing Committee Meeting (SCM) of NR held on 31.08.13. The scheme has also been agreed by the constituents in the 29th meeting of northern regional power committee meeting held on 13.09.13.

9. The sub-project components under the above scheme include following transmission lines and substations:

- Ajmer(New) Bikaner(New) 765 kV D/c 262.613 km
- Bikaner(New) Moga(PG) 765 kV D/c 366.226 km
- Bikaner(New) Bikaner(Rajasthan Vidyut Prasaran Nigam (RVPN) 400 kV D/c (Quad) – 25.803 km
- 765/400kV Ajmer Substation Extn.
- 765/400kV Moga (POWERGRID-PG) Substation Extn.
- 765/400kV Bikaner Substation (New)
- 10. The sub-project has an associated facility 400kV Bikaner (RVPN) Substation Extn. *

(ii) HVDC Bipole link between Western region (Raigarh, Chhattisgarh) and Southern region (Pugalur, Tamil Nadu)- North Trichur (Kerala)

Southern Region is facing power deficit which has arisen mainly due to (i) 11. delay/deferment of anticipated generation projects and (ii) due to non-availability of gas for existing gas projects in Southern Region. As on date maximum power demand of Southern region is about 39,000 MW and faces a deficit of about 3400 MW inspite of import capacity of about 4920 MW from NEW grid. As per 18th Electric Power Survey (EPS) of Central Electricity Authority) CEA the expected power demand of Southern region by the end of XII and XIII plan would be about 57,200 MW and 82,200 MW respectively. Envisaged generation addition indicates power transfer requirement to Southern Region is expected to increase in coming years particularly under certain scenarios. Therefore, in view of large deficit and requirement of transmission system to meet future requirements, the implementation of HVDC link has been proposed with a capacity of 6000 MW. Also, considering conservation of RoW problem in Kerala and dispersal of power beyond Pugalur. establishment of Voltage Source Converter (VSC) based 2000 MW HVDC link between Pugalur and North Trichur* (Kerala) has also been proposed. The present project will improve import capability of Southern Region.

12. The scheme has been discussed and agreed in the 37th & 38th meeting of Standing Committee on Power System Planning in Southern Region held on 31st July, 2014 & 7th

March, 2015 and in the 26th meeting of Southern Region Power Committee (SRPC) held on 20th December, 2014. Further, the scheme has been discussed and agreed in the Joint meeting of the Standing Committee on Power System Planning of Southern Region meeting and Western Region held on 20th April, 2015. Ministry of Power (MoP) vide letter dated 10/12/2014 has approved the implementation of the scheme by POWERGRID under compressed time schedule through regulated tariff mechanism. Further, the scheme has also been discussed and agreed in the 34th Empowered Committee Meeting on Transmission held on 13th April, 2015 for implementation of the scheme under regulated Tariff mechanism.

- 13. The sub-project components include:
- Establishment of Raigarh HVDC Stn +800kV with 6000 MW HVDC terminals.
- Establishment of Pugalur HVDC Stn <u>+</u>800kV with 6000 MW HVDC terminals
- <u>+</u>320kV, 2000 MW VSC based HVDC terminal at North Trichur.

14. The sub-project has an associated facilities– Approximately 1840 km interconnecting line between \pm 800 kV Raigarh (HVDC substation) – Pugalur (HVDC substation) having 6000 MW capacity. The Pugalur substation is further connected via 250 km long \pm 320 kV HVDC line upto \pm 320 kV North Trichur (Kerala) HVDC substation having 2000 MW capacity.

15. The project is classified as environment category B requiring an Initial Environmental Examination (IEE). Following the principles of POWERGRID's Environmental and Social Policy and Procedures (ESPP) and ADB's Safeguard Policy Statement (SPS) 2009, an Initial Environmental Examination (IEE) has been prepared for the project. This IEE describes the environmental issues that might arise due to setting up of the project in the states of Rajasthan, Punjab, Haryana, Chhattisgarh, Tamil Nadu and Kerala and the mitigation measures that will be undertaken by POWERGRID during design, construction and maintenance stages.

2.0 POLICY, LEGAL, AND ADMINISTRATIVE FRAMEWORK

16. Power transmission activity is undertaken within the purview of GOI's laws keeping in mind appropriate international obligations and directives and guidelines with respect to environmental and social considerations of funding agencies. The following is a brief description of relevant laws and regulations:

2.1 National Environmental Requirements

2.1.1 Constitutional Provisions

17. Subsequent to the 1st United Nations Conference on Human Environment at Stockholm in June 1972, which emphasized the need to preserve and protect the natural environment, the Constitution of India was amended through the historical 42nd Amendment Act 1976 by inserting Article 48-A and 51-A (g) for protection and promotion of the environment under the Directive Principles of State Policy and the Fundamental Duties respectively. The amendment, inter alia provides:

"The State shall endeavour to protect and improve the environment and to safeguard the forests and wildlife of the country". (New Article 48A).

"It shall be the duty of every citizen of India to protect and improve the natural environment including forests, lakes, rivers and wildlife and to have compassion for living creatures". (New Article 51 A(g)).

18. Article 21 of the constitution provides that, "no person shall be deprived of his life or personal liberty except according to procedure established by law". This article is the heart of the fundamental rights and has received expanded meaning from time to time after the decision of the Supreme Court in 1978. The Article 21 guarantees fundamental right to life – a life of dignity to be lived in a proper environment, free of danger of disease and infection.

19. Recently, the Supreme Court has broadly and liberally interpreted the Article 21, transgressed into the area of protection of environment, and held that the protection of environment and citizens' right to live in eco-friendly atmosphere are to be interpreted as the basic right guaranteed under Article 21. Thus, the Indian Constitution has now two fold provisions. First, it gives directive to the State for the protection and improvement of environment and second, the citizens owe a constitutional duty to protect and to improve the natural environment.

2.1.2 Mandatory Requirements (National)

• Ministry of Power (MoP) order/sanction under the Electricity Act of 2003

20. Sanction of MoP, GOI is a mandatory requirement for taking up any new transmission project under the section 68(1) of The Electricity Act 2003. The sanction authorizes POWERGRID to plan and coordinate activities to commission the new projects. Electricity act does not explicitly deal with environmental implications of activities related to power transmission. However, POWERGRID always integrates environmental protection within its project activities.

• Rights-of-Way (ROW) and Compensation under the Electricity Act of 2003:

21. The act has a provision for notifying transmission company under section 164 (B) to avail benefits of eminent domain provided under the Indian Telegraph Act, 1885. MOP, GOI vide gazette notification dt 23rd Dec'03 had already notified POWERGRID under this section

of said act. Therefore, for the purpose of placing of any wires, poles, etc., POWERGRID has all the powers that the telegraph authority possesses. Thus, POWERGRID can erect and construct towers without actually acquiring the land. However, all damages due to POWERGRID activity are compensated at market rate. Power transmission schemes are always planned in such a way that the power of eminent domain is exercised responsibly.

• Forest Clearance under the Forest (Conservation) Act of 1980

22. When transmission projects pass through forest land, clearance has to be obtained from relevant authorities under the Forest (Conservation) Act, 1980. This Act aims to prevent rapid deforestation and environmental degradation. State governments cannot de-reserve any forest land or authorize its use for any non-forest purposes without prior approval from the Central government. POWERGRID projects, when involving forest areas, undergo detailed review and approval procedures to obtain a Forest Clearance certificate from Ministry of Environment, Forests and Climate Change (MoEF&CC) before starting any construction activity in the designated forest areas.

• Environmental Clearances under the Environment (Protection) Act of 1986

23. Transmission line projects are environmentally-clean and its operations do not involve any disposal of solid waste, effluents and hazardous substances in land, air and water. As such, transmission line projects are kept out of the purview of the Environment (Protection) Act 1986.

24. In its notification in September 2006, the MoEF&CC, GoI has exempted transmission line projects from environmental clearances due to the non-polluting nature of its activities. However, forest clearances under the Forest Conservation Act 1980 will be necessary in the event that transmission line passes through forest areas.

25. In the recent amendment of the Environment (Protection) Act 1986, it was required to obtain clearance from the MoEF&CC for power transmission projects in two districts in the Aravalis: Alwar in Rajasthan and Gurgaon in Haryana.

• Batteries (Management and Handling) Rules of 2001

26. MoEF&CC, vide its notification on 16 May 2001 under the section of 6, 8 and 25 of the Environment (Protection) Act 1986, has put certain restrictions on disposal of used batteries and its handling. The notification provides that it is the responsibility of bulk consumer (POWERGRID) to ensure that used batteries are not disposed of, in any manner, other than by deposing with the dealer/manufacturer/registered recycler/importer/reconditioner or at the designated collection centres – and to file half yearly return in prescribed form to the concerned State Pollution Control Board.

• Hazardous Wastes (Management and Handling) Amendment Rules of 2003

27. MoEF&CC, vide its notification on 20 May 2003 under the section of 6, 8 and 25 of the Environment (Protection) Act 1986, has put used mineral oil under the category of hazardous waste which requires proper handling and disposal. The notification provides that all used oil should be auctioned and/or sold to registered recyclers only and to file annual return on prescribed form to the concerned State Pollution Control Board.

• Ozone Depleting Substances (Regulation and Control) Rules of 2000

28. MoEF&CC, vide its notification on 17 July 2000 under the section of 6, 8 and 25 of

the Environment (Protection) Act 1986, has notified rules for regulation/control of Ozone Depleting Substances under the Montreal Protocol adopted by GOI on 16 September 1987. The notification provides for certain controls and regulations to be imposed on manufacturing, import, export, and use of these compounds. POWERGRID is following the provisions of the notification and is phasing out all equipment which uses these substances and planning to achieve CFC-free organization in the near future.

• The Biological Diversity Act, 2002

29. Under the United Nations Convention on Biological Diversity, signed at Rio de Janeiro on 5 June 1992 of which India is a party, MoEF has enacted the Biological Diversity Act of 2002 to provide for conservation of biological diversity, sustainable use of its components, and fair and equitable sharing of the benefits arising out of the use of biological resources, knowledge and for matters connected therewith. According to the Act, certain areas which are rich in biodiversity and encompass unique and representative ecosystems are identified and designated as Biosphere Reserve to facilitate its conservation. All restrictions applicable to protected areas like national park and sanctuaries are also applicable to these reserves. POWERGRID will abide by the provisions of act, wherever applicable, and try to totally avoid these biosphere reserves in selecting the final route alignment.

2.1.3 Relevant Policies

- National Conservation Strategy and Policy Statement on Environment and Development of 1992
- National Environment Policy of 2006
- Policy Statement for Abatement of Pollution of 1992

2.2 POWERGRID's Environmental and Social Policy and Procedures (ESPP)

30. To address the environmental and social issues related to its power transmission projects, POWERGRID has developed its corporate environmental and social policy and procedures (ESPP) in 1998 based on the principles of avoidance, minimization, and mitigation. The ESPP had been updated and revised in 2009 consistent with the World Bank policy of Use of Country System policy¹, and applicable laws, legislation and guidelines of Gol. This is now referred to by POWERGRID as the ESPP 2009.

31. ESPP 2009 outlines POWERGRID's approach and commitment in dealing with the environmental and social issues relating to its transmission projects, lays down the management procedures and protocols for the purpose that includes the framework for identification, assessment, and management of environmental and social concerns at both organizational and project levels.

32. Specifically on environment, the following criteria and approach are considered in the ESPP:

- Avoid operations in environmentally-sensitive areas, eco-sensitive zones, forests, sanctuaries, national parks, tiger/biosphere reserves, and Coastal Regulation Zone covered coastal areas;
- (ii) Consider environmental implications of location, terrain, and sensitive areas in impact identification and mitigate these with innovative and practical engineering solutions;
- (iii) Application of efficient and safe technology practices;

¹ Power Grid Corporation of India Ltd. Environment and Social Management Department. *Environmental and Social Policy & Procedures (ESPP)*, p5, CC/ESMD/ESPP-09.

- (iv) Abate pollution in all activities and operations; and,
- (v) Minimize energy losses and promote energy efficiency.

2.3 Asian Development Bank's Environmental Requirements

33. The SPS 2009 describes ADB's policy and operational procedures on three key safeguard areas: environment, involuntary resettlement, and indigenous peoples, as well as a set of specific safeguard requirements that borrowers are expected to meet when borrowing for development projects. Its objective is to ensure social and environmental sustainability of projects through avoidance, minimization, mitigation and/or compensation of adverse impacts on environment and affected peoples; and help Borrowers to strengthen their safeguard systems and to develop their capacity in managing the environmental and social risks.

34. SPS 2009 includes categorization of projects based on significance of potential environmental impacts. The category is determined by the project's most environmentally-sensitive component including direct, indirect, cumulative, and induced impacts within the project's area of influence. Project categorization system is given below:

- **Category A** an environmental impact assessment (EIA) is required for a project that is likely to have significant adverse environmental impacts that are irreversible, diverse, or unprecedented, and may affect an area larger than the sites or facilities subject to physical works.
- **Category B** an initial environmental examination (IEE) is required for a project that is likely to have adverse environmental impacts that are less adverse than those of Category A which are site-specific, few if any of them irreversible and in most cases mitigation measures can be designed more readily than Category A.
- Category C no environmental assessment is required but environmental implications will be reviewed for a project that is likely to have minimal or no adverse environmental impacts.
- **Category FI** if a project involves investment of ADB funds to or through a financial intermediary.

35. Based on the significance of the potential environmental impacts resulting from the project, the environment category was kept as B for the preparation of an IEE.

2.4 Comparison of POWERGRID's ESPP and the ADB's SPS 2009

36. The Table below presents a brief comparison of ESPP 2009 and SPS 2009.

Project Stage	ADB Safeguard Policy Statement 2009	POWERGRID's ESPP	Remarks				
Project identification and categorization	Screening of each proposed project at initial stage using checklists and categorize the project as A,B,C,FI based on potential environmental impacts	POWERGRID does not categorize a project, and has no legislative provision ² for screening and categorization to define the depth of environmental assessment.	Under the national policy, it is not required for POWERGRID to categorize their				

Table 2.1 Comparison of ESPP 2009 and SPS 2009

² The applicable legal provisions under the Electricity Act 2003 are as follows: Section 68(1) - sanction from the Ministry of Power (MOP) is a mandatory requirement for taking up any new transmission project. The sanction authorizes POWERGRID to plan and coordinate activities to commission new project. Section 164(B) – under this section of the Act, POWERGRID has all the powers that the telegraph authority possesses and can erect and construct towers without actually acquiring the land.

Project Stage	ADB Safeguard Policy Statement 2009	POWERGRID'S ESPP	Remarks
		However, it conducts an environmental and social screening at Project conceptualization in line with international good practices.	projects to identify the environmental assessment needed
Conduct Environmental Assessment (i.e., EIA or IEE)	Assessment of all potential impacts on physical, ecological, sociological, and cultural resources.	 Undertakes environmental assessment for all projects as a standard management procedure (an Initial Environment Assessment Report) Prepares Environmental Assessment and Management Plan (EAMP) in consultation with State Forest Dept. and Revenue Authority if transmission line route will pass through forest areas Operates within permissible standards of ambient air quality and noise levels as prescribed by national laws and international regulations Conducts cost-benefit analysis as part of Forest Clearance applications Use environmental and social risk management framework as part of environmental and social management strategies – creating funds to absorb risks and prepare for contingencies, maintains insurance schemes 	 Prepares Initial Environmental Assessment Report (IEAR)/Initial EnvironmentalExamin ation Report (IEER) of transmission projects Content of IEAR is generally aligned with the IEE.
Assessment of Alternatives	Assessment of feasible alternatives (technical, sitting, routing, etc as appropriate)	 During project planning, conducts "Bee" line survey to select the most optimum route with the least environmental impacts Uses GPS/GIS and government- published data and/or reports such as Survey of India topography sheets, Forest Atlas, etc. to select three "alternative routes for analysis and select the best route (final) for detailed survey study in consultation with relevant government agencies 	Prepares two or three route alternatives for detailed study and therefore, aligned with ADB's requirements
Prepare environmental management plan with budget estimates	Develop and implement Environmental Management Plans (EMP), Environmental Monitoring Plans and define institutional arrangement to achieve defined plans	Develop, implement, and monitor Environmental Management Plans (EMP) with proper institutional arrangement	Aligned with ADB's requirements
Public consultation	Public consultations (stakeholders including project affected groups, local NGOs, etc.) throughout the project cycle	Informal consultations are done during walkover survey for transmission line and tower spotting, during construction, and maintenance (e.g., landowners, people along the route, etc)	Aligned with ADB's requirements
Information disclosure	 Environmental documents publicly disclosed at ADB website: 120-day prior to ADB Board consideration of the project for Category A (an EIA is required) New/updated environmental assessment and corrective plan 	 IEE document placed in public domain for information. Project details and EMP translated into local language and made available at the village/community level Copies of EMP available at local 	Aligned with ADB's requirements

Project Stage	ADB Safeguard Policy Statement 2009	POWERGRID's ESPP	Remarks
	 prepared during implementation Environmental monitoring reports 	level for stakeholders' inputs (as needed)	

37. Based on the brief comparison given in **Table 2.1**, except for categorization of projects, ESPP 2009 is generally aligned with the requirements of ADB's SPS 2009.

SECTION A: DEVELOPMENT OF GREEN ENERGY CORRIDOR-ISTS - PART-D

3.0 DESCRIPTION OF THE PROJECT

3.1 **Project Justification**

38. It is envisaged that about 33,000 MW renewable generation capacity shall be added during 12th plan period in eight (8) RE resource rich states viz. Rajasthan (5700 MW), Gujarat (4700 MW), Tamil Nadu (7400 MW), Maharashtra (4100 MW), Karnataka (4300 MW), AP (4800 MW), HP (1300 MW) and J&K (500 MW) through Wind/Solar & Small Hydro generation.

39. Considering above quantum of envisaged Renewable capacity, it is expected that some of the Renewable Energy (RE) Resource rich states including Rajasthan shall have more RE capacity than the capacity required for fulfilling their Renewable Purchase Obligations (RPO). Further, such RE rich host state may not absorb full RE energy locally particularly during the other than peak hour conditions when renewable generation is at peak. Intermittency/ variability, inherent characteristics of renewable, also necessitates requirement of strong grid interconnections for grid stability.

40. In addition, the Indian Electricity Grid Code (IEGC) stipulates, renewable energy plants to have "MUST RUN" status and not to be subjected to "merit order dispatch" principles. Considering above, there is a need to strengthen Inter-state transmission which shall facilitate transfer of power outside the RE resource rich states with reliability and security as well as enlargement of balancing area to address volatility issues of renewables.

41. In Gujarat about 4700 MW renewable generation capacity is envisaged through Wind & Solar. Out of above, about 1100 MW Wind and 200 MW Solar generation capacity additions are envisaged in Kutch area alone. In Rajasthan about 5700 MW renewable generation capacity is envisaged through Wind & Solar. Out of above, in southern part of Rajasthan (Banswara/Pratapgarh) total about 800 MW Wind generation is envisaged near Chittorgarh. Further, about 1000 MW Wind/Solar generation potential is indicated around Bikaner in western Rajasthan.

42. Considering immense potential of renewable resources in Kutch/Banaskantha/Chittorgarh/Bikaner area, high capacity 765/400 kV substation at above location is proposed.

43. For dispersal of power, High capacity transmission corridor, as part of Inter-state transmission system (ISTS), connecting major renewable pockets is being proposed right from the Bhuj Pooling station in Gujarat (WR) to Moga in Punjab (NR) via Chittorgarh/Ajmer/Bikaner in Rajasthan (NR). Identified transmission system shall also be integrated with the grid so as to ensure optimal utilization of transmission system.

44. For onward dispersal of power beyond Ajmer/Bikaner, 765 kV High capacity transmission corridor is proposed towards Moga in Punjab, a major load centre in NR, as part of Green Energy Corridors-Part-D scheme. Moga is well connected to major hydro complexes in J&K/ Himachal Pradesh (HP) (3400 MW) and Uttarakhand (1400M W). In addition, more such hydro capacity (3300 MW) including pumped storage plants is under construction in above complexes, which shall help in addressing intermittency aspect of renewables. Moga is also inter-connected with High capacity HVDC system at Bhiwadi which shall provide flexibility in power transfer requirement to address variability of renewable generation. In this manner, this shall facilitate integration of Renewable with hydro complex, enabling supply side balancing through flexible hydropower resources as well as address intermittency issues of renewables.

3.2 Objective and Benefits of the Project

45. POWERGRID has undertaken and evolved the various elements of this transmission scheme keeping in view the envisaged renewable energy (RE) generation and to facilitate transfer of the RE power to load centres of Northern Region. In addition, they are likely to generate direct and indirect employment opportunities, promote industrial growth, and stimulate overall development of the area.

3.3 **Project Highlights**

	1 (1)					
a)	Project	•••	Green Energy Corridors – ISTS - Part-D			
b)	Location of the Project	:	Northern Region			
C)	Project Cost		Rs. 3973.92 Crores at February 2015 Price Level (including IDC of Rs. 231.74 Crores)			
d)	Commissioning schedule		Transmission System is proposed to be implemented within 36 months from the date of Investment Approval.			

Table 3.1Project Highlights

46. The above inter-state transmission scheme was discussed and agreed in 32nd Standing Committee Meeting (SCM) of Northern Region (NR) held on 31.08.13. The scheme has also been agreed by the constituents in the 29th meeting of northern regional power committee meeting held on 13.09.13.

47. The schematic of the proposed Transmission system is shown at **Figure 3.1**.

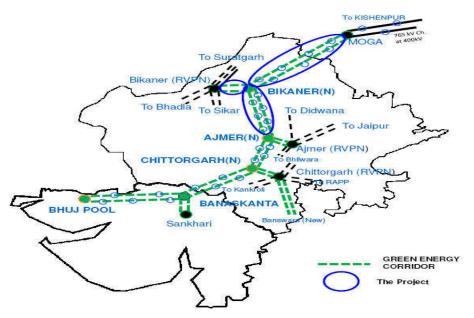


Figure 3.1: Schematic Diagram of the proposed Transmission System

3.4 Scope of Work

48. The complete scope of the transmission system to be implemented under the scheme is as follows:

Transmission Lines

• Ajmer (New) – Bikaner (New) 765 kV D/c – 262.613 km

• Bikaner (New) – Bikaner (RVPN) 400 kV D/c (Quad) – 25.803 km

Substation

- 765/400kV Bikaner Substation (New)
- 765/400kV Ajmer Substation Extn.
- 765/400kV Moga (PG) Substation Extn.
- 400kV Bikaner (RVPN) Substation Extn. *

* **NOTE**: Bay Extn work at this Substation to be carried out by RVPN on Deposit work basis for POWERGRID.

3.5 Location

49. The substations are located in the state of Rajasthan, and Punjab as shown in Figures 3.2-3.5 (listed in Table 3.2).

Table 3.2: Locational Maps of Subprojects

S.No.	Sub-Project	State	Figure
1	765/400kV Ajmer Substation Extn.	Rajasthan	Figure 3.2
2	400 kV Bikaner (RVPN) Substation Extn.	Rajasthan	Figure 3.3
3	765/400kV Bikaner Substation (New)	Rajasthan	Figure 3.4
4	765/400kV Moga (PG) Substation Extn.	Punjab	Figure 3.5

50. Table 3.3 indicates details of the proposed sub-project locations for sub-projects.

Table 3.3

Α	Name of Substation	Details (Latitude, Longitude)
A1	765/400kV Ajmer Substation Extn	26° 17' 21.84" N, 74° 27' 21.08" E
A2	400kV Bikaner (RVPN) Substation Extn.	28º 2' 40.68" N, 73º 26' 15.89" E
A3	765/400kV Bikaner Substation (New)	28° 15' 13.31" N, 73° 22' 1.64" E
A4	765/400kV Moga (PG) Substation Extn	30º46'57.51"N ,75º08'42.25" E



Figure 3.2: 765/400kV Ajmer Substation Extn



Figure 3.3: 400kV Bikaner (RVPN) Substation Extn

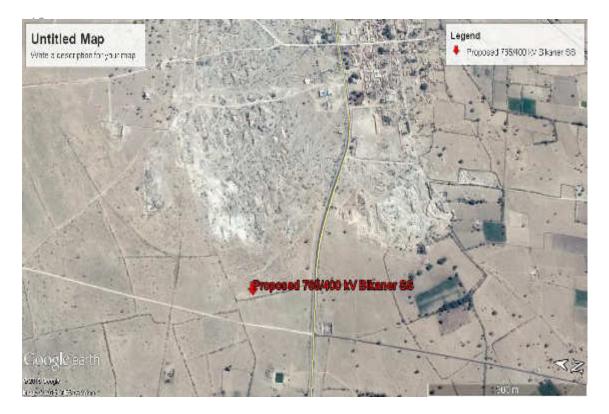


Figure 3.4: 765/400kV Bikaner Substation (New)



Figure 3.5: 765/400kV Moga (PG) Substation Extn

4.0 DESCRIPTION OF EXISTING ENVIRONMENT

51. The proposed ADB funding scope involves three transmission lines, i.e. Ajmer (New) – Bikaner (New) 765 kV D/c transmission line, Bikaner (New) – Moga (PG) 765 kV D/c transmission line and Bikaner (New) – Bikaner (RVPN) 400 kV D/c (Quad) line and new Substation at Bikaner and extensions at Moga and Ajmer. The details of districts of Rajasthan, Haryana and Punjab through which the lines shall pass is given below:

Name of Line	State	District
		Ajmer
Ajmer(New) – Bikaner(New)	Deiesthan	Nagaur
765 kV D/c line	Rajasthan	Churu
		Bikaner
Bikaner(New) – Bikaner(RVPN) 400 kV D/c (Quad) line	Rajasthan	Bikaner
	Rajasthan	Bikaner
	najasinan	Sri Ganganagar
	Haryana	Sirsa
Bikaner(New) – Moga (PG)		Muktsar
765 kV D/c		Bathinda
	Punjab	Faridkot
		Sangrur
		Moga

52. The 400kV Bikaner (RVPN) Substation Extn is an associated facility.

4.1 Rajasthan State

4.1.1 Ajmer

53. The district is located in the centre of the state between 25°38' and 26°58' North latitude and 73°54' and 75°22' East longitude, covering a geographical area of about 8481 sq. km. It is bounded on the north by Nagaur district, on the south by Bhilwara district, on the east by Jaipur and Tonk districts and on the west by Pali district.

Physiography

54. The district is triangular in shape. It is generally a plain interspersed with low hills, which runs in the north-westerly direction in the upper part of Ajmer sub division. Beawar sub-division is an irregular terrain lying in the south west of the district and comprises of two detached blocks. This track is generally hilly. The Kekri sub division forms the south-eastern portion of the district, and is a level plain. The Kishangarh sub-division which is eastern portion of the district is sandy except for a few isolated patches. Aravalli range which divides the plains of Marwar from the high table-land of Mewar passes through the district and the highest elevation is about 870 metres above mean sea level.

Climate

55. The district has a hot dry summer and cold bracing winter. The winter extends from December to February, while the summer season extends from March to June followed by

rainy season till mid of September. The temperature during the summer scales up to 45°C and goes down up to 2°C during winter. The normal annual rainfall is 527.3 mm.

Water Resources

56. There are five fivers which flow through the district viz. Banas, Khari, Sagarmati, Saraswati and Rupnagar. There are natural lakes viz. Pushkar and Budha Pushkar near Ajmer city. Among the important tanks in the district are foy sagar, phool sagar, bisala, ramsar, dilwar, jawaja etc.

Mineral Resources

57. Important minerals found in the district are mica, asbestos, vemiculite, soap stone, masonary stone and brickclay etc.

Soil

58. Soils of Ajmer district are reddish to yellowish red and yellowish brown color. These soils are sandy loam to sandy clay loam in texture and well drained. Fertility status of these soil is, low in Nitrogen, moderate in Phosphorus and Potassium. Cultivation of crops in the soil is very much restricted due to shallow nature of these soils and presence of stones on the surface.

Ecological Resources

59. The recorded forest area of the district is 282 sq.km. which is 3.33% of the district's geographical area.

Human and Economic Development

60. In 2011, Ajmer had population of 2,583,052 of which male and female were 1,324,085 and 1,258,967 respectively out of which 1,547,642 is rural and 1,035,410 is urban population.

Existing Industrial Status

61. In Ajmer district 8 medium scale Industries and 17663 small scale & cottage Industries were registered up to March, 2011. The total investment involved was Rs. 92,797.54 lakhs giving employment opportunities to about 87,420 persons. The main Industries of the district are based on textile, food products, leather and leather products, wood products, felspars and quartz grinding, marble, asbestos and cement.

4.1.2 Nagaur

62. Nagaur district is located between latitude 26°25' and 27°40' North and longitude 73°10' and 75°15' East. Due to its central situation in Rajasthan, it shares its borders in North with –Bikaner & Churu, in South with- Ajmer & Pali, in East with- Sikar & Jaipur & in West with- Jodhpur district.

Physiography

63. The district has a geographical area of 17,718 sq.km, representing 5.18% of the total area of Rajasthan and ranks sixth among the districts of the State. The Aravali range of hills passes in eastern and south eastern part of the district. The average elevation of the hills in district is barely 310 meters.

Climate

64. Nagaur has a dry climate with a hot summer. Sand storms are common in summer. The district's climate is marked by extreme dryness, large variations of temperature & highly irregular rainfall patterns. The mean daily maximum temperature in May is 40.4°C and the mean daily minimum temperature is 25.7°C. Night temperatures in June are much higher than in May with mean daily minimum temperature of 27.9°C. During the summer month the maximum temperature sometimes exceeds 48°C. The humidity is highest in August with mean daily relative humidity is 80%. The annual maximum potential evapotranspiration in the district is quite high and it is highest (255.1 mm) in the month of May and lowest (76.5 mm) in the month of December.

Water Resources

65. There is no river which originated from the district however; the river Luni which rises near Pushkar in Ajmer district draining western slopes of the Aravalli crosses the district in the southern part flowing for about 37 km in the western direction. It is an ephemeral river and carries runoff that is generated in the upper reaches. Channel deposits of Luni facilitate percolation during rainstorm, thereby feeding the neighbouring wells along its bank. Other nalas and streams are also ephemeral in nature which originate and die out in the district itself. There is salt lake (Sambhar Lake) at south west of Didwana having an area of 777 hectare The Nawa tehsil also shares a part of well-known Sambhar Lake in Jaipur district. There are eight (8) numbers of ponds in the district. Out of these 5 are in Degana and 3 in Parbatsar blocks.

Mineral Resources

66. Nagaur district is abound with variety of mineral resources, gypsum, Limestone and Marble are the most important mineral found in the district. Nagaur district is also an important salt producing area.

Soil

67. A big part of the district is covered by blown sand and sand dunes which form part of the great Thar district. Active dunes and sand shifting are main hazards to cultivation. Sand dunes are common in the north and western parts, where they arise over 30 meters and are aligned in a north west and south cast direction. Constant deterioration of soil and mining activity has resulted in soil erosion.

Ecological Resources

68. The recorded forest area of the district is 121 sq.km. which is 0.68% of the district's geographical area.

Human and Economic Development

69. In 2011, Nagaur had population of 3,307,743 of which male and female were 1,696,325 and 1,611,418 respectively out which 2,670,539 is rural and 637,204 is urban population.

Existing Industrial Status:

- 70. The Nagaur district has the following industries located:
 - Registered Large and Medium Industries: 3 Nos

- Registered Small Scale Industry (SSI) Units: 8162 Nos
- Investment in Small Scale Ind.: 14390.54 (Rs. In Lacs).
- Employment in Micro Small and Medium Enterprises (MSMEs): 40901 Nos
- .Employment in Large and Medium Industries: 581 Nos.

4.1.3 Churu

71. Churu is located in the desert area of Rajasthan. The district is located in the eastern Rajasthan between 27°24' to 29°00'North latitude and 73°40' to 75°41' East longitudes. It is bounded by Sri Ganganagar district in the North, by Sikar and Jhunjhunu and Hissar district of Haryana in the East, by Nagaur in the South and in the West by Bikaner. Churu, like an oasis, situated in the middle of the shifting golden sand dunes, opens the gate to the great desert of Thar. The north border is neighbour of Hanumangarh District, east by Haryana state, Jhunjhunu and Sikar districts to the southeast, Nagaur District to the south, and Bikaner District to the west. The total area of the district is 13,85,898 hectares. It is occupied nearly 4.92 percent of the area of the state and stands eight in respect of area amongst the district of Rajasthan. The district covers 6 Tehsils Churu, Ratangarh, Taranagar, Rajgarh, Sardarshahar, and Sujangarh. The major attractions of Churu district are its Havellies.

Physiography

72. District Churu is a part of the great Thar Desert. It is covered with a thick mantle of sand, is characterized by 6 to 30 meter longitudinal dunes treading north east to south west. The ground level in the district is about 400 meters above mean sea level the terrain in general is sloping from south to north. There are no big hill in the district expect some hillocks.

Climate

73. The climate of the district is dry desert with large variation in temperature. The minimum and maximum temperature recorded in the district varies from -2° C to 50°C. Relative humidity is generally below 30% except during the brief south east monsoon period when the same rises up to 60% in the district the rainy season usually lasts from July to mid-September and the normal usual rainfall is only 328 mm.

Water Resources

74. There are no perennial rivers or streams in the district. Wells and ponds are the principal sources of water supply.

Mineral Resources

75. A major part of the area of the district, being thickly covered with sand. Remains hidden from geological observations. But at some places rock exposures have been found both is eastern and western portions. The Delhi super Group of rock is represented by Ajabgarh group covering phylites. Slate and quartzite. The malani igneous suite is mainly represented by an effusive phase which comprises phylites and volcanic tuffs. The Marwar super group is represented by rocks of Jodhpur, Bilara and Nagaur group which include sandstone, shale, limestone, dolomite, anhydrite, gypsum and halite.

Soil

76. Table 4.2 gives the types of soils found in the district.

Major Soils	Area ('000 ha)	Percent (%) of total		
Deep Yellowish brown Sandy	1030	74.3		
Deep Light yellowish brown Loamy	165.1	11.9		
Deep Pale brown Sandy, Medium Light yellowish brown Loamy, Medium Light yellowish brown Sandy, Deep Pale brown Loamy		13.7		

Table 4.2: Type of Soils in Churu district

Ecological Resources

77. The recorded forest area of the district is 92 sq.km. which is 0.55 % of the district's geographical area.

Human and Economic Development

78. In 2011, Churu had population of 2,039,547 of which male and female were 1,051,446 and 988,101 respectively out of which 1,463,312 is rural and 576,235 is urban population.

Existing Industrial Status:

SNo	Head	Unit	Particulars	
1.	Registered Industrial Unit	No.	71677	
2.	Total Industrial Unit	No.	82760	
3.	Estimated Avg. No. Of Daily Worker Employed In MSES	No.	304776	
4.	No. of Industrial Area	No.	08	

Table 4.3

4.1.4 Bikaner

79. Bikaner district is located between 27°11' to 29°03' North latitude and 71°54' to 74°12' East longitude in the north western part of Rajasthan covering a geographical area of about 27,244 sq.km. It is bounded by Ganganagar district on the north partly by Jaisalmer and Pakistan on the west, Churu and Hanumangarh district on the east, north-east, Nagaur and Jodhpur districts on the south and south- east respectively.

Physiography

80. Administratively, Bikaner district is a part of Bikaner division. The district is further divided into four tehsils- (1) Bikaner, (2) Lunkaransar, (3) Kolayat and (4) Nokha. The above four tehsils are also the panchayat samities of the district. The major part of the district comprises desolate and dreary regions which forms a part of the great Indian desert of Thar. There are two natural division of district namely:- (i) Northern and Western desert and (ii) Southern and eastern semi desert. At many places one finds shifting sand dunes of varying heights ranging from 6 to 30 metre.

Climate

81. The district has a dry climate with large variation of temperatures and scanty rainfall. Hot wind blows in summer, sweeping away and creating new sand dunes. Winters are severe and sometimes touches freezing point. The average maximum temperature is 48°C and minimum up to 2°C and the mean temperature is 25°C. The normal annual rainfall in the district is 263.7 mm.

Water Resources

82. There are no hills, rivers or any stream of significance. Small ephemeral streams flow in the vicinity of Kolayat, Gajner and Gura. Natural inland depression which retains some water during the summer are located near Lunkaransar, Kolayat, Jamsar and Nal. Construction of wells in the western part has led to activation of the stable dune field to a large extent. The migrating sand is however threatening the canals and roads.

Mineral Resources

83. Almost entire district is devoid of rock outcrops except near Kolayat and at a few places in the south of Nokha and Dhulmera. The district is thus a vast sandy tract. All four tehsils except Kolayat, are covered with sand. Rocks locally known as 'Magra', are found in the parts of Kolayat tehsil. In the 'Magra' area various types of sand stone, clay and limestone are found at various depths. Fuller earth (Multani mitti), lignite, gypsum, while clay, yellow ochre and grit are important economic minerals. Gypsum bed upto 30 metre thick and of the best quality available in India is found in Jamser village in Bikaner tehsil.

Soil

84. Duny areas are light pale brown to brown, very deep, fine sand to loamy fine sand and devoid of any pedogenic manifestation except weak segregation of alkaline earth carbonates. In associated plains and interdunal areas occur light yellowish brown to brown, loamy fine sand, very weakly blocky, non-calcareous sub soil followed by a weak to moderately developed calcic/cambic horizon and are classified accordingly as calcids/cambids.

Ecological Resources

85. The recorded forest area of the district is 210 sq.km. which is 0.77 % of the district's geographical area. The vegetation of Bikaner district falls under the broad natural division of the tropical forest but due to extremely low rainfall and extremes of temperature, there is high evaporation and loss of moisture converting the district into a typical arid tract. However, where the moisture accumulates to some extent during rains, a few scattered stunted trees are found.

Human and Economic Development

86. In 2011, Bikaner had population of 2,363,937 of which male and female were 1,240,801 and 1,123,136 respectively out which 1,563,553 is rural and 800,384 is urban population.

Existing Industrial Status:

- 87. The Bikaner district has the following industries located:
 - Registered Industrial unit: 12396 nos.
 - Registered Large/medium scale units: 6 nos.
 - Estimated Avg. No. of Daily Worker Employed in MSME's: 50292 Nos.
 - Employment In Large and Medium Industries: 14 Nos
 - Turnover of Small Scale Ind.: 18167 Lakhs
 Turnover of Medium & Large Scale Industries: 12379 Lakhs

4.1.5 Sri Ganganagar

88. The district is the northern most district of the state of Rajasthan and forms a part of Indo-Gangetic plain. It is bordering Pakistan on the west and state of Punjab on the north. District Bikaner is on the south and newly formed Hanumangarh district is on the east. It is located between 28°40' to 30°06' north latitude and 72°39' to 74°21' east longitude. The district commands a very strategic geographical location having a total area of 1092878 sq. ha., which roughly works out to 3.73% of the total area of the state.

Physiography

89. Although Ganganagar District lies in the great Thar desert, irrigation via the Ganga canal and Indira Gandhi Nahar Project (IGNP) canal has changed the flora and fauna. The district can be classified into five geographical regions:

- 1. The region irrigated by the Gang canal and the Bhakhra canal tributaries
- 2. Area irrigated by the Suratgarh branch of the IGNP canal
- 3. Area irrigated by Anoopgarh branch of IGNP canal
- 4. The Naali belt
- 5. The 'Uncha Tibba' (high sandy dunes) area of Suratgarh tehsil

Climate

90. The climate of Sri Ganganagar varies to extreme limits. Summer temperature reaches 50° C and winter temperature dips just around 0°C. The average annual rainfall is only 200 mm. The maximum temperature in summer is 48.4°C and the minimum temperature in winter is 0.6°C. As a result there are scorching heat waves in summer and biting cold waves in winter in the whole district.

Water Resources

91. The Ghaggar river is the only major river of the district. It is a seasonal river, which flows in the rainy season. It enters the district near Suratgarh and then flows in areas of Jaitsar, Vijaynagar, Anoopgarh and then crosses the Indo-Pakistani border.

Mineral Resources

92. Major Minerals found in the district are Gypsum and Bricks Earth. Calmyshora is also found in minor quantities.

Soil

93. Table 4.4 gives the types of soils found in the district.

rabio in rippo or cono in danganagar alotriot				
Major Soils	Area ('000 ha)	Percent (%) of total		
Medium, Light yellowish brown, Loamy	3.46	0.38		
Deep, Light yellowish brown, Loamy	875.77	96.07		
Deep, Light yellowish brown, Clayey	0.55	0.06		
Deep, Yellowish brown, Sandy	31.81	3.49		

Table 4.4: Type of Soils in Ganganagar district

Source: http://agricoop.nic.in/

Ecological Resources

94. The recorded forest area of the district is 189 sq.km. which is 0.92 % of the district's geographical area.

Human and Economic Development

95. In 2011, Ganganagar had population of 1,969,168 of which male and female were 1,043,340 and 925,828 respectively out of which 1,433,736 is rural and 535,432 is urban population.

Existing Industrial Status:

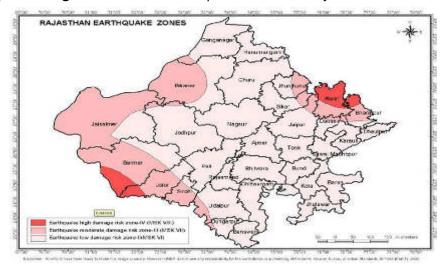
96. Table 4.5 gives the types of industry in the Ganganagar district.

Table 4.5: Types of industries					
SNo	Head	Unit	Particulars		
1.	Registered Industrial Unit	No.	1620		
2.	Total Industrial Unit	No.	4171		
3.	Registered Medium & Large Unit	No.	07		
4.	Estimated Avg. No. Of Daily Worker Employed In MSME Industries	No.	24384		
5.	Employment In Large And Medium Industries	No.	2609		
6.	No. of Industrial Area	No.	14		

Source: Ministry of MSME, Govt. of India

4.1.6 Seismology in Rajasthan

97. Western parts of the districts of Barmer and Sirohi as well as northern sections of Alwar district lie in Zone IV, where the maximum intensity could reach VIII (MSK). The remaining areas of Barmer and Sirohi districts, as well as the districts of Bikaner, Jaisalmer and Sirohi lie in Zone III. The north-eastern districts of Jhunjhunu, Sikar, Bharatpur and the rest of Alwar also lie in Zone III. The maximum intensity expected in these areas would be around Medvedev-Sponheuer-Karnik (MSK) VII. The rest of the state, including the capital, Jaipur, lie in Zone II, where the maximum intensity expected would be around MSK VI. It must be noted that Bureau of Indian Standards (BIS) estimates the hazard on previously known earthquakes. **Figure 4.1 s**hows earthquake zones of Rajasthan.



Source: http://www.rajrelief.nic.in Figure 4.1: Earthquake Zones of Rajasthan

4.1.7 Protected areas in Rajasthan

98. Figure 4.2 shows the location of National Parks and the wildlife sanctuaries in Rajasthan state.

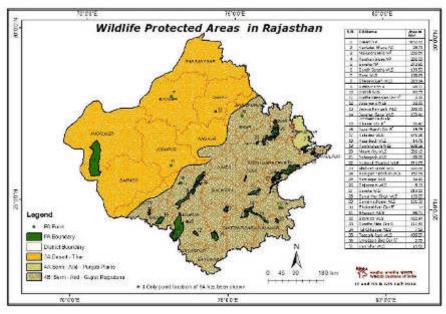


Figure 4.2: Wildlife Protected Areas in Rajasthan State

99. Rajasthan has 5 National Parks and 25 Wildlife Sanctuaries covering 9,326 sq.km. which constitutes 2.70% of the state's geographical area. Rajasthan has two Tiger Reserves, namely, Ranthambhore and Sariska. Keoladeo, Ghana National Park, Bharatpur is of international importance for its rich avifauna and migratory birds. It is one of the heritage sites of the world and also a Ramsar site. Sambhar Lake has also been designated under Ramsar Convention. None of the proposed sub-projects are located inside or near or passing through the designated core and/or buffer zones of national parks, sanctuaries, biosphere reserves, and reserved forests.

4.1.8 Forest Cover

100. The recorded forest area of the state is 32,639 sq.km. which is 9.54% of the state's geographical area. Reserved Forests constitute 38.16%, Protected Forests 53.36% and Unclassed Forests 8.48% area. Forest map of Rajasthan is enclosed as Fig 4.3. The following two types of forest are found in Rajasthan

- Tropical Dry Deciduous
- Tropical Thorn forests

101. Forests are mostly confined in eastern and southern parts of the state. The western part of the state is devoid of forests because of prevailing hot arid conditions.

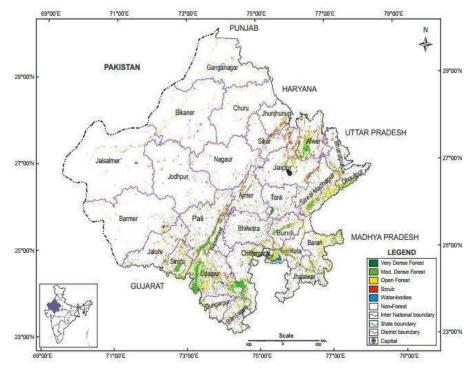


Figure 4.3: Forest Area of Rajasthan Source: India State of Forest Report 2013

102. These transmission lines will have minimum impact on forest cover as areas through which lines are proposed to pass has forest cover ranging from 0.55% to 3.33% of the total geographical area only. Details of forest cover of these districts are given in Table 4.6.

	2013 Assessment (sq.km.)					
District	Geographic area (GA), km ²	Very dense forest	Moderately dense forest	Open forest	Total	% of G.A
Ajmer(New) – Bikaner(New) 765 kV D/c, Bikaner(New) – Bikaner(RVPN) 400 kV D/c (Quad)						
Ajmer	8,481	0	34	248	282	3.33
Nagaur	17,178	0	11	110	121	0.68
Churu	16,830	0	5	87	92	0.55
Bikaner	27,244	0	27	183	210	0.77
Bikaner S/S- Moga 765 kV D/C transmission line						
Bikaner	27,244	0	27	183	210	0.77
Ganganagar	20,634	0	29	160	189	0.92

 Table 4.6:
 Forest cover in districts within the project area

Source: Forest Survey Report 2013

4.2 Haryana State

4.2.1 Sirsa district

103. Sirsa, the north western most district of Haryana State with a total geographical area of 4270 sq.kms is located between 29°13': 29°59' north latitudes and 74°30':75°7' east longitudes. It is surrounded by Muktsar, Bathinda & Mansa districts of Punjab in the north, Ganga Nagar & Hanumangarh districts of Rajasthan in West and South, Fatehabad and Hisar districts of Haryana in north east and south east respectively.

Physiography

104. Physiographically, the district is characterised by three distinct features i.e. upland

plain, Alluvial bed (flood plain) of river Ghaggar and Sand dune clusters. The area as a whole is almost flat with a gentle slope towards south west direction.

Climate

105. The climate of Sirsa district can be classified as tropical desert, arid and hot which is mainly dry with very hot summer and cold winter except during monsoon season when moist air of oceanic origin penetrates into the district. There are four seasons in a year. The hot weather season starts from mid-March to last week of the June followed by the south- west monsoon which lasts upto September. The transition period from September to October forms the post-monsoon season. The winter season starts late in November and remains upto first week of March.

Water Resources

106. The district is mainly drained by the river Ghaggar and some artificial drains.

Mineral Resources

107. No minerals are available in Sirsa District

Soil

108. The district has two types of soils viz Sierozem and Desert soils. The sierozem soils are found in major parts of the district and desert soils are comparatively found in smaller part of the district especially in southern part of the district.

Ecological Resources

109. The recorded forest area of the district is 55 sq.km. which is 1.29 % of the district's geographical area.

Human and Economic Development

110. In 2011, Sirsa had population of 1,295,189 of which male and female were 682,582 and 612,607 respectively out of which 975,941 is rural and 319,248 is urban population.

Existing Industrial Status:

111. The Sirsa district has the following industries located:

- i) Registered Medium & Large Unit: 3
- ii) No. of Industrial areas: 6
- iii) Turnover of Medium and large Scale Industries (In lacs): Rs. 5100 lacs

iv) No. of employment generated from Large and medium sector: 127 Nos Source: MSME

4.2.2 Seismology in Haryana

112. The Haryana falls in the seismic zone IV, III, & II and therefore, the region is vulnerable to earthquakes. Although, in recent past, no major earthquakes have occurred in Haryana, yet tremors have been felt whenever there is an earthquake in the Himalayan foothills.

113. Figure 4.4 gives the earthquake zone of the state. Sirsa district falls under the Zone II of earthquakes zoning.

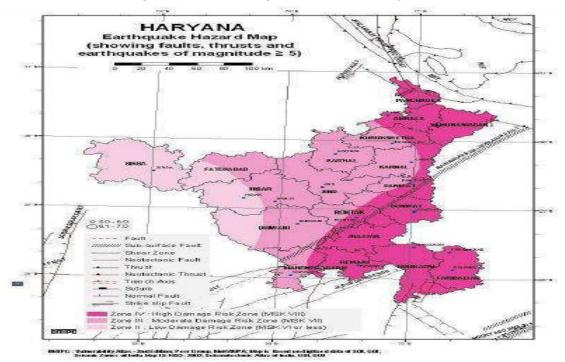


Figure 4.4: Earthquake Zones of Haryana

4.2.3 Protected areas in Haryana

114. Figure 4.5 shows the location of National Parks and the wildlife sanctuaries in Haryana state.

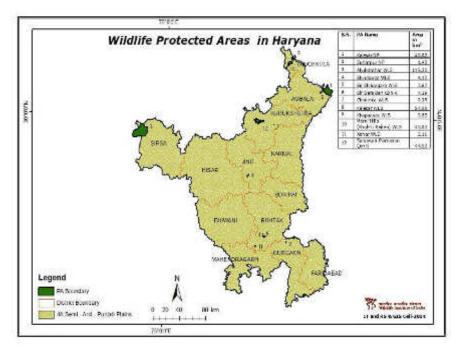


Figure 4.5: Wildlife Protected Areas in Haryana State

115. An area of 303.92 sq.km. is being managed as protected area under two National Parks (i.e. Kalesar National Park and Sultanpur National Park) and 8 Wildlife Sanctuaries.

This constitutes 0.69% of the state's geographical area. None of the proposed sub-projects are located inside or near or passing through the designated core and/or buffer zones of national parks, sanctuaries, biosphere reserves, and reserved forests.

4.2.4 Forest Cover

116. The recorded forest area of the State is 1,599 sq. km. which is only 3.53% of geographical area. Reserved Forests constitute 15.97%, Protected Forest 74.28%, and Unclassed Forest 9.75% of the total forest area. Most of the roadside plantations in the State have been notified as Protected Forests. The forest cover in the State is 1,586 sq. km. which is 3.61% of the State's geographical area. In terms of forest canopy density classes, the State has 27 sq.km very dense forest, 453 sq. km moderately dense forest and 1,106 sq. km open forest. Forest map of Haryana is enclosed as Fig-4.6.

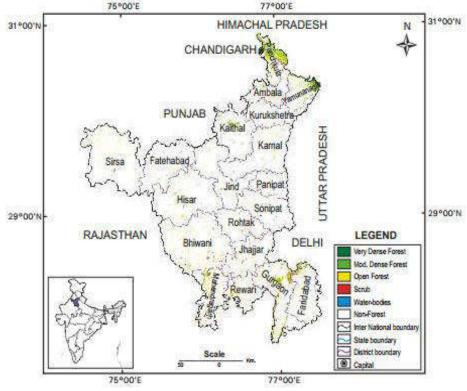


Figure 4.6: Forest Area of Haryana Source: India State of Forest Report 2013

117. These transmission lines will have minimum impact on forest cover as areas through which lines are proposed to pass has forest cover of about 1.29% of the total geographical area only. Details of forest cover of these districts are given in Table 4.7.

I able ·				project are	a			
			2013 Assessm	ient (km²)				
District	Geographic area (GA), km ²	Very dense forest	Moderately dense forest	Open forest	Total	% of G.A		
Bikaner(New) – Moga (PG) 765 kV D/c								
Sirsa	4,277	0	3	52	55	1.29		

 Table 4.7:
 Forest cover in district within the project area

Source: Forest Survey Report 2013

4.3 Punjab State

4.3.1 Muktsar

118. The District lies between $30^{\circ}69$ ' and $29^{\circ}87$ ' North latitude and $74^{\circ}21$ ' and $74^{\circ}86$ ' East Longitude.

Physiography

119. The Muktsar district is located on the Punjab plain which in a macro regional context forms a part of great satluj Ganga plain. It is a low lying flat area. The flatness of the topography is indicated by the fact that only one contour line is passing through the district. This contour line runs from southeast towards north-west and near passes through the east of Muktsar town. It divides the district into two halves. In one half it is below 200 m. the surface of the district is depositional plain which was formed by alluviation by the rivers in the remote past.

Climate

120. The climate of the district is sub- tropical steppe, semi-arid and hot which is mainly dry except in rainy months and characterized by intensely hot summer and cold winter.

Water Resources

121. Physiographically the area has no river and is covered extensively by the canal network of Sirhind feeder canal to meet the irrigation and drinking water needs of the people. The district form part of Satlej sub basin and main Indus basin.

Mineral Resources

122. Saltpetre is a general trade name for all nitrates of sodium, potassium and calcium and finds use in a number of ways in explosives, fireworks, matches, fertilizers and metallurgical and chemical processes. Saltpetre occurs as thin, slightly yellowish to whitish, brittle encrustations on the surface in the form of natural efforescene. In Muktsar District the economic exploitation of saltpeter is being carried out at all the areas in the district.

Soil

123. The soils in the district have largely developed on alluvium the material laid by rivers under the dominant influence of climate followed by topography and time. It has two types of soil viz the sierozem soils and desert soil.

Ecological Resources

124. The recorded forest area of the district is 21 sq.km. which is 0.81 % of the district's geographical area.

Human and Economic Development

125. In 2011, Muktsar had population of 901,896 of which male and female were 475,622 and 426,274 respectively out of which 649,705 is rural and 252,191 is urban population.

Existing Industrial Status:

Table 4.8

Sr	Head	Unit	Particulars
No			
1.	Registered Industrial Unit	No.	3345
2.	Total Industrial Unit	No.	3345
3.	Registered Medium & Large Unit	No.	04
4.	Employment In Small Scale Industries	No.	18298
5.	Employment In Large And Medium Industries	No.	1390
6.	No. Of Industrial Area	No.	2
7.	Turnover of Small Scale Ind.	In Lakh	52961.00
8.	Turnover of Medium & Large Scale Industries	In Lakh	52961.00

4.3.2 Bhatinda

126. The District lies between 29°33' & 30°36' North latitude and 74°38' & 75°46' East longitude.

Physiography

127. The district is situated within the Satluj-Ganga plain. The whole of the district is a lowlying flat area. The only contour line running across the area is of 220 metres The presence of only one counter indicates the flattish nature of the surface. The slope of the area is from north-east to south-west as indicated by the direction of the flow of canals and spot heights. The highest point in the area is Ratta Khera (Hisar District, Haryana) in north-eastern part with a height of 205 metres. The lowest point is at a height (Talwandi Sabo Tahsil). The elevation of the plain thus has a range of about 25 metres.

Climate

128. The climate of Bathinda district can be classified as tropical steppe, semi-arid and hot which is mainly dry except in rainy months and characterised by intensely hot summer and cold winter. During three months of monsoon season from July to September the moist air of oceanic origin penetrate into the district and causes high humidity, cloudiness and good monsoon rainfall. The period from October to November constitutes post monsoon season. The cold weather season prevails from December to February followed by the hot weather season or Pre-monsoon season which ends upto the last week of June.

Water Resources

129. The district has a good network of canals for irrigation and domestic purposes. The main canals in the area which feed the various distributaries and minor canals are the Bathinda branch and Kotla branch canal originated from Sirhind canal.

Mineral Resources

130. Kankar, popularly known as Rore in the area occurs mainly in two different forms – (a) hard and compact sheet (hard pan deposit) and (b) nodular variety. Alkaline soil occurs in patches in the entire area of about 1.6 sq km around Bareta, Kishangarh, Sangrehri, Juglan, Khiwa Khurd, Hiron Kalan, Khiwa Kalan, Dhaipai, Bhikhi and Bhalowan (all in Mansa Tahsil). A rough estimate indicates about 13,600 tonnes of alkaline soils in these areas.

Soil

131. The district has two types of soils, the arid brown soils and siezoram soils. The arid brown soils are calcareous in nature; these soils are imperfectly to moderately drained. Salinity and alkalinity are the principal problems of this soil. In siezoram soils the accumulation of calcium carbonate is in amorphous or concretionary form (kankar). Presence of high amount of calcium carbonate and poor fertility is the main problem of this soil. The arid brown soils are found in mostly eastern parts of the district and siezoram soils are found in the western part of the district.

Ecological Resources

132. The recorded forest area of the district is 47 sq.km. which is 1.4 % of the district's geographical area.

Human and Economic Development

133. In 2011, Bathinda had population of 1,388,525 of which male and female were 743,197 and 645,328 respectively out of which 889,308 is rural and 499,217 is urban population.

Existing Industrial Status:

134. The Bhatinda district has the following industries located (shown in Table 4.9): **Table 4.9: Types of Industries**

SNo	Head	Unit	Particulars
1.	Registered Industrial Unit	No.	4261
2.	Registered Medium & Large Unit	No.	12
3.	Worker Employed In Small Scale Industries	No.	22744
4.	Employment In Large And Medium Industries	No.	6865
5.	No. Of Industrial Area	No.	4
6.	Turnover Of Small Scale Ind.	In Cr.	1202.57
7.	Turnover Of Medium & Large Scale Industries	In Cr.	1529.27
-			

Source: MSME

4.3.3 Faridkot

135. Faridkot district falls in the Firozpur division. It is situated between $29^{\circ}54'$ to $30^{\circ}54'$ north latitude and $74^{\circ}15'$ to $75^{\circ}25'$ east longitude. It lies in south west of the State and is surrounded by Firozpur District in the North West, Moga district in the north east and Bathinda district on the South East and Muktsar Sahib on the South West.

136. Faridkot, the headquarters of the district administration, lies on the Firozpur-Bathinda- Delhi railway Line. It is also connected by road with Chandigarh (218 km), Firozpur (32 km), Muktsar (45 km) and Bathinda (65 km). Most of the towns of the district have railway stations.

Physiography

137. The Faridkot district is located on the Punjab plain which in a macro regional context forms a part of great Satluj Ganga plain. It is a low lying flat area. The flatness of the topography is indicated by the fact that only one contour line is passing through the district. This contour line runs from southeast through Ablu village towards north-west and near the

east of Muktsar town-it runs northward and reaches the boundary of the district near Kabulwala village. It divides the district into almost two halves. In the eastern half it is below 200 m, the surface of the district is depositional plain which was formed by alleviation by the rivers in the remote past.

Climate

138. The climate of the district is classified as sub-tropical steppee, semi-arid and hot which is mainly dry except in rainy months and characterised by intensely hot summer and cold winter. During three months of monsoon season from July to September the moist air of oceanic origin penetrate into the district and causes high humidity, cloudiness and monsoon rainfall. The period from October to November constitutes post monsoon season. The cold weather season prevails from December to February followed by the hot weather season or Pre-monsoon season which ends upto the last week of June.

Water Resources

139. Major source of irrigation is canal where water from Sirhind canal is utilized for irrigation. Important distributaries are are Abohar Branch, Dhoolkot distributary system, Mari distributary system, Faridkot distributary, Kotkapura distributary, Jaitu distributary, Rupana and Doda distributary system. The total length of above distributaries which serve in Faridkot district is 228.44 k.m. out of which 206.49 k.m. are lined and 21.85 km are unlined.

Mineral Resources

140. Salpetre is a general trade mane for all nitrates of sodium, potassium and calcium and finds use in a number of ways in explosives, fireworks, matches, fertilizers and metallurgical and chemical processes. Saltpetre occurs as thin, slightly yellowish to whitish, brittle encrustations on the surface in the form of natural efflorescence. Of all the areas in the district, the village janer, which is 13 km from Moga is famous for its saltpeter production, which is refined at Moga.

Soil

141. The texture soil is sandy loam to loam. This area is known for the best staple of cotton. Most of the area is covered under sandy soil followed by clayey soil except some patches where there is appreciable thickness of top clay layer varying from 6.7 to 16.7m.

Ecological Resources

142. The recorded forest area of the district is 22 sq.km. which is 1.51 % of the district's geographical area.

Human and Economic Development

143. In 2011, Faridkot had population of 617,508 of which male and female were 326,671 and 290,837 respectively out of which 400,457 is rural and 217,051 is urban population.

Existing Industrial Status:

SNo.	Head	Unit	Particulars
1.	Registered Micro & Small Unit	No.	2203
2.	Employment in MSE Sector	No.	14016
3.	Turnover of MSE Sector	Rs.	33953.40

Table 4.10

		Crore	
--	--	-------	--

4.3.4 Sangrur

144. Sangrur District falls in the southern part of the Punjab State and is bounded by latitudes 29°44'45"N and longitude 75°14'45"E.

Physiography

145. Sangrur District is endowed with a nearly level surface. The occurrence of sand dune feature in some parts only breaks the monotony of the landscape. In general, the district forms a part of the Punjab Plain. The surface of this plain has been formed by the depositional work of major streams traversing through the region. Very largely, its topography is that of an alluvial plain, marked by flatness featurelessness. Soil is rich in nutrients and suitable for crops like wheat, paddy, potato and vegetables.

Climate

146. The climate of the district is characterized by the dryness of the air an intensely hot summer and cold winter. The year may be divided into four seasons. The cold season starts by late November and extends to the middle of March. It is followed by hot season which continues to the end of June when the south west monsoon arrives over the district. The post monsoon season period is from October to December.

Water Resources

147. There is no well-defined material drainage system in the area but for the southern part of the district, which is drained by the Ghaggar river. This river causes floods when heavy rainfall occurs in the catchment area. Three main canals pass through the area-Ghaggar branch in south western part, Kotla branch in the central part and the Bathinda branch in the northern part. All these canals run in the south westerly or westerly direction. The entire canal belongs to Sirhind canal system of Bhakhra main canal.

Mineral Resources

148. A reserve of about 4.4 million tonnes of kankar has been estimated around Nadampur, Matran, Nandgarh and Balad Khurd (All in Tahsil Sangrur). The district is reported to have about 70,310 hectares of kallar affected land during the year 1973-74. Extraction of sodium salts from kallar form this district alone is likely to give substantial revenue return and in addition it ma reclaim the land without initial expenditure in effective chemical treatment. As a result, 6687 hectares of kallar affected land have been reclaimed by 1982-83.

Soil

149. Soils of the district are loamy sand and sandy loam kaller land is also spotted at a few places. The spoil is sandy/brown blown sand clay the boarder of Faridkot, Moga district.

Ecological Resources

150. The recorded forest area of the district is 32 sq.km. which is 0.63 % of the district's geographical area.

Human and Economic Development

151. In 2011, Sangrur had population of 1,655,169 of which male and female were 878,029 and 777,140 respectively out of which 1,139,204 is rural and 515,965 is urban population.

Existing Industrial Status:

Table 4.11	

Sr No	Head	Unit	Particulars
1.	Registered Industrial Unit	No.	10695
2.	Registered Medium & Large Unit	No.	23
3.	Worker Employed In Small Scale Industries	No.	53259
4.	Employment In Large And Medium Industries	No.	10325
5.	No. Of Industrial Area	No.	3
6.	Turnover Of Small Scale Ind.	In Lac.	224491.96
7.	Turnover Of Medium & Large Scale	In Lac.	381809.96
	Industries		Lac.

Source: DIC, Malerkotla

4.3.5 Moga

152. Moga District falls under the jurisdiction of Ferozpur division. Its boundaries touch the boundaries of Jalandhar district in north, Ludhiana district in East, Sangrur in South and Faridkot & Ferozpur in West. It stretches between longitude 75°08'east and latitude 30°48' N North. It spreads over an area on 2230 km which comes to 4.42 % of the Punjab State. The average annual rainfall of district was 234.5 mm.

Physiography

153. The Moga district is located on the Punjab plain which in a macro regional context forms a part of great satluj Ganga plain. It is a low lying flat area. The flatness of the topography is indicated by the fact that only one contour line is passing through the district. The surface of the district is depositional plain which was formed by alluviation by the rivers in the remote past. The elevation ranges from minimum from minimum of 190 m in southwest at village Shamkot to maximum of 227 m in the northeast. The general slope of the district is from northeast to southwest as indicated by spot heights.

Climate

154. The climate of the district can be classified as tropical and dry sub humid. The normal annual rainfall is about 498 mm which is spread over 24 rainy days. 78% of rainfall occurs during south-west monsoon.

Water Resources

155. The Sutlej is an important perennial river, which forms major drainage of the area and runs parallel to the Northern border of the district.

Mineral Resources

156. The area forms a part of Indo-Gangetic alluvium. It is practically flat except for occurrence of small scattered sand-dunes. The geological formations identified in the area

are: sandy clay with saltpetre encrustations at places, clay with sporadic sandy nodules, coarse sand, a water-bearing sand horizon and impervious clay. The formations which have been encountered from a bore-hole drilled for oil are the middle and upper Shiwaliks (between 195 & 700 metres).

Soil

157. There are two types of soils viz Sierozem and Desert soils in Moga District. The sierozem soils are found in major parts of the district and desert soils are comparatively found in a relatively smaller area towards western part of the district.

Ecological Resources

158. The recorded forest area of the district is 11 sq.km. which is 1.65 % of the district's geographical area.

Human and Economic Development

159. In 2011, Moga had population of 995,746 of which male and female were 525,920 and 469,826 respectively out of which 768,500 is rural and 227,246 us urban population.

Existing Industrial Status:

160. The Moga district has the following industries located (shown in Table 4.12):

		u3thC3	
SNo.	Head	Unit	Particulars
1.	Registered Micro & Small Unit	No.	2850
2.	Registered Medium & Large Unit	No.	05
3.	Employment in MSE Sector	No.	21218
4.	Employment in Large and Medium Industries	No.	1699
5.	No. of Industrial Areas	No.	01
6.	Turnover of MSE Sector	Rs. Lakh	69663.16
7.	Turnover of Large & Medium Sector	Rs. Lakh	155410.00

 Table 4.12:
 Types of Industries

Source: MSME

4.3.6 Seismology in Punjab

161. The Punjab falls in the seismic zone IV, III, & II and therefore, the region is vulnerable to earthquakes. Although, in recent past, no major earthquakes have occurred in Punjab, yet tremors have been felt whenever there is an earthquake in the Himalayan foot-hills.

162. Figure 4.7 gives the earthquake zone of the state. Bhatinda and Moga districts falls under the Zone II of earthquakes zoning.

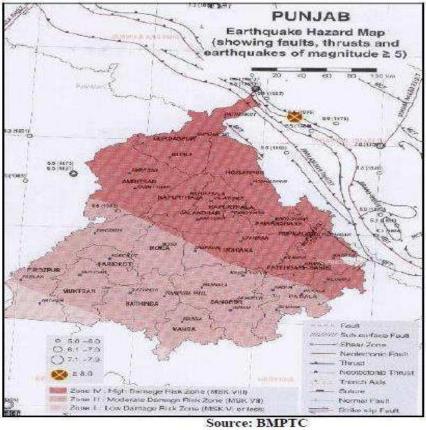
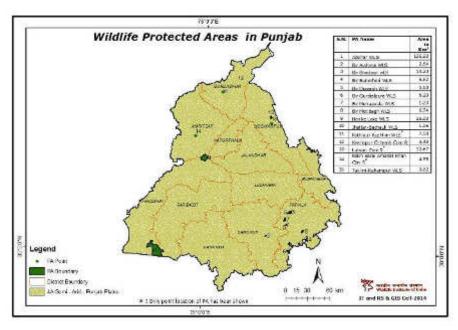
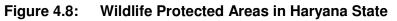


Figure 4.7: Earthquake Zones of Punjab

4.3.7 Protected areas in Punjab

163. Figure 4.8 shows the location of National Parks and the wildlife sanctuaries in Punjab state.





164. Punjab has total of 12 Wildlife Sanctuaries and two Conservation Reserves spread

over an area of 340 sq. km., constituting 0.68% of the geographical area. The natural and manmade wetlands constitute about 0.31% of the State's geographical area. The State has three internationally recognized wetlands at Harike, Kanjli and Ropar which have been declared as Ramsar Sites. None of the proposed sub-projects are located inside or near or passing through the designated core and/or buffer zones of national parks, sanctuaries, biosphere reserves, and reserved forests.

4.3.8 Forest Cover

165. The recorded forest area of the State is 3,084 sq. km. which is only 6.12% of State's geographical area. Reserved Forests constitute 1.42%, Protected Forests 36.86% and the Un-classed Forests 61.70% of the total forest area. The forest cover in the State is 1,772 sq. km., which is 3.51% of the State's geographical area. In case of forest canopy density classes, the State has 736 sq. km. moderately dense forest and 1036 sq. km. open forest. Forest map of Punjab is enclosed as Fig 4.9.

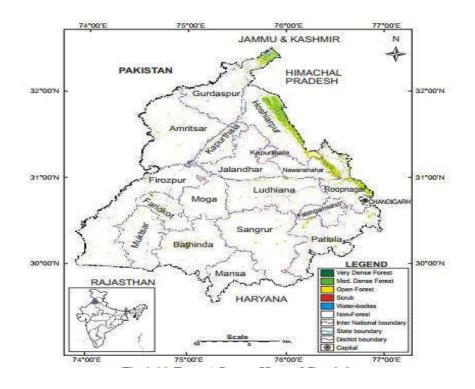


Figure 4.9: Forest Area of Punjab Source: India State of Forest Report 2013

166. These transmission lines will have minimum impact on forest cover as areas through which lines are proposed to pass has forest cover ranging from 0.64% to 1.51% of the total geographical area only. Details of forest cover of these districts are given in Table 4.13.

		2	2013 Assessm	ent (km ²)		
District	Geographic area (GA), km ²	Very dense forest	Moderately dense forest	Open forest	Total	% of G.A
Bikaner S/S- Moga 765 kV S/S D/C transmission line						
Bhatinda	3,353	0	13	34	47	1.40

 Table 4.13:
 Forest cover in district within the project area

Moga	1,689	0	0	11	11	0.65
Sangrur	5,108	0	6	26	32	0.64
Muktsar	2,593	0	7	14	21	0.81
Faridkot	1,458	0	4	18	22	1.51

Source: Forest Survey Report 2013

5.0 ANTICIPATED ENVIRONMENTAL IMPACTS AND MITIGATION MEASURES

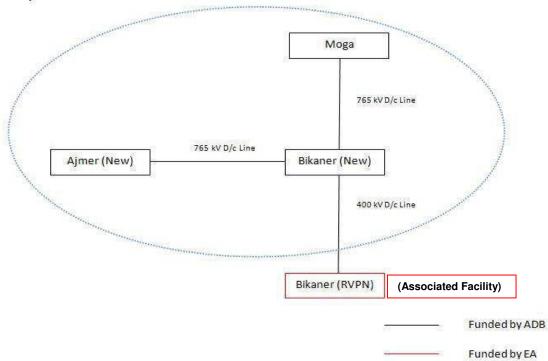
5.1 Project's Area of Influence

167. The project's area of influence covers the project sites and the associated facilities. Direct impacts result from the components as follows:

- Ajmer(New) Bikaner(New) 765 kV D/c 262.613 km
- Bikaner(New) Moga(PG) 765 kV D/c 366.226 km
- Bikaner(New) Bikaner(RVPN) 400 kV D/c (Quad) 25.803 km

168. Associated facilities, as defined by ADB's SPS 2009 (Appendix 1, para. 6, p.31), "are not funded as part of the project (funding may be provided separately by the borrower/client or by third parties), and whose viability and existence depend exclusively on the project and whose goods or service are essential for successful operation of the project..."

169. Within this context, the existing 400 kV Bikaner substation of RVPNL is an associated facility.



170. Figure **5.1** presents the project's area of influence.

Figure 5.1 Project's area of influence

5.2 Impacts and mitigation measures due to location and design

171. Environmental impacts of transmission line projects are mostly localized to the rightof-way (RoW) and can be minimized by careful route selection. To get the latest information and further optimization of route selection, modern survey techniques/tools like GIS, GPS, and aerial photography are also applied. The availability of various details, constraints like topographical and geotechnical details, forest and environmental details, etc. help in planning the effective mitigation measures including engineering variations depending upon the situation of the sites. All possible measures have been taken during the finalization of route alignment for the proposed transmission systems. However, due to the peculiarity in terrain and demography of the area, some residual environmental impacts occur as described below:

172. Distance from various receptors such as schools, hospitals, community centers, houses, national highway, temples etc. is give in Table 5.1 below:

			Oximate dis				-	
No.	Name of Substation	Distance from houses, other facilities	Distance from project site to schools	Distance from project site to Temple etc.	Distance from project site to Community market	Distance from National Highway or major road or railways	Distance from Health Facilities	Type/Use of Land in area
		1	2	3	4	5	6	7
1	765/400kV Bikaner Substation (New)	500 meters	2 km (Govt. Middle school) and Govt and private schools at 32 km Bikaner	200 meters (Mosque)	Khara industrial Area (12 km)	3 km from NH-15	32 km Bikaner (Primary Health Centre within 5 km)	Government land
2	765/400kV Ajmer Substation Extn	1 km (village house)	2 km (Approx. Govt. School (Village)	2 km Approx.	40 km	5 km	2 km (village Govt. health centre)	POWERGID/ Government land
3	765/400kV Moga (PG) Substation Extn	10 mts Adjacent to the Substatio n Boundari es	1 km from Cambridge International School, Moga	02 km from Gurudwara , Village Tarewala, Distt Moga	4 km Moga city market	6 km from NH-95, 08 km from Moga Railway station	5 km	POWERGRID land

(i) Land value depreciation

173. Based on experience, land prices are generally expected to rise in the areas receiving power. However, the proposed transmission lines generally pass through uninhabited area, agriculture fields where the land use is not expected to change in foreseeable future. Therefore, the value of land will not be adversely affected to a significant degree.

(ii) Historical/cultural monuments/value

174. POWERGRID's policy of route selection is to avoid all historical and cultural monuments. As per the preliminary assessment carried out during finalization of route alignment in consultation with State revenue authorities and Archaeological Survey of India (ASI). The determination of the final alignment was done in consultation with State revenue authorities and Archaeological Survey of India (ASI) to ensure that no cultural or historical monuments are coming in the proposed route alignment. The Section-4 of Indian Treasure Trove Act, 1878 as amended in 1949 as followed by ESPP provides for procedures to be followed in case of finding of any treasure, archaeological artefacts etc. during evacuation for foundations.

(iii) Encroachment into precious ecological areas

175. All precautions have been taken to avoid routing of transmission line through forest and ecologically-sensitive areas such as national park and sanctuaries. However, complete avoidance of forest area was not possible. The routes of the proposed transmission lines have been finalized in consultation with the Forest Department to ensure that forest area that may be traversed will be minimal.

- Ajmer (New) Bikaner (New) 765 kV D/c line with length of 262.613 km has been routed in such a manner that the line routes do not involve any forest area.
- Bikaner (New) Bikaner (RVPN) 400 kV D/c (Quad) line with length of 25.803 km has been routed in such a manner that the line routes do not involve any forest area.
- Bikaner (New) Moga (PG) 765 kV D/c line, out of total length of 366.226 km, about 0.716 km (0.19% of the entire length) shall pass through areas designated as forest consisting of 4.8 ha. The designated forest land is not a natural forest but only a manmade plantation along road and canal crossing.

176. Under the Forest (Conservation) Act 1980, prior approval from the MoEF shall be obtained for affected areas classified as forest that will be traversed by the transmission line after detailed survey and finalization of route through forest area in consultation with local forest authorities.

177. Most of the forests that will be traversed by the transmission line routes are already degraded and the wildlife species present are those who have been already adapted to open or disturbed habitat. With the provision of Compensatory Afforestation, the overall forest status is expected to improve. A budget provision of Rs 63.5 lakhs for Bikaner (New) – Moga (PG) 765 kV D/c line has been included in the project cost estimates to meet the requirements of Compensatory Afforestation and Net Present Value. **Annexure-1** presents the details of the budget estimates.

(iv) Encroachment into other valuable lands

178. Impacts on agricultural land will be restricted during the construction phase and when large-scale maintenance measures are required during the operation phase. Some stretch of the transmission line will pass through agricultural fields. Agricultural land will be lost at the base of the tower, which is estimated to be about 0.2-1.0 sq.m. per average farm holding (Figure 5.2)




Figure 5.2 Typical plan of transmission tower footings

179. It is estimated that for Ajmer (New) – Bikaner (New) 765 kV D/c (262.613 kms) a total of 657 towers will result in loss of approx. 657 sq.m. or 0.0657 ha. of land. For Bikaner (New) – Moga (PG) 765 kV D/c (366.226 kms) approx 917 towers will result in total loss of approx. 917 sq.m. or 0.0917 ha. of land. Bikaner (New) – Bikaner (RVPN) 400 kV D/c (25.803 kms), approx 65 towers will result in total loss of approx.65 sq.m. or 0.0065 ha. of land. Therefore, the total number of towers in the above transmission lines will be 1639 which will result in total land loss estimated to be about 0.1639 Ha, which is negligible and will not adversely affect the land holding.

180. In areas where lines will traverse agricultural land, compensation will be paid to owners for any crop damage incurred as a result of construction activities. POWERGRID field staff will consult affected villagers and local revenue department and apprise them about the project and tower location, which shall be erected in the agricultural land. The Revenue Department, after evaluating the loss due to construction activity and productivity of land, will calculate the amount of compensation that will be paid to farmers.

181. Agricultural activities will be allowed to continue following the construction period. If bunds or other on-farm works are disturbed during construction or maintenance works, they will be restored to the owner's satisfaction following cessation of construction or maintenance activities.

182. In the event that private trees are felled during construction or maintenance operations, compensation will be paid to the owner(s) in an amount determined by the estimated loss of products from the tree over an eight year period (for fruit bearing trees) and for other trees compensation is finalized in consultation with local forest authorities.

183. Agricultural lands under private ownership will be identified, and in accordance with normal POWERGRID procedures compensation will be paid to the affected villagers **(Annexure 2 – Tree/crop compensation).** Budgetary provision of Rs 3269.63 lakhs (i.e., Rs.1313.07 lakhs for Ajmer (New) – Bikaner (New) 765 kV D/c line, Rs. 1827.55 lakhs for Bikaner (New) – Moga(PG) 765 kV D/c line, Rs. 129.02 lakhs for Bikaner (New) – Bikaner (RVPN) 400 kV D/c line is made in the project cost estimates to meet these expenses.

S.		Private Land	Govt/Forest Land
No.	Details	Total number trees to be felled	Total number of trees to be felled (Govt/Forest)
1.	Ajmer (New) – Bikaner (New) 765 kV D/c line	4617	512
2.	Bikaner(New) – Moga(PG) 765 kV D/c line	6976	775
3.	Bikaner (New) – Bikaner (RVPN) 400 kV D/c line	416	46

184. Table 5.2 : Total Number of Trees to be felled for subproject

(v) Interference with other utilities and traffic

185. As per regulations enacted by Gol, it is mandatory for POWERGRID to seek clearance from the Department of Railways and Telecommunications prior to construction, and wherever necessary, from the aviation authorities that are likely to be affected by the construction of the transmission lines.

186. Transmission lines affect nearby telecommunication circuits by causing electrical

interference. A standing committee -- Power Telecom Co-ordination Committee (PTCC) has been constituted by GoI to plan and implement the mitigating measures for the induced voltage which may occur to nearby telecom circuit and suggest necessary protection measures to be adopted. PTCC suggests measures like rerouting of the telecom circuits, conversion of overhead telecom circuits into cables, etc. to minimize the interference.

187. The cost of such measures is determined by PTCC and is shared by POWERGRID and the Telecom Department on the basis of prevailing norms and guidelines. Though the exact cost to mitigate the impacts of induction in neighbouring telecom circuits would vary from case to case, the cost on an average works out to be INRs 50,000/per km for POWERGRID. Provision to meet these expenses has been made in the cost estimate.

188. In general, the power transmission system is planned and executed in such a way that adequate clearance is maintained between transmission lines on the one hand, and railways, civil aviation and defence installations on the other. Wherever the transmission lines pass by the airports the towers beyond specified height are painted in alternate orange and white stripes for easy visibility and warning lights (aviation) are placed atop these towers.

(vi) Interference with drainage pattern

189. As the transmission lines are constructed aerially and the blockage of ground surface is limited to area of tower footings, which is very small, there is little possibility of affecting drainage pattern. In the infrequent instances where drainage is affected, flow will be trained and guided to safe zones.

(vii) Explosion/fire hazards

190. During the survey and site selection for transmission lines and sub-stations, it has been ensured that these are kept away from oil/gas pipelines and other sites with potential for creating explosions or fires.

191. Fires due to flashover from lines can be a more serious problem in forest. Since the forest areas that will be traversed by the transmission line routes are mostly degraded and scattered within the entire alignments, fire from flashover will be unlikely. Department of Forest also incorporate safety measures such as making fire lines to prevent spreading of fire in the affected forest area.

(viii) Accelerated use of resources for short-term gains

192. The project components will not be making use of any natural resources occurring in the area during construction and operation. The construction materials such as tower members, cement, etc. shall come from factories while the excavated soil shall be used for backfilling to restore the surface. Thus, the project shall not cause any accelerated use of resources for short term gains.

(ix) Endangering of species

193. No endangered species of flora and fauna are found to exist within the areas affected by the additional project components. The location of project with respect to nearest protected areas is shown as **Appendix-1 & 1(A)**. Table below provides details about distances of nearest national parks/Wildlife Sanctuary (WLS)/ conservation reserves from project components, if any:

S. No.	Sub-Project	Nearest Aerial Distance	Wildlife Sanctuary/ National Park/ Conservation Reserve				
1	Ajmer(New) – Bikaner(New) 765 kV D/c line	16 kms	Jor Beed Gadwala Conservation Reserve				
		41 kms 67 kms	Todgarh Raoli Sanctuary Tal Chappar Sanctuary				
2	Bikaner(New) – Moga(PG) 765 kV D/c line	41 kms 15 kms	Abohar Wildlife Sanctuary Abubshehar Wildlife Sanctuary				
3	Bikaner(New) – Bikaner(RVPN) 400 kV D/c	8.9 kms	Jor Beed Gadwala Conservation Reserve				
	(Quad) line	97 kms 236 kms	Tal Chappar Sanctuary Todgarh Raoli Sanctuary				

Table 5.3: Distance from WLS and National Parks for subprojects

(x) Promoting undesirable rural-to urban migration

194. The project components will not result to loss of land holdings that normally trigger migration. It also does not involve acquisition of any private land holdings. Hence, there is no possibility of any migration.

5.3 Impacts and mitigation measures during construction phase

(i) Clearing of vegetation

195. During construction of transmission lines, clearing of vegetation will be done along the RoW. With the development of innovative tower design, RoW requirements have been reduced from 85 m to 64 m for 765 kV and from 52 m to 46 m for 400 kV D/C line. Apart from this, installation of pole type structure for 400 kV transmission line in densely populated urban area has not only reduced the RoW and base width requirement, but also improved aesthetics compared to the conventional lattice type structure.

196. Clearing of vegetation along the RoW will be done under the supervision of the Forest Department₃. Low canopy seed trees and shrubs will be spared during vegetation clearing if they do not interfere with tower erection and line installation. The wood harvested will be sold by the Forest Department to interested parties and will retain the sale proceeds. Three-meter wide strips of land under each conductor will be cleared and maintained as maintenance rows, but the remaining land will be allowed to regenerate. Lopping of trees to maintain line clearance for safety will be done also under the direction of the Forest Department. POWERGRID will provide construction crews with fuel wood or alternative fuels as a precaution against collection of fuel wood from nearby forest.

(ii) Uncontrolled silt runoff

197. The proposed projects involves only small scale excavation for tower foundations at scattered locations that are re-filled with excavated material, therefore, uncontrolled silt run off is not expected. POWERGRID takes all possible efforts to avoid placing of tower in the river bed while crossing the river. In case, complete avoidance is not possible, due precaution to minimize impact on river ecology shall be undertaken. However, we don't forsee any major impact on river ecology and aquatic flora and fauna as the construction phase of such activity shall be limited to some days only. Apart from these measures like construction during lean period, dredging by using anti-turbidity technology, driver pre-cast pile technique etc shall be used to reduce all possible impact on aquatic flora and fauna.

³ IS: 5613, 1989, Bureau of Indian Standards, Code of Practice for Design, Installation and Maintenance of Overhead Power Lines.

(iii) Erosion hazards due to inadequate provision for resurfacing of exposed areas

198. Adequate measures are taken to re-surface the area where excavation works are done. Topsoil disturbed during the development of sites will be used to restore the surface of the platform. Infertile and rocky material will be dumped at carefully selected dumping areas and used as fill for tower foundations.

199. Impacts on air quality, noise level and vehicular emissions are not major issues with transmission project, their control and management measures have been mentioned in the EMP and protection of environment is a part of contract conditions (Annexure-3). Similarly, in case of excess waste, most of these (about 80-90%) is used for refilling and balance is disposed off properly on designated place identified in consultation with the local community or land owner.

(iv) Nuisance to nearby properties

200. During the site selection, due care was taken to keep the transmission line and substations away from settlements. Further, all the construction activities will be undertaken through the use of small mechanical devices such as tractors and manual labour, therefore, nuisance to nearby properties from the use of heavy equipment and vehicles, if any, is not expected.

(v) Interference with utilities, traffic and blockage of access way

201. Access to the site will be along existing roads or village paths. Minor improvements to paths may be made where necessary, but no major construction of roads will be required either during construction or as a part of maintenance procedures.

202. As and when a transmission line crosses any road or railways line, the terminal towers are located at sufficient distance so as not to cause any hindrance to the movement of traffic. Stringing at the construction stage is carried out during lean traffic period, in consultation with the concerned authorities and angle towers are planted to facilitate execution of work in different stages.

(vi) Inadequate resurfacing for erosion control

203. The proposed lines are to be constructed mostly in plain area where erosion problem is not anticipated. However, if due to terrain at some points, transmission towers may be placed on slopes and erosion-prone soils, internationally accepted engineering practices will be undertaken to prevent soil erosion. This will include cutting and filling slopes, wherever necessary while the back cut slopes and downhill slopes will be treated with revetments.

204. Adequate steps shall be taken to resurface the area after construction. Wherever sites are affected by active erosion or landslides, both biological and engineering treatment will be carried out such as provision of breast walls and retaining walls, and sowing of soil-binding grasses around the site. Construction works are generally undertaken outside the rainy season to prevent soil erosion. The proposed line is mostly passing through plain area; hence these problems are not anticipated.

(vii) Inadequate disposition of borrow areas

205. Transmission tower foundations involve excavations on small scale basis and the excavated soil is utilized for back-filling. In case of sub-stations, the sites generally are selected in such a way that the volume of cutting is equal to the volume of filling to avoid

borrow areas. Therefore, acquisition and/or opening of borrow area is not needed.

(viii) Protection of worker's health and safety

206. Provisions for workers' health and safety will be guided by the Safety Regulations/Safety Manual of POWERGRID, and included in tender documents. Various aspects such as, work and safety regulations, workmen's compensation, insurance are adequately covered under the General Conditions of Contract (GCC) or Erection Conditions of Contract (ECC) which is part of bidding documents.

207. As a deterrent or to minimize accidents during construction, a provision in the contract has been added that stipulates a fine or penalty of INRs 10 lakhs for each accidental death and INR 1.0 lakh per any injury incurred and is deducted from the contractor's payment and paid to the deceased or affected family (see **Annexure 3**, ESPP and EMP as part of the Contract Document).

208. POWERGRID has a dedicated unit to oversee all health and safety aspects of their projects under the Operations Service Department. POWERGRID has framed guidelines/checklist for workers' safety as its personnel are exposed to live EHV apparatus and transmission lines. These guidelines/checklists include work permits and safety precautions for work on the transmission lines both during construction and operation (see **Annexure 4**, Health and Safety Checklist and Safety Plan). This is monitored regularly by site in-charge and corporate Operations Services.

209. In addition, training will be conducted to the workers on fire-fighting and safety measures. Safety tools like helmet, safety belt, gloves etc. will be provided to workers in accordance with the Safety Manual. First aid facilities will be made available to workers, and doctors will be called in from nearby towns when necessary. The number of outside (skilled) labourers is expected to be about 25-30 people per group.

210. The remaining workforce of unskilled labourers will be comprised of local people. Workers are also covered by the statutory *Workmen (Compensation) Act.* Regular health checkups will be conducted for construction workers. The construction sites and construction workers' houses will be disinfected regularly, if required. In order to minimize/checking of spread of socially transmitted diseases such as HIV/AIDS, etc. POWERGRID will conduct awareness building programs on such issues for the construction workers.

5.4 Impacts and mitigation measures during operation phase

(i) O&M staff/skills less than acceptable resulting in variety of adverse effects

211. The Operation & Maintenance (O&M) program in POWERGRID is normally implemented by substation personnel for both the transmission lines and substations. For long distance transmission lines such as this project, there are monitoring/maintenance offices which are located at various points en-route. Monitoring measures include patrolling and thermo-vision scanning.

The supervisors and managers entrusted with O&M responsibilities are trained for necessary skills and expertise in handling these aspects. A monthly preventive maintenance program will be carried out to disclose problems related to cooling oil, gaskets, circuit breakers, vibration measurements, contact resistance, condensers, air-handling units, electrical panels and compressors. Any sign of soil erosion is also reported and rectified. Monitoring results are published monthly, including a report of corrective action taken, and a schedule for future action.

(ii) Noise and vibration nuisance

212. The equipment installed at substations are mostly static and are designed to keep the noise level within the permissible limits of 85 dB as per Indian standards 7194. POWERGRID had monitored noise/sound levels at different places in and at around reactor and transformer. The noise levels reported during normal operating conditions ranged from 60 dB to 70 dB at 2 m from the equipment. Actual noise levels measured at perimeters of existing substations are 20-30 dB.

213. To contain the noise levels within the permissible limits in case of exceedences, measures such as providing sound and vibration dampers, and rectification of equipment will be undertaken. Planting of sound-absorbing species like Casuarinas, tamarind, and Neem will be done at the substations to reduce the sound level appreciably. It was reported that a belt of trees dense enough can reduce noise levels by as much as 6-8 dB for every 30 m-width of woodland.⁴

(iii) Escape of polluting materials

214. Equipment that will be installed on transmission lines and substations are static in nature and do not generate any fumes or waste materials.

(iv) Blockage of wildlife passage

215. Transmission lines are constructed aerially and usually run above 8.8 m-13 m (Ground Clearance for different Voltage 400 kV – 765 kV) from ground level. The blockage of ground surface is limited to the area of tower footings which are very small and are placed far away from each other.

216. Areas that will be traversed by the transmission lines are mostly agricultural, wasteland, and strip plantations along the road and canal crossing. The areas are not migration path of wildlife, therefore, the possibility of disturbance to wild life passage is nil/ remote.

(v) Environmental aesthetics

217. Normal spacing between the towers is approx. 300-400 m. This spread is not expected to cause visual aesthetics to the local areas. POWERGRID plants trees at and around their substations to buffer the visual effects and to provide better living conditions.

218. Whenever POWERGRID considers it appropriate, discussions will be held with local Forest Department officials to determine feasibility of planting trees along roads running parallel to transmission lines to buffer visual effect in these areas. In addition, towers may be painted grey or green to merge with the background.

(vi) Exposure to electromagnetic fields (EMF)

219. There have been some concerns about possible increased risk of cancer from exposure to electromagnetic radiation from overhead transmission lines and researches have been undertaken worldwide. A World Health Organization (WHO) review was held in 1996 as part of an international EMF Project and concluded that, "from the current scientific literature, there is no convincing evidence that exposure to radiation field shortens the life span of humans or induces or promotes cancer."

⁴ R. E. Leonard and S. B. Parr, "Tree as a Sound Barrier," Journal of Forestry, 1970.

220. No EMF exposure guidelines have been drawn in India although exposure guidelines have been drawn up outside of India such as the State Transmission Lines Standards and Guidelines (USA), International Commission on Non-Ionizing Radiation Protection (ICNIRP); US National Council on Radiation, the American Conference on Government and Industrial Hygienist (ACGIH).

221. The magnetic field below 400 kV overhead power transmission lines is estimated at a maximum value of 40 micro Tesla (μ T). The ICNIRP guidelines present limiting exposure to EMFs, although it adds that the levels quoted should not be interpreted as distinguishing 'safe' from 'unsafe' EMF levels. The ICNIRP guideline for the general public (up to 24 hours a day) is maximum exposure levels of 1,000 mG or 100 μ T.

222. A study carried out by Central Power Research Institute (CPRI) on POWERGRID lines reveals that the EMF about 1 m above ground near a 400 kV single circuit transmission line range from 3-7.2 μ T in the ROW.

223. The impact of EMF is also dependent on the duration of exposure and therefore no significant adverse impact is envisaged. POWERGRID complies with international norms for field strength limits which are certified by Power Technologies Inc, USA.

224. POWERGRID is following the approved international standards and design, which are absolutely safe. Based on the studies carried out by different countries on the safety of EHV lines in reference to EMF effects, POWERGRID has also carried out such studies with the help of Power Technologies International (PTI), USA and Central Power research institute (CPRI), Bangalore on their design. The studies inferred that POWERGRID design are safe and follow the required international standard. Because of issues relating to need to ensure health and safety relating to the line such as fire safety, safe voltages on metallic parts of buildings, and safety clearances to avoid flashover, the transmission lines will not pass directly over any residential properties and as such the potential for EMF effects to occur will be further diminished. Given that it will be necessary to ensure that there are no properties in the ROW beneath and to the sides of the overhead line, automatic mitigation against EMF will be provided between the source of potentially high strengths (the transmission line) and the residential properties.

(vii) Hazardous Waste Disposal

225. Waste batteries and transformer oil will be disposed of through lead waste reprocessors in accordance with the provisions of Central Pollution Control Board (CPCB) as per Batteries (Management and Handling) Rules, 2001 and Hazardous Waste (Management, Handling, Trans-boundary Movement) Rules 2009 issued by MoEF&CC, Government of India. Procedure for disposal of used/ waste oil and used batteries is specified in the ESPP.

(viii) Sulphur Hexafluoride (SF₆) Leakage

226. SF_6 is a non-toxic greenhouse gas used as a dielectric in circuit breakers, switch gear, and other electrical equipment. As regard control of SF_6 leakage, it may be noted that the present standard of SF_6 gas leakage from GIS substation is 0.5% per year. This aspect has been adequately addressed in tender document under clause 4.9 of Technical Specification of GIS.

"The maximum SF_6 gas leakage shall not exceed 0.5% (half percent) per year for the whole equipment and for any individual gas compartment separately. The SF_6 gas leakage should not exceed 0.5% per year and the leakage rate shall be guaranteed for at least 10 years."

6.0 ANALYSIS OF ALTERNATIVES

227. At the system planning stage itself one of the factors that govern the evolution of system is the possible infringement with the forest. Wherever such infringements are substantial, different alternative options are considered. The route/ site selection criteria followed by POWERGRID is detailed below.

228. While identifying the transmission system for a generation project or as a part of National Power Grid, preliminary route selection is done by POWERGRID based on the Topo sheets of Survey of India and Forest Atlas (Govt. of India's Publication). During route alignment all possible efforts are made to avoid the forest area involvement completely or to keep it to the barest minimum, whenever it becomes unavoidable due to the geography of terrain or heavy cost involved in avoiding it.

6.1 Environmental Criteria for Route Selection

229. POWERGRID takes into consideration the following environmental criteria in selecting the optimum route:

- a) The route of the proposed transmission lines does not involve any human rehabilitation.
- b) Any monument of cultural or historical importance is not affected by the route of the transmission line.
- c) The proposed route of transmission line does not create any threat to the survival of any community with special reference to Tribal Community.
- d) The proposed route of transmission line does not affect any public utility services like playgrounds, schools, other establishments, etc.
- e) The line route does not pass through any sanctuaries, national park, etc.
- f) The line route does not infringe with area of natural resources.

230. To achieve this, POWERGRID undertakes route selection for individual transmission lines in close consultation with representatives from the MoEF&CC and the Department of Revenue. Although under national law, POWERGRID has the right of eminent domain to put a tower in private land (Section 63 of the Electricity Act 2003) yet alternative alignments are considered keeping in mind the site/route selection criteria to avoid environmentally sensitive areas and settlements at execution stage.

231. As a rule, alignments are generally sited 10-15 km away from major towns, whenever possible, to account for future urban expansion. Similarly, forests are avoided to the extent possible, and when not possible, a route is selected in consultation with the local Divisional Forest Officer, that causes minimum damage to existing forest resources. Alignments are selected to avoid wetlands and unstable areas, national parks and sanctuaries, both for financial and environmental reasons.

6.2 Evaluation of Alternative Route Alignment of Ajmer (New) – Bikaner (New) 765 kV D/C Line

232. Three different alignments were studied with the help of published data/maps such as Forest Atlas, Survey of India topographic sheets, etc. and walkover survey to arrive at the most optimum route to be considered for detailed survey and assessment (Map-1). The comparative details of these alternatives are shown in the Table below:

S.No.	Description	Bee Line	Alternative I	Alternative II	Alternative III
1. Route Particulars					
i)	Length (km)	242.829 Kms	262.613 Kms	268.035 Kms	270.247 Kms

S.No.	Description	Bee Line	Alternative I	Alternative II	Alternative III
ii)	Terrain	Plain and	Plain and	Plain and	Plain and
		Undulated	Undulated	Undulated	Undulated
	ironment Details		1		
i)	Name of District/District Detail (through which the transmission line passes)	Ajmer, Nagaur, Churu & Bikaner	Ajmer, Nagaur, Churu & Bikaner	Ajmer, Nagaur, Churu & Bikaner	Ajmer, Nagaur, Churu & Bikaner
ii)	Town in alignment (nearby)	Jethana, Sarsari, Kalerara, Pisangan, Fatehpura, Govind Garh, Alniyawas, Sathana Khurd, Sathani, Baggar, Dhamaniya, Keriya, Udiyas, Saranda, Jodras, Arwar, Napasar, Raisar, Nagasar, Husangsar, Khara, Jalasar, Jamsar, Khara, Jalasar, Jamsar, Khichiyan, Gundusar, Kakra, Simiyala, Jaisinghdesar, Ramsar,Tangha, Bugarda, Khanwar, Sarasni, Deh, Chau, Thorra	Jethana, Bhadsuri, Nad, Pagara, Pisangan, Kod, Mathaniyan, Satana , Dodiyana, Ladkhani, Mewra, Paliyawas, Udiyas, Saranda, Khatolai, Jodras, Pandwala, Lunsara, Arwar, Bhavla, Khuri Kalan, Belasar, Anvilyasar, Somna, Aliniyawas, Naurangdesar, Bambloo, Dandusar, Jamsar, Jalasar, Mainsar, Jhareli, Sajanwasi, Meusar, Kuchaur Aguni, Mundsar,Bugarda , Awad, Khairat, Janewa East, Janewa West	Jethana, Kalirara, Hanwatpura, Pisangan, Ramapura Dabla, Fatehpura, Jaswantpura, Ladpura, , Bhikaniya Kalan, Patrikalan, Patrikalan, Paliyawas, Modariya, Irwa, Bawariya, Mogas, Mundi, Narsisar, Katriasar, Malasar, Ladhera, Jamsar, Jalasar, Mundar, Gajsukh, Jasrasar, Sadasar, Badhanu, Utmamdesar, Matasukh, Ratanga, Soneli, Nosariya, Jalniyasar	Jethana, Nagelav, Bhadsuri, Mewariya, Pagara, Motiya, Akhawas, Suriyaas, Khera, Kanwaryat, Amiyala, Jalwana, Kheri Champa, Sirsana, Chudiyas, Akheli, Rupathal, Napasar, Sinthal, Bamblu, Dandusar, Jalasar, Gundusa r, Kakra, Simayala, Lalasar, Kiradi Dhora, Barwa, Kherwad, Badhana, Sadiokan, Jharisra
iii)	Forest area affected in hectare (ha)/km	Nil	Nil	Nil	Nil
iv)	Type of forest	NA	NA	NA	NA
V)	Density of forest	NA	NA	NA	NA
vi)	Type of Flora	Babool, Mango, Neem, Banyan, Ardu, Eucalyptus, Khejri	Babool, Mango, Neem, Banyan, Ardu, Eucalyptus, Khejri	Babool, Mango, Neem, Banyan, Ardu, Eucalyptus, Khejri	Babool, Mango, Neem, Banyan, Ardu, Eucalyptus, Khejri
vii)	Type of fauna	Neelgai, Deer, Rabbit, Goat, Sheep, Cow, Buffaloes, Camel, Pig, Snake, Hen, Peacock	Neelgai, Deer, Rabbit, Goat, Sheep, Cow, Buffaloes, Camel, Pig, Snake, Hen, Peacock	Neelgai, Deer, Rabbit, Goat, Sheep, Cow, Buffaloes, Camel, Pig, Snake, Hen, Peacock	Neelgai, Deer, Rabbit, Goat, Sheep, Cow, Buffaloes, Camel, Pig, Snake, Hen, Peacock

S.No.	Description	Bee Line	Alternative I	Alternative II	Alternative III
viii)	Endangered species (if any)	Nil	Nil	Nil	Nil
ix)	Historical/Cultural Monument	Nil	Nil	Nil	Nil
X)	Houses within RoW	240	Nil	39	54
xi)	Any other relevant information	Nil	Nil	Nil	Nil
3. Cor	npensation Cost (in IN	lRs lakhs)			
i)	Crop (Non-Forest)	1214.145	1313.065	1340.175	1351.235
ii)	Forest (Compensatory Afforestation (CA)+Net Present Value (NPV))	Nil	Nil	Nil	Nil
4. Nur	nber of Crossing				
i)	Railway line	3	3	3	3
ii)	Power Line	18	20	20	20
iii)	River Crossing, etc.	3	1	1	1
iv)	Highway Crossing (National Highway (NH)/ State Highway (SH))	10	9	9	8
5.	Construction Problem	Route is passing through densely populated areas, villages, industrial areas etc., Difficult approach and involves 240 houses in RoW.	Route is passing away from villages and easily approachable and does not involve any house in RoW	Some approach roads are Kachcha/ rural roads. Moderately difficult approach and involves 39 houses in RoW	Some approach roads are Kachcha/ rural roads. Moderately difficult approach and involves 54 houses in RoW
6.	O&M Problem	O&M shall be difficult.	O&M shall be easy.	O&M shall be easy.	O&M shall be easy.
7.	Overall Remarks	Passes through densely populated areas, villages, industrial areas etc., Difficult approach	Passes away from villages and Easy approach, No Houses in RoW	Moderately difficult approach and involves houses in RoW	Moderately difficult approach and involves houses in RoW

Reasons for Selection of Final Route

233. From the above comparison of the three alternatives, **Alternative-I** is the most suitable route and selected for detailed survey as it involves easy approaches to tower locations and is located away from habitated areas.

6.3 Evaluation of Alternative Route Alignment of Bikaner (New) – Moga (PG) 765 kV D/C Line

234. Three different alignments were studied with the help of published data/maps and walkover survey to arrive at the most optimum route for detailed survey (Map-2). The comparative details of these alternatives are given below:

S.No	Description	Bee Line	Alternative I	Alternative II	Alternative III
1. Rou	ite Particulars				
i)	Length (km)	329.356	366.226	385.503	386.065
ii)	Terrain	Plain and	Plain and	Plain and	Plain and
		Undulated	Undulated	Undulated	Undulated
	rironment Details			1	1
i)	Name of	Bikaner, Sri	Bikaner, Sri	Bikaner, Sri	Bikaner, Sri
	District/District	Ganganagar,	Ganganagar,	Ganganagar,	Ganganagar,
	Detail (through	Muktsar, Sirsa,	Muktsar, Sirsa,	Muktsar, Sirsa,	Muktsar, Sirsa,
	which the	Bathinda,	Bathinda, Faridkot,	Bathinda, Faridkot,	Bathinda, Faridkot,
	transmission line	Faridkot,	Sangrur, Moga	Sangrur, Moga	Sangrur, Moga
::)	passes)	Sangrur, Moga			
ii)	Town in	Jalasar, Lalsar,	Jalalsar, Lalsar,	Jalalsar, Lalsar,	Jalalsar, Lalsar,
	alignment	Hapasar,	Daudsar, Dandhan Khari	Daudsar,	Daudsar,
	(nearby)	Sodhwali,	Bandhan, Khari,	Kasturiya, Bandhan	Jagdevwala,
		Basgodran,Shain	Bhopalram Ki	Bandhan,	Khari, Sebairaaar Chhatt
		agar,Hanumanga rh,Satipura,Nawa	Dhani, Sui, Nathwana,Sheksh	Uttamdesar, Lunkaransar,	Sehajrasar,Chhatt asar,Bhojasarbara
		n,Lelanwali,Bgha	ar,Ghaniyasar,Lad	Kalubas,	,Baniyasar,Manap
		tpura, Bhaban,	am,Naiyasar,Luna	Nathwana,Gupala	ursar, Bisrasar,
		Fathepurjutawali,	sar,Pallu,Purabsar	n,Charankijohri,	Mailakedhani,Jed
		Hakuwala,	,Chandaribari,Ra	Chhipali,Sabunay	asar,
		Sanagaria,	mpura,haripura,	a,Gusainsar,Bang	Hamirdasar,Gand
		Banwala Annu,	malarkhera,	asar, Hardaswali,	heli, Sardarpura,
		Lambi, Khevwali,	bargari, mallan,	Kesardesar,Bhairu	Badhwalia,
		Man, Baike	rori kapura,	sar,	Buranpura,Siwala
		Kalan,	behbal kalan,	Hanumanagarh,	khrud,Surewala,
		Bahadurgarh	sekha kalan,	Makasar,	Gurya, Dhaban,
		Jandi, Warkandi,	Dablikalan,Mehar	Dholipal,Kishenpu	Bhullarwala,
		Nishnana, Gumti	wala, Sherikan,	ra, Dotaranwali,	Lambi, Luhlwal,
		Khurd, Jaito,	Malakhera,,	Alamwala,	Daula,
		Dalsinghwala,	Sangaria,	Katyanwali, Sotha,	Gobindgarh, Mall
		Ransinghwala,	Dingarh, Sukhna	Bhullar, Harike	An, Ramiana,
		Bargari, Sekha	Ablu, Matta,	Kalan, Dhilwan	Chhatiana, Rori
		Kalan, Raja Pir,	Sekha Khurd,	Kalan, Sibian,	Kapura, Jaito,
		Bagha Purana,	Wairake, Kotla	Raja Pir, Bagha	Gondara, Chida,
		Singhanwala,	Mehrsinghwala,	Purana, Chirak	Sanwatpura,
		Nahalkota	Bagha Purana,		Kaleki, Chirak
iii)	Forest area	5 ha/ 0.746 kms	Kaleki 4.8 ha/ 0.716 kms	7.69 ha/ 1.14 kms	9.4 ha/ 1.4 kms
ш <i>)</i>	Forest area affected in	5 Ha/ 0.740 KIIIS	4.0 Ha/ U.7 10 KIIIS	1.09 Ha/ 1.14 KIIIS	3.4 IId/ 1.4 KIIIS
	hectare (ha)/km				
iv)	Type of forest	PF	PF	PF	PF
V)	Density of forest	<0.5	<0.5	<0.5	<0.5
vi)	Type of Flora	Babool, Mango,	Babool, Mango,	Babool, Mango,	Babool, Mango,
•••		Neem, Banyan,	Neem, Banyan,	Neem, Banyan,	Neem, Banyan,
		Ardu, Eucalyptus,	Ardu, Eucalyptus,	Ardu, Eucalyptus,	Ardu, Eucalyptus,
		Khejri ,Peeple,	Khejri, Peeple,	Khejri , Peeple,	Khejri, Peeple,
		Shisham, Jamun,	Shisham, Jamun,	Shisham, Jamun,	Shisham, Jamun,
		Lemon, Ber	Lemon, Ber	Lemon, Ber	Lemon, Ber
vii)	Type of fauna	Neelgai, Deer,	Neelgai, Deer,	Neelgai, Deer,	Neelgai, Deer,
,		Rabbit, Goat,	Rabbit, Goat,	Rabbit, Goat,	Rabbit, Goat,
		Sheep, Cow,	Sheep, Cow,	Sheep, Cow,	Sheep, Cow,

54

S.No	Description	Bee Line	Alternative I	Alternative II	Alternative III
		Buffaloes, Camel, Pig, Snake, Hen, Peacock	Buffaloes, Camel, Pig, Snake, Hen, Peacock	Buffaloes, Camel, Pig, Snake, Hen, Peacock	Buffaloes, Camel, Pig, Snake, Hen, Peacock
viii)	Endangered species (if any)	Nil	Nil	Nil	Nil
ix)	Historical/Cultura	Nil	Nil	Nil	Nil
x)	Houses within RoW	50	Nil	38	40
xi)	Any other relevant information	Nil	Nil	Nil	Nil
	npensation Cost (i	n INRs lakhs)			
i)	Crop (Non- Forest)	1643.05	1827.55	1921.815	1923.325
ii)	Forest (CA+NPV)	66.15	63.504	101.7387	124.362
4. Nur	mber of Crossing				
i)	Railway line	5	5	5	5
ii)	Power Line	24	24	22	23
iii)	River Crossing, etc.	Nil	Nil	Nil	Nil
iv)	Highway Crossing (NH/SH)	12	12	9	10
5.	Construction Problem	Route is passing through densely populated areas, villages, industrial areas etc., Difficult approach	Route is passing away from villages and easily approachable and does not involve any house in RoW	Some approach roads are Kachcha/ rural roads. Moderately difficult approach and involves 38 houses in RoW	Some approach roads are Kachcha/ rural roads. Moderately difficult approach and involves 40 houses in RoW
6.	O&M Problem	O&M shall be difficult.	O&M shall be easy.	O&M shall be easy.	O&M shall be easy.
7.	Overall Remarks	Passes through densely populated areas, villages, industrial areas etc., Difficult approach	Passes away from villages and Easy approach, No Houses in RoW	Moderately difficult approach and involves 38 houses in RoW	Moderately difficult approach and involves 40 houses in RoW

Reasons for Selection of Final Route

235. From the above comparison of the three alternatives, **Alternative-I** is the most suitable route and selected for detailed survey as it involves less forest (4.8 ha) in comparison to other alignments and easily approachable to tower locations and is located away from habitated areas.

6.4 Evaluation of Alternate Route of Bikaner (New)-Bikaner (RVPN) 400 kV D/C (Quad)

236. Three different alignments were studied with the help of published data/maps and

walkover survey to arrive at most optimum route for detailed survey (Map-3). The comparative details of these alternatives are given below:

S.No.	Description	Bee Line	Alternative I	Alternative II	Alternative III	
1. Rou	ite Particulars					
i)	Length (km)	23.523 Kms.	25.803 Kms.	30.148 Kms.	26.238 Kms.	
ii)	Terrain	Plain	Plain	Plain	Plain	
2. Env	ironment Details					
i)	Name of District/District Detail (through which the transmission line passes)	Bikaner	Bikaner	Bikaner	Bikaner	
ii)	Town in alignment (nearby)	Pemasar, Diggi, husangsar basti, Khara, Jalalsar, Khichiyan	Jalalsar, Khichiyan, Jamsar, Pyau, Khara, Husangsar, Nagasar, Pemasar	Panpalsar, Gelsar, Dandusar, Jalalsar, Khichiyan, Jamsar	Jalalsar, Khichiyan, Diggi, Khara, Husangsar, nagasar, Pemasar	
iii)	Forest area affected in hectare (ha)/km	Nil	Nil	Nil	Nil	
iv)	Type of forest	NA	NA	NA	NA	
v)	Density of forest	NA	NA	NA	NA	
vi)	Type of Flora	Babool, Mango, Neem, Ardu, Eucalyptus, Khejri	Babool, Mango, Neem, Ardu, Eucalyptus, Khejri	Babool, Mango, Neem, Ardu, Eucalyptus, Khejri	Babool, Mango, Neem, Ardu, Eucalyptus, Khejri	
vii)	Type of fauna	Goat, Sheep, Cow, Buffaloes, Camel, Pig, Snake, Hen, Peacock	Goat, Sheep, Cow, Buffaloes, Camel, Pig, Snake, Hen, Peacock	Goat, Sheep, Cow, Buffaloes, Camel, Pig, Snake, Hen, Peacock	Goat, Sheep, Cow, Buffaloes, Camel, Pig, Snake, Hen, Peacock	
viii)	Endangered species (if any)	Nil	Nil	Nil	Nil	
ix)	Historical/Cultural Monument	Nil	Nil	Nil	Nil	
x)	Houses within RoW	23	Nil	5	4	
xi)	Any other relevant information	Nil	Nil	Nil	Nil	
3. Con	3. Compensation Cost (in INRs lakhs)					
i)	Crop (Non- Forest)	117.615	129.015	150.74	131.19	
ii)	Forest (CA+NPV)	Nil	Nil	Nil	Nil	
	nber of Crossing					
i)	Railway line	1	1	1	1	
ii)	Power Line	5	3	3	3	
iii)	River Crossing, etc.	0	0	0	0	

S.No.	Description	Bee Line	Alternative I	Alternative II	Alternative III
iv)	Highway Crossing (NH/SH)	1	1	1	1
5.	Construction Problem	Route is passing through densely populated areas, villages, industrial areas etc., Difficult approach	Route is passing away from villages and easily approachable and does not involve any house in RoW	Some approach roads are Kachcha/ rural roads. Moderately difficult approach and involves 5 houses in RoW	Some approach roads are Kachcha/ rural roads. Moderately difficult approach and involves 4 houses in RoW
6.	O&M Problem	O&M shall be difficult.	O&M shall be easy.	O&M shall be easy.	O&M shall be easy.
7.	Overall Remarks	Passes through densely populated areas, villages, industrial areas etc., Difficult approach	Passes away from villages and Easy approach, No Houses in RoW	Moderately difficult approach and involves houses in RoW	Moderately difficult approach and involves houses in RoW

Reasons for Selection of Final Route

237. From the above comparison of the three alternatives, **Alternative-I** is the most suitable route and selected for detailed survey as it is easily approachable to tower locations and is located away from habitated areas.

238. Table 6.7, 6.8, 6.9 provides locational details for the substations.

Table 6.7:	Locational Anal	/sis for 765/400kV	Bikaner Substation ((New)
------------	-----------------	--------------------	----------------------	-------

No	Description	Proposed 765/400 kV Bikaner Substation
1	Land Details	
1.1.a		600 m x 800 m= 48 ha. (Govt.)
	Slope/Plain Land	
1.b		Slightly Sloping
1.c	Approximate Amount of land cutting required	To be ascertained
2.	Owner Ship of land (Private/Forest/ Other Government Department/Other)	Govt.
3.	Private land (in ha.)	NA
	(i) Agriculture :-	NA
	a) Irrigated	
	b)Non – irrigated	
	(ii) Non - Agriculture/ Private Waste land / barren.	NA
	(iii) House or Building:	NA
	a) Residential	
-	b) Non – Residential	
4.	Distance from Nearest (With name)	
4.a	River (Name/Distance)	Luni River, 250 kms
4.b	Highway	NH-15, 03 kms
4.c	Forest Area	Nil
4.d	Village / town	Village Jalalsar Post Jamsar, 500 meters
4.e	Market/Area of Economic Activity	Khara Industrial Area, 12 kms
5.	Road accessibility	Wide approach road from NH-15 made by BRO
6.	EHV Line Passing Near By (Distance)	4 km, 400 kV D/C Bikaner-STPS TL
7.	HT line Passing Near By	1 km
8.	No. of Forest Trees :-	NA
	a) Trees to be felled	
	b) Trees to be lopped	
9.	No. of private trees	NA
	(i) Fruit Trees:	NA
	a) Trees to be felled	
	b) Trees to be lopped	
	(ii) Non - Fruit Trees:	NA
	a) Trees to be felled	
	b) Trees to be lopped	
10.	Distance from coastal area	630 kms (approx.) from Gulf of Kutch
11.	Distance from cultivated area	500 meters
12.	Altitude of Substation	185 meters (approx.)
13.	Nearest distance from airport/national & international boundaries	From Naal Airport: 25 kms (approx. Aerial Distance), National Boundary: Haryana : 175
		kms, Punjab: 210 kms, International Boundary: From Pakistan: 115 kms (Approx.)
14.	Distance from nearest religious or archaeological sites	200 meters (Mosque)

No	Description	Proposed 765/400 kV Ajmer Substation
1	Land Details	· · ·
1.1.a	Area of land	25.93 ha.(Govt)
1.b	Slope/Plain Land	Slightly Sloping
1.c	Approximate Amount of land cutting required	To be ascertained
2.	Owner Ship of land (Private/Forest/ Other Government Department/Other)	Govt./ POWERGRID
3.	Private land (in ha.)	NA
	(i) Agriculture :-	Non- irrigated
	a) Irrigated	
	b)Non – irrigated	
	(ii) Non - Agriculture/ Private Waste land / barren.	Non- Agriculture
	(iii) House or Building:	Non- Residential
	c) Residential	
	d) Non – Residential	
4.	Distance from Nearest (With name)	
4.a	River (Name/Distance)	Luni River (Not Active)
4.b	Highway	5 km (NH-8)
4.c	Forest Area	NIL
4.d	Village / town	Jethana Village, 2 kms
4.e	Market/Area of Economic Activity	Ajmer City, 40 kms
5.	Road accessibility	NH and District major road
6.	EHV Line Passing Near By (Distance)	400 KV D/C Kota- Merta TL (2 kms)
7.	HT line Passing Near By	220 KV RVPNL Line (Adjacent to Site)
8.	No. of Forest Trees :-	
	c) Trees to be felled	NIL
	d) Trees to be lopped	
9.	No. of private trees	
	(iii) Fruit Trees:	
	c) Trees to be felled	NIL
	d) Trees to be lopped	
	(iv) Non - Fruit Trees:	
	c) Trees to be felled	NIL
	d) Trees to be lopped	N/A
10.	Distance from coastal area	N/A
11.	Distance from cultivated area	Adjacent to S/S Land
12.	Altitude of Substation	420 mts
13.	Nearest distance from airport/national & international boundaries	200 Km (Approx), Jaipur Airport
14.	Distance from nearest religious or archaeological sites	40 Km (Pushkar/Ajmer)

Table 6.8: Locational Analysis for 765/400 kV Ajmer substation

 Table 6.9:
 Locational Analysis for 765/400 kV Moga substation

No	Description	Proposed 765/400 kV Moga Substation			
1	Land Details				
1.1.a		135 acres (approx.)			
1.b	Slope/Plain Land	Plain			
1.c	Approximate Amount of land cutting required	To be ascertained			
2.	Owner Ship of land (Private/Forest/ Other Government Department/Other)	POWERGRID land			
3.	Private land (in ha.)	NA			
	(i) Agriculture :-	NA			
	a) Irrigated				
	b)Non – irrigated				
	(ii) Non - Agriculture/ Private Waste land / barren.	NA			
	(iii) House or Building:	NA			
	e) Residential				
	f)Non – Residential				
4.	Distance from Nearest (With name)				
4.a	River (Name/Distance)	Approx. 40 km from Sutlej river			
4.b	Highway	6 km from NH-95, 30 m from SH-16			
4.c	Forest Area	300 m From Social Forestry, 60 km from Harike Bird Sanctuary			
4.d	Village / town	02 km from Vill Tarewala and 02 km from Village Nawan Moga			
4.e	Market/Area of Economic Activity	4 km from Market Distt Moga			
5.	Road accessibility	6 km from NH-95, 30 m from SH-16			
6.	EHV Line Passing Near By (Distance)	Lines already terminating at existing Substation			
7.	HT line Passing Near By				
8.	No. of Forest Trees :-				
	e) Trees to be felled	Nil			
	f)Trees to be lopped	Nil			
9.	No. of private trees				
	(v) Fruit Trees:				
	e) Trees to be felled	Nil			
	f)Trees to be lopped	Nil			
	(vi) Non - Fruit Trees:				
	e) Trees to be felled	Nil			
	f)Trees to be lopped	Nil			
10.	Distance from coastal area	N.A			
11.	Distance from cultivated area	Adjacent to the Substation boundary			
12.	Altitude of Substation	Approx. 223.5 Meter from MSL			
13.	Nearest distance from airport/national & international boundaries	120 km from Amritsar Airport, 85 km from Hussainwala border international boundary			
		with Pakistan in Distt Ferozpur (PB)			
14.	Distance from nearest religious or archaeological sites	120 km Golden Temple, Amritsar			

SECTION B: HVDC Bipole link between Western region (Raigarh, Chhattisgarh) and Southern region (Pugalur, Tamil Nadu) - North Trichur (Kerala)

7.0 DESCRIPTION OF THE PROJECT

7.1 **Project Justification**

239. Southern Region is facing power deficit which has arisen mainly due to – (i) delay/deferment of anticipated generation projects, for example, Krishnapattam Ultra Mega Power Project (UMPP) (4000 MW), Cheyyur UMPP(4000 MW), Udangudi TPS, IPP projects in Nagapatanam/ Cuddalore area (3000 to 4000 MW), Kundankulam APP (2000MW), Kalpakkam PFPR (500 MW), East coast project in Srikakulam (1320 MW), Gas based projects in Vemagiri (about 3000 MW) etc. and (ii) also due to non-availability of gas for existing gas projects in Southern Region. As on date maximum power demand of Southern region is about 39000MW. As per 18th EPS of CEA the expected power demand of Southern region by the end of XII and XIII plan would be about 57200MW and 82,200MW respectively. Hence power transfer requirement to Southern Region is expected to increase in coming years.

240. Presently the existing/planned system can facilitate import of about 9000- 10000 MW into Southern Region. However expected power transfer requirement is about 16000MW by 2018-19. Accordingly, to facilitate the import of about 16000 MW of power to Southern region and considering the long distance, it has been proposed that power from IPP generation projects in Chhattisgarh (about 15000-16000 MW) can be transferred over HVDC system along with the associated A.C Transmission system at 400 kV level. Accordingly ±800 KV 6000 MW HVDC link with terminal each at Raigarh & Pugalur along with VSC based 2000 MW HVDC link between Pugalur and North Trichur (Kerala) has been proposed.

7.2 Project Highlights

a)	Project	:	HVDC Bipole link between Western region (Raigarh, Chhattisgarh) and Southern region (Pugalur, Tamil Nadu)- North Trichur (Kerala)
b)	Location of the Project	:	Western & Southern Region
c)	Beneficiary States	:	Western & Southern Region Constituents
d)	Commissioning schedule	:	Transmission System is proposed to be implemented within 36 months from the date of investment approval.

7.3 Scope of Works

- 241. The complete scope of the transmission system is given below:
 - 800 kV Raigarh* (HVDC Stn.)- Pugalur* (HVDC Stn.) HVDC Bipole link with 6000 MW capacity.
 - Establishment of VSC based 2000 MW HVDC Link between Pugalur and North Trichur* (Kerala). The transmission link between Pugalur and Kerala shall be through HVDC OH lines going into Kerala territory and the portion of the link where RoW issues are anticipated shall be established through UG cable upto Trichur Terminal.

- Loop-In Loop-Out (LILO) of North Trichur- Cochin 400 kV (Quad) D/C Line at HVDC North Trichur HVDC Stn.
- Pugalur HVDC Station- Pugalur (Existing) 400 kV (quad) D/c line.
- Pugalur HVDC Station- Arasur 400 kV (quad) D/c line with 80 MVAR switchable line reactor at Arasur end.
- Pugalur HVDC Station- Thiruvalam 400 kV (quad) D/c line with 80 MVAR switchable line reactor at Pugalur end. At Thiruvallam one circuit would be terminated at existing 63 MVAR bus reactor bat at Thiruvallam and the bus reactor shall be utilized as switchable line reactor. The second circuit shall have 80 MVAR switchable line reactor at Thiruvallam end as envisaged earlier.
- Pugalur HVDC Station- Edayarpalayam (TN Stn) 400 kV (quad) D/c line with 63 MVAR switchable line reactor at Edayarpalayam end.
- Edayarpalayam (TN Stn)- Udumalpet 400 kV (quad) D/c line.

*400 kV AC switchyard at the HVDC terminals shall be with hybrid system of AIS & GIS.

242. The schematic of the proposed Transmission system is shown at Figure 7.1.

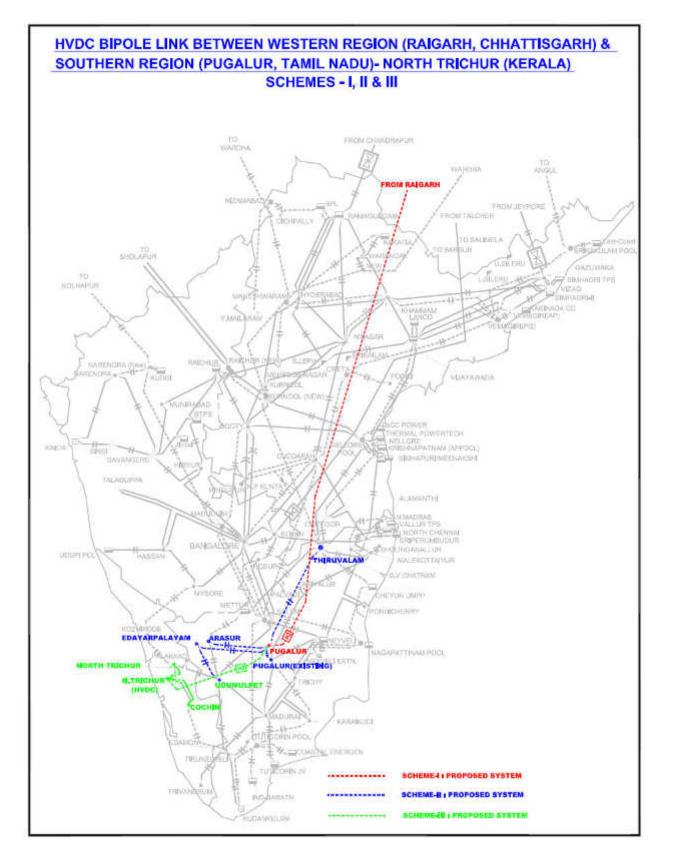


Figure : 7.1

243. Under the ADB funding, the "HVDC Bipole link between Western region (Raigarh, Chhattisgarh) and Southern region (Pugalur, Tamil Nadu)- North Trichur (Kerala)" following scope of works is to be taken up by POWERGRID:

- Establishment of Raigarh HVDC Stn +800kV with 6000 MW HVDC terminals.
- Establishment of Pugalur HVDC Stn ± 800 kV with 6000 MW HVDC terminals.
- <u>+</u>320kV, 2000 MW VSC based HVDC terminal at North Trichur.

• <u>Associated Facility:</u> The approximately 1840 km interconnecting line between ± 800 kV Raigarh (HVDC substation) – Pugalur (HVDC substation) is an HVDC Bipole link (running between Western region (Raigarh, Chhattisgarh) and Southern region (Pugalur, Tamil Nadu) having 6000 MW capacity. The Pugalur substation is further connected via 250 km long ± 320 kV line upto ± 320 kV North Trichur (Kerala) HVDC substation having 2000 MW capacity. Preliminary survey for both ±800 HVDC and ±320 kV HVDC lines is under process. The ±320 kV HVDC line will be constructed in both modes - overhead lines as well as underground cable to minimize right of way problems. Rest of the project scope i.e. the transmission lines are associated facilities which are not being funded by ADB.

244. The Associated Facilities are funded through separate funding by PGCIL. The line shall pass through some forest areas for which PGCIL shall design, implement and monitor the same as per due diligence procedures adopted from ESPP of PGCIL.

7.4 Location

245.

Table 7.1: Locational details for Substations

Table 7.1 provides Locational details of each substation.

В.	HVDC Bipole link between Western Region	Figure No.	Location of Substation							
	and Southern Region									
B1	Proposed ±800 kV HVDC Station at Raigarh	7.2	21°51'30" N							
	(Chhattisgarh).		83°20'50" E							
B2	Proposed ±800 kV HVDC Station at Pugalur	7.3	10°49´39.6"N							
	(Tamil Nadu).		77°32´01.1"E							
B3	Proposed ±320 kV HVDC Station at Trichur	7.4	10° 32' 55.8" N							
	(Kerala)		76° 16' 12.4'' E							





Figure 7.3: HVDC Station at Pugalur





Figure 7.3: HVDC Station at Trichur

8.0 DESCRIPTION OF EXISTING ENVIRONMENT

246. The proposed ADB funding scope involves three substations, i.e. Proposed ±800 kV HVDC Station at Raigarh (Chhattisgarh), Proposed ±800 kV HVDC Station at Pugalur (Tamil Nadu), and Proposed ±320 kV HVDC Station at Trichur (Kerala). The substations are located in Chhattisgarh, Tamil Nadu and Kerala state respectively.

8.1 Chhattisgarh State

8.1.1 Raigarh

247. Raigarh is located at 21.9°N 83.4°E. It has an average elevation of 215 metres. The total geographical area of the district is 6527.44 square kilometer. It is surrounded by Jashpurnagar district in the north, Mahasamund district in the south, the state Odisha border in the North-East and South-east.

Physiography

248. In the northern region of Raigarh you will find slightly rugged topography with ridges and isolated hills of Cuddapah which run towards the North West and south east direction. The southern portion of Gharghoda tahsil is slightly hilly. The Kamthi Sandstones make up the low hills here and are covered with fairly dense jungle. The plains that are in the south of Raigarh are unnoticeably sloping to the south and forms a part of the Mahanadi valley which consists of rich paddy fields.

Climate

249. The weather in Raigarh varies during different months. In the summer the temperature can vary from 29.5 to 49°C and lasts during the months from March to May. The temperature during this pre-monsoon period increases rapidly during the night and day. It's usually extremely dry during this time. During the monsoon which last from June to September, the maximum temperature is 38.0°C in the month of June and in the month of September the temperature goes down to 24.5°C. At times, the monsoon also extends up to mid October. Even though the temperature drops to 17.1°C during the nights of October, the official winter season starts from December and goes on to the month of February. The coolest months are from December to January with the minimum temperature going down to 13.2°C.

Water Resources

250. The main rivers found in this district are the Kelo, Mand, and Mahanadi rivers. The Mand and Kilo are tributary rivers of the Mahanadi River. The Kelo River is an incredibly important source of water in the district of Raigarh as it runs through the forest and irrigates the agricultural lands. It is also a very important drinking water source for those living in Raigarh. The Mand river in Raigarh is 174km and it originates from the north part of the Manpat plane of the Sarguja district. It runs about seven km. away from Sardenga of Dharmjaigarh tehsil and proceeds to enter the Gharghoda, Raigarh tehsil, later; it finally joins the Mahanadi river near Chandrapur area of Janjgir – Champa district.

Mineral Resources

251. Raigarh district is full of major minerals like Coal, Quartzite, Limestone and Dolomite and

minor minerals like linestone, Murram, Clay and Normal Stone. As a result of which some mineral-based industry can also be seen in the district.

Soil

252. Major soils of Raigarh district are Entisol (Bhata-gravely), Inceptisol (Matasi-Sandyloam), Alfisols (Dorsa-clayloam), Vertisols (Kanhar-clayey), Others (Sandy).

Ecological Resources

253. The recorded forest area of the district is 2544 sq.km. which is 35.9 % of the district's geographical area.

Human and Economic Development

254. In 2011, Raigarh had population of 1,493,984 of which male and female were 750,278 and 743,706 respectively out of which 1,247,682 is rural and 246,302 is urban population.

Existing Industrial Status

255. Table 8.1 provides details of the industries in the district.

Table 6.1. Industry details					
SNo	Head	Unit	Particulars		
1.	Registered Industrial Unit	No.	9,699		
2.	Total Industrial Unit	No.	9,699		
3.	Registered Medium & Large Unit	No.	43		
4.	Estimated Avg. No. Of Daily Worker Employed In Small	No.	19,000		
	Scale Industries				
5.	Employment In Large And Medium Industries	No.	1,380		
6.	No. Of Industrial Area	No.	1		
7.	Turnover Of Small Scale Ind.	In Lacs	10,000.00		
8.	Turnover Of Medium & Large Scale Industries	In Lacs	45,00,000.00		

Table 8.1:Industry details

Source: DIC, Raigarh

Hazard Profile of Chhattisgarh

256. According to GSHAP (Global Seismic Hazard Assessment Program) data, the state of Chhattisgarh falls in a region of low seismic hazard with the exception being moderate hazard in areas along the Maharashtra and Andhra Pradesh state borders. As per the 2002 Bureau of Indian Standards (BIS) map, this state also falls in Zones II & III. Historically, parts of this state have experienced seismic activity in the M4.0 range.

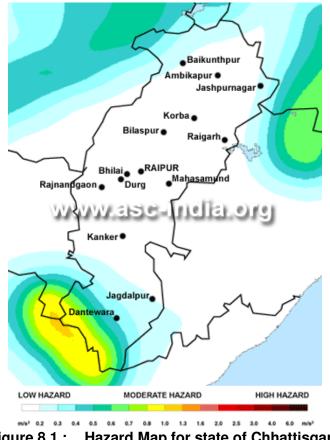


Figure 8.1 : Hazard Map for state of Chhattisgarh

Protected Area

257. None of the proposed substation subprojects are located inside or near the designated core and/or buffer zones of national parks, sanctuaries, biosphere reserves, and reserved forests.

8.2 Tamil Nadu State

8.2.1 Tiruppur (Pugalur)

258. Tiruppur district has been carved out of Coimbatore and Erode districts in the year 2008 by making it as the 32nd district of Tamil Nadu and one among the ten Well industrialised and economically developed districts of Tamil Nadu. Tiruppur is located at 11°06'27"N 77°20'23"E / 11.1075°N 77.3398°E Geographical area of Tiruppur district is 5186.34 square kilometers.

Physiography

259. Tiruppur District is an inland district in the Southern Part of Peninsula. It is bounded on the north by the Erode District, on the east by the Karur and Dindigul districts, on the south by the Dindigul district and Kerala State, on the west by the Coimbatore district. It is located at about 500 Km southwest of Chennai, the capital of Tamil Nadu. It is one of the fastest developing cities and seventh largest city in Tamil Nadu. The nearest domestic airport is in Coimbatore.

Climate

260. Tiruppur has a salubrious climate the temperature never goes to extreme levels. March, April and May are the summer months in Tiruppur. During summer there will be mild showers and the temperature will not be very high. The winter season is September to January. June, July and August are the monsoon months for Tiruppur. During monsoon the temperature will be low and the city receives a few mild showers. Tiruppur receives rainfall mainly due to the southwest monsoon.

Water Resources

261. The main rivers of the district are the Noyyal and Amaravathi, the tributaries of Cauvery flowing towards east, the Palar and Nallar river and other small rivers flowing towards west. The main rivers are Amaravathi, Noyyal, Palar, Nallar, Chinnar.

Mineral Resources

262. Tiruppur district is not endowed with any remarkable mineral wealth. Major minerals like limestone, soap stone, quartz, & Feldspar occurs in this district in small quantities. Minor minerals rough stone, gravel, brick earth, & granite also occurs in this district. Availability of huge quantities lime stone in Ettimadai & Valaiyar area of Madukkarai Block has helped the growth of cement industries in Madukkarai.

Soil

263. The major soils found are black soil, red soil.

Ecological Resources

264. The recorded forest area of the district is 2544 sq.km. which is 35.9 % of the district's geographical area.

Human and Economic Development

265. In 2011, Tiruppur had population of 2,479,052 of which male and female were 1,246,159 and 1,232,893 respectively out of which 957,941 is rural and 1,521,111 is urban population.

Existing Industrial Status:

266.	Table 8.2 provides details about Tiruppur district.
	Table 8.2: Industry details

SNo	Head	Unit	Particulars		
1.	Registered Industrial Unit - MSMES	No.	7068		
2.	Estimated Avg. No. of Daily Worker Employed In	No.	200000		
	Small Scale Industries (Registered)				
3.	No. Of Industrial Area	No.	7		

Source: MSME

Hazard Profile of Tamil Nadu

267. According to GSHAP data, the state of Tamil Nadu falls mostly in a region of low seismic hazard with the exception of western border areas that lie in a low to moderate hazard zone. Puducherry lies in a low hazard region. As per the 2002 Bureau of Indian Standards (BIS) map, Tamil Nadu & Puducherry fall in Zones II & III as shown in Figure 8.2. Historically, parts of this region have experienced seismic activity in the M5.0.

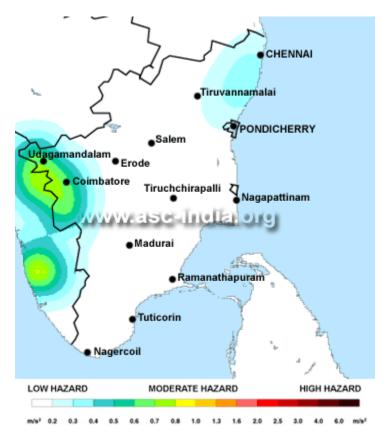


Figure 8.2: Hazard Map for State of Tamil Nadu

Protected Area

268. None of the proposed substation subprojects are located inside or near the designated core and/or buffer zones of national parks, sanctuaries, biosphere reserves, and reserved forests.

8.3 Kerala State

8.3.1 Trichur (Thrissur)

269. The District is located in the Central part of Kerala and lies between latitude 10°10' and 10°46' and longitude 76°0' and 76°55'. The District is bounded by Malappuram and Palakkad Districts in the North, Ernakulam and Idukki Districts in the South, Arabian Sea in the West and Coimbatore District of Tamilnadu and palakkad District of Kerala in the East. The District has an area of 302919 Ha, which constitute 7.8% of the total area of the State.

Physiography

270. The District is divided into three natural regions, viz., Low Land, Mid-Land and Highland regions. Kodungallur, Thalikkulam, Mathilakam and Chavakkad Blocks belong to the low land region, Irinjalakuda, Cherpu, Anthikkad, Thrissur, Puzhakkal, Mullassery, Kunnamkulam, Chowannur Blocks belong to mid-land region and Chalakudy, Ollukkara, Kodakara and Pazhayannur Blocks belong to High Land regions.

Climate

271. The district has a tropical humid climate with an oppressive hot season and plentiful and fairly assured seasonal rainfall. The hot season from March to May is followed by the south-west monsoon season from June to September. October and November are the post-monsoon season. The rains stop by the end of December and the rest of the period is generally dry. On an average, there are 124 rainy days (days with rainfall of 2.5 mm or more in a year. The average daily maximum temperature in March & April, which are generally the hottest months, is about 31 C in the coastal regions and 36 C in the interior. The air is highly humid throughout the year, the relative humidity being generally over 70%, But in the interior regions, the afternoon humidity's during the period of December to March, are between 40 to 50%. Winds are generally lights to moderate and they strengthen in the monsoon season. In the south-west monsoon season the winds are mainly westerly or south westerly. During the rest of the year winds are mainly north easterly to easterly in the mornings and blow from direction between south-west and north-west in the afternoons.

Water Resources

272. The Periyar, the Chalakudy, the Karuvannur and the Ponnani are the chief rivers in the district. All these rivers which have their origin in the mountains on the east, flow westwards and discharge into the sea.

Mineral Resources

273. The District is not rich in Mineral resources except for clay and sand. Major minerals found are Granite and Minor minerals found are Laterite and Brick Clay.

Soil

274. The soils in Thrissur district are Laterite, Brown hydromorphic, River alluvium coastal soil and Forest Loam.

Ecological Resources

275. The recorded forest area of the district is 1068 sq.km. which is 35.22 % of the district's geographical area.

Human and Economic Development

276. In 2011, Thrissur had population of 3,121,200 of which male and female were 1,480,763 and 1,640,437 respectively out of which 1,024,794 is rural and 2,096,406 is urban population.

Existing Industrial Status:

SNo	Head	Unit	Particulars
1.	Registered Industrial Unit	No.	28290
2.	Total Industrial Unit	No.	29940
3.	Registered Medium & Large Unit	No.	11
4.	Estimated Avg. No. Of Daily Worker Employed In Small Scale Industries	No.	5
5.	Employment In Large And Medium Industries	No.	5892
6.	No. Of Industrial Area	No.	5 DA/DP & 8 MIE

277. Table 8.3 provided industry details of the Thissur dictirct:

Hazard Profile of Kerala

According to GSHAP data, the state of Kerala falls in a region of low to moderate 278. seismic hazard while the same for the Lakshadweep islands yet is undefined under GSHAP. As per the 2002 Bureau of Indian Standards (BIS) map, Kerala also falls in Zones II & III while Lakshadweep lies in Zone III Figure 8.3. Historically, parts of this state have experienced seismic activity in the M5.0 range.

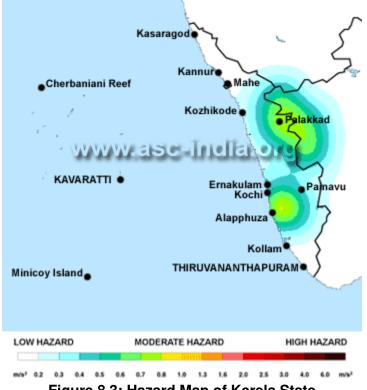


Figure 8.3: Hazard Map of Kerela State

Protected Area

279. None of the proposed substation subprojects are located inside or near the designated core and/or buffer zones of national parks, sanctuaries, biosphere reserves, and reserved forests.

9.0 ANTICIPATED ENVIRONMENTAL IMPACTS AND MITIGATION MEASURES

9.1 **Project's Area of Influence**

280. The project's area of influence covers the primary project sites i.e. three substations. The associated facilities consist of transmission lines that will not be funded by ADB. The section describes the direct impacts result from the following subprojects as follows:

Substations:

- Establishment of Raigarh HVDC Stn <u>+</u>800kV with 6000 MW HVDC terminals.
- Establishment of Pugalur HVDC Stn +800kV with 6000 MW HVDC terminals.
- <u>+</u>320kV, 2000 MW VSC based HVDC terminal at North Trichur.

Associated Facilities - Transmission Lines

- Transmission line between proposed ± 800 kV HVDC Raigarh proposed Pugalur ±800 HV DC substation– 1840 kms approximately
- Transmission Line between proposed ±800 kV Pugalur substation (Tamil Nadu) proposed ±320 kV North Trichur substation - 210 kms approximately (Overhead Transmission line section).
- Transmission Line between proposed ±800 kV Pugalur substation (Tamil Nadu) proposed ±320 kV North Trichur substation - 40 kms approximately (Underground Transmission line section).

281. Associated facilities, as defined by ADB's SPS 2009 (Appendix 1, para. 6, p.31), "are not funded as part of the project (funding may be provided separately by the borrower/client or by third parties), and whose viability and existence depend exclusively on the project and whose goods or service are essential for successful operation of the project...".

282. Within this context, the associated facilities consist of transmission lines covered under the scheme.

283. Distance from various receptors such as schools, hospitals, community centers, houses, national highway, temples etc. is give in Table 9.1 below:

No.	Name of Substation	Distance from houses, other facilities	Distance from project site to schools	Distance from project site to Temple etc.	Distance from project site to Community market	Distance from National Highway or major road or railways	Distance from Health Facilities	Type/Use of Land in area
		1	2	3	4	5	6	7
1	Raigarh± 800 kV HVDC substation		2 Kms (Village School)	10 Kms	10 Kms	3 Kms	12 Kms	POWERGRID land
2	Pugalur± 800 kV HVDC substation		Dharapuram 16km	Dharapur am 16km	Dharapuram 16km	SH 500m NH 16km Tiruppur 50km	Tiruppur 50 km	Agricultural land (non irrigated)

Table 9.1: Approximate distance of subprojects from sensitive receptors

No.	Name of Substation	Distance from houses, other facilities	Distance from project site to schools	Distance from project site to Temple etc.	Distance from project site to Community market	Distance from National Highway or major road or railways	Distance from Health Facilities	Type/Use of Land in area
		1	2	3	4	5	6	7
3	Trichur± 320 kV HVDC substation		9 kms (Ramavarmap uram)	2km (Church) 3km (Temple)	2 km (Mannuthy)	2 km (NH-47, Mannuthy Junction)	10 Km (Daya Hospital, Viyyur)	Government Land

9.2 Impacts and mitigation measures due to location and design

284. Environmental impacts of substation projects are localized to proposed or existing substation lands. The availability of right of way for ingress and exit of transmission lines into the substation sites help in planning the effective mitigation measures depending upon the situation of the sites. All possible measures have been taken during the finalization of land for substation. However some residual environmental impacts occur as described below:

(i) Land value depreciation

285. Based on experience, land prices are generally expected to rise in the areas receiving power. However, the proposed substations will have several transmission lines incoming and exiting the site, which pass through unhabitated area, agriculture fields and forests, where the land use is not expected to change in foreseeable future. Therefore, the value of land will not be adversely affected to a significant degree.

286. Table 9.2 Below gives details of land required for substations.

S.No.	Project	Total Land Area (Acres)	Private Land (Acres)	Government/ POWERGRID land (Acres)			
1	Raigarh± 800 kV HVDC substation	80	0	80			
2	Pugalur± 800 kV HVDC substation	130	130	0			
3	Trichur± 320 kV HVDC substation	45	0	45			

Table 9.2: Total land required for subproject

(ii) Historical/cultural monuments/value

287. POWERGRID's policy is to avoid all historical and cultural monuments. The preliminary assessment and finalisation is carried out for site selection in consultation with State revenue authorities and Archaeological Survey of India (ASI). It has been ensured that substation sites have been selected such that no cultural or historical monuments are coming in the proposed sites. The Section-4 of Indian Treasure Trove Act, 1878 as amended in 1949 as followed by ESPP provides for procedures to be followed in case of finding of any treasure, archaeological artefacts etc. during evacuation for foundations.

(iii) Encroachment into precious ecological areas

288. The substation sites are selected on barren lands where there is no forest or ecologically-sensitive areas such as national park and sanctuaries in the vicinity. There will be

no impact on ecological areas.

(iv) Encroachment into other valuable lands

289. There will be minimal impacts on adjoining agricultural lands that will be restricted during the construction phase. There is no loss of land and not adversely affect the land holding in the adjoining area.

(v) Interference with other utilities and traffic

290. There will be negligible interference with other utilities and traffic in the area during construction of substations. The substations have been planned in a way that they will not interfere with the traffic, aviation and utilities in the area.

(vi) Interference with drainage pattern

291. There is no interference in drainage pattern in the area as the design of the substation will ensure proper drainage in the area.

(vii) Explosion/fire hazards

292. During the survey and site selection for sub-stations, it has been ensured that these are kept away from oil/gas pipelines and other sites with potential for creating explosions or fires.

(viii) Accelerated use of resources for short-term gains

293. The project components will not be making use of any natural resources occurring in the area during construction and operation. The construction materials shall come from factories while the excavated soil shall be used for backfilling to restore the surface. Thus, the project shall not cause any accelerated use of resources for short term gains.

(ix) Endangering of species

294. No endangered species of flora and fauna are found to exist within the areas affected by the subproject component. Table 9.3 provides details about distances of national parks/Wildlife Sanctuary from project components, if any:

S. No.	Sub-Project	Nearest Aerial Distance	Wildlife Sanctuary/ National Park
1	Raigarh± 800 kV HVDC substation	33 kms	Debrigarh Wildlife Sanctuary
2	Pugalur± 800 kV HVDC substation	60 kms	Vellode Wildlife Sanctuary
3	Trichur± 320 kV HVDC substation	11 Kms	Peechi-Vazhani Wildlife Sanctuary

 Table 9.3: Distance from WLS and National Parks for subprojects

(x) Promoting undesirable rural-to urban migration

295. The subproject components will not result to loss of land holdings that would normally trigger migration. Hence, there is no possibility of any migration.

9.3 Impacts and mitigation measures during construction phase

(i) Clearing of vegetation

296. There will be no clearing required at the proposed substation sites. POWERGRID will provide construction crews with alternative fuels at the construction sites as a precaution against collection of fuel wood from nearby areas.

(ii) Uncontrolled silt runoff

297. The proposed projects involves only small scale excavation for equipment foundations that will be re-filled with mostly all the excavated material, therefore, uncontrolled silt run off is not expected. POWERGRID takes all possible efforts to avoid placing of tower in the river bed while crossing the river. In case, complete avoidance is not possible, due precaution to minimize impact on river ecology shall be undertaken. However, we don't forsee any major impact on river ecology and aquatic flora and fauna as the construction phase of such activity shall be limited to some days only. Apart from these measures like construction during lean period, dredging by using anti-turbidity technology, driver pre-cast pile technique etc shall be used to reduce all possible impact on aquatic flora and fauna.

(iii) Erosion hazards due to inadequate provision for resurfacing of exposed areas

298. Adequate measures are taken to re-surface the area where excavation works are done. Topsoil disturbed during the development of site will be used to restore the surface of the platform. Infertile and rocky material will be dumped at carefully selected dumping areas and used as fill in the equipment foundations.

299. Impacts on air quality, noise level and vehicular emissions are not major issues with transmission project, their control and management measures have been mentioned in the EMP and protection of environment is a part of contract conditions (Annexure-3). Similarly, in case of excess waste, most of these (about 80-90%) is used for refilling and balance is disposed off properly on designated place identified in consultation with the local community or land owner.

(iv) Nuisance to nearby properties

300. During the site selection, due care was taken to keep the substations away from settlements. Further, all the construction activities will be undertaken through the use of small mechanical devices such as tractors and manual labour, therefore, nuisance to nearby properties from the use of heavy equipment and vehicles, if any, is not expected.

(v) Interference with utilities, traffic and blockage of access way

301. Access to the site will be along existing roads or village paths. No major construction of roads will be required at the proposed substation sites either during construction or as a part of maintenance procedures.

(vi) Inadequate resurfacing for erosion control

302. Adequate steps shall be taken to resurface the area after construction of the substation.

(vii) Inadequate disposition of borrow areas

303. Equipment foundations involve excavations on small scale basis and the excavated soil is utilized for back-filling. In case of sub-stations, the sites generally are selected in such a way that the volume of cutting is equal to the volume of filling to avoid borrow areas. Therefore, acquisition and/or opening of borrow area is not needed.

(viii) Protection of worker's health and safety

304. Provisions for workers' health and safety will be guided by the Safety Regulations/Safety Manual of POWERGRID, and included in tender documents. Various aspects such as, work and safety regulations, workmen's compensation, insurance are adequately covered under the General Conditions of Contract (GCC) or Erection Conditions of Contract (ECC) which is part of bidding documents.

305. As a deterrent or to minimize accidents during construction, a provision in the contract has been added that stipulates a fine or penalty of INRs 10 lakhs for each accidental death and INR 1.0 lakh per any injury incurred and is deducted from the contractor's payment and paid to the deceased or affected family (see **Annexure 3**, ESPP and EMP as part of the Contract Document).

306. POWERGRID has a dedicated unit to oversee all health and safety aspects of their projects under the Operations Service Department. POWERGRID has framed guidelines/checklist for workers' safety as its personnel are exposed to live EHV apparatus and transmission lines. These guidelines/checklists include work permits and safety precautions for work on the transmission lines both during construction and operation (see **Annexure 4**, Health and Safety Checklist and Safety Plan). This is monitored regularly by site in-charge and corporate Operations Services.

307. In addition, training will be conducted to the workers on fire-fighting and safety measures. Safety tools like helmet, safety belt, gloves etc. will be provided to workers in accordance with the Safety Manual. First aid facilities will be made available to workers, and doctors will be called in from nearby towns when necessary. The number of outside (skilled) labourers is expected to be about 25-30 people per group.

308. The remaining workforce of unskilled labourers will be comprised of local people. Workers are also covered by the statutory *Workmen (Compensation) Act.* Regular health checkups will be conducted for construction workers. The construction sites and construction workers' houses will be disinfected regularly, if required. In order to minimize/checking of spread of socially transmitted diseases such as HIV/AIDS, etc. POWERGRID will conduct awareness building programs on such issues for the construction workers.

9.4 Impacts and mitigation measures during operation phase

(i) O&M staff/skills less than acceptable resulting in variety of adverse effects

309. The O&M program in POWERGRID is normally implemented by substation personnel for both the transmission lines and substations. The supervisors and managers entrusted with O&M responsibilities are trained for necessary skills and expertise in handling these aspects. A monthly preventive maintenance program will be carried out to disclose problems related to cooling oil, gaskets, circuit breakers, vibration measurements, contact resistance, condensers, air-handling units, electrical panels and compressors. Any sign of soil erosion is also reported

and rectified. Monitoring results are published monthly, including a report of corrective action taken, and a schedule for future action.

(ii) Noise and vibration nuisance

310. The equipment installed at substations are mostly static and are designed to keep the noise level within the permissible limits of 85 dB as per Indian standards 7194. POWERGRID had monitored noise/sound levels at different places in and at around reactor and transformer. The noise levels reported during normal operating conditions ranged from 60 dB to 70 dB at 2 m from the equipment. Actual noise levels measured at perimeters of existing substations are 20-30 dB.

311. To contain the noise levels within the permissible limits in case of exceedences, measures such as providing sound and vibration dampers, and rectification of equipment will be undertaken. Planting of sound-absorbing species like Casuarinas, tamarind, and Neem will be done at the substations to reduce the sound level appreciably. It was reported that a belt of trees dense enough can reduce noise levels by as much as 6-8 dB for every 30 m-width of woodland.⁵

(iii) Escape of polluting materials

312. Equipment that will be installed at substations are static in nature and do not generate any fumes or waste materials.

(iv) Blockage of wildlife passage

313. There are no wildlife areas in the vicinity of the proposed substations. The areas are not migration path of wildlife, therefore, the possibility of disturbance to wild life passage is nil/ remote.

(v) Environmental aesthetics

314. POWERGRID plants trees at and around their substations to buffer the visual effects and to provide better living conditions.

(vi) Exposure to electromagnetic fields (EMF)

315. There have been some concerns about possible increased risk of cancer from exposure to electromagnetic radiation from overhead transmission lines and researches have been undertaken worldwide. A World Health Organization (WHO) review was held in 1996 as part of an international EMF Project and concluded that, "from the current scientific literature, there is no convincing evidence that exposure to radiation field shortens the life span of humans or induces or promotes cancer."

316. No EMF exposure guidelines have been drawn in India although exposure guidelines have been drawn up outside of India such as the State Transmission Lines Standards and Guidelines (USA), International Commission on Non-Ionizing Radiation Protection (ICNIRP); US National Council on Radiation, the American Conference on Government and Industrial Hygienist (ACGIH).

⁵ R. E. Leonard and S. B. Parr, "Tree as a Sound Barrier," Journal of Forestry, 1970.

317. The magnetic field below 400 kV overhead power transmission lines is estimated at a maximum value of 40 μ T. The ICNIRP guidelines present limiting exposure to EMFs, although it adds that the levels quoted should not be interpreted as distinguishing 'safe' from 'unsafe' EMF levels. The ICNIRP guideline for the general public (up to 24 hours a day) is maximum exposure levels of 1,000 mG or 100 μ T.

318. A study carried out by Central Power Research Institute (CPRI) on POWERGRID lines reveals that the EMF about 1 m above ground near a 400 kV single circuit transmission line range from $3-7.2 \,\mu\text{T}$ in the ROW.

319. The impact of EMF is also dependent on the duration of exposure and therefore no significant adverse impact is envisaged. POWERGRID complies with international norms for field strength limits which are certified by Power Technologies Inc, USA.

320. POWERGRID is following the approved international standards and design, which are absolutely safe. Based on the studies carried out by different countries on the safety of EHV lines in reference to EMF effects, POWERGRID has also carried out such studies with the help of PTI, USA and CPRI, Bangalore on their design. The studies inferred that POWERGRID design are safe and follow the required international standard. Because of issues relating to need to ensure health and safety relating to the line such as fire safety, safe voltages on metallic parts of buildings, and safety clearances to avoid flashover, the substations are planned away from any residential properties and as such the potential for EMF effects to occur will be further diminished.

(vii) Hazardous Waste Disposal

321. Waste batteries and transformer oil will be disposed of through lead waste re-processors in accordance with the provisions of CPCB as per Batteries (Management and Handling) Rules, 2001 and Hazardous Waste (Management, Handling, Trans-boundary Movement) Rules 2009 issued by MoEF&CC, Government of India. Procedure for disposal of used/ waste oil and used batteries is specified in the ESPP.

(viii) Sulphur Hexafluoride (SF₆) Leakage

322. SF₆ is a non-toxic greenhouse gas used as a dielectric in circuit breakers, switch gear, and other electrical equipment. As regard control of SF₆ leakage, it may be noted that the present standard of SF₆ gas leakage from GIS substation is 0.5% per year. This aspect has been adequately addressed in tender document under clause 4.9 of Technical Specification of GIS.

"The maximum SF_6 gas leakage shall not exceed 0.5% (half percent) per year for the whole equipment and for any individual gas compartment separately. The SF_6 gas leakage should not exceed 0.5% per year and the leakage rate shall be guaranteed for at least 10 years."

10.0 ANALYSIS OF ALTERNATIVES

323. At the system planning stage itself one of the factors that govern the evolution of system is the possible infringement with the forest. Wherever such infringements are substantial, different alternative options are considered. The site selection criteria followed by POWERGRID is detailed below:

324. POWERGRID shall conduct due diligence for these associated facilities as per the ESPP and Government of India and state (s) regulatory requirements. Hence the impacts and mitigation measures will only be prescribed for substations.

325. Several options of substation sites were studied in detail by POWERGRID and site options that offered the best option were considered. Mostly government land is preferred for construction of substation.

10.1 Substation site selection

326. It has always been the endeavour of the POWERGRID to minimize resettlement and rehabilitation by using government land wherever possible for its infrastructure development. In the absence / non-availability of government land private land may be selected but to minimize the social impact associated with land loss, POWERGRID has a well developed process of selection of site for new substation apart from reducing the extent of land requirement through improvement in design and other parameters.

327. The site for the construction of Sub-Station is selected by the POWERGRID after studying the different alternatives keeping in view its principles of avoidance and minimization of social impacts where the land acquisition has been limited to bare minimum. A comprehensive analysis is carried out by a team comprising representatives of Engg (CC), ESMD (CC), Engg (RHQ) and construction site. Weight age is given to the various parameters which are often site specific and due consideration is as follows:

- Access to roads, railheads etc,
- Availability of corridor for incoming and outgoing lines;
- Soil type;
- Type of land viz Govt, revenue, private land, agricultural land;
- Social impacts such as number of families getting affected;
- Cost of compensation and extent of rehabilitation.
- Proposed substation site does not involve any human rehabilitation.
- Any monument of cultural or historical importance is not affected by the substation site.
- The substation land does not create any threat to the survival of any community with special reference to tribal community.
- The substation site does not affect any public utility services like playgrounds, schools, other establishments, etc.
- The substation site is not located inside or adjacent to boundary of any sanctuaries, national park, etc.
- The substation site does not infringe with area of natural resources.

328. In the instant project also, the substation site for Pugalur has been selected after assessment of three different alternatives by a committee comprising of representatives from Site, RHQ, ESMD and Engineering, keeping view the principles of avoidance, minimization and

mitigation of ESPP, at Sirukinar village on Dharapuram – Kangeyam State Highway, Tiruppur district.

10.1.1 Evaluation of substation sites

329. Table 10.1 provides details of type of lands being proposed for the new substations. Table 10.2 provides Locational details of the substation sites.

Table 10.1 Type of lands for substations

S.No.	Proposed substation	Type of land
1	Raigarh± 800 kV HVDC substation	POWERGRID land
2	Pugalur± 800 kV HVDC substation	Private Land
3	Trichur± 320 kV HVDC substation	Government Land (Agricultural university)

- Raigarh± 800 kV HVDC substation: Land for Substation is available in the existing substation. No fresh land is to be acquired for construction of 800 kV HVDC Raigarh Substation.
- Pugalur± 800 kV HVDC substation: Land for Substation is being purchased on willing buyer willing seller basis from private land owners.
- Trichur± 320 kV HVDC substation: Land is being taken from Kerala Agricultural University (Govt Land). Land Transfer is under process.

Table 10.2	Locational Ana	vsis for HVDC	Transmission	substations
		y 313 101 114 DO	1141131111331011	Substations

No	Description	±800 kV HVDC Raigarh Substation	±800 kV HVDC Pugalur Substation	±320 kV HVDC Trichur Substation
1	Land Details			
1.1.	Area of land	80 Acres	130 acres (approx)	45 acres (approx)
а				
1.b	Slope/Plain Land	Slope Land	Plain barren land	Undulated
1.c	Approximate Amount of land cutting required	To be ascertained	To be ascertained	To be ascertained
2.	Owner Ship of land (Private/Forest/ Other Government Department/Other)	POWERGRID Land	Private	Government
3.	Private land (in ha.)			
	(i) Agriculture :-a) Irrigatedb)Non – irrigated	POWERGRID Land	Non irrigated	Non irrigated
	(ii) Non - Agriculture/ Private Waste land / barren.	NA	Barren & rocky land	NA
	(iii) House or Building: g) Residential h) Non – Residential	NA	NA	NA
4.	Distance from Nearest (With name)			
4.a	River (Name/Distance)	Mand River – 10 km	Above 2 km (Amaravati)	Bharathapuzha : 34 km
4.b	Highway	7 km	SH: 500 m & NH:16 km	NH-47 : 2 km
4.c	Forest Area	30 Km(Gharghoda Road)	Nil	Peechi: 15 km
4.d	Village / town	Village : 1-2 km (Tarkela / Bansiya) Town: 10 km (Raigarh)	Dharapuram 16 km	Vellanikkara Panchayat – Trichur Town 10 km
4.e	Market/Area of Economic Activity	10 km (Raigarh)	Dharapuram 16 km	Mannuthy 2 km
5.	Road accessibility	Available via Village Tarkela	SH 500 m	NH-47 : 2 km
6.	EHV Line Passing Near By (Distance)	2 km	About 5 km	About 500 m
7.	HT line Passing Near By	3 km	(Udumalpet – Salem 400kV TL)	(Trichur Kochi 400kV TL)
8.	No. of Forest Trees :- g) Trees to be felled h) Trees to be lopped	NIL	Mostly bushes no valuable trees	Mostly bushes no valuable trees
9.	No. of private trees	NIL	NIL	NIL
	 (vii) ruit Trees: g) Trees to be felled h) Trees to be lopped 	NIL	NIL	NIL
	(viii)	NIL	NIL	NIL

No	Description	±800 kV HVDC Raigarh Substation	±800 kV HVDC Pugalur Substation	±320 kV HVDC Trichur Substation
	Non - Fruit Trees:			
	g) Trees to be felled			
	h) Trees to be lopped			
10.	Distance from coastal/hilly area	NA	300 km	27 km
11.	Distance from cultivated area	0.5 km	about 3 km	500 m
				(Within KAU Campus)
12.	Altitude of Substation	262.30 m	310 m (approx)	Around 70 m (approx)
13.	Nearest distance from airport/national& international	Nearest Airport is Raipur	Coimbatore 90 km	Nedumbassery Airport :
	boundaries	which is 250 km from Raigarh	Runaway 70 km (aerial	47 km
			distance)	
14.	Distance from nearest religious or archaeological sites	More than 25 Km	Religious places:	Religious place-
			Dharapuram 16 kms	Thrissur Pooram Temple -10
			Archaeological sites: Nil	km .
			-	Archaeological sites: Nil

10.2 Environmental Criteria for Route Selection for Associated facilities

330. POWERGRID takes into consideration the following environmental criteria in selecting the optimum route:

- The route of the proposed transmission lines does not involve any human rehabilitation.
- Any monument of cultural or historical importance is not affected by the route of the transmission line.
- The proposed route of transmission line does not create any threat to the survival of any community with special reference to Tribal Community.
- The proposed route of transmission line does not affect any public utility services like playgrounds, schools, other establishments, etc.
- The line route does not pass through any sanctuaries, national park, etc.
- The line route does not infringe with area of natural resources.

331. To achieve this, POWERGRID undertakes route selection for individual transmission lines in close consultation with representatives from the MoEF&CC and the Department of Revenue. Although under national law, POWERGRID has the right of way to put a tower in private land (Section 63 of the Electricity Act 2003) yet alternative alignments are considered keeping in mind the site/route selection criteria to avoid environmentally sensitive areas and settlements at execution stage.

332. As a rule, alignments are generally sited 10-15 km away from major towns, whenever possible, to account for future urban expansion. Similarly, forests are avoided to the extent possible, and when not possible, a route is selected in consultation with the local Divisional Forest Officer, that causes minimum damage to existing forest resources. Alignments are selected to avoid wetlands and unstable areas, national parks and sanctuaries, both for financial and environmental reasons.

333. The route alignment study for the associated transmission lines is under progress and the study shall be done as per provisions of POWERGRID's ESPP which is in line with ADB SPS 2009 and best route shall be finalized taking into consideration the Environmental criteria. The IEE will be prepared by POWERGRID for this associated line and will be disclosed on the POWERGRID website and shared with ADB for comments.

11.0 INFORMATION DISCLOSURE, CONSULTATION, AND PARTICIPATION

334. Public consultation/information is an integral part of the project implementation. Public is informed about the project at every stage of execution. During survey, POWERGRID's site officials meet people and inform them about the routing of transmission lines. During the construction, every individual, on whose land tower is erected and people affected by ROW, is consulted.

335. Aside from this, public consultation using different techniques like public meeting, small group meeting, and informal meeting following the POWERGRID's ESPP shall also be carried out during different activities of project cycle. During such consultation, the public will be informed about the project in general and in particular about the following:

- Complete project plan (i.e., its route and terminating point and substations, if any, in between);
- POWERGRID design standards in relation to approved international standards;
- Health impacts in relation to EMF;
- Measures taken to avoid public utilities such as school, hospitals, etc.;
- Other impacts associated with transmission lines and POWERGRID's approach to minimizing and solving them;
- Land acquisition details, proposed R&R measures and compensation packages in line with POWERGRID's policy; and,
- Trees and crop compensation process.

336. POWERGRID will provide relevant environmental information, including information from the above documents in a timely manner, in an accessible place and in a form and local language(s) understandable to affected people and other stakeholders.

337. Public meetings were also organized along the routes of transmission lines (see **Table 11.1**). To get the maximum participation during the Public Consultation Program, a notice was served well in advance to the villagers (see **Annexure 5**, **Details of public consultation**, **Plate A for photographs**). The details of lines and its importance were explained to the villagers. The villagers including the Village Panchayat representatives and POWERGRID representative participated in the program.

338. The program was arranged in an interactive way and queries like crop compensation, route alignment, etc. were addressed. Most of the participants were small farmers and were worried about their land through which the transmission line will pass. They were informed that POWERGRID will not acquire their land for construction of transmission lines. Only towers will be spotted in their fields where they can do farming without any fear because the tower height is very high and even tractor can pass below the tower.

339. Moreover, it was explained that there is no risk of passing current from the transmission line as there is foolproof system of earthing for towers. The consultation process was appreciated by the villagers and were happy to know about the transparent policy of POWERGRID for the execution of the project and promised to extend their cooperation during construction of the transmission line. The process of such consultation and its documentation shall continue during project implementation and even during O&M stage.

Transmission Line	Date of meeting	No. of villagers who attended	Name of Village	Remarks
Ajmer(New) -	15.07.2015	14	Bambloo	Village Panchayat
Bikaner(New)	15.07.2015	12	Mundsar	representatives, farmers,
765 kV D/c line	15.07.2015	15	Sajanvasi	teachers and others attended
	15.07.2015	23	Anvilyasar	the meeting.
	15.07.2015	17	Somna	Compensation for Crops/trees,
	16.07.2015	18	Bhavala	utilization of road path were
	16.07.2015	13	Paliyawas	main concerns which were
	16.07.2015	17	Alniyawas	clarified during meeting.
Bikaner(New) -	13.07.2015	14	Haripura	Village Panchayat
Moga(PG) 765	13.07.2015	13	Malarkhera	representatives, farmers,
kV D/c line	13.07.2015	18	Dablikala	teachers and others attended
	13.07.2015	14	Rampura Materia	the meeting. Compensation for Crops/trees,
	14.07.2015	15	Pallu	were main concerns which were
	14.07.2015	13	Sui	clarified during meeting.
	14.07.2015	13	Nathwana	chaimed damig meeting.
	14.07.2015	14	Khari	-
	23.07.2015	13	Rori Kapura	-
	23.07.2015	08	Mallan	-
	23.07.2015	14	Behbal Kalan	-
	24.07.2015	13	Sekha Kalan	
	24.07.2015	11	Kotla Mehar	-
	24.07.2010		Wala	
	24.07.2015	12	Bargari	
Bikaner(New) -	14.07.2015	11	Jamsar	Village Panchayat
Bikaner(RVPN)				representatives, farmers,
400 kV D/c				teachers and others attended the
(Quad) line				meeting.
				Compensation for Crops/trees,
				were main concerns which were
				clarified during meeting.

Table 11.1 Details of public consultation along the proposed transmission lines

12.0 GRIEVANCE REDRESS MECHANISM

340. Grievance redressal is normally built in the process of crop and tree compensation. However, other complaints and/or concerns related to environmental aspect and the overall project's environmental performance will also be governed by this grievance redress mechanism. The contact person is the POWERGRID's head of project at the project site.

341. Generally for the compensation of crops and trees, a notice under the Indian Telegraph Act is served to the affected land owners informing that the proposed transmission line is being routed through the property of the individual concerned. A copy of said notice is further issued to the Revenue Officer, who has been authorized by the State Government for the purpose of assessment/valuation and disbursement of compensation to the affected parties (refer to **Figure 12.1** for POWERGRID's procedure on tree and crop compensation).

342. However, the owner is given a chance to substantiate the claim if he is not satisfied with the assessment. If the owner is not satisfied, he/she is allowed to access the higher authority for any grievance towards compensation that is generally addressed in an open forum and in the presence of many witnesses. Process of spot verification and random checking by the District Collector (DC) or its authorized representative also provides forum for raising the grievance towards any irregularity/complaint. Apart from this, POWERGRID officials also listen to the complaints of affected farmers and the same are forwarded to revenue official to do what is needed.

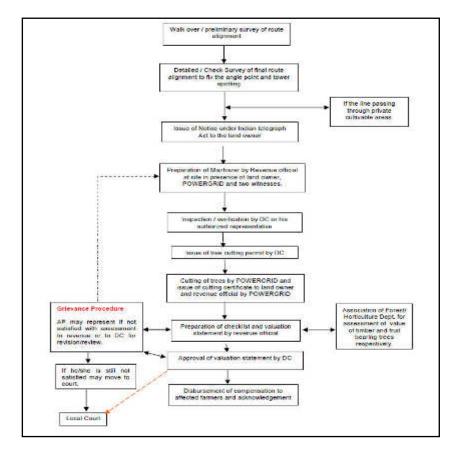


Figure 12.1 Tree/Crop Compensation Process in POWERGRID

343. For substation that will involve land acquisition, a Grievance Redress Committee (GRC) will be set up consisting of POWERGRID staff, representatives of local authorities, affected persons (APs), *Gram Panchayat* or any well-reputed person as mutually agreed by with the local authorities and APs.

344. Local people particularly the APs are informed about the existence of GRC during the consultation process. Meeting of the GRC shall be convened within 15 days of receiving a grievance for its discussion/solution. GRC aims to complete its decision within 45-90 days of receiving the grievance.

345. In these projects, land for Ajmer, Moga, Raigarh, North Trichur and Bikaner is either Government land/ POWERGRID land for which GRC shall not be required. Only for Pugalur Substation, land shall be purchased from private land owners.

13.0 ENVIRONMENTAL MANAGEMENT PLAN

13.1 Institutional Mechanism for Mitigation and Monitoring Requirements

346. Monitoring is a continuous process for POWERGRID at all the stages of its project cycle. Aside from the site managers reviewing the progress on a daily basis, regular project review meetings will be held at least on a monthly basis which will be chaired by the Executive Director of the region wherein apart from construction issues, the environmental aspects of the projects are discussed and remedial measures taken, wherever required. The exceptions of these meetings will be submitted to the Directors and Chairman and Managing Director of POWERGRID. The progress of various ongoing projects is also informed to the Board of Directors. Following is the organization support system for proper implementation and monitoring of the environmental and social management plan. **Figure 13.1** shows the organization support structure at POWERGRID.

a) Corporate Level

347. An Environmental Management Cell at corporate level was created within POWERGRID in 1992 and subsequently upgraded to an Environment Management Department (EMD) in 1993 and in 1997 it has been further upgraded to Environment and Social Management Department (ESMD). A brief description of ESMD's responsibilities includes:

- Advising and coordinating RHQs and Site to carry out environmental and social surveys for new projects.
- Assisting RHQs and site to finalize routes of entire power transmission line considering environmental and social factors that could arise en-route
- Help RHQs and Site to follow-up with the state forest offices and other state departments in expediting forest clearances and the land acquisition process of various ongoing and new projects
- Act as a focal point for interaction with the MoEF&CC for expediting forest clearances and follow-ups with the Ministry of Power.
- Imparts training to POWERGRID's Regional Head Quarters (RHQs) &Site officials on environment and social issues and their management plan.

b) Regional Level

348. At each Regional Office, POWERGRID has an Environmental and Social Management Cell (ESMC) to manage environmental and social issues and to coordinate between ESMD at the Corporate level and the Construction Area Office (CAO). The key functions of ESMC include:

- Advising and coordinating field offices to carry out environmental and social surveys for new projects envisaged in the Corporate Investment Plan
- Assisting the ESMD and CAOs to finalize routes of entire power T/L considering the environmental and social factors that could arise en-route
- To follow-up forest clearances and land acquisition processes with state forest offices and other state departments for various ongoing and new projects
- Acting as a focal point for interaction with the ESMD and CAOs on various environmental and social aspects.

c) Site Office

349. At the Construction Area Office (CAO) level, POWERGRID has made the head of the site responsible for implementing the environmental and social aspects of project and is known as the Environmental and Social Management Team (ESMT). Key functions of the ESMT are:

- Conduct surveys on environmental and social aspects to finalize the route for the power transmission projects
- Conduct surveys for the sites being considered for land acquisition
- Interact with the Forest Departments to make the forest proposal and follow it up for MoEF&CC clearance.
- Interact with Revenue Authorities for land acquisition and follow it up with Authorized Agencies for implementation of Social Management Plan (SMP)
- Implementation of Environment Management Plan (EMP) and SMP
- Monitoring of EMP and SMP and producing periodic reports on the same.

350. POWERGRID is well equipped to implement and monitor its environment and social management plans.

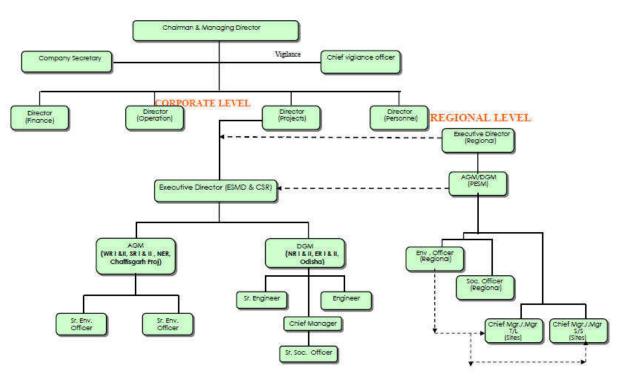


Figure 13.1 Organizational support structure for EMP implementation and monitoring

351. As regards monitoring of impacts on ecological resources particularly in Forest, Sanctuary or National Park, it is generally done by the concerned Divisional Forest Officer, Chief Wildlife Warden and their staff as part of their normal duties. A monitoring system (done by the Forest Department) is also in place for compensatory forests established as part of the Project. An Environment Management Plan (EMP) including monitoring plan for all possible environmental and social impact and its proper management is given in **Table 13.1**. Since many

provisions of EMP are to be implemented by the contractor, monitoring of EMP implementation is included in the contract document.

13.2 Environmental Monitoring and Management Plan

352. A comprehensive and a detailed Environment Management Plan (EMP) including monitoring plan for proper mitigation is given in table for all identified environmental and social impacts has been enclosed with the subject IEE which shall be implemented during various stages of project.

353. The environment monitoring reports (EMR) will be prepared by POWERGRID semi annually as per agreed format for previous loans and submitted to ADB for review. POWERGRID is well equipped to implement and monitor its environment and social management plans.

13.3 Institutional Mechanism for Reporting and Review

354. POWERGRID, through the PMU, will be responsible for internal monitoring of EMP implementation, and will forward semi-annual progress reports of the components financed by ADB to ADB and the GoI (if required). The reports will cover EMP implementation with attention to compliance and any needed corrective actions. Ongoing consultation measures will be incorporated in the EMP.

355. Construction contractors will be responsible for the implementation of mitigation measures during the construction stage⁶. The IEE will be made publicly available by POWERGRID on its website.

356. ADB will (i) review and endorse updates of IEE (if needed) and EMPs before contracts are finalized and work begins; (ii) review environmental monitoring reports; and (iii) officially disclose environmental safeguards documents on its website as necessary.

357. Periodic review by corporate ESMD and higher management including review by POWERGRID CMD of all environmental issues will be undertaken to ensure that EMP and other measures are implemented at site. Annual review by independent auditor under the ISO: 14001 shall also be undertaken for compliance of agreed policy and management plan.

⁶ As per POWERGRID policy, provisions of ESPP and EMP are included in contract/bidding documents and already explained in Clause no. 5.3 (viii)

Table 13.1 Environmental Management Plan (EMP) and Monitoring Plan

Project activity /stage	Potential impact	Proposed mitigation measure	Parameter to be monitored	Measurement and frequency	Institutional responsibility	Implementation schedule
Pre-constructionLocationoftransmissiontowerstowersandtransmissionlinealignmentanddesignEquipmentspecificationsandanddesignparameters	Exposure to safety related risks Release of chemicals and gases in receptors (air,	Setback of dwellings to overhead line route designed in accordance with permitted level of power frequency and the regulation of supervision at sites. PCBs not used in substation transformers or other project facilities or equipment.	Tower location and line alignment selection with respect to nearest dwellings Transformer design	Setback distances to nearest houses - once Exclusion of PCBs in transformers stated in tender specification -	POWERGRID	Part of tower siting survey and detailed alignment survey and design Part of tender specifications for the equipment
	water, land)	Processes, equipment and systems not to use chlorofluorocarbons (CFCs), including halon, and their use, if any, in existing processes and systems should be phased out and to be disposed of in a manner consistent with the requirements of the Government	Process, equipment and system design	once Exclusion of CFCs stated in tender specification – once Phase out schedule to be prepared in case still in use – once	POWERGRID	Part of tender specifications for the equipment Part of equipment and process design
Transmission line design	Exposure to electromagnetic interference	Transmission line design to comply with the limits of electromagnetic interference from overhead power lines	Electromagnetic field strength for proposed line design	Line design compliance with relevant standards - once	POWERGRID	Part of detailed alignment survey and design
Substation location and design	Exposure to noise	Design of plant enclosures to comply with noise regulations.	Expected noise emissions based on substation design	Compliance with regulations - once	POWERGRID	Part of detailed siting survey and design

Project activity	Potential	Proposed mitigation	Parameter to be	Measurement and	Institutional	Implementation
/stage	impact	measure	monitored	frequency	responsibility	schedule
Location of transmission towers and transmission line alignment and design	Impact on water bodies and land	Consideration of tower location at where they could be located to avoid water bodies or agricultural land.	Tower location and line alignment selection (distance to water and/or agricultural land)	Consultation with local authorities and land owners - once	POWERGRID	Part of tower siting survey and detailed alignment survey and design
	Social inequities	Careful route selection to avoid existing settlements	Tower location and line alignment selection (distance to nearest dwellings or social institutions)	Consultation with local authorities and land owners - once	POWERGRID	Part of detailed tower siting and alignment survey and design
		Minimise need to acquire agricultural land	Tower location and line alignment selection (distance to agricultural land)	Consultation with local authorities and land owners - once	POWERGRID	Part of detailed tower siting and alignment survey and design
Involuntary resettlement or land acquisition	Social inequities	Compensation paid for temporary/ permanent loss of productive land as per LAA & its process	RAP implementation	Consultation with affected parties – once in a quarter	POWERGRID	Prior to construction phase
Encroachment into precious ecological areas	Loss of precious ecological values/ damage to precious species	Avoid encroachment by careful site and alignment selection	Tower location and line alignment selection (distance to nearest designated ecological protection area)	Consultation with local forest authorities - once	POWERGRID	Part of detailed siting and alignment survey /design
Transmission line through forestland	Deforestation and loss of biodiversity	Avoid encroachment by careful site and alignment selection	Tower location and line alignment selection (distance	Consultation with local authorities - once	POWERGRID	Part of detailed siting and alignment

Project activity /stage	Potential impact	Proposed mitigation measure	Parameter to be monitored	Measurement and frequency	Institutional responsibility	Implementation schedule
		Minimise the need by using existing towers, tall towers and RoW, wherever possible	to nearest protected or reserved forest)	Consultation with local authorities and design engineers - once		survey/design
		Obtain statutory clearances from the Government	Statutory approvals from Government	Compliance with regulations – once for each subproject		
Encroachment into farmland	Loss of agricultural productivity	Use existing tower footings/towers wherever possible	Tower location and line alignment selection	Consultation with local authorities and design engineers - once	POWERGRID	Part of detailed alignment survey and design
		Avoid siting new towers on farmland wherever feasible	Tower location and line alignment selection	Consultation with local authorities and design engineers - once		Part of detailed siting and alignment survey /design
		Farmers compensated for any permanent loss of productive land	Design of Implementation of Crop Compensation (based on affected area)	Consultation with affected parties – once in a quarter		Prior to construction phase
		Farmers/landowners compensated for significant trees that need to be trimmed/ removed along RoW.	Design of Implementation of Tree compensation (estimated area to be trimmed/removed)	Consultation with affected parties – once in a quarter		Prior to construction phase
			Statutory approvals for tree trimming /removal	Compliance with regulations – once for each subproject		Part of detailed siting and alignment survey /design
Noise related	Nuisance to neighbouring properties	Substations sited and designed to ensure noise will not be a nuisance.	Noise levels	Noise levels to be specified in tender documents - once	POWERGRID	Part of detailed equipment design

Project activity /stage	Potential impact	Proposed mitigation measure	Parameter to be monitored	Measurement and frequency	Institutional responsibility	Implementation schedule
Interference with drainage patterns/Irrigation channels	Flooding hazards/loss of agricultural production	Appropriate siting of towers to avoid channel interference	Tower location and line alignment selection (distance to nearest flood zone)	Consultation with local authorities and design engineers - once	POWERGRID	Part of detailed alignment survey and design
Escape of polluting materials	Environmental pollution	Transformers designed with oil spill containment systems, and purpose-built oil, lubricant and fuel storage system, complete with spill cleanup equipment.	Equipment specifications with respect to potential pollutants	Tender document to mention specifications - once	POWERGRID	Part of detailed equipment design /drawings
		Substations to include drainage and sewage disposal systems to avoid offsite land and water pollution.	Substation sewage design	Tender document to mention detailed specifications - once	POWERGRID	Part of detailed substation layout and design /drawings
Explosions/Fire	Hazards to life	Design of substations to include modern fire control systems/firewalls. Provision of fire fighting equipment to be located close to transformers.	Substation design compliance with fire prevention and control codes	Tender document to mention detailed specifications - once	POWERGRID	Part of detailed substation layout and design /drawings
Construction	L					
Equipment layout and installation	Noise and vibrations	Construction techniques and machinery selection seeking to minimize ground disturbance.	Construction techniques and machinery	Construction techniques and machinery creating minimal ground disturbance - once at the start of each construction phase	POWERGRID (Contractor through contract provisions)	Construction period
Physical	Disturbed	Construction activities on	Timing of start of	Crop disturbance –	POWERGRID	Construction
construction	farming activity	cropping land timed to avoid	construction	Post harvest as	(Contractor	period

Project activity /stage	Potential impact	Proposed mitigation measure	Parameter to be monitored	Measurement and frequency	Institutional responsibility	Implementation schedule
		disturbance of field crops (within one month of harvest wherever possible).		soon as possible but before next crop - once per site	through contract provisions)	
Mechanized construction	Noise, vibration and operator safety, efficient operation	Construction equipment to be well maintained.	Construction equipment – estimated noise emissions	Complaints received by local authorities - every 2 weeks	POWERGRID (Contractor through contract provisions)	Construction period
	Noise, vibration, equipment wear and tear	Turning off plant not in use.	Construction equipment – estimated noise emissions and operating schedules	Complaints received by local authorities - every 2 weeks	POWERGRID (Contractor through contract provisions)	Construction period
Construction of roads for accessibility	Increase in airborne dust particles	Existing roads and tracks used for construction and maintenance access to the line wherever possible.	Access roads, routes (length and width of new access roads to be constructed)	Use of established roads wherever possible - every 2 weeks	POWERGRID (Contractor through contract provisions)	Construction period
	Increased land requirement for temporary accessibility	New access ways restricted to a single carriageway width within the RoW.	Access width (meters)	Access restricted to single carriageway width within RoW - every 2 weeks	POWERGRID (Contractor through contract provisions)	Construction period
Temporary blockage of utilities	Overflows, reduced discharge	Temporary placement of fill in drains/canals not permitted.	Temporary fill placement (m ³)	Absence of fill in sensitive drainage areas - every 4 weeks	POWERGRID (Contractor through contract provisions)	Construction period
Site clearance	Vegetation	Marking of vegetation to be removed prior to clearance, and strict control on clearing activities to ensure minimal	Vegetation marking and clearance control (area in m ²)	Clearance strictly limited to target vegetation - every 2 weeks	POWERGRID (Contractor through contract	Construction period

Project activity /stage	Potential impact	Proposed mitigation measure	Parameter to be monitored	Measurement and frequency	Institutional responsibility	Implementation schedule
		clearance.			provisions)	
Trimming/cutting of trees within RoW	Fire hazards	Trees allowed growing up to a height within the RoW by maintaining adequate clearance between the top of tree and the conductor as per the regulations.	Species-specific tree retention as approved by statutory authorities (average and maximum tree height at maturity, in meters)	Presence of target species in RoW following vegetation clearance – once per site	POWERGRID (Contractor through contract provisions)	Construction period
	Loss of vegetation and deforestation	Trees that can survive pruning to comply should be pruned instead of cleared.	Species-specific tree retention as approved by statutory authorities	Presence of target species in RoW following vegetation clearance – once per site	POWERGRID (Contractor through contract provisions)	Construction period
		Felled trees and other cleared or pruned vegetation to be disposed of as authorized by the statutory bodies.	Disposal of cleared vegetation as approved by the statutory authorities (area cleared in m ²)	Use or intended use of vegetation as approved by the statutory authorities – once per site	POWERGRID (Contractor through contract provisions)	Construction period
Wood/vegetation harvesting	Loss of vegetation and deforestation	Construction workers prohibited from harvesting wood in the project area during their employment, (apart from locally employed staff continuing current legal activities).	Illegal wood /vegetation harvesting (area in m ² , number of incidents reported)	Complaints by local people or other evidence of illegal harvesting - every 2 weeks	POWERGRID (Contractor through contract provisions)	Construction period
Surplus earthwork/soil	Runoff to cause water pollution, solid waste disposal	Soil excavated from tower footings disposed of by placement along roadsides, or at nearby house blocks if requested by landowners.	Soil disposal locations and volume (m ³)	Acceptable soil disposal sites - every 2 weeks	POWER GRID (Contractor through contract provisions)	Construction period
Substation	Loss of soil	Fill for the substation	Borrow area siting	Acceptable borrow	POWERGRID	Construction

Project activity /stage	Potential impact	Proposed mitigation measure	Parameter to be monitored	Measurement and frequency	Institutional responsibility	Implementation schedule
construction		foundations obtained by creating or improving local water supply ponds or drains, with the agreement of local communities.	(area of site in m ² and estimated volume in m ³)	areas that provide a benefit - every 2 weeks	(Contractor through contract provisions)	period
Substation construction	Water pollution	Construction activities involving significant ground disturbance (i.e. substation land forming) not undertaken during the monsoon season.	Seasonal start and finish of major earthworks	Timing of major disturbance activities - prior to start of construction activities	POWERGRID (Contractor through contract provisions)	Construction period
Site clearance	Vegetation	Tree clearances for easement establishment to only involve cutting trees off at ground level or pruning as appropriate, with tree stumps and roots left in place and ground cover left undisturbed.	Ground disturbance during vegetation clearance (area, m ²) Statutory approvals	Amount of ground disturbance - every 4 weeks Statutory approvals for tree clearances – once for each site	POWERGRID (Contractor through contract provisions) POWERGRID (Contractor through contract	Construction period Construction period
Tower construction – disposal of surplus earthwork/fill	Waste disposal	Excess fill from tower foundation excavation disposed of next to roads or around houses, in agreement with the local community or landowner.	Location and amount (m ³)of fill disposal	Appropriate fill disposal locations - every 2 weeks	provisions) POWERGRID (Contractor through contract provisions)	Construction period
Storage of chemicals and materials	Contamination of receptors (land, water, air)	Fuel and other hazardous materials securely stored above high flood level.	Location of hazardous material storage; spill reports (type of material spilled, amount (kg or m ³) and action taken to	Fuel storage in appropriate locations and receptacles - every 2 weeks	POWERGRID (Contractor through contract provisions)	Construction period

Project activity	Potential	Proposed mitigation	Parameter to be	Measurement and	Institutional	Implementation
/stage	impact	measure	monitored	frequency	responsibility	schedule
			control and clean up spill)			
Construction schedules	Noise nuisance to neighbouring properties	Construction activities only undertaken during the day and local communities informed of the construction schedule.	Timing of construction (noise emissions, [dB(A)])	Daytime construction only - every 2 weeks	POWERGRID (Contractor through contract provisions)	Construction period
Provision of facilities for construction workers	Contamination of receptors (land, water, air)	Construction workforce facilities to include proper sanitation, water supply and waste disposal facilities.	Amenities for Workforce facilities	Presence of proper sanitation, water supply and waste disposal facilities - once each new facility	POWERGRID (Contractor through contract provisions)	Construction period
Encroachment into farmland	Loss of agricultural productivity	Use existing access roads wherever possible Ensure existing irrigation facilities are maintained in working condition	Usage of existing utilities Status of existing facilities	Complaints received by local people /authorities - every 4 weeks	POWERGRID (Contractor through contract provisions)	Construction period
		Protect /preserve topsoil and reinstate after construction completed	Status of facilities (earthwork in m ³)			
		Repair /reinstate damaged bunds etc after construction completed	Status of facilities (earthwork in m ³)			
	Social inequities	Compensation for temporary loss in agricultural production	Implementation of Crop compensation (amount paid, dates, etc.)	Consultation with affected parties – once in a quarter	POWERGRID	Prior to construction
Uncontrolled erosion/silt runoff	Soil loss, downstream siltation;	Need for access tracks minimised, use of existing roads. Limit site clearing to work areas	Design basis and construction procedures (suspended solids in receiving waters;	Incorporating good design and construction management practices – once	(Contractor through contract	Construction period

Project activity /stage	Potential impact	Proposed mitigation measure	Parameter to be monitored	Measurement and frequency	Institutional responsibility	Implementation schedule
		Regeneration of vegetation to stabilise works areas on completion (where applicable) Avoidance of excavation in wet season Water courses protected from siltation through use of bunds and sediment ponds	in m ² ; amount of bunds constructed [length in meter, area in m ² , or volume in m ³])	for each site		
Nuisance to nearby properties	Losses to neighbouring land uses/ values	Contract clauses specifying careful construction practices.	Contract clauses	Incorporating good construction management practices – once for each site	POWERGRID (Contractor through contract provisions)	Construction period
		As much as possible existing access ways will be used.	Design basis and layout	Incorporating good design engineering practices – once for each site		
		Productive land will be reinstated following completion of construction	Reinstatement of land status (area affected, m ²)	Consultation with affected parties – twice – immediately after completion of construction and after the first harvest		
	Social inequities	Compensation will be paid for loss of production, if any.	Implementation of Tree/Crop compensation (amount paid)	Consultation with affected parties – once in a quarter	POWERGRID	Prior to construction
Inadequate siting of borrow areas	Loss of land values	Existing borrow sites will be used to source aggregates, therefore, no need to develop new sources of	Contract clauses	Incorporating good construction management practices – once	POWERGRID (Contractor through contract	Construction period

Project activity	Potential	Proposed mitigation	Parameter to be	Measurement and	Institutional	Implementation
/stage	impact	measure	monitored	frequency	responsibility	schedule
		aggregates		for each site	provisions)	
Health and safety	Injury and sickness of workers and members of the public	Contractprovisionsspecifyingminimumrequirementsforconstruction campsContractor toprepare andimplement ahealthsafety plan.Contractor toarrange forhealthandsafety handsafetytraining	Contract clauses (number of incidents and total lost-work days caused by injuries and sickness)	Contract clauses compliance – once every quarter	POWERGRID (Contractor through contract provisions)	Construction period
Inadequate construction stage monitoring	Likely to maximise damages	sessions Training of POWERGRID environmental monitoring personnel Implementation of effective environmental monitoring and reporting system using checklist of all contractual environmental requirements Appropriate contact clauses to ensure satisfactory implementation of contractual environmental mitigation measures.	Training schedules Respective contract checklists and remedial actions taken thereof. taken Compliance report related to environmental aspects aspects for the contract the	Number of programs attended by each person – once a year Submission of duly completed checklists of all contracts for each site - once Submission of duly completed compliance report for each contract - once	POWERGRID	Routinely throughout construction period
Operation and Ma						
Location of transmission towers and transmission line alignment and design	Exposure to safety related risks	Setback of dwellings to overhead line route designed in accordance with permitted level of power frequency and the regulation of supervision at sites.	Compliance with setback distances ("as-built" diagrams)	Setback distances to nearest houses – once in quarter	POWERGRID	During operations
Equipment submerged	Contamination of receptors	Equipment installed above the high flood level (HFL) by	Substation design to account for HFL		POWERGRID	During operations

Project activity /stage	Potential impact	Proposed mitigation measure	Parameter to be monitored	Measurement and frequency	Institutional responsibility	Implementation schedule
under flood	(land, water)	raising the foundation pad.	("as-built" diagrams)			
Oil spillage	Contamination of land/nearby water bodies	Substation transformers located within secure and impervious sump areas with a storage capacity of at least 100% of the capacity of oil in transformers and associated reserve tanks.	Substatio bunding (Oil sump) ("as-built" diagrams)	Bunding (Oil sump) capacity and permeability - once	POWERGRID	During operations
Inadequate provision of staff/workers health and safety during operations	Injury and sickness of staff /workers	Careful design using appropriate technologies to minimise hazards Safety awareness raising for staff. Preparation of fire emergency action plan and training given to staff on implementing emergency action plan	Usage of appropriate technologies (lost work days due to illness and injuries) Training/awareness programs and mock drills	Preparedness level for using these technologies in crisis – once each year Number of programs and percent of staff /workers covered – once each year	POWERGRID	Design and operation
		Provide adequate sanitation and water supply facilities	Provision of facilities	Complaints received from staff /workers every 2 weeks		
Electric Shock Hazards	Injury/mortality to staff and public	Careful design using appropriate technologies to minimise hazards	Usage of appropriate technologies (number of injury incidents, lost work days)	Preparedness level for using these technologies in crisis – once a month	POWERGRID	Design and Operation
		Security fences around substations	Maintenance of fences	Report on maintenance –		

Project activity /stage	Potential impact	Proposed mitigation measure	Parameter to be monitored	Measurement and frequency	Institutional responsibility	Implementation schedule
/stage	impact	Barriers to prevent climbing on/dismantling of transmission towers	Maintenance of barriers	every 2 weeks		Schedule
		Appropriate warning signs on facilities	Maintenance of warning signs			
		Electricity safety awareness raising in project areas	Training /awareness programs and mock drills for all concerned parties	Number of programs and percent of total persons covered – once each year		
Operations and maintenance staff skills less than acceptable	Unnecessary environmental losses of various types	Adequate training in O&M to all relevant staff of substations and transmission line maintenance crews. Preparation and training in the use of O&M manuals and standard operating practices.	Training/awareness programs and mock drills for all relevant staff	Number of programs and percent of staff covered – once each year	POWERGRID	Operation
Inadequate periodic environmental monitoring.	Diminished ecological and social values.	Power Grid staff to receive training in environmental monitoring of project operations and maintenance activities.	Training/awareness programs and mock drills for all relevant staff	Number of programs and percent of staff covered – once each year	POWERGRID	Operation
Equipment specifications and design parameters	Release of chemicals and gases in receptors (air, water, land)	Processes, equipment and systems using cholofluorocarbons (CFCs), including halon, should be phased out and to be disposed of in a manner consistent with the requirements of the Government.	Process, equipment and system design	Phase out schedule to be prepared in case still in use – once in a quarter	POWERGRID	Operations
Transmission line	Exposure to	Transmission line design to	Required ground	Ground clearance	POWERGRID	Operations

Project activity /stage	Potential impact	Proposed mitigation measure	Parameter to be monitored	Measurement and frequency	Institutional responsibility	Implementation schedule
maintenance	electromagnetic interference	comply with the limits of electromagnetic interference from overhead power lines	clearance (meters)	- once		
Noise related	Nuisance to neighbouring properties	Substations sited and designed to ensure noise will not be a nuisance.	Noise levels (dB(A))	Noise levels at boundary nearest to properties and consultation with affected parties if any – once	POWERGRID	Operations
SF6 management	Emission of most potent GHG causing climate Change	Reduction of SF6 emission through awareness, replacement of old seals. Proper handling and storage by controlled inventory and use enhance recovery and applying new technologies to reduce leakage.	Leakage and Gas density/level	Continuous monitoring	POWERGRID	Operations

358. None of the project components is in environmentally-sensitive areas. Careful route selection has minimized involvement of forest area to the extent possible but could not be completely avoided due to terrain and other reasons such as strip plantation along road and canal crossing. No major impact on wildlife is envisaged as the forest is not the habitat of any endangered or endemic species of fauna and flora.

359. The project will not result in any long-term significant adverse impacts. Minimal environmental impacts are anticipated, mostly during construction. These can be mitigated successfully by implementing the EMP with estimated costs for implementation. Environmental and social benefits of the project and long-term investment program objectives outweigh the temporary negative impacts. Overall, the environmental impacts associated with project are mainly limited to the construction period and can be mitigated to an acceptable level by implementation of recommended measures and by best engineering and environmental practices.

360. The route of transmission lines and substation sites avoided any sanctuary or protected areas and other environmentally-sensitive areas. Best available technology and best management practices are built-in to the project design. The proposed project was categorized as "Category B". As noted in the IEE document, all project components will be implemented and monitored in line with the Environmental and Social Policy and Procedures of Power Grid Corporation of India Limited, which is in line with ADB SPS (2009).

ANNEXURE-1

(BUDGET ESTIMATE)

1. Ajmer(New) – Bikaner(New) 765 kV D/c

Total line length: 262.613 Kms.

Α.	Mitigation Measures/Compensation	Area (ha)	Rs. (in lakhs)
1	Compensation towards Compensatory Afforestation (0 Ha X 2 X Rs. 1,40,000)	0	0
2	Compensation towards Net present value (0 Ha X Rs. 10,43,000)		0
3	Compensation towards Crops (Non-forest area)		1313.07
4	(Rs. 5,00,000 per Km) Compensation for PTCC (262.613 Km x Rs. 50,000/-)		131.3065
(A)			1444.37
В.	Implementation Monitoring & Audit		
a.	Man-power involved for EMP implementation & Monitoring in entire route of Transmission lines (Rs.10,000/-x 262.613 Kms.)		26.2613
b.	Independent Audit (LS) if needed		5
(B)	a+b		31.2613
C .	Contingent cost 3% (A)+(B) Total Cost (A+B+C)		44.27 1519.90
			1313.30

2. Bikaner(New) – Moga(PG) 765 kV D/c

Line Length: 366.226 Kms

Α.	Mitigation Measures/Compensation	Area (ha)	Rs. (in lakhs)
1	Compensation towards Compensatory Afforestation (4.8 Ha X 2 X Rs. 1,40,000)	4.8	13.44
2	Compensation towards Net present value (4.8 Ha X Rs. 10,43,000)		50.064
3	Compensation towards Crops (Non-forest area) (Rs. 5,00,000 per Km)		1827.55
4	Compensation for PTCC (366.226 Km x Rs. 50,000/-)		183.113
(A)			2074.16

В.	Implementation Monitoring & Audit	
a.	Man-power involved for EMP implementation & Monitoring in entire route of Transmission lines (Rs.10,000/-x 366.226 Kms.)	36.6226
b.	Independent Audit (LS) if needed	5
(B)	a+b	41.6226
C .	Contingent cost 3% (A)+(B)	63.47
	Total Cost (A+B+C)	2179.26

3. Bikaner(New) - Bikaner(RVPN) 400 kV D/c (Quad)

Line Length : 25.803 kms

Α.	Mitigation Measures/Compensation	Area	Rs. (in lakhs)
1	Compensation towards Compensatory Afforestation (0 Ha X 2 X Rs. 1,40,000)	0	0
2	Compensation towards Net present value (0 Ha X Rs. 10,43,000)		0
3	Compensation towards Crops (Non-forest area) (Rs. 5,00,000 per Km)		129.02
4	Compensation for PTCC (25.803 Km x Rs. 50,000/-)		12.9015
(A)			141.92
В.	Implementation Monitoring & Audit		
a.	Man-power involved for EMP implementation & Monitoring in entire route of Transmission lines (Rs.10,000/-x 25.803 Kms.)		2.5803
b.	Independent Audit (LS) if needed		5
(B)	a+b		7.5803
C .	Contingent cost 3% (A)+(B)		4.48
	Total Cost (A+B+C)		153.98

ANNEXURE-2

(TREE/CROP COMPENSATION)

Procedure for tree/crop compensation

In exercise of the powers vested with Power Grid Corporation of India Limited (POWERGRID) under Indian telegraph Act'1885, part 3, section 10 to 19 conferred under section 164 of the Electricity Act 2003 through Gazette by India, extra ordinary dated 24th Dec. 2003, has the authority to place and maintain transmission lines under over along or across and posts in or upon, any immoveable property. As per the provisions of Indian Telegraph Act1885 Part III Section 10 (b) which prohibits acquisition of any rights other than that of use only, land for tower and right of way is not acquired and agricultural activities are allowed to continue. However, as per clause 10 (d) of same act stipulates that the user agency shall pay full compensation to all interested for any damages sustained during the execution of said work. Accordingly, POWERGRID pays compensation to land owners towards damages if any to trees or crop during implementation of transmission project as well as during Operation and maintenance phase. The procedure followed for such compensation is as follows:

POWERGRID follows the principle of avoidance, minimization and mitigation in the construction of line in agricultural field having crop due to inherent flexibility in phasing the construction activity and tries to defer construction in cropped area to facilitate crop harvesting. However, if it is unavoidable and is likely to affect project schedule, compensation is given at market rate for standing crops. All efforts are also taken to minimize the crop damage to the extent possible in such cases. As regards trees coming in the Right Of Way (ROW) following procedure is adopted for enumeration:

- 1. All the trees which are coming within the clearance belt of ROW on either side of the center line are identified and marked/numbered from one AP to the other and documented.
- 2. Type, Girth (Measured 1 m. above ground level), approximate height o the tree is also noted for each tree
- Trees belonging o Govt., Forest, Highways and other local bodies may be separately noted down or timely follow up with the concerned authorities for inspection and removal.
- 4. Cashew, Guava, Lemon and other hybrid trees which are not of tall growing nature are not marked for cutting since these trees can be crossed using standard tower extensions if required.

A notice under Indian Telegraph Act is served to the land owners informing that the proposed transmission line is being routed through the property of the individual concerned.

The notice shall contain the particulars of the land, ownership details and the details of the trees/crops inevitability likely to be damaged during the course of the construction of the proposed transmission line and acknowledgement received from land owner. A copy of said notice is further issued to the Revenue Officer, who has been authorized by the State Govt. for the purpose of assessment/valuation and disbursement of compensation to the affected parties.

The revenue officer shall further issue a notice of intimation to the concerned land owner and inspect the site to verify the documents related to the proof of ownership and a detailed Mahazar is prepared for the identified trees and crops inevitability damaged during the course of the construction. For assessing the true value of timber yielding trees help of forest officials is taken and for fruit bearing trees help of Horticulture department is taken.

The Mahazar shall contain the land owner details type of tree/crop, its present age, variety, yielding pattern etc. and the same is prepared at site in the presence of the land owner. These Mahazars are further compiled and a random verification is conducted by the concerned District Collector OR his authorized representative in order to ascertain the assessment carried out by the revenue office is genuine and correct. After this process the District collector issues a tree cutting permit to Power Grid Corporation to enable removal / damage to the standing tree/crop identified in the line corridor.

Once the tree/crop is removed / damaged, POWERGRID shall issue a tree cutting/crop damaged notice to the land owner with a copy to the Revenue Officer to process the compensation payment. Based on the above the compensation payment is generated by means of a computerized programme developed by the National Informatics Center exclusively for this purpose. The detailed Valuation statement thus generated using this programme is verified at various levels and approval of payment of compensation is accorded by the concerned District Collectors.

On approval of compensation, the revenue officer shall further intimate the amount payable to the different land owners and POWERGRID arranges the payment by way of Demand Draft to the affected parties. The payment is further disbursed at the local village office after due verification of the documents in presence of other witnesses.

Procedure exclusively followed in Kerala State:

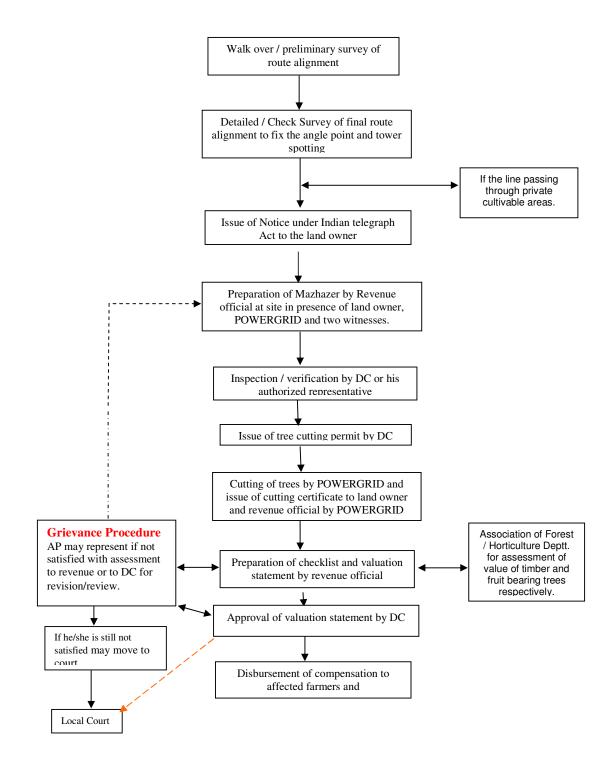
Due to typical demography of Kerala state and presence of several orchards of Coconut and Rubber, State government in consultation with Kerala State Electricity Board (KSEB) have devised a formula for arriving the compensation which is as follows:

Compensation = yield X constant factor X average market value X future age.

The constant factor is to arrive the net return component for the particular variety of tree in line with the annuity ratio slab prescribed for the balance life of the tree. A sample calculation sheet using the said formula to arrive at compensation towards trees / crop is enclosed for ready reference.

Another measure adopted in Kerala to expedite assessment and disbursement by POWERGRID is to appoint an Special Revenue Officer and associated staff on deputation from State Government exclusively for the project under execution. This has helped in timely assessment and distribution of compensation amount to affected farmer. Moreover, it has further contributed in simplifying the process as affected farmer need not to visit revenue official again and again and his case is processed at site quickly.

TREE / CROP COMPENSATION PROCESS



ANNEXURE-3

(ESPP & EMP AS A PART OF CONTRACT DOCUMENT)

Section VIII, Particular Conditions

not exceeding 2% of the cost of construction as may be modified by the Government. The Employer of the establishment is required to provide safety measures at the Buttoling or construction work and other welfare measures, such as Canteens, First-Aid facilities, Ambulance, Housing accommodations for workers near the work place etc. The Employer to whom the Act applies flas to obtain a registration certificate from the Registering Officer appointed by the government.

p) Factories Act 1948: The Act lays down the procedure for approval at plans before setting up a factory, health and safety provisions, welfare provisions, working hours, annual earned leave and rendering information regarding acoidents or dangerous occurrences to designated authorities. It is applicable to premises employing 10 persons or more with aid of power of 20 or more persons without the aid of power engaged in manufacturing process.

GC 22.4.1 Addition of New Clause GC 22.4.1

Protection of Environment

The Contractor shall take all reasonable steps to protect the environment on and off the Site and to avoid damage or ruleance to persons or to property of the public or others resulting from pollution, noise or other causes ansing as consequence of his methods of operation.

During continuance of the Contract, the Contractor and his Subcontractors shall ablde at all times by all existing enactments on environmental protection and rules made thereunder, regulations, notifications and bye-laws of the State or Central Government, or local authorities and any other law, bye-law, regulations that may be passed or notification that may be issued in this respect in future by the State or Central Government or the local authority.

Sallent features of some of the major laws that are applicable are given below:

The Water (Prevention and Control of Rollution) Act. 1974, This provides for the prevention and control of water pollution and the maintaining and restaring of wholesomeness of water. 'Pollution' means such contamination of water or such alterstion of the physical, chemical or biological properties of water or such discharge of any sewage or trade effluent or of any other liquid, gaseous or solid substance into water (whether directly or indirectly) as may, or is likely to, create a nuisance or render such water harmful or injurious to public health or safety, or to domestic, commercial, industrial, agricultural or other legitimate uses, or to the life and health of animals or plants or of aquatic organisms. ×

Ì

7

Ý

¥

2

Ŧ

2

þ

٢

÷

Ç

7

¢'

Ç

Ç

The Air (Prevention and Control of Pollution) Act. 1981, This provides for prevention, control and abatement of air pollution. 'Air Pollution' means the presence in the atmosphere of any 'air pollutant', which means any solid liquid or gaseous substance (including noise) present in the atmosphere in such ognoentration as may be or tend to be injurious to human beings or other living creatures or plants or property or environment.

The Environment (Protection) Act, 1986, This provides for the protection and improvement of environment and for matters connected therewise and the provention of hazards to human beings, other living creatures, plants and property. 'Environment' includes water, air and land and the inter-relationship which exists among and between water, air and land, and human beings, other living creatures, plants, micro-organism and property.

The Public Liability Insurance Act, 1991, This provides for public liability Insurance for the purpose of providing immediate relief to the persons affected by accident occurring while handling hazardous substances and for matters connected herewith or incidental thereto. Hazardous substance means any substance or preparation which is defined as hazardous substance under Environment (Protection) Act; 1986, and exceeding such quantity as may be specified by notification by the Central Government

GC 22.4.2 Addition of New Sub Clause 22.4.2

<u>نان</u>

- (i) The Contractor shall (a) establish an operational system of managing environmental topacts, (b) carry out all the monitoring and mitigation measures set forth in the environment management plan attached to the Particular Conditions as Appendix-I, and (c) ellocate the budget required to ensure that such measures are carried out. The Contractor shall submit to the Employer (quarterly) semi-annual) reports on the carrying out of such measures.
- (ii) The Contractor shall adequately record the conditions of roads, agricultural land and other infrastructure prior to transport of material and construction commencement, and shall folly reinstate pathways, other local infrastructure and agricultural land to atleast their pre-project condition upon construction completion.
- (iii) The Contractor shall undertake detailed survey of the affected persons during transmission line alignment finalization under the Project, where applicable, and

3-17

(iv) The Contractor shall conduct health and safety programme for workers employed under the Contract and shall include information on the risk of sexually transmitted diseases, including HIV/ALDS in such programs.

GC 22.4.3 Addition of New Sub Clause 22.4.3 including its Sub-Clauses

Safety Precautions

GCC 22.4.3.1 The Contractor shall observe all applicable regulations regarding safety on the Site.

Unless otherwise agreed, the Contractor shall, from the commencement of work on Site until taking over, provide:

- a) fencing; lighting, guarding and watching of the Works wherever required, and
- b) temporary roadways, footways, guards and fences which may be necessary for the accommodation and protection of Employer / his representatives and occupiers of adjacent property, the public and others.
- GCC 22.4.3.2 The Contractor shall ensure proper safety of all the workmen, materials, plant and equipment belonging to bim or to POWERGRID or to others, working at the Site. The Contractor shall also be responsible for provision of all safety notices and safety equipment required both by the relevant legislations and the Engineer, as he may deem necessary.
- GCC 22.4.3.3 The Contractor will notify well in advance to the Engineer of his Intention to bring to the Sile any container filled with liquid or paseous fuel or explosive or petroleum substance or such chemicals which may involve hazards. Tee. Engineer shall have the right to prescribe the conditions. under which such container is to be stored, handled and used during the performance of the works and the Contractor shall strictly adhere to and comply with such instructions. The Engineer shall have the right at his sole discretion to inspect any such container or such construction plant/equipment for which material in the container is required to be used and if in his opinion, its use is not safe, he may forbid its use. No claim due to such prohibition shall be entertained by the Owner and the Owner shall not entertain any claim of the Contractor

8-18

2

٥

5

5

÷

÷

•

-.

-

÷

÷

÷

ж. 197

T

towards additional safety provisions/conditions to be provided for/constructed as per the Engineer's Instructions.

Further, any such decision of the Engineer shall not, in any way, absolve the Contractor of his responsibilities and in case, use of such a container or entry thereof into the Site area is forbidden by the Engineer, the Contractor shall use alternative methods with the approval of the Engineer without any cost implication to POWERGRID or extension of work schedule.

- GCC 22.4.3.4 Where it is necessary to provide and/or store petroleum products or petroleum mixtures and explosives, the Contractor shall be responsible for carrying-out such provision and/or storage in accordance with the rules and regulations laid down in Petroleum Act 1934, Explosives Act, 1948 and Petroleum and Carbide of Calcium Manual published by the Chief Inspector of Explosives of India. All such storage shall have prior approval of the Engineer. In case, any approvals are necessary from the Chief Inspector (Explosives) or any statutory authorities, the Contractor shall be responsible for obtaining the same.
- GCC 22.4.3.5 All equipment used in construction and erection by Contractor shall meet indian/international Standards and where such standards do not exist, the Contractor shall ensure these to be absolutely safe. All equipment shall be strictly operated and maintained by the Contractor in accordance with manufacturer's Operation Manual and safety instructions and as per Guidelines/cutes of POWERGRID in this regard.
- GCC 22.4.3.6 Periodical examinations and all tests for all lifting/hoisting equipment & tackles shall be carried-out in accordance with the relevant provisions of Factories Act 1948, Indian Electricity Act 1910 and associated Laws/Rules in force from time to time. A register of such examinations and tests shell be properly maintained by the Contractor and will be promptly produced as and when desired by the Engineer or by the person authorised by him.
- GCC 22:4.3.7 The Contractor shall be fully responsible for the sate storage of his and his Sub-Contractor's radioactive sources in accordance with BARC/DAE Rules and other applicable provisions. All precautionary measures stipulated by BARC/DAE in connection with use, storage and hendling of

8-19

such material will be taken by the Contractor.

GCC 22.4.3.8 The Contractor shall provide suitable safety equipment of prescribed standard to all employees and workmen according to the need, as may be directed by the Engineer who will also have right to examine these safety equipment to determine their suitability, reliability, acceptability and adaptability.

- GCC 22.4.3.9 Where explosives are to be used, the same shall be used under the direct control and supervision of an experiexperienced, qualified and competent person strictly in accordance with the Code of Practice/Rules framed under Indian Explosives Act partaining to handling, storage and use of explosives.
- GCC 22.4.3.10 The Contractor shall provide safe working conditions to all workmen and employees at the Site Including safe means of access, railings, stairs, ladders, scaffoldings etc. The scaffoldings shall be erected under the control and supervision of an experienced and competent person. Fc: erection, good and standard quality of material only shall be used by the Contractor.
- GCC 22.4.3.11 The Contractor shall not interfere or disturb electric fuses, wining and other electrical equipment belonging to the Owner or other Contractors under any circumstances, whatsoever, unless expressly permitted in writing by POWERGRID to handle such fuses, wiring or electrical equipment
- GCC 22.4.3.12 Before the Contractor connects any electrical appliances to any plug or socket belonging to the other Contractor or Owner, he shall:
 - Satisfy the Engineer that the appliance is in good, working condition;
 - Inform the Engineer of the maximum current rating, voltage and phases of the appliances;
 - c. Obtain permission of the Engineer detailing the sockets to which the appliances may be connected.
- GCC 22.4.3.13 The Engineer will not grant permission to connect until to is satisfied that;

Section VIII, Particular Conditions

5

•

- The appliance is in good condition and is fitted with suitable plug;
- b. The appliance is fitted with a suitable cable having two earth conductors, one of which shall be an earthed metal sheath surrounding the cores.
- GCC 22.4.3.14 No electric cable in use by the Contractor/Owner will be disturbed without prior permission. No weight of any description will be imposed on any cable and no latider or similar equipment will rest against or strached to it.
- GCC 22.4.3.15 No repair work shall be carried out on any live equipment. The equipment must be declared safe by the Engineer and a permit to work shall be issued by the Engineer before any repair work is carried out by the Contractor. While working on electric lines/equipment, whether live or dead, suitable type and sufficient quantity of tools will have to be provided by the Contractor to electricians/workmen/officers.
- GCC 22.4.3.16 The Contractors shall employ necessary number of qualified, full time electricians/electrical supervisors in maintain his temporary electrical installation.
- GCC 22.4.3.17 The Contractor employing more than 250 workmenwhether temporary, casual, probationer, regular or permanent or on contract, shall employ at least one full time officer exclusively as safety officer to supervise safety aspects of the equipment and workmen, who will ocordinate with the Project Safety Officer. In case of work being carried out through Sub-Contractors, the Sub-Contractor's workmen/employees will also be considered as the Contractor's employees/workmen for the above purpose.

The name and address of such Safety Officers of the Contractor will be promptly informed in writing to Engineerwith a copy to Safety Officer-In charge before he starts work or immediately after any change of the incumbent of made during currency of the Contract.

GCC 22,4.3.18 in case, any accident occurs during the construction: erection or other associated activities undertaken by the Contractor thereby causing any minor or major or fatal

 $\mathbb{Z}^{1/2}$

Injury to his employees due to any reason, whatsoever, it shall be the responsibility of the Contractor to promptly inform the same to the Engineer in prescribed form and also to all the authorities envisaged under the applicable laws.

- GCC 22.4.3.19 The Engineer shall have the right at his sole discretion to stop the work, if in his opinion the work is being carried out in such a way that it may cause accidents and endanger the safety of the persons and/or properly, and/or equipment. In such cases, the Contractor shall be informed in writing about the nature of hazards and possible injury/accident and he shall comply to remove shortbomings promptly. The Contractor after stopping the specific work can, if fell necessary, appeal against the order of stoppage of work to the Engineer within 3 days of such stoppage of work and decision of the Engineer in this respect shall be conclusive and binding on the Contractor.
- GCC 22.4.3.20 The Contractor shall not be entitled for any damages/compansation for stoppage of work due to safety reasons as provided in para GCC 22.4.3.19 above and the period of such stoppage of work will not be taken as an extension of time for completion of work and will not be the ground for waiver of levy of liquidated damages.
- GCC 22,4.3.21 It is mandatory for the Contractor to observe during the execution of the works, requirements of Safety Rules which would generally include but not limited to following:

Safety Rules

- a) Each employee shall be provided with initial indoctrination regarding safety by the Contractor, so as to enable him to conduct his work in a safe manner.
- b) No employee shall be given a new assignment of work unfamiliar to him without proper introduction as to the hazards incident thereto, both to himself and his fellow employees.
- c) Under no circumstances shall an employee hurry of take unnecessary; chance when working under hazardous conditions.

8-*2*2

2

2:

þ

P)

è

ç

2

æ

÷

ye'

_

.....

-

÷.

- d) Employees must not leave naked fires unattended. Smoking shall not be permitted around fire prone areas and adequate fire fighting equipment shall be provided at crucial location.
- Employees under the influence of any intextcaling beverage, even to the slightest degree shall not be permitted to remain at work.
- f) There shall be a suitable arrangement at every work site for rendering prompt and sufficient first ald to the injured.
- g) The staircases and passageways shall be adequately lighted.
- h) The employees when working around moving machinery, must not be permitted to wear loose gaments. Safety shoes are recommended when working in shops or places where materials or tools are likely to fail. Only experienced workers shall be permitted to go behind guard rails or to clean around energized or moving equipment.
- The employees must use the standard protection equipment intended for each job. Each piece of equipment shall be inspected before and after it is used.
- Requirements of ventilation in underwater working to licensed and experienced divers, use of gum boots for working in slushy or in inundated conditions are essential requirements to be fulfilled.
- In case of rock excavation, blasting shall invariably be done through licensed blasters and other precautions during blasting and storage/transport of charge material shall be observed strictly.
- GCC 22.4.3.22 The Contractor shall follow and comply with all POWERGRID Safety Rules, relevant provisions of applicable laws pertaining to the safety of workmen, employees, plant and equipment as may be prescribed from time to time without any demur, protect or contest or reservations. In case of any discrepancy between statutory requirement and POWERGRID Safety Rules

. 542

referred above, the latter shall be binding on the Contractor unless the statutory provisions are more stringent.

- GCC22.4.3.23 If the Contractor fails in providing safe workind environment as per POWERGRID Safety Rules as continues the work even after being instructed to stop work by the Engineer as provided in para GCC 22.4.3 The above, the Contractor shall promptly pay in POWERGRID, on demand by the Owner, compensation at the rate of Rs.5, 000/- per day of part thereof till the instructions are compiled with and so certified by the Engineer. However, in case of accident taking place causing injury to any individual, the provisions contained in para GCC 22.4.3.24 shall also apply in addition to compensation mentioned in this para.
 - GCC 22.4.3.24 If the Contractor does not take adequate salety precautions and/or falls to comply with the Safety Rules as prescribed by POWERGRID or under the applicable law for the safety of the equipment and plant or for the safety of personnel or the Contractor does not prevent hazardous conditions which cause injury to his own employees or employees of other Contractors of POWERGRID employees or any other person who are sat Site or adjacent thereto, then the Contractor shall as responsible for payment of a sum as indicated below to be deposited with POWERGRID, which will be passed on by POWERGRID to such person or next to kith and kin of the deceased:

a.	Palat mjury or socident causing	Rs. 1,000,000/- 0-
b	Metor injudies or accident causing 35%	Pis 100,000% +-
1	di moni permanent disablement	

Permanent disablement shall have same meaning as indicated in Workmen's Compensation Act. The emount to be deposited with POWERGRID and passed on to the person mentioned above shall be in addition to the compensation payable under the relevant provisions of the Workmen's Compensation Act and rules framed there under or any other applicable laws as applicable from Section VIII. Particular Conditions

time to time. In case the Contractor does not deposit the above mentioned amount with POWERGRID, such amount shall be recovered by POWERGRID from any monies due or becoming due to the Contractor under the contract or any other on-going contract.

3.2"

GCC22.4.3.25 If the Contractor observes all the Safety Rules and Codes, Statutory Laws and Rules during the ourrency of Contract awarded by the Owner and no accident occurs there POWERGRID may consider the performance of the Contractor and award suitable 'ACCIDENT PREE SAFETY MERITORIOUS AWARD' as per scheme as may be announced separately from time to time.

GC 22.6 Emergency Work (GC Clause 22.6)

Replace the words "Otherwise" with "In case such work is not in the scope of the Contractor", in the second last line of second paragraph of GC clause 22.6.

GC 23.3 Supplementing sub-clause GC 23.3

For notification of testing, four weeks shall be deemed as reasonable advance notice.

GC 23.7 Test and Inspection (GC Clause 23.7)

Replace the words "GC Sub-Clause 6.1" with "GC Sub-Clause 46.4", in the last line of GC clause 23.7.

GC 24.4 Replacing Sub-Clause GC 24.4

As soon as all works in respect of Precommissioning are completed and, in the opinion of the Contractor, the Facilities or any part thereof is ready for Continuestoning; the Contractor shall commence Commissioning as per procedures stipulated in Technical Specification, and as soon as Commissioning is satisfactorily completed, the Contractor shall so notify the Project Manager in writing.

GC 24.5 Replacing Sub-Clause GC 24.5

The Project Manager shall, within fourteen (14) days after receipt of the Contractor's notice under GC Sub-Clause 24.4, notify the Contractor in writing of any defects and/or deficiencies.

У ÷ ø 7 Ç -÷. الا -Ç ċ ÷ ٢ 17 ŵ ÷ ۰. v 7 æ -- , , --w ан 37 -Ç 7 [# { }

If the Project Manager notifies the Contractor of any defects and/or deficiencies, the Contractor shall their correct such defects and/or deficiencies, and shall repeat the procedure described in GC Sub-Clause 24.4. If the Project Manager is satisfied that the Facilities or that part thereof have passed Precommissioning, the Project Manager shall, within fourteen (14) days after receipt of the Contractor's notice/ seven (7) days after receipt of the Contractor's notice, advise the Contractor to proceed with the Contractor's repeated notice, advise the Contractor in writing of any defects and/or deficiencies (within seven (7) days after receipt of the Contractor's repeated notice, and the above procedure shall be repeated.

GC 24.6 Replacing Sub-Clause GC 24.6

If the Project Manager fails to advise the Contractor to proceed with the Commissioning of the Facilities or the relevant part thereof or inform the Contractor of any defects and/or deficiencies, within fourteen (14) days after receipt of the Contractor's notice under GC Sub-Clause 24.4 or within seven (7) days after receipt of the Contractor's repeated notice under GC Sub-Clause 24.5, then the Facilities of that part thereof shall be deemed to have passed Precommissioning, as of the date of the Contractor's notice or repeated notice, as the case may be

Existing Sub-clause GC24.7 stands amended and renumbered as GC 24.9 and following Sub-Clauses stand added as new Sub-Clauses GC 24.7, 24.7.1, 24.7.2, 24.7.3, 24.7.4, 24.7.5, 24.7.5, 1 & 24.7.6

GC 24.7 GC 24.7 Commissioning .

......

- GC 24.7.1 Commissioning of the Facilities (or specific part thereof where specific parts are specified in the <u>GC 1.1</u>) shall be commenced by the Contractor immediately after being advised by the Project manager, pursuant to GC sub-clause 24.5 or immediately after the deemed Completion except for Commissioning Precommissioning (including deemed Precommissioning) under GC sub-clause 24.6.
- GC 24.7.2 The Employer shall, to the extent specified in Appendix-6 (scope of works and supply by the Employer), deploy the operating and maintenance personnel and supply raw materials, utilities, lubricants, chemicals, catalysts, facilities, services and other materials required for Commissioning.
- GC 24.7.3 On passing of the Precommissioning and charging of the Facilities at ratio voltage, Commissioning would be attained.

. .

- 2.11.6 Vet locations shall be kept completely dewatered, both during and 24 brank ofter placing the concrete, without distuibance of the concrete.
- 2.11.7 If the concrete surface is found to be detective after the turn work has inremoved; the damage shall be repaired, with a rich cement said inortar insatisfaction of the Employer before the foundation is back lifted.
- 2.12 Backfilling and Removal of Stub Templates
- 2.12.1 After opening of formwork and removal of shoring, timbering, etc. backfilling shall be started after repairs, if any, to the foundation concern Backfilling shall normally be done with the excavated poil, unless it is a disc type or it consists of large boulders/stones, in which case the boulders of all be broken to a maximum size of 80-mm. At locations where borrowed much is required for backfilling. Contractor shall bear the cost prespective or leads & lift.
- 2.12.2 The backfilling materials shall be clean and free from organic or other foreign materials: A clay type soil with a grain size distribution of 50% or more passing the no. 200 sieve as well as a black cotton soil are unaccepted for backfilling. The earth shall be deposited in maximum 200mm layer levelled, wotted if necessary and compacted property before another lawer deposited. The moisture content for compaction shall be based on the Projector compaction test results given in the Geo-technical Report. Clause be off-section III. The density of the compacted backfill material may further be verified to the satisfaction of the Employer based on the sand-cone modest described in the ASTM D1556-82 stanidard.

2.32.3 The backfilling and grading shall be carried to an elevation of about 2000, above the finished ground level to drain out water. After backfilling form high, earthen embankment (band) will be made along the sides of excavation pits and sufficient water will be poured in the backfilling earth for at least 14 hours. After the pits have been backfilled to full depth the stub template conbe removed.

2.13 Curing

The concrete shall be cored by maintaining the concrete wet for a period of at least 10 days after placing. Once the concrete has set for 24 hours the wet may be backfilled with selected moistened and and well consolidated tayers not exceeding 200mm thickness and thereafter both the backfilled of and exposed chemics shall be kept wet for the remainder of the president the days. The exposed concrete chemics shall also be kept wet by order of empty genus bags around it and wething the bags communisty down of relical 10 day opened.

2.14 Benching

STRUCTURE ACCOUNTABLE OF

When the line passes through hilly/undulated terrain, leveling the ground may be required for casting of tower footings. All such activities shall be termed benching and shall include cutting of excess earth and removing the same to a suitable point of disposal as required by Employer. Benching shall be resorted to only after approval from Employer. Volume of the earth to be cut shall be measured before cutting and approved by Employer for payment purposes. Further, to minimize banching, unequal leg extensions shall be considered and provided if found economical. If the levels of the pit centres be in sharp contrast with the level of tower centre, suitable leg extensions may be deployed as required. The proposal shall be submitted by the Contractor with detailed justification to the Employer.

- 2.15 Protection of Tower and Tower Fooling
- 2.15.1 Towar spotting shall endeavor to minimise the quantity of revenment required.
- 2.15.2 The work shall include all increasary stone reveriments, concreting and earth filling above ground level, the clearing from site of all surplus excivated soil, special measures for protection of foundation close to or in nalas, river bank / bed, undulated terrain, protection of up fill / down hill slopes required for protection of tower etc., including suitable reveiment or galvanised wire neiting and meshing packed with boulders. The top cover of stone reverment shall be sealed with M-15 concrete (1:2:4 mix). Contractor shall recommend protection at such locations wherever required. Details of protection of tower/tower footing are given in drawing enclosed with these specifications for reference purpose only.
- 2.15.3 Tower footings shall generally be backfilled using soll excavated at site unless deemed unsuitable for backfilling. In the latter case, backfilling shall be done with borrowed earth of suitable quality irrespective of leads and lift. The unit rate for backfilling quoted in BPS shall include the required lead and consolidation and leveling of earth after backfilling.
- 2.15.4 The provisional quantities for protection work of foundations are furnished in price schedule of Bid Proposal Statet(BPS). The unit rates shall also be applicable for adjusting with the actual quantities of protection works done. These unit rates shall hold good for protection work carried out on down bills or up hills slopes applicable for the tower locations.
- 2.15.5 The unit rates for random tubble masenry revelment quoted in price schodule shall also include excavation & (1.5) faildom masonry and unit rate for top scaling with M-15 concrete. For payment: purposes the volume of random rubble massary revenuent shall be impastred from bottom to top scaling cost and paid at the quoted rates indicated in price schedule.

No extra rates shall be paid for alloed work such as excavation, for revenuesd packed stone at bead of weep belies ore. However, no deduction

- 1.9.4 The cases containing easily damageable material shall be very carefully packed and marked with appropriate caution symbols, i.e. fragile, bandle with case, use an book etc. wherever applicable.
- 1.9.5 Each package shall be legibly marked by the Contractor at his expenses showing the details such as description and quantity of contents, the name of the consigned and address, the gross and net weights of the package, the name of the Contractor etc.
- 2.0 Employer's Environment and Social Policy and its Implementation:

N 10 10 10 10 10 10 10 10 10 10

2.1 Development and growth of maskind through Industrialization and univarianted use of natural resources has inflicted considerable impact on Environment and Society. As a result, Environmental and Social issues have emerged as the focal point of global debate.

> Employer's activities by their inherent nature and flexibility have negligible impacts on environmental and social attributes. In order to address these issues and so match this rising expectations of a cleaner, saler and healthier environment. Employer has:evolved its Environmental and Social Policy and Procedures (USPP). The key principles of Employer Environmental and Social Policy are :

- Avoidance of environmentally and socially sensitive areas while planning project activities.
- Minimisation of impacts when project activities occur in environmentally and socially sensitive areas.
- Mitigation of any unavoidable adverse impacts arising out of its projects.
- 2.2
- Basic issues to be kupt in mind while rarrying out construction activities are to
 - Avoid socially consilive areas with regard to human hebitations and areas of cultural significance.
 - Secure the interest of people affected by Employer's projects.
 - div lively local people affected by transmission has projects as perrequirement and suitability.
 - iv) Consult affected people in decisions having implication to them if considered necessary
 - v) Apply, efficient and safe technology/practices.
 - Keep abreast of all preconnicidangers to people's health conceptional ration and solute or meaningment and the respective computeringularies.

- vii) Establish preventive mechanisms to guarantee safety.
- viii) Mitigation measures in case of accidents.
- (x) A void univarranted cutting of trees in forest area.
- 2.3 While constructing the lines through forest stretches the contractor will provide alternate fuel to its employee eig. Wurking tabours/supervisors et in order to avoid cutting of forest woods.
- 2.4 Contractor will ensure safely to the wild inte, during working/camping near to the National park.
- 2.5 Contractor during construction of lines in agricultural fields will ensure minimum damages to the crops, trees, bunds, irrigation etc. If the same is un-avoidable, the decision of Engineer-in-charge shall be final.
- 2.6 The waste/excess material/debns should be removed from the construction site including agricultural field, forest stretches, river etc. unmediately after construction work.
- 2.7 The Contractor will ensure least disturbative to the hill slope and natural drainage so as to avoid soil erosion. Natural drainage in plain area is disturbed to be trained to the satisfaction of Engineer- in-charge.
- 2.8 As far as possible existing path/kutchha road/approach shall be used for the construction.
- 2.9 The Contractor will ensure supply of stone chips/sand from authorised/approved quarty areas.
- Proper documentation of above, if any.

STEERE TECOURSEDE

 $f^{(i)} \mapsto f^{(i)} \to f^{(i)}$

. .

. .

.

ANNEXURE-4

(HEALTH & SAFETY CHEKLIST)

HEALTH AND SAFETY CHECKLIST

Safety Related Check List during Construction of Transmission Lines

Region : Name of DHQ/GHQ:	Date of Safety Audit:
Name of Tr. Line:	
Loc. No:	Voltage Level:
Name of Contractor:	
Name of Sub Contractor:	

A. DURING TOWER FOUNDATION :

SN	Description of Activity	Feed back	Remarks
I) I	EXCAVATION :		
1.	Dumping of Excavated soil. (Minimum 1.5 Mts. or half the depth of the pit which ever is more)	Yes / No.	
2.	Whether angle of repose of soil as per design in the foundation is maintained or not.	Yes / No.	
3.	De watering arrangement is available (If necessary)	Yes / No.	
4.	Working area has been protected properly to avoid against fall of passerby or animal in the excavated pit.	Yes / No.	
5	Shoring & Shuttering to protect the loose rock / soil against fall exists.	Yes / No.	
6	Arrangement of illumination at construction site is available. (if required)	Yes / No.	
7	Check proper/adequate arrangement is made for extension of electric supply. (Proper size of cable, Use of fuse, No loose connection for De-watering Pumps/ Illumination / Electric compressors etc. if applicable).	Yes / No.	
8	Check for damage / Uneven settlement of foundation.	Yes / No.	
9	Ensure Life saver arrangements have been made during construction of well foundation in river bed. (Where necessary)	Yes / No.	
10	Check that the adequate arrangement is made for the storage of blasting material at safe place. (if required)	Yes / No.	
11	Check that the blasting materials is handled with due care at site. (If required)	Yes / No.	
12	Check that during blasting operation, Labour / Workmen / Passerby are at safe places and arrangement is made to inform public by caution markings (Red Flag) / Public Notices.	Yes / No.	
13	Check that the Blaster is holding the proper license issued by the appropriate authority. as per the Indian Explosive Act.	Yes / No.	
14	Check that the length of the fuse wire used during blasting operation is adequate.	Yes / No.	

SN	Description of Activity	Feed back	Remarks
15	Ensure Laying of temporary cable used for operation of Machines used during construction should not cause any danger for electrocution of workmen.	Yes / No.	
16	Check that PPEs i.e. Safety helmets, Safety Shoes, is used by blaster and their gang members during blasting.	Yes / No.	
17	Ensure that Shuttering and timbering has been made as detailed in I:S: 3764.	Yes / No.	
18	Ensure that before undertaking excavation, the soil has been tested and in case of availability of any explosive / dangerous gas, necessary arrangement must be made to remove / dilute such gases.	Yes / No.	
19	The positions of underground installations such as sewers, water pipes and electrical cables have been verified and in case of their existence, they must be isolated.	Yes / No.	
20	Arrangement shall be made to prevent external vibrations due to rail / road traffic (If required).	Yes / No.	
21	Safety is ensured during the construction of Tr. Lines for buildings, structures etc. which are coming in the vicinity of the excavated area from collapse. (If required)	Yes / No.	
22	Check that sufficient strong ladder of suitable length is available for ingress / outgress of persons in the pit	Yes / No.	
23	Lone worker should not be allowed to work in the excavated area beyond shoulder level.	Yes / No.	
24	Check for any possibility of seepage of water from nearby pond / river should be estimated and taken care of.	Yes / No.	
25	After excavation the work has been completed speedily and back filling done at the earliest.	Yes / No.	
II)	Casting of Foundation / Concreting :		
1	Check construction materials are stacked at safe place and also does not cause any danger. (Away from pit by 1.5 Mtrs. Or half the depth of pit, which ever is more.)	Yes / No.	
2	Check arrangement of illumination at Construction Site. (If required).	Yes / No.	
3	Ensure life saver arrangements have been made during construction of Well foundation in River Bed.	Yes / No.	
4	Check that the Concreting Mixer machine is placed at a safe place. (Not very near to pit.)	Yes / No.	
5	Check proper / adequate arrangement is made for extension of electric supply. (Proper size of cable, Use of fuse, No loose connection for De watering Pumps / Illumination / Electric compressors etc. if applicable).	Yes / No.	
6	Check that laying of temporary cables used during construction activities should not cause any danger for electrocution to workmen.	Yes / No.	
7	Inspection of excavations shall be made by a Competent Person every day. In case, possible cave in or slide is apparent, all working in the excavation shall be seized until the necessary precautions have been taken to safeguard the possible cave in or slide.	Yes / No.	

SN	Description of Activity	Feed back	Remarks
8	Jacks and vertical supports shall be positioned in such a manner that the vertical loads are distributed equally and do not exceed the capacity of the jacks and the jacks are placed away from pit edge etc.	Yes / No.	
9	Proper Jacking arrangement is made to take the entire load of template.	Yes / No.	
10	In case of long template in stub setting, more jacks have been provided and check that the Jacks are placed on levelled and hard surface to avoid the unbalancing and fallen.	Yes / No.	
11	Wire mesh rolls shall be secured in order to prevent dangerous recoiling action.	Yes / No.	
12	Lone worker should not be allowed to work in the excavated area.	Yes / No.	
13	Check that sufficient strong ladder of suitable length is available for ingress / outgress of persons in the pit	Yes / No.	

B. Tower Erection :

SN	Description of Activity	Feed back	Remarks
1	Check proper communication facility is available at site during Tower erection. (If required)	Yes / No.	
2.	Check damages or uneven settlement of foundation.	Yes / No.	
3.	Ensure the derrick used before tower erection has been checked for adequate strength/ size. Ensure for copy of test certificate for all the lifting machines and tackles.	Yes / No.	
4.	Ensure that the pulleys used before tower erection has been checked for adequate strength / proper size (diameter). Also in case of open type pulleys proper locking arrangements like providing of Safety Pin is made. Ensure for copy of test certificate for all the lifting machines and tackles.	Yes / No.	
5.	Ensure that the ropes used before tower erection has been checked for adequate strength / physical condition (Free from break of strands and knots etc.	Yes / No.	
6.	Check that the lifting tools and tackles i.e. Winch Machine, Chain Pulley Block, Trifor, D - Shackle etc. are in healthy condition and has been tested periodically. (Attach copy of test certificate).	Yes / No.	
7.	Ensure that permission has been obtained from Aviation Authority for erection of special towers. (Where necessary).	Yes / No.	
8.	Ensure that permission has been obtained form Aviation Authority for erection of towers which comes in the vicinity of flying zone. (Where necessary)	Yes / No.	
9.	Check that the safety measures has been taken before undertaking for the Road / Rail / River Xing jobs involving like wise stretches.	Yes / No.	
10.	For rail or road crossing check whether written working plan is available at site with specific reference to safety e.g. local earthing, skilled & experience manpower, proper T&P, strength and height of scaffolding to maintain the required clearance etc.	Yes / No.	
11.	Ensure that all the members and proper size of Nuts and Bolts of lower section are fitted properly before erection of the upper section of tower is taken up.	Yes / No.	

SN	Description of Activity	Feed back	Remarks
12.	Check that the anti climbing devices are provided in the tower after erection job.	Vac / Na	
		Yes / No.	
13.	Check that the danger plates have been provided.	Yes / No.	
14.	Check that only erection team members are allowed to stand near the tower while erection is in process and should wear the safety helmet / Safety Shoes.	Yes / No.	
15.	Working area of the tower has been demarcated during erection.	Yes / No.	
16	Check that proper guying arrangement has been made. And also to see that proper size of the crow bars has been used which has been fixed at hard surface in case of sandy soil or loose soil.	Yes / No.	
17	Check that proper arrangement is made while lifting the tower members and fixing them at height i.e. Proper size and strength of the hook used for lifting the tower members.	Yes / No.	
18	Check sufficient numbers of guys are made while lifting the assembled cross arm and also avoiding use of single sheeve pulleys while lifting the assembled cross arm / heavy load.	Yes / No.	

C. CONDUCTOR STRINGING:

SN	Description of Activity	Feed back	Remarks
1.	All drivers and plant operators are holding the valid driving license.	Yes / No.	
2.	Check that the permit has been obtained from the Competent Authority for stringing of conductor while crossing through Road / Rail / River / Venerable areas etc. (Where necessary)	Yes / No.	
3.	Check that required painting has been made on tower falling in the vicinity of aviation zones. (Where necessary.)	Yes / No.	
4.	Check that all safety measures have been taken during stringing of conductor crossing the EHV / HV / LT lines (Earthing of existing lines etc.)	Yes / No.	
5.	Ensure that proper size of Nuts and Bolts is rigidly tightened and punching / tacking / tack welding is done in towers before undertaking stringing job.	Yes / No.	
6.	Ensure that proper scaffolding arrangements made during stringing of conductor (While Road Xing / Power Line Xing etc.	Yes / No.	
7.	Ensure that all members are fitted in tower before undertaking conductor stringing work.	Yes / No.	
8.	Check that the back filling of the foundation has been done as per specification.	Yes / No.	
9.	Ensure that the discharge rod is electrically tested before use.	Yes / No.	
10.	Stringing Machine / Tension pullor Machine are properly earthed.	Yes / No.	
11.	Check the brake arrangement of the TSE Machines is working.	Yes / No.	
12.	Ensure that the pulleys used before conductor stringing has been checked for adequate strength / proper size (diameter), also in case of open type pulleys proper locking arrangements like providing of Safety Pin is made Ensure for copy of test certificate for all the lifting machines and tackles.	Yes / No.	
13.	Ensure the ropes used before conductor stringing has been checked for adequate strength / physical condition (Free from break of strands and knots etc.	Yes / No.	

SN	Description of Activity	Feed back	Remarks
14.	Check that the lifting tools and tackles i.e. Winch Machine, Chain Pulley Block, Trifor, D - Shackle etc. are in healthy condition and has been tested periodically. (Attach copy of test certificate).	Yes / No.	
15.	Check for the brake arrangement of the Drum reel of conductor during laying / paying out of conductor.	Yes / No.	
16.	Check that proper communication facility is available at site during of stringing of conductor (If required)	Yes / No.	
17.	Whether the tower has been permanently earthed.	Yes / No.	
18.	Check that Sag Board is provided at two locations.	Yes / No.	
19.	Check that the Sag Board arrangement is made by the experienced / trained persons.	Yes / No.	
20.	Check approved Sag tension chart is available and followed at site.	Yes / No.	
21.	While clamping of conductor / EW to be done, check for earthing.	Yes / No.	
22.	Ensure sending signal to puller to stop when last layer of conductor / EW being pulled.	Yes / No.	
23.	Check tension applied on the dynamo meter dial and check values with approved data.	Yes / No.	
24.	Before stringing starts check that the villagers do not come underneath the job of the concerned section.	Yes / No.	
25.	Only nylon or polypropylene ropes should be used during conductor stringing in vicinity of live overhead lines.	Yes / No.	
26.	Ensure that PTW has been taken from the concerned authority.	Yes / No.	
27.	Ensure that Winch, Pulleys etc. are properly earthed.	Yes / No.	
28.	For LT lines, whether special persons are posted at each point of isolation till return of permit (PTW).	Yes / No.	
29.	Whether the network of LT lines has been thoroughly checked and precautions taken Against inadvertent charging.	Yes / No.	
30.	Check that proper arrangement is made / available for development and use of a Portable Earthing and Short – Circuiting Devices which can be engaged and disengaged to and from the LT lines, keeping away from the LT lines, until all operations on the same are completed and all men and materials are removed from LT lines.	Yes / No.	
31.	Check the provision and proper positioning for the guying and back staying (Where necessary).	Yes / No.	
32.	Check demarcation of feeder is done for D/c Line.	Yes / No.	
33.	Ensure that all the insulator strings are thoroughly checked for availability and proper fixing of cotter / split pins before hoisting the same.	Yes / No.	

General Points common for all activities during Excavation, Casting of Foundation

SN	Description of Activity	Feed back	Remarks
1.	Check whether the contractor had procured required quantity of PPEs considering maximum numbers of erection gangs deployed at one time.	Yes / No.	
2.	Supervisors/ Workmen have been provided with required healthy PPEs, like Safety helmet / Safety Belts / Safety Shoes / Gum Boot etc. as applicable.	Yes / No.	
3.	Availability of First Aid Box with required medicines at site.	Yes / No.	
4.	Instruction register is available at site.	Yes / No.	
5.	Ensure that Supervisor / Gang Leader always issues instruction to the Workmen before start of work.	Yes / No.	
6.	Ensure that supervisory staff from Power Grid is available at site during construction.	Yes / No.	
7.	All driver and plant operators are holding valid driving license.	Yes / No.	
8.	Check the vehicle for rescue is available at site.	Yes / No.	
9.	Ensure engaged labour are aware of the job.	Yes / No.	
10.	Check that the unskilled labourers are not engaged in skilled job.	Yes / No.	
11.	Ensure that supervisor / workmen engaged in the field are aware of First Aid Techniques (Such as in case of Electric Shock, Fall from the height, Snake bite and the person rescued from buried under the debris etc.	Yes / No.	
12.	Check for nearby Hospital / Doctor in case of emergencies arises.	Yes / No.	
13.	While transporting heavy consignment of conductor / EW drums from central store to site by the use of Cranes, Truck, and Tractor. The safety aspect for construction and failure of brake system of moving machinery is to be checked.	Yes / No.	
14.	At least one dry powder type of portable fire extinguisher shall be provided especially where explosive or blasting agents are used for excavation.	Yes / No.	
15.	Check the competence (Qualification / Experience) of supervisor / gang leader of contractor.	Yes / No.	

A. ERECTION OF TOWER AND STRINGING OF CONDUCTOR :

REMARKS IF ANY:

Signature	Signature	Signature
Name :		
Designation :	Name :	Name :
Representative of	Designation:	Designation:
Contractor	Power Grid Rep. from Site.	Power Grid Rep. from RHQ.

Safety Related Check List during Construction of Sub - Station

Region: Name of DHQ / GHQ:	. Date of Safety Audit:
Name of Sub Stn. / Switching Stn.:	
Name of Contractor:	
Contractor License / Registration No.:	Validity
Name of Sub Contractor :	

A. SUB STATION CIVIL WORKS :

SN	Description of Activity	Feed back	Remarks
I): S.	AFETY DURING EXCAVATION :		
1.	Check Sub station area has been protected by constructing boundary wall all around the sub station to avoid entry of passerby / unauthorized person or animal in the sub station.	Yes / No.	
2.	De watering arrangement is available (If necessary)	Yes / No.	
3.	Check proper / adequate arrangement is made for extension of electric supply. (Proper size of cable, Use of fuse, No loose connection and no naked wire connection to Pumps / Illumination / Electric compressors etc. if applicable).	Yes / No.	
4.	Check arrangement of illumination at construction site is available.	Yes / No.	
5.	Check dumping of Excavated soil (Minimum 1.5 Mts. Or half the depth of the pit which ever is more from the edge of the pit.)	Yes / No.	
6.	Check Shoring & Shuttering to protect the loose rock / soil against fall. (if required).	Yes / No.	
7.	Check lone worker is not be allowed to work in the excavated area.	Yes / No.	
8.	Ensure Laying of temporary cables used for operation of Machines used during construction should not cause any danger for electrocution of persons / animals.	Yes / No.	
9.	Ensure that before undertaking excavation, the soil has been tested and in case of availability of any explosive / dangerous gas, necessary arrangement must be made to remove / dilute such gases.	Yes / No.	
10.	The positions of underground installations such as sewers, water pipes and electrical cables has been verified and in case of their existence, they must be isolated before further excavation works to ensure Human Safety.	Yes / No.	
11.	Check that the scaffolds are not overloaded in any case. Scaffolds are to be erected and supported properly.	Yes / No.	
12.	Stability of the soil of the excavated pit for safe working is to be checked and certified by a competent person daily before start of work. A register at site is maintained where competent person can certify accordingly. No manhole should remain uncovered during night & off days.	Yes / No.	
13.	Check the provision of sufficient strong ladder of suitable length is available near the working place during excavation.	Yes / No.	

SN	Description of Activity	Feed back	Remarks
14.	Check if any permission is required from local statutory body before		
	excavation.	Yes / No.	
15.	Check for No undercutting / toe cutting in soil.	Yes / No.	
16.	Check after excavation the work should be speedily completed without delay and back filling done at the earliest.	Yes / No.	
17.	Check for any possibility of seepage of water from nearby pond / river has been estimated and taken care of.	Yes / No	
18.	Check to avoid slide / collaps of side walls of excavated pit, the excavation is to be done in trapezoidal cross – section.	Yes / No.	
II): S	AFETY PRECAUTION DURING STORAGE, HANDLING AND USE OF B	LASTING MAT	ERIAL:
1	Check that the adequate arrangement is made for the storage of blasting material at safe place. (Temporary Magazine is to be installed observing all norms) as per Indian Explosive Act.	Yes / No.	
2.	Check that the blasting materials is handled by licensed blaster with due care at site. (If applicable)	Yes / No.	
3.	Check smoking is prohibited in the vehicle carrying explosives.	Yes / No.	
4.	Check that the Blaster is holding proper license issued by the appropriate authority. As per Indian Explosive Act.	Yes / No.	
5.	Check that the length of the fuse wire used during blasting operation is adequate.	Yes / No.	
6.	Check while transportation, no unauthorized person is allowed in vehicle carrying explosives.	Yes / No.	
7.	Check that the loading and unloading of explosives is being done carefully.	Yes / No.	
8.	Check explosives and detonators or blasting caps is not being transported in the same vehicle.	Yes / No.	
9.	Check while transportation the detonators and explosives are not carried loose or mixed with other materials.	Yes / No.	
10	Check surplus explosives shall not be stacked near working area during loading / unloading.	Yes / No.	
11.	Check explosives shall not be held in hands when lightening the fuse.	Yes / No.	
12.	Check that blasting in the open has been carried out during the fixed hours every day or on fixed days in the week so that the public at large should know about this.	Yes / No.	
13.	Check that arrangement has been made to display sufficient warnings / sign board to enable the people to get out of the blasting area to get off the danger zone	Yes / No.	
14.	Check that the danger zone has been suitably cordoned off.	Yes / No.	
15.	Check during blasting operations begin / after the firing of explosives shall follow the loud siren.	Yes / No.	
16.	Check that during blasting operation, Labour / Workmen / Passerby are at safe places and arrangement is made to inform public by caution markings (Red Flag) / Public Notices etc.	Yes / No.	
17.	Check that PPEs i.e. Safety helmets, Safety Shoes, is used by blaster and their gang members during blasting and also the persons supervising the blasting operations.	Yes / No.	

SN	Description of Activity	Feed back	Remarks
18.	For covered blasting ensure placement of cover plates of proper thickness and sufficient numbers of sand filled bags.	Yes / No.	
19.	Ensure that permission for blasting has been obtained from the appropriate authority.	Yes / No.	
III)	SAFETY DURING CASTING OF FOUNDATION / CONCRETING :		
1.	Check construction materials are stacked at safe place and also does not cause any danger. (Away from pit) i.e. 1.5 Mtrs. or half the depth of the pit which ever is more.)	Yes / No.	
2.	Check proper arrangement of illumination at Construction Site of Sub station is available.	Yes / No.	
3.	Check that the Concreting Mixer/ Vibrator machines etc are placed at a safe place (Not very near to any pit at least 1.5 Mtr. from the edge of the pit) to avoid transfer of vibrations and should be operated by skilled persons.	Yes / No.	
4.	Check proper / adequate arrangement is made for extension of electric supply. (Proper size of cable, Use of fuse, No loose connection for De watering Pumps / Illumination / Electric compressors etc. if applicable).	Yes / No.	
5.	Check for laying of temporary cables used during construction activities should not cause any danger for electrocution to persons / animals.	Yes / No.	
6.	All bracing, struts and shuttering in excavations shall be adequately secured so as to prevent their accidental displacement.	Yes / No.	
7.	Ensure Shuttering and timbering has been made as detailed in I:S: 3764 for protecting the loose rock / soil against fall.	Yes / No.	
8.	Check for proper placing of Hydraulic jacks with stability and constant watch of these instruments (which are continuously loaded) to avoid any danger of displacement causing sever accident.	Yes / No.	

B. SAFETY DURING STRUCTURE, EQUIPMENT ERECTION & CABLE LAYING ETC. :

SN	Description of Activity	Feedback	Remarks
1.	Check Back filling done prior to erection activity.	Yes / No.	
2.	Check the derrick used before structure erection has been checked for adequate strength / size and no joints are permitted.	Yes / No.	Test certificate is required apart from visual inspection.
3.	Check that the pulleys used before structure erection / Equipment Erection has been checked for adequate strength / proper size (diameter), also in case of open type pulleys proper locking arrangements like providing of Safety Pin is made Safe working load should be punched.	Yes / No.	Test certificate is required apart from visual inspection.
4.	Check the ropes used before structure erection / Equipment Erection has been checked for adequate strength / physical condition (free from break of strands and knots etc.	Yes / No.	Test certificate is required apart from visual inspection.

SN	Description of Activity	Feedback	Remarks
5.	Check that the lifting tools and tackles are in healthy condition and has been tested periodically.	Yes / No.	Test certificate is required apart from visual inspection.
6.	Check permission has been obtained from Aviation Authority for erection of Lightning Mast which comes in the vicinity of flying zone. (Where necessary)	Yes / No.	
7.	Check that all Nuts and Bolts are fitted in the structure before undertaking the job of other section of the structure and are tightened.	Yes / No.	
8.	Check area has been cordoned off to prevent injuries to unauthorized persons from hitting against structural component or falling in the excavated pits.	Yes / No.	
9.	Check that danger plates are available on all the equipment & structures in the switchyard.	Yes / No.	
10.	Check demarcation of feeder is done for Double Circuit Line.	Yes / No.	
11.	Check only erection team members are allowed to stand near the structure / Equipment while erection is in process and should wear the safety helmet / Safety Shoes.	Yes / No.	
12.	Check proper guying arrangement has been made while lifting structure / Equipment, if necessary.	Yes / No.	
13.	Check that proper arrangement is made while lifting the structure members and fixing them at height i.e. Proper size and strength of the hook used for lifting the structure members.	Yes / No.	
14.	Check sufficient numbers of guys are made while lifting the assembled structure / heavy loads and also avoiding use of single sheeve pulleys while lifting the assembled structure / heavy load.	Yes / No.	
15.	Check arrangement has been made for equipment identification.	Yes / No.	
16.	Check that required painting made on tower falling in the vicinity of aviation zones. (Where necessary.)	Yes / No.	
17	Check no live wires nearby. Take shut down if necessary.	Yes / No.	
18.	Check the structure has been permanently earthed.	Yes / No.	
19.	Check crane are preferably be used for erection of pipe structure in the sub station building works (if required.)	Yes / No.	
20.	Check all safety procedures for erection work like use of safety helmets, Safety belts, use of guy wires, lowering / lifting of tools by rope etc. are strictly adhered to during structure erection works is in progress in the switchyard.	Yes / No.	
21.	Check that correct size of spanner (Box or ring type) as well as DE spanners is being used.	Yes / No.	
22.	Check working area of the structure has been demarcated during erection.	Yes / No.	
23.	Check heavy structures are lifted with crane with proper safety.	Yes / No.	

SN	Description of Activity	Feedback	Remarks
24.	Only polypropylene ropes are to be used to tie the aluminium tube / Bus bar since this is soft material and will not damage aluminium tube / Bus bar during erection.	Yes / No.	
25.	Ensure that R clips in insulator caps are fixed properly to avoid disconnection of insulator discs.	Yes / No.	
26.	Ensure that all the necessary security pins (split pins) are fixed.	Yes / No.	
27.	Check all nuts of jumper fittings are properly tightened and live metal clearance have been maintained as per POWERGRID specification.	Yes / No.	
28.	In case of tension fitting dead end joint dimensions before & after the compression are checked and recorded.	Yes / No.	
29.	No damaged component of any hardware fitting should be used on works.	Yes / No.	
30.	Length of jumpers has been measured properly to give it a parabolic shape. No sharp bend should exist.	Yes / No.	
31.	Check surge counter erection facilitates proper reading and that earthing is done with minimum bends.	Yes / No.	
32.	Check Surge monitor has been earthed by connecting it to main earth mat with (G I Flat 75 x 12 mm) and earth pit separately as per drawing.	Yes / No.	
33.	Check the alignment of earth switch with isolator, earth switch of isolator is put into operation and the contacts are cleaned. After completion of pre commissioning checks and formats are dully filled and signed.	Yes / No.	
34.	Ensure that the rubber beedings are kept in good condition.	Yes / No.	
35.	Check CT has been placed on the support structure very carefully and all nuts have been tightened. Earthing is done as per drawing.	Yes / No.	
36.	Ensure the lattice structure of CT has been earthed at two points.	Yes / No.	
37.	Check the marshalling box in the switchyard has proper illumination arrangement.	Yes / No.	
38.	Check the capacitor unit is short circuited & earthed, until erection and commissioning works are being done on CVT. (The capacitor get charged by the electrical fields in the vicinity and they keep these charges for a long time, which can be dangerous to human life. Hence the shorting of capacitor unit is necessary). It should be removed before tests / use.	Yes / No.	
39.	Check Fuses in the marshaling box are OK.	Yes / No.	
40.	Check proper earthing of CVT tank has been done.	Yes / No.	
41.	Check all housing accessories, mounting stools including bolts / Nuts for fixing Line Trap and insulators are of non magnetic material.	Yes / No.	
42.	Check H.F. point of CVTs on which the coupling device is not mounted has been earthed.	Yes / No.	

SN	Description of Activity	Feedback	Remarks
43.	Check the remaining CVTs have been earthed thro' coupling device.	Yes / No.	
44.	Cable drums after visual inspection should be stored preferably in the covered area. Cable ends should be clamped.	Yes / No.	
45.	Ensure each cable and conduit run should be tagged with cable identity numbering as per the approved that appear in the cable and conduit schedule.	Yes / No.	
46.	The tag should be of aluminium plate with ID number punched on it and securely attached to the cable conduit by not less than two turns. Cable tags should of rectangular shape for power cables and of circular shape for control cables.	Yes / No.	
47.	Check underground cable markers should project 150 mm above ground and spaced at an interval of 30 Mts. They shall be located on both sides of road and drain crossing and also at every change in direction.	Yes / No.	
48.	Check cable tags should be provided inside the switchgear, motor control centres, control and relay panels etc. wherever required for cable identification, where a number of cables enter together through a gland plate.	Yes / No.	
49.	The cable (power and control) between LT stations, Control room, DG set building and fire fighting pump house should be laid in the buried cable trenches. In addition to the above, for lighting purpose also, buried cable trench can be used in outdoor area.(as per Technical specification of specific contract)	Yes / No.	
50.	Cable route and joint markers and RCC warning covers should be provided wherever required. The voltage grade of cables should be engraved on the marker.	Yes / No.	
51.	Tray Identification Number on each run of trays at an interval of 10 Mtrs should be painted.	Yes / No.	
52.	In case the outer sheath of a cable is damaged during handling / installation, the same should be repaired to the satisfaction of the site. In case any other part of a cable is damaged, the same should be replaced by a healthy cable. Power cables should be at the top most layers. The armor of control cable is to be earthed.	Yes / No.	
53.	All cable termination should be appropriately tightened to ensure secure and reliable connections. All the exposed parts of cable lugs should be covered with tape, sleeve or paint.	Yes / No.	
54.	Power and control cables are laid on separate cable trays	Yes / No.	
55.	Co-axial cable is laid separately from power cable.	Yes / No.	
56.	All cable trays, racks and metallic ducts have been grounded by connecting each to earth / mat. (As per Scheme)	Yes / No.	
57.	Check sections of cable trays have been bridged by copper jumpers/ G I to retain continuity of earthing. (As per Scheme)	Yes / No.	
58.	Check earthing of panel is done by the erection contractor for connecting it with switchyard earth mat. (As per Scheme)	Yes / No.	

SN	Description of Activity	Feedback	Remarks
59.	Auxiliary bus wiring for AC and DC supplies, Voltage Transformer circuits, annunciation circuits and other common services is provided near the top of the panels running through out the entire length of the panels.	Yes / No.	
60.	All internal wiring to be connected to external equipment is terminated on terminal blocks, preferably vertically mounted on the side of each panel.	Yes / No.	
61.	Check whether Mimic Diagram is available preferably made of anodized aluminium or plastic of approved fast colour material and screwed on to the panel that can be easily cleaned.	Yes / No.	
62.	Check the panels all equipment mounted on front and rear side as well as equipment mounted inside are provided with individual name plates with equipment designated engraved.	Yes / No.	
63.	Check on top of each panel on front as well as rear side, large and bold name plates are provided for circuit / feeder designation.	Yes / No.	
64.	Check all front mounted equipments are provided at the rear with individual name plates engraved with tag numbers corresponding to panel internal wiring to facilitate easy tracing of the wiring.	Yes / No.	
65.	Check the name plates mounted directly by the side of the respective equipments should not be hidden by equipment wiring.	Yes / No.	
66.	Check availability of 240V single phase 50 HZ, AC socket with switch suitable to accept 5 Amps and !5 Amps pin round standard plug, is provided in the interior of each cubicle with ON-OFF switch for connection of hand lamps.	Yes / No.	
67.	Check that panels are provided with a fluorescent lighting fixture rated with 240 Volts single phase, 50 Hz supply for the interior illumination of the panel during maintenance. The fittings are complete with switch fuse unit and switching of the lighting is controlled by the respective panel door switch. Adequate lighting with fuse unit is also provided for the corridor in control panels.	Yes / No.	
68.	Check control panels are provided with necessary arrangements for receiving, distributing, isolating and fusing of DC and AC supplies for various control, signalling, lighting and space heater circuits. The incoming and sub circuits are separately with switch fuse units.	Yes / No.	
69.	Check panels are provided with a space heater rated for 240 V, single phase, 50 Hz, AC supply for the internal heating of the panel to prevent condensation of moisture.	Yes / No.	
70.	Check all panels are equipped with an earth bus securely fixed	Yes / No.	
71.	Check when several panels are mounted adjoining each other, the earth bus is made continuous with necessary connectors and clamps for this purpose.	Yes / No.	
72.	Check provision is made for extending the earth bus bars to adjoining panels on either side.	Yes / No.	

SN	Description of Activity	Feedback	Remarks
73.	Check provision is made on each bus bar of the end panels for connecting earthing grid.	Yes / No.	
74.	Check all metallic cases of relays, instruments and panel mounted equipment including gland plates are connected to the earth bus by copper wires of specified size.	Yes / No.	
75.	Check the colour code of the earthing wire is green.	Yes / No.	
76.	Check that earthing made with equipment is with Nuts and Bolts i.e. For such connection lugs should be pressed and tightened to the terminals through Nuts and Bolts.	Yes / No.	
77.	Check that no equipment is mounted on the panel doors.	Yes / No.	
78.	Check each switch should bear clear inscription identifying its function.	Yes / No.	
79.	Check those who have sufficient knowledge of steel structural job have been employed in steel structural works only.	Yes / No.	
80.	Check necessary instruction has been communicated by supervisor before start of the day's works to workmen under his control.	Yes / No.	
81.	Storing of equipments is to be made properly to avoid any accident during handling.	Yes / No.	
82.	Check all Nuts and bolts are properly raised or lowered preferably using closed loop pulleys and gully bags / hand bags tied at the end for carrying nuts and bolts.	Yes / No.	
83.	Check that Fire resistant sheets are used before entrance of control cable in control room.	Yes / No.	
84.	Check air compressor tubing properly tightened.	Yes / No.	
85.	Check all carrying connectors / clamps properly tightened.	Yes / No.	

C. CONDUCTOR LAYOUT DURING CONSTRUCTION STAGE :

SN	Description of Activity	Feed back	Remarks
1.	Check all members are fixed in structure and ensure proper size of Nuts and Bolts are rigidly tightened and punching / tacking / tack welding is done in towers / structures before undertaking conductor laying job.	Yes / No.	
2.	Ensure proper scaffolding arrangements made during laying of conductor (While Power Line crossing etc).	Yes / No.	
3.	Ensure that all members are fitted in structure before undertaking conductor laying work.	Yes / No.	
4.	Ensure that the discharge rod is electrically tested before use.	Yes / No.	
5.	Ensure whether the structure is properly earthed.	Yes / No.	
6.	Only nylon or polypropylene ropes should be used during conductor laying in vicinity of live overhead lines.	Yes / No.	
7.	Ensure that PTW has been taken from the concerned authority when extension of existing sub station is under execution.	Yes / No.	
8.	Ensure that Winch, Pulleys etc. are properly earthed.	Yes / No.	

SN	Description of Activity	Feed back	Remarks
9.	For LT lines, check whether special persons are posted at each point of isolation till return of permit (PTW) if positioning of person is not possible then it is to be seen that all the point of isolation has been kept in the locked position till the work is in progress.	Yes / No.	
10.	Whether the network of LT lines has been thoroughly checked and precautions taken against inadvertent charging.	Yes / No.	
11.	Check that proper arrangement is made / available for grounding LT lines coming across during conductor laying. (This can be done by way of portable earthing and short circuiting devices which cab be engaged to and disengaged from LT lines, keeping away from the LT lines until all operations on the same are completed and all man and materials are removed from the LT lines).	Yes / No.	
12.	Check the provision and proper positioning for the guying and back staying (Where necessary).	Yes / No.	
13.	Check working of hydraulic crimping machine.	Yes / No.	
14.	Check before and after crimping, dimensional changes in clamps and are in accordance with the drawings and specifications.	Yes / No.	

D Switchyard Earthing during construction stage:

SN	Description of Activity	Feed back	Remarks
1.	Check that while earthing conductor crossing the road is laid 300 mm below the road or at greater depth depending upon the site conditions.	Yes / No.	
2.	Check that while laying the Earthing conductor in outside area is buried at least 600 mm below the furnished ground level.	Yes / No.	
3.	Check that the earthing pads have been provided for the apparatus / equipments at accessible position.	Yes / No.	
4.	Check all steel columns, metallic stairs are connected to nearby earthing grid conductor by two earthing leads.	Yes / No.	
5.	Check of earthing of lightening fixtures, receptacles switches, junction boxes lighting conduits has been done by a separate earthing conductor.	Yes / No.	
6.	Check that the railway tracks within switchyard area has been earthed at a spacing of 30 Mts. / specified distance and also at both ends.	Yes / No.	
7.	Check cable trays has been connected to earthing flat of 50X6 mm / specified sized earthing flat at intervals specified in approved drawing.	Yes / No.	
8.	Check that this earthed flat is earthed at about 30 Mts. distance.	Yes / No.	
9.	All accessories in transformer and reactor like radiators tank, cooling banks etc are connected to the earthing grid at minimum two points.	Yes / No.	
10.	Check metallic conduits are not used as earth continuity conductor.	Yes / No.	
11.	Check flexible earthing connectors should be provided for the moving parts.	Yes / No.	

SN	Description of Activity	Feed back	Remarks
12.	Check sheath and armor of single core power cable is earthed at switchgear end and equipment side.	Yes / No.	
13.	Check contact surface of earthing pads for jointing free from scale, paint, enamel, grease, rust or dust.	Yes / No.	
14.	Check that light poles, junction boxes on the poles, cable and cable boxes / glands, lockout switches etc. are connected to the earthing conductor running along with the supply cable which intern is connected to the earthing grid conductor at a minimum two points.	Yes / No.	
15.	Check earthing conductor which is generally buried 2000 mm outside the switchyard fence. All the gates and every alternate post of the fence are to be connected to earthing grid.	Yes / No.	
16.	Check megger used for measuring soil resistivity is calibrated with desired accuracy.	Yes / No.	
17.	The earth resistivity has been measured in dry weather condition.	Yes / No.	
18.	Check the earthing of Transformers and Shunt reactor, earth pits are constructed as per relevant standard / approved drawing.	Yes / No.	
19.	Check that the measured value of combined earth resistance should be less than 1 Ohm.	Yes / No.	
20.	Check that for earth electrode and individual earth pits, this value should not be more than one Ohm.	Yes / No.	
21.	Check all non current carrying metal parts shall be effectively earthed by two separate and distinct earth connections (Indian Electricity Rule 61,67)	Yes / No.	
22.	Check that all pylon supports in the Fire Fighting HVSW system has been earthed to the earthmat.	Yes / No.	

E: GENERAL POINTS COMMON FOR ALL ACTIVITIES DURING EXCAVATION, CASTING OF FOUNDATION

Erection of structures, laying of Conductor, storage and transportation of material:

SN	Description of Activity	Feed back	Remarks
1.	Check Supervisors / Workmen have been provided with required healthy PPEs. Like (Safety helmet / Safety Belts / Safety Shoes / Gum Boot etc. as applicable)	Yes / No.	
2.	Check availability of First Aid Box with required medicines at site.	Yes / No.	
3.	Check Site Instruction register is available at site.	Yes / No.	
4.	Ensure Supervisor / Gang Leader always issues instruction to the Workmen including contractor labour before start of work.	Yes / No.	
5.	Ensure supervisory staff from Power Grid is available at site during construction.	Yes / No.	
6.	Check all driver and plant operators are holding valid driving license.	Yes / No.	
7.	Check the vehicle for rescue is available at site.	Yes / No.	
8.	Ensure engaged labour are aware of the job.	Yes / No	
9.	Ensure supervisor / workmen engaged in the field are aware of First Aid Techniques (Such as in case of Electric Shock, Fall from the	Yes / No.	

SN	Description of Activity	Feed back	Remarks
	height, Snake bite and the person rescued from buried under the debris, rescue of person from drowning etc.		
10.	Check for availability and to keep a record of nearby Hospital / Doctor in case of emergencies arises.	Yes / No.	
11.	While transporting heavy consignment of conductor / EW drums from central store to site by the use of Cranes, Truck, Tractor. The safety aspect for construction and failure of brake system of moving machinery is to be checked.	Yes / No.	
12.	At least one dry powder type of portable fire extinguisher shall be provided especially where explosive or blasting agents are used for excavation. (If applicable)	Yes / No.	
13.	Check the competence (Qualification / experience) of supervisor / gang leader of contractor.	Yes / No.	
14.	Wire mesh rolls shall be secured in order to prevent dangerous recoiling action.	Yes / No.	
15.	Proper unloading arrangement has been made at site (Preferably with crane) to unload the material.	Yes / No.	
16.	After unloading the material visual inspection of the materials has been carried out along with the erection contractor to check that the material has not been damaged or not (Galvanizing is proper or not) As per approved Field Quality Plan etc.	Yes / No.	
17.	While transporting the heavy laden equipment like transformer / Reactor by road from Rly Stn to Sub station check whether for all safety precaution taken. Like safe lifting capacity of crane, safe load on culvert / Bridge / Nala / Drain etc.and working plan is available at site with specific reference to safety e.g. local earthing, skilled & experience manpower, proper T&P, strength and LT wires / HT wires interrupting the height of equipment and the required clearance maintained etc. Permission to be obtained from concerned authority if required. "Impact recorder on the equipment like Reactor / Transformer must be installed during transportation"	Yes / No.	
18.	Check that the adequate and safe means of access and aggress has been provided for all work places as far as reasonably practicable and is being used by the workers.	Yes / No.	
19.	Check proper illumination is provided at the work places and their approaches including passage ways.	Yes / No.	
20.	Check that the lamps have been protected by suitable guards where necessary to prevent danger, in case the lamp breaks.	Yes / No.	
21.	Check loose materials which are not required for use shall not be placed or left so as dangerously to obstruct work places or passage ways.	Yes / No.	
22.	Check all projected nails has been removed or bent over to prevent injury.	Yes / No.	
23.	Check scrap, waste and rubbish has not been allowed to accommodate on the site or the scrap materials has been stored at the isolated place.	Yes / No.	
24.	Check that the worker while working at height scaffold materials, waste materials and tools are not being thrown by them to cause injury to any person.	Yes / No.	

SN	Description of Activity	Feed back	Remarks
25.	Check whether contractor has procured required quantity of PPE considering maximum number of erection gangs deployed at one time. Check the quantity of PPEs.	Yes / No.	
26.	Check that the PPEs required by the workmen are being utilized by them always.	Yes / No.	
27.	Check the worker is under constant surveillance by the other person while working at height.	Yes / No.	
28.	Check construction site has been barricaded for unauthorized persons / animals.	Yes / No.	
29.	Check that lifting appliances and machines and vehicles used on the construction site is of sound material and good quality and is free from patent defects and is strong enough to with safely the load and stresses to which they will be subjected.	Yes / No.	
30.	Check structures and equipment is being used only for the purpose for which they were intended.	Yes / No.	
31.	Check equipment has been operated by the competent person.	Yes / No.	
32.	Check portable ladders shall not exceed 9 Mts. in length, other wise may cause danger while climbing of person and back legs shall be equally braced.	Yes / No.	
33.	Check unskilled labour are not utilized for skilled jobs and only experience persons are deployed for erection.	Yes / No.	
34.	Check a well planed and documented procedure for the entire Construction works of Sub station shall be prepared by contractor and get approved from Power Grid for distribution to Contractors' field staff and Power Grid for follow up.	Yes / No.	
35.	Check no metallic measuring tapes are being used during expansion of charged bays.	Yes / No.	
36.	Check metal ladders are not being used in the vicinity of exposed live electrical equipment.	Yes / No.	
37.	Check one bore well is available for water supply in case Municipal Construction supply is not available	Yes / No.	
38.	Check charged area of a yard should be properly fenced off.	Yes / No.	
39.	Check ladders / lengthy articles / lengthy equipments etc. should always be carried in horizontal position.	Yes / No.	
40.	Check insurance by contractor for the labour to provide adequate coverage for any accident etc.	Yes / No.	

REMARKS IF ANY:

Signature	Signature	Signature
Name :	Name :	Name :
Designation:	Designation:	Designation :
Power Grid Rep.	Rep. from Contractor	Rep. from

ANNEXURE-4A

(SAFETY PLAN)

13. FORM OF SAFETY PLAN TO BE SUBMITTED BY THE CONTRACTOR WITHIN SIXTY DAYS OF AWARD OF CONTRACT

[TO BE EXECUTED ON A NON JUDICIAL STAMP PAPER WORTH RS. TWENTY ONLY]

SAFETY PLAN

NOW THEREFORE, the Contractor undertakes to execute the Contract as per the safety plan as follows:

- 1. THAT the Contractor shall execute the works as per provisions of Bidding Documents including those in regard to Safety Precautions / provisions as per statutory requirements.
- 2. THAT the Contractor shall execute the works in a well planned manner from the commencement of Contract as per agreed mile stones of work completion schedule so that planning and execution of construction works goes smoothly and consistently through out the contract duration without handling pressure in last quarter of the financial year/last months of the Contract and the shall be finalized in association with EMPLOYER Engineer In-charge/Project Manager from time to time as required.
- 3. THAT the Contractor has prepared the safe work procedure for each activity i.e. foundation works including civil works, erection, stringing (as applicable), testing & commissioning, disposal of materials at site / store etc. to be executed at site, which is enclosed at Annexure 1A (SP) for acceptance and approval of Engineer In-charge/Project Manager. The Contractor shall ensure that on approval of the same from Engineer In-charge/Project Manager , the approved copies will be circulated to Employer's personnel at site [Supervisor(s)/Executive(s)] and Contractor's personnel at site [Gang leader, supervisor(s) etc.] in their local language / language understood by gang.

THAT the Contractor has prepared minimum manpower deployment plan, activity wise as stated above, which is enclosed at **Annexure – 1B (SP)** for approval of Engineer In-charge/Project Manager.

- 4. THAT the Contractor shall ensure while executing works that they will deploy minimum 25% of their own experienced work force who are on the permanent roll of the company and balance 75% can be a suitable mixed with the hired gangs / local workers / casual workers if required. The above balance 75% work force should be provided with at least 10 days training by the construction agencies at sites and shall be issued with a certificate. No worker shall be engaged without a valid certificate. Hired gang workers shall also follow safe working procedures and safety norms as is being followed by company's workmen. It should also be ensured by the contractor that certified fitters who are climbing towers / doing stringing operations can be easily identifiable with a system like issue of Badge / Identification cards (ID cards) etc. Colour identification batches should be worn by the workers. Contractor has to ensure that inexperience workers / unskilled workers should not be deployed for skilled job.
- 5. THAT the Contractor's Gang leader / Supervisor / Senior most member available at every construction site shall brief to each worker daily before start of work about safety requirement and warn about imminent dangers and precautions to be taken against the imminent dangers (Daily Safety Drill). This is to be ensured without fail by Contractor and maintain record of each gang about daily safety instructions issued to workers and put up to EMPLOYER site In-charge for his review and record.
- 6. THAT the Contractor shall ensure that working Gangs at site should not be left at the discretion of their Gang Leaders who are generally hired and having little knowledge about safety. Gang leader should be experienced and well versed with the safe working procedures applicable for transmission line/ Sub Station works. In case gang is having Gang leader not on permanent roll of the company then additional Supervisor from company's own roll having thorough knowledge about the works would be deployed so as to percolate safety instructions up to the grass root level in healthy spirits. Contractor has to ensure close supervision while executing critical locations of transmission lines / sub stations and ensures that all safety instructions are in place and are being followed.
- 7. THAT the Contractor shall maintain in healthy and working condition all kind of Equipments / Machineries / Lifting tools / Lifting tackles / Lifting gears / All kind of Ropes including wire ropes / Polypropylene ropes etc. used for Lifting purpose during execution of the project and get them periodically examined and load tested for safe working load in accordance with relevant provisions and requirement of Building & other construction workers Regulation of Employment and Conditions of Services Act and Central Rule 1998, Factories Act 1948, Indian Electricity Act 2003 before start of the project. A register of such examinations and tests shall be properly maintained by the contractor and will be promptly produced as and when desired by the Engineer In-charge/Project Manager or by the person authorised by him. The Contractor has to ensure to give special attention on the formation / condition of eye splices of wire rope slings as per requirement of IS 2762 Specification for wire rope slings and sling legs.

THAT the Contractor has prepared a list of all Lifting machines, lifting Tools / Lifting Tackles / Lifting Gears etc. / All types of ropes and Slings which are subject to safe working load is enclosed at **Annexure – 2 (SP)** for review and approval of Engineer Incharge/Project Manager.

8. THAT the Contractor has to procure sufficient quantity of Personal Protective Equipment (PPE)conforming to Indian / International standards and provide these equipment to every workman at site as per need and to the satisfaction of Engineer-in-charge/Project

Manager of EMPLOYER. The Contractor's Site Supervisor/ Project Manager has to ensure that all workmen must use Personal Protective Equipment at site. The Contractor shall also ensure that Industrial Safety helmets are being used by all workmen at site irrespective of their working (at height or on ground). The Contractor shall further ensure use of safety shoes by all ground level workers and canvas shoes for all workers working at height, Rubber Gum Boots for workers working in rainy season and concreting job, Use of Twin Lanyard Full body Safety Harness with attachment of light weight such as aluminium alloy etc. and having features of automatic locking arrangement of snap hook, by all workers working at height for more than three meters and also for horizontal movement on tower shall be ensured by contractor. The Contractor shall not use ordinary half body safety harness at site. The Contractor has to ensure use of Retractable type fall arrestors by workers for ascending / descending on suspension insulator string and other similar works etc., Use of Mobile fall arrestor for ascending / descending from tower by all workers. The contractor has to provide cotton / leather hand gloves as per requirement, Electrical Resistance Hand gloves for operating electrical installations / switches, Face shield for protecting eyes while doing welding works and Dust masks to workers as per requirement. The Contractor will have to take action against the workers not using Personal Protective Equipment at site and those workers shall be asked to rest for that day and also their Salary be deducted for that day. EMPLOYER may issue warning letter to Project Manager of contractor in violation of above norms.

THAT the Contractor shall prepare a detailed list of PPEs, activity wise, to commensurate with manpower deployed, which is enclosed at **Annexure – 3 (SP)** for review and approval of Engineer In-charge/Project Manager. It shall also be ensured that the sample of these equipment shall be got approved from EMPLOYER supervisory staff before being distributed to workers. The contractor shall submit relevant test certificates as per IS / International Standard as applicable to PPEs used during execution of work. All the PPE's to be distributed to the workers shall be checked by EMPLOYER supervisory staff before its usage.

The Contractor also agrees for addition / modification to the list of PPE, if any, as advised by Engineer In-Charge/Project Manager.

9. THAT the Contractor shall procure, if required sufficient quantity of Earthing Equipment / Earthing Devices complying with requirements of relevant IEC standards (Generally IECs standards for Earthing Equipments / Earthing Devices are – 855, 1230, 1235 etc.) and to the satisfaction of Engineer In-Charge/ Project Manager and contractor to ensures to maintained them in healthy condition.

THAT the Contractor has prepared / worked out minimum number of healthy Earthing Equipments with Earthing lead confirming to relevant IS / European standards per gang wise during stringing activity/as per requirement, which is enclosed herewith at **Annexure** – **4 (SP)** for review and acceptance of Engineer In-Charge/ Project Manager prior to execution of work.

- 10. THAT the Contractor shall provide communication facilities i.e. Walky Talkie / Mobile Phone, Display of Flags / whistles for easy communication among workers during Tower erection / stringing activity, as per requirement.
- 11. THAT the Contractor undertakes to deploy qualified safety personnel responsible for safety as per requirements of Employer/Statutory Authorities.

THAT the Contractor employing more than 250 workmen whether temporary, casual, probationer, regular or permanent or on contract, shall employ at least one full time officer exclusively as qualified safety officer having diploma in safety to supervise safety aspects of the equipment and workmen who will coordinate with Engineer In-charge /Project Manager/Safety Coordinator of the Employer. In case of work being carried out through sub contractors the sub – contractor's workmen / employees will also be considered as the contractor's employees / workmen for the above purpose. If the number of workers are less than 250 then one qualified safety officer is to be deployed for each contract. He will report directly to his head of organization and not the Project Manager of contractor He shall also not be assigned any other work except assigning the work of safety. The curriculum vitae of such person shall be got cleared from EMPLOYER Project Manager / Construction staff.

The name and address of such safety officers of contractor will be promptly informed in writing to Engineer In-charge with a copy to safety officer - In-charge before start of work or immediately after any change of the incumbent is made during the currency of the contract. The list is enclosed at **Annexure – 5A (SP)**.

THAT the Contractor has also prepared a list including details of Explosive Operator (if required), Safety officer / Safety supervisor / nominated person for safety for each erection / stringing gang, list of personnel trained in First Aid Techniques as well as copy of organisation structure of the Contractor in regard to safety. The list is enclosed at **Annexure – 5B (SP)**.

- 12. The Project Manager shall have the right at his sole discretion to stop the work, if in his opinion the work is being carried out in such a way that it may cause accidents and endanger the safety of the persons and/or property, and/or equipment. In such cases, the Contractor shall be informed in writing about the nature of hazards and possible injury/accident and he shall comply to remove shortcomings promptly. The Contractor after stopping the specific work can, if felt necessary, appeal against the order of stoppage of work to the Project Manager within 3 days of such stoppage of work and decision of the Project Manager in this respect shall be conclusive and binding on the Contractor.
- 13. THAT, if, any Employer's Engineer/ supervisor at site observes that the Contractor is failing to provide safe working environment at site as per agreed Safety Plan / EMPLOYER Safety Rule/ Safety Instructions / Statutory safety requirement and creates hazardous conditions at site and there is possibility of an accident to workmen or workmen of the other contractor or public or the work is being carried out in an un safe manner or he continues to work even after being instructed to stop the work by Engineer / Supervisor at site / RHQ / Corp. Centre, the Contractor shall be bound to pay a penalty of Rs. 10,000/ per incident per day till the instructions are complied and as certified by Engineer / Supervisor of Employer at site. The work will remain suspended and no activity will take place without compliance and obtaining clearance / certification of the Site Engineer / Supervisor of the Employer to start the work.
- 14. THAT, if the investigation committee of Employer observes any accident or the Engineer In-charge/Project Manager of the Employer based on the report of the Engineer/Supervisor of the Employer at site observes any failure on the Contractor's part to comply with safety requirement / safety rules/ safety standards/ safety instruction as prescribed by the Employer or as prescribed under the applicable law for the safety of the

equipment, plant and personnel and the Contractor does not take adequate steps to prevent hazardous conditions which may cause injury to its own Contractor's employees or employee of any other Contractors or Employer or any other person at site or adjacent thereto, or public involvement because of the Contractor's negligence of safety norms, the Contractor shall be liable to pay a compensation of Rs. 10,00,000/- (Rupees Ten Lakh only) per person affected causing death and Rs. 1,00,000/- (Rupees One Lakh only) per person for serious injuries / 25% or more permanent disability to the Employer for further disbursement to the deceased family/ Injured persons. The permanent disability has the same meaning as indicated in Workmen's Compensation Act 1923. The above stipulations is in addition to all other compensation payable to sufferer as per workmen compensation Act / Rules

THAT as per the Employer's instructions, the Contractor agrees that this amount shall be deducted from their running bill(s) immediately after the accident, That the Contractor understands that this amount shall be over and above the compensation amount liable to be paid as per the Workmen's Compensation Act /other statutory requirement/ provisions of the Bidding Documents.

- 15. THAT the Contractor shall submit Near-Miss-Accident report along with action plan for avoidance such incidence /accidents to Engineer In-charge/ Project Manager. Contractor shall also submit Monthly Safety Activities report to Engineer In-charge/ Project Manager and copy of the Monthly Safety Activities report also to be sent to Safety In-charge at RHQ of the Employer for his review record and instructions.
- THAT the Contractor is submitting a copy of Safety Policy/ Safety Documents of its Company which is enclosed at **Annexure – 6 (SP)** and ensure that the safety Policy and safety documents are implemented in healthy spirit.
- 17. THAT the Contractor shall make available of First Aid Box [Contents of which shall be as per Building & other construction workers (Regulation of Employment and Conditions of Services Act and Central Rule 1998 / EMPLOYER Guidelines)] to the satisfaction of Engineer In-Charge/ Project Manager with each gang at site and not at camp and ensures that trained persons in First Aid Techniques with each gang before execution of work.
- 18. THAT the Contractor shall submit an 'Emergency Preparedness Plan' for different incidences i.e. Fall from height, Electrocution, Sun Stroke, Collapse of pit, Collapse of Tower, Snake bite, Fire in camp / Store, Flood, Storm, Earthquake, Militancy etc. while carrying out different activities under execution i.e. foundation works including civil works, erection, stringing (as applicable), testing & commissioning, disposal of materials at site / store etc. which is enclosed at **Annexure 7 (SP)** for approval of the Engineer In-Charge/ Project Manager before start of work.
- 19. THAT the Contractor shall organise Safety Training Programs on Safety, Health and Environment and for safe execution of different activities of works i.e. foundation works including civil works, erection, stringing (as applicable), testing & commissioning, disposal of materials at site / store etc. for their own employees including sub contractor workers on regular basis.

The Contractor, therefore, submits copy of the module of training program, enclosed at **Annexure – 9 (SP)**, to Engineer In-charge/Project Manager for its acceptance and approval and records maintained.

- THAT the Contractor shall conduct safety audit, as per Safety Audit Check Lists enclosed 20. at Annexure – 8 (SP), by his Safety Officer(s) every month during construction of Transmission Lines / Sub Stations / any other work and copy of the safety audit report will be forwarded to the Employer's Engineer In-charge / Site In-charge/Project Manager for his comments and feedback. During safety audit, healthiness of all Personal Protective Equipments (PPEs) shall be checked individually by safety officer of contractor and issue a certificate of its healthiness or rejection of faulty PPEs and contractor has to ensure that all faulty PPEs and all faulty lifting tools and tackles should be destroyed in the presence of EMPLOYER construction staff. Contractor has to ensure that each gang be safety audited at least once in two months. During safety audit by the contractor, Safety officer's feedback from EMPLOYER concerned shall be taken and recorded. The Employer's site officials shall also conduct safety audit at their own from time to time when construction activities are under progress. Apart from above, the Employer may also conduct surveillance safety audits. The Employer may take action against the person / persons as deemed fit under various statutory acts/provisions under the Contract for any violation of safety norms / safety standards.
- 21. THAT the Contractor shall develop and display Safety Posters of construction activity at site and also at camp where workers are generally residing.
- 22. THAT the Contractor shall ensure to provide potable and safe drinking water for workers at site / at camp.
- 23. THAT the Contractor shall do health check up of all workers from competent agencies and reports will be submitted to Engineer In-Charge within fifteen (15) days of health check up of workers as per statutory requirement.
- 24. THAT the Contractor shall submit information along with documentary evidences in regard to compliance to various statutory requirements as applicable which are enclosed at **Annexure 10A (SP)**.

The Contractor shall also submit details of Insurance Policies taken by the Contractor for insurance coverage against accident for all employees are enclosed at **Annexure – 10B (SP)**.

25. THAT a check-list in respect of aforesaid enclosures along with the Contractor's remarks, wherever required, is attached as **Annexure – Check List** herewith.

THE CONTRACTOR shall incorporate modifications/changes in this 'Safety Plan' necessitated on the basis of review/comments of the Engineer In-Charge/Project Manager within fourteen (14) days of receipt of review/comments and on final approval of the Engineer In-Charge/Project Manager of this 'Safety Plan', the Contractor shall execute the works under the Contract as per approved 'Safety Plan'. Further, the Contractor has also noted that the first progressive payment towards Services Contract shall be made on submission of 'Safety Plan' along with all requisite documents and approval of the same by the Engineer In-Charge/Project Manager.

IN WITNESS WHEREOF, the Contractor has hereunto set its hand through its authorised representative under the common seal of the Company, the day, month and year first above mentioned.

For and on behalf of

	M/s
WITNESS 1. Signature	Signature
Name	Name
2. Signature	Authorised representative
Name	(Common Seal)
Address	(In case of Company)

Note:

All the annexure referred to in this "Safety Plan" are required to be enclosed by the contractor as per the attached "Check List "

- 1. Safety Plan is to be executed by the authorised person and (i) in case of contracting Company under common seal of the Company or (ii) having the power of attorney issued under common seal of the company with authority to execute such contract documents etc., (iii) In case of (ii), the original Power of Attorney if it is specifically for this Contract or a Photostat copy of the Power of Attorney if it is General Power of Attorney and such documents should be attached to this Safety Plan.
- 2. For all safety monitoring/ documentation, Engineer In-charge / Regional In-charge of safety at RHQ will be the nodal Officers for communication.

CHECK LIST FOR SEFETY PLAN

S. N.	Details of Enclosure	Status of Submission of information/ documents	Remarks
1.	Annexure – 1A (SP) Safe work procedure for each activity i.e. foundation works including civil works, erection, stringing (as applicable), testing & commissioning, disposal of materials at site / store etc. to be executed at site.	Yes/No	
2.	Annexure – 1B (SP) Manpower deployment plan, activity wise foundation works including civil works, erection, stringing (as applicable), testing & commissioning, disposal of materials at site / store etc.	Yes/No	
3.	Annexure – 2 (SP) List of Lifting Machines i.e. Crane, Hoist, Triffor, Chain Pulley Blocks etc. and Lifting Tools and Tackles i.e. D shackle, Pulleys, come along clamps, wire rope slings etc. and all types of ropes i.e. Wire ropes, Poly propylene Rope etc. used for lifting purposes along with test certificates.	Yes/No	
4.	 Annexure – 3 (SP) List of Personal Protective Equipment (PPE), activity wise including the following along with test certificate of each as applicable: 1. Industrial Safety Helmet to all workmen at site. (EN 397 / IS 2925) with chin strap and back stay arrangement. 2. Safety shoes without steel toe to all ground level workers and canvas shoes for workers working on tower. 3. Rubber Gum Boot to workers working in rainy season / concreting job. 4. Twin lanyard Full Body Safety harness with shock absorber and leg strap arrangement for all workers working at height for more than three meters. Safety Harness should be with attachments of light weight such as of aluminium alloy etc. and having a feature of automatic locking arrangement of snap hook 	Yes/No	

S. N.	Details of Enclosure	Status	Remarks
		of Submission of information/ documents	
	 and comply with EN 361 / IS 3521 standards. 5. Mobile fall arrestors for safety of workers during their ascending / descending from tower / on tower. EN 353 -2 (Guided type fall arrestors on a floxible anotherage line) 		
	 arresters on a flexible anchorage line.) 6. Retractable type fall arrestor (EN360: 2002) for ascending / descending on suspension insulator string etc. 		
	 Providing of good quality cotton hand gloves / leather hand gloves for workers engaged in handling of tower parts or as per requirement at site. 		
	 Electrical Resistance hand gloves to workers for handling electrical equipment / Electrical connections. IS : 4770 		
	Dust masks to workers handling cement as per requirement.		
	 Face shield for welder and Grinders. IS : 1179 / IS : 2553 Other PPEs if any, as per requirement etc. 		
5.	 Other PPEs, if any, as per requirement etc. Annexure – 4 (SP) 		
	List of Earthing Equipment / Earthing devices with Earthing lead conforming to IECs for earthing equipments are – (855, 1230, 1235 etc.) gang wise for stringing activity/as per requirement.	Yes/No	
6.	Annexure – 5A (SP) List of Qualified Safety Officer(s) along with their	Yes/No	
7.	contact details. Annexure – 5B (SP)		
	Details of Explosive Operator (if required), Safety officer / Safety supervisor for every erection / stinging gang, any other person nominated for safety, list of personnel trained in First Aid as well as brief information about safety set up by the Contractor alongwith copy of organisation of the Contractor in regard to safety	Yes/No	
8.	Annexure – 6 (SP) Copy of Safety Policy/ Safety Document of the	Yes/No	
9.	Contractor's company Annexure – 7 (SP)		
J.	'Emergency Preparedness Plan' for different incidences i.e. Fall from height, Electrocution, Sun	Yes/No	

S. N.	Details of Enclosure	Status of Submission of information/ documents	Remarks
	Stroke, Collapse of pit, Collapse of Tower, Snake bite, Fire in camp / Store, Flood, Storm, Earthquake, Militancy etc. while carrying out different activities under execution i.e. foundation works including civil works, erection, stringing (as applicable), testing & commissioning, disposal of materials at site / store etc.		
10.	Annexure – 8 (SP) Safety Audit Check Lists (Formats to be	Yes/No	
11.	enclosed) Annexure – 9 (SP) Copy of the module of Safety Training Programs on Safety, Health and Environment, safe execution of different activities of works for Contractor's own employees on regular basis and sub contractor employees.	Yes/No	
12.	Annexure – 10A (SP) Information along with documentary evidences in regard to the Contractor's compliance to various statutory requirements including the following:		
(i)	Electricity Act 2003 [Name of Documentary evidence in support of compliance]	Yes/No	
(ii)	Factories Act 1948 [Name of Documentary evidence in support of compliance]	Yes/No	
(iii)	Building & other construction workers (Regulation of Employment and Conditions of Services Act and Central Act 1996) and Welfare Cess Act 1996 with Rules.	Yes/No	
(iv)	<i>compliance</i>] Workmen Compensation Act 1923 and Rules.	Yes/No	
	[Name of Documentary evidence in support of compliance]		
(v)	Public Insurance Liabilities Act 1991 and Rules. [Name of Documentary evidence in support of compliance]	Yes/No	

S. N.	Details of Enclosure	Status of Submission of information/ documents	Remarks
(vi)	Indian Explosive Act 1948 and Rules.	Yes/No	
	[Name of Documentary evidence in support of compliance]		
(vii)	Indian Petroleum Act 1934 and Rules.	Yes/No	
	[Name of Documentary evidence in support of compliance]		
(viii)	License under the contract Labour (Regulation & Abolition) Act 1970 and Rules.	Yes/No	
	[Name of Documentary evidence in support of compliance]		
(ix)	Indian Electricity Rule 1956 and amendments if any, from time to time.	Yes/No	
	[Name of Documentary evidence in support of compliance]		
(x)	The Environment (Protection) Act 1986 and Rules.	Yes/No	
	[Name of Documentary evidence in support of compliance]		
(xi)	Child Labour (Prohibition & Regulation) Act 1986.	Yes/No	
<u> </u>	[Name of Documentary evidence in support of compliance]	N (51	
(xii)	National Building Code of India 2005 (NBC 2005).	Yes/No	
	[Name of Documentary evidence in support of compliance] Indian standards for construction of Low/ Medium/	Yes/No	
(xiii)	High/ Extra High Voltage Transmission Line	res/no	
	[Name of Documentary evidence in support of compliance]		
(iv)	Any other statutory requirement(s) [<i>please specify</i>]	Yes/No	
	[Name of Documentary evidence in support of compliance]		
13.	Annexure – 10B (SP)		
	Details of Insurance Policies alongwith		

S. N.	Details of Enclosure	Status of Submission of information/ documents	Remarks
	documentary evidences taken by the Contractor for the insurance coverage against accident for all employees as below:		
(i)	Under Workmen Compensation Act 1923 and Rules. [Name of Documentary evidence in support of insurance taken]	Yes/No	
(ii)	Public Insurance Liabilities Act 1991 [Name of Documentary evidence in support of insurance taken]	Yes/No	
(iii)	Any Other Insurance Policies [Name of Documentary evidence in support of insurance taken]	Yes/No	

_

EMPLOYER

ANNEXURE-5

(DETAILS OF PUBLIC CONSULTATION)

ANNEXURE-5

(DETAILS OF PUBLIC CONSULTATION)

Sub: Public Consultation Program for power infrastructure development under Green Energy Corridor-ISTS-PART-D

Public Consultation for above mentioned transmission project has been successfully completed and information related to POWERGRID's project were furnished to people. There suggestions were received and their queries were resolved. The appropriate answers of the questions were replied to the people present in the consultation, the same is enclosed.

The details of POWERGRID's representatives who were present during public consultation:

Mr. 1 - 1 - 11. 11 T 1 (13) (16) 11 10 118 -

min in min in

(IIdel) (II)

11-4 11- +41

箱利雨

क्त प्राप्ता कार्यका

QUESTIONNAIRE (All questions and answers summarised)

Sub: Public Consultation Program for power infrastructure development under Green Energy Corridor-ISTS-PART-D. The following questions were asked by farmers present and the corresponding answers are given below:

The following queries were raised/asked by the people of the villages during Public consultation and informal group meetings and corresponding explanations given by POWERGRID representatives: –

- Q.1. Whether crop damage below the tower/ line would be compensated or not?
- Answer: Any types of crop damages during construction, compensation towards the extent of damages etc. will be paid to the affected person by POWERGRID after certification of Gram Pradhan/ tehsil.
- Q.2. How the compensation for crops will be decided?
- Answer: Compensation shall be assessed by Revenue dept. based on the yield and market cost of crop at the request and initiative of POWERGRID.
- Q.3. Is the survey of the line over. If yes then from which Khasra No is the line going?
- Answer: Yes the survey of the line is over but it is not possible to give the Khasra No. Khasra no is only taken before the commencement of the work from the concerned farmer.
- Q.4. What will happen if the line passes over house?
- Answer: During survey of line, POWERGRID tries to avoid routing of line above houses. If the line passes above house due to certain constraints, adequate Compensation shall be paid for the house as per norms.
- Q.5. Whether tree damage below the tower/ line would be compensated or not?
- Answer: During survey, POWERGRID tries to route the line in such a manner that minimum trees are coming in RoW. Compensation for tree damages are paid to the tree owners after certification by tehsil/ forest deptt.
- Q.6. If the land is in the name of two brothers, how will the compensation be given?
- Answer: If the land is in name of two brothers, then name of both brothers is filled in compensation performa during certification/ verification by tehsil. After that, compensation is distributed between the brothers or it is given to one of the brothers after taking NoC on stamp paper from the other brother.

- Q.7. Would we be benefited through this particular line?
- Answer: Construction of the line would not only benefit you but also the entire nation. POWERGRID will transmit the electricity to State Electricity Boards (SEB) and villagers will be provided electricity by SEBs which will lead to development of the area.
- Q.8. In case tower is constructed on Gram Panchayat Land?
- Answer: In case of Panchayat Land, compensation for damage will be paid to gram panchayat as per rules.
- Q.9. What proof will we have for crop damages?
- Answer: At the time of crop damages, a joint measurement of the affected area will be carried out with the affected person and compensation notice shall be filled containing details of affected person, name of line, tower location number, khasra no. area and type crop damaged during construction activity which will be jointly certified by POWERGRID official and affected person. The original notice will be send to tehsil for calculation of compensation and a copy of the same shall be provided to affected person.
- Q.10. Whether local people will be engaged during construction?
- Answer: All the unskilled work will be done through engagement of local labourers and construction materials like coarse aggregate, sand would be supplied by local traders apart from engagement of local material transport/vehicles. There will be direct and indirect economic benefit to the local people during construction.

पावर ग्रिड कारपोरेशन आफ इंडिया लिमिटेड

(भारत सरकार के रचला)

POWLR GRID CORPORATION OF INDIA LIMITED (A traveolment of table Encryptics)

400/220के.बी उभकेंद्र भडाइर शब्दीय राजमार्ग -11, थी जो युद्धेवर्ण सीकर शजस्थात - 332001 द्राप्तान 08001893521 रे. मार पावरावेटवीकर, जीवल कोम द्राप्तान के विकास के सामग्री के बार राज्य के बार कि विकास के बार राज्य के

विषयः-पादरणिख द्वापा । दित ऊर्जा गलियासा (अन्तर्सल्यीरः पारेषण प्रणाली-पाम प्रध्यम) के अनामीत वनाये जा रहे अर्जा आधासमूत अवागत विकास के संघट जन प्रसर्भ कार्यक्रम।

ाता के सम्पन्धकों में पुरालक के सामक के प्रतित के परिवर्तन के प्रतित के प्रतित के स्वतापूर्व महान के ति ते के प्रतित के प्रति ते के त्राहन के प्रति के प

- मन प्रताहित के फिर्म के उगी प्राण प्राण्डीयन में जिल्हा -

0501

지역에서

्मात क्रमा समित हो। १९९३ में महिल्ल, समिल् १९९३ में स्ट्रांस समिल १९१२ महिल्ल स्ट्रांस

Kunte Rate Minite Rate Minite Rate

वादरागड

परियोजना -

गाँव का नाग

दिनांक

जन परामश कार्यक्रम

पावर ग्रिड कारपोरेशन आफ इंडिया लिमिटेड



(भारत सरकार का उपक्रम)

POWER GRID CORPORATION OF INDIA LIMITED (A Government of India Enterprise)

400/220के.वी. उपकेंद्र, भवाडर राष्ट्रीय राजमार्ग -11., मी.ओ. खुडीवडी .सीकर, राजस्थान - 332001 दूरभाष: 09001893521., ई - मैल: <u>पावरविडसीकर (a) जोमेल कोस</u> 400/2208.V Substation, Bitadhader, NH-112P.O. Khurtheri, Sikar (Rajastian) - 332001 Tel: 09001893521. E - Mail: powergidsiker.accurateour

विषयः पावरग्रिड द्वारा हरित ऊर्जा गलियारा (अन्तर्राज्यीय पारेषण प्रणाली-भाग प्रथम) के अन्तर्गत बनाये जा रहे ऊर्जा आधारभूत ढांचा विकास के तहत जन परामर्श कार्यक्रम में किसानो द्वारा पूंछे गए सवाल व उनके जवाब:

परियोजना का नाम: 765kV D/C Ajmer-Bikaner Transmission Line गांव का नाम: Bambloo, District-Bikaner (Raj.) दिनांक: 15.07.2015

प्रश्न: लाईन/टावर के नीचे जो किसानों की फसल का नुकसान होगा. उसका क्या होगा ? उत्तर: लाईन/टावर के नीचे जो किसानों की फसल का नुकसान होगा. उसके उचित मुवावजे का भुगतान इस विभाग द्वारा, ग्राम प्रधान/तहसील द्वारा खसरा सत्यापन के पश्चात, फसल के मालिक को दिया जाता है |

प्रश्न: फसल का मुआवजा किस आधार पर दिया जायेगा ? उत्तर: फसल का मुआवजा तहसील द्वारा लगाया जाता है जो कि आपके खेत की फसल की उपज और बाजार भाव के आधार पर दिया जाता है ।





पावर ग्रिड कारपोरेशन आफ इंडिया लिमिटेड

(भारत सरकार का उपक्रम)

POWER GRID CORPORATION OF INDIA LIMITED (A Government of India Enterprise)

400/220के.वी. उपकेंद्र, भढाइर.राष्ट्रीय राजमार्ग -11,. पी.ओ. खुडीबड़ी ,सीकर. राजस्थान - 332001 दूरआष: 09001893521., ई - मेल: पावरशिडसीकर@जीमेल.कोम 400/220kV Substation, Bbadhadar, NII-I1.P.O. Khuribari, Sikar (Rajasthan) - 332001 Tel.: 09001893521, E - Mail: powergridsikar<u>(it.gmail.com</u>

प्रश्न: क्या इस लाईन का सर्वे हो चूका है, यदि हाँ तो हमारे गांव के किस किस खसरा संख्या से यह लाईन जा रही है ?

उत्तरः हाँ । इस लाईन का सर्वे हो चूका है परन्तु किस किस खसरा संख्या से यह लाईन जा रही है, यह बताना संभव नहीं है क्योंकि कार्य करने से पूर्व सम्बंधित खेत के किसान से ही खसरा संख्या ली जाती है ।

السملاح



ाण का ¹व्य में 1961 में व्य प्रजा

पावरग्रिड कारपोरेशन आफ इंडिया लिमिटेड (आरल सरकार का उपक्रम)



POWER GRID CORPORATION OF INDIA LIMITED (A Government of India Enterprise)

400/220के.वी. अपकेंद्र अवाहरराष्ट्रीय राजमार्ग नी३ मी.ओ. खुडीबडी सीकर सजस्थान - 332001 दूसमाघ: 09001893521 ई - सेल. पावरसिंहरविकर<u>व्यजी</u>सेल.कोंग 100 720kV Selestation Bladentar, NE-11,P.O. Kharman - Son (Easeman) - D.Con Tel. 19901893521, 1 - Mail percendition/jemail.com

uttellion := 765KN DIC Ajmos - Bultaner TIL

गाँव की नाम - ब्रिंडाल (GIMI - STAIATE (ATURZANIA)

雨雨 1510み115

जनपरामई कार्यक्रम

उपरिश्वत गणमान्य व्यक्तियों का विवरण :--

क्र.सं.	नाम	पता	हस्ताधर	अन्य विवरण
61	Aprilas'	arant.	and the e	
67-	125(11213) -	-14	Reality	
63	HAND = 121	1.v	ha	
0 t [‡]	August	130	mistard	+
05	マードモーラ	6	No	
el	GALTIN	8 A.	Ennin	
63	8415 82	S.C.K.	310000	- - 1712171 -
20	Hard Sign	£1.		
60	ALL THE	ti.	PACINI	引た

 $\frac{1}{r_{1}r_{2}} = \frac{2r_{1}r_{1}}{2r_{2}} + \frac{2r_{1}r_{2}}{r_{2}} + \frac{1}{r_{1}} = \frac{1}{r_{1}} + \frac{1}{r_{2}} + \frac{$



पावरग्रिड कारगोरेशन आफ इंडिया लिमिटेड (आरल सरकार का उपक्रम)

POWER GRID CORPORATION OF INDIA LIMITED (A Government of India Enterprise)

गविकार्गे का लिसराय

480/220के.वी. उपकेंद्र भहाइरसम्ट्रीय राजमार्ग 11 पी.ओ. खुत्तीवड़ी सोकर राजस्थान - 332001 द्र्रागथ: 09001893521 इं - मेल: गावरशिष्ठसीकर््यतीमेल,कोम 200 220kV Substation, Shadhadar, NEUT P.G. Klumbur, Siker Rapidaeu (* 11200) 161, 0900103821, E. Mail: powergrid-kanggourieu.

135

नाम	पता	इस्ताक्षर अन्य विव	र्ण
Repears	29	TENTRY	
Harrigh	47		
18-	<i></i>		~
1112 201 501	15		1
ware price	10	anardia	
	7-		
/	(
			1
	दाक्तमायाजन कवामज्ञाहन कामज्ञानि जिर्ने कामज्ञ स्वर्ग	भागवामा क भगवादाक भागवामा कि म भगवादा कि म	राज्यायास केवाजावास केवाजावा की क कांजानायी की मांजानाय कांजानायी की मांजानाय कांजानायी की मांजानाय को मार्ट्स्ट्रिय



(भारत सरकार का उपक्रम)

POWER GRID CORPORATION OF INDIA LIMITED (A Government of India Enterprise)

400/220के.वी. उपकेंद्र, भढाइर,राष्ट्रीय राजमार्ग -11,, पी.ओ. खुडीबड़ी ,सीकर, राजस्थान - 332001 दूरभाष: 09001893521., ई • मेल: पावरग्रिडसीकर@जीमेल.काम 400/220kV Substation, Bhadbadar, NH 11,P.O. Khuribari, Sikar (Rajasthan) - 332001 Tel.: 09001893521, F - Mail: powergridsikar@cenail.com

विषय: पावरग्रिड द्वारा हरित ऊर्जा गलियारा (अन्तर्राज्यीय पारेषण प्रणाली-भाग प्रथम) के अन्तर्गत बनाये जा रहे ऊर्जा आधारभूत ढांचा विकास के तहत जन परामर्श कार्यक्रम में किसानो दवारा पूंछे गए सवाल व उनके जवाब:

परियोजना का नाम: 765kV D/C Ajmer-Bikaner Transmission Line गांव का नाम: Mundsar, District-Bikaner (Raj.) दिनांक: 15.07.2015

प्रश्नः अगर यह लाईन मकान के ऊपर से जाती है तो उसका क्या होगा ?

उत्तर: सर्वे के दौरान यह कोशिश की जाती है कि लाईन मकान के उपर से ना निकले, फिर भी यदि किन्ही कारणों से लाईन मकान के ऊपर से जाती है तो उसके उचित मुवावजे का भुगतान सरकारी प्रक्रिया द्वारा मकान मालिक को किया जाता है |

प्रश्नः लाईन के नीचें जो किसानों के वृक्ष आयेंगे, उनका क्या होगा?

उत्तरः सर्वे के दौरान यह कोशिश की जाती है कि लाईन किसी हरे भरे बगीचे से ना निकले, फिर भी यदि किन्ही कारणों से लाईन हरे भरे बगीचे के ऊपर से जाती है तो उसके उचित मुवावजे का भुगतान इस विभाग द्वारा, तहसील/वन विभाग द्वारा खसरा सत्यापन के पश्चात्, वृक्ष के मालिक को किया जाता है |

soul

and a substance of the second s

anu pa a mini a ma sadur का मया है।



(भारत सरकार का उपक्रम)

POWER GRID CORPORATION OF INDIA LIMITED (A Government of India Enterprise)

400/220के.वी. उपकेंद्र, भढाडर,राष्ट्रीय राजमार्ग -11,, पी.ओ. खुडीबड़ी .सीकर, राजस्थान - 332001 दूरआष: 09001893521,, ई - मेल: पावरग्रिडसीकर@जीमेल.कोम 400/220kV Substation, Bhadhadar, NTI-11,P.O. Khuribari, Sikar (Rajastian) - 332001 Tel.: 09001893521, F - Mail : powergridsikar@gmail.com

प्रश्नः लाईन/टावर के नीचे जो किसानो की फसल का नुकसान होगा, उसका क्या होगा ? उत्तरः लाईन/टावर के नीचे जो किसानो की फसल का नुकसान होगा, उसके उचित मुवावजे का भुगतान इस विभाग द्वारा, ग्राम प्रधान/तहसील द्वारा खसरा सत्यापन के पश्चात्, फसल के मालिक को दिया जाता है |

प्रश्न: यदि जमीन दो भाईयों के नाम है तो मुआवजा किसे मिलेगा ?

उत्तरः यदि जमीन दो भाईयों के नाम है तो तहसील द्वारा खसरा सत्यापन करते समय दोनों भाईयों का नाम मुआवजा प्रपत्र में भरा जाता है तत्पश्चात इस विभाग द्वारा या तो मुआवजा दोनों भाईयों में बराबर बराबर बाँट दिया जाता है या फिर किसी एक भाई से स्टाम्प पेपर पर दुसरे भाई को मुआवजा देने के लिए अनापत्ति ले ली जाती है |

to pant's any 'S' 1990 to she i start i ga attitud

क्त मिल्ला के जिसके के समय है।

- 00 min 10



POWER GRID CORPORATION OF INDIA LIMITED (A Government of India Enterprise)

400/220के.वी, उपकेल भडाडर सन्दीय राजमाम - 51 थीं.जी. युडीबडी सीकर राजस्थान - 332001 दूरशाय: 0900/893521 ई - मेल: पावरांगडरीमेलर.जीमेल.कोम aon (2007 Substation Medianta, Shi 11,917, Khantan Sister Roadbory Subst Tel.: 0900 393521, F - Mail powergenbourger_math.com

altalionin - 765 11 DIE Ajmon - Bideanea TIL

गांव का गाम- 215272 जिला की नामेट (2161204164)

Idiation 15/07/15

जनगरामशे कोर्यक्षम

उपलियत गणमान्य व्यवितयों का विवरण -

क.सं.	नाम	प्रता	हस्ताक्षर	अन्य (वयरण
e01	E21 Mart 21 21	र्जुडसर	ESMINAR	
62	1016-119781	4	- Aller	
53	2121545 4162	T ₁ t	61 Mile	1
04	- आनित्त जुमार दिने	"Torse r	Sanon	
05	Termi & Egone 2115	0.00	and the second se	
nt	तो न्याहाम	Rescel	-	
67	राष	0	-=1,1	512
7 0	ATTENT	0	91011	
- 33		1.1	- 1919	1

and the second s



पावरग्रिड कारगोरेशन आफ इंडिया लिमिटेड (मारत शरकार का उपक्रम)

POWER GRID CORPORATION OF INDIA LIMITED (A Government of India Enterprise)

400/220के वी. उपकेंद्र शहादरराष्ट्रीय राजमार्ग -11 मी.ओ. खुडीबरी सीकर राजस्थान - 332001 द्रमावः 09001893521 ई - मंत्रः पादरग्रिडसीनर ाजीमेल.कोम

-4.0) UKV Substation, Binathadar, SR-17 P.O. Kharibart, Sako C. apathan) (32.01) Tel.: (980E893521), E. Mail. Sowergreesias/gamaacome

事.祖.	न्तुम	पता	हस्ताक्षर	जन्म विवरण
14	MISTRELU	भूरसर	3224121	
11	-1105191	Ű.	-il data	
12	13/42 W/61	14	- जेव	200100
			1	
		J		t
	1 =	1		
	1	1		
	1	1		

10000 W-1913 म्बिके के प्राणमित्र मिल्लेन-1 THE R. P. LEWISCON. S. LANSING Correct in the Conditioner Press 山、山市市村市の市山市の市市



(भारत सरकार का उपक्रम)

POWER GRID CORPORATION OF INDIA LIMITED (A Government of India Enterprise)

400/220के.वी. उपकेंद्र भढाइर राष्ट्रीय राजमार्ग -11,, पी.ओ. खुडीबड़ी ,सीकर, राजस्थान - 332001 दूरभाष: 09001893521.. ई - मेल: पावरग्रिडसीकर@जीमेल.कोम 400 (220kV Substation, Bhadhadar, NH-11, P.O. Khuribati, Sikar (Rajasthan) - 332001 Tel, 09001893521, E - Mail nowergridstkar/augmail.com

विषयः पावरग्रिड द्वारा हरित ऊर्जा गलियारा (अन्तर्राज्यीय पारेषण प्रणाली-भाग प्रथम) के अन्तर्गत बनाये जा रहे ऊर्जा आधारभूत ढांचा विकास के तहत जन परामर्श कार्यक्रम में किसानो द्वारा पूंछे गए सवाल व उनके जवाब:

परियोजना का नाम: 765kV D/C Ajmer-Bikaner Transmission Line गांव का नाम: Sajanwasi, District-Bikaner (Raj.) दिनांक: 15.07.2015

प्रश्नः इस लाईन से हम ग्रामवासियों का क्या फायदा होगा ?

- उत्तर: इस लाईन के निर्माण से आप सब के साथ साथ पुरे देश को फायदा है इस लाईन से पारेषित होने वाली बिजली राजस्थान सरकार को दी जाएगी और राजस्थान सरकार प्राप्त होने वाली बिजली को आपके गांव के साथ साथ राजस्थान राज्य के अन्य गांवो को भी बिजली बांटी जाएगी जिससे आपके गांव के साथ साथ राजस्थान राज्य के अन्य गांवों में बिजली संकट का समाधान होगा, रोजगार के नए नए अवसर पैदा होंगे और गांवों में खुशहाली आएगी |
- प्रश्नः अगर ग्राम पंचायत की जमीन पर टावर आता है तो उसका मुआवजा किसे दिया जायेगा ?
- उत्तर: अगर ग्राम पंचायत की जमीन पर टावर आता है तो उसकी क्षतिग्रस्त फसल का म्आवजा ग्राम पंचायत दिया जायेगा |

same

The Press of A Table 1

#版史に知って ううう

29 115-28 12 28 190

Cultive to Con



(भारत सरकार का उपक्रम)

POWER GRID CORPORATION OF INDIA LIMITED (A Government of India Enterprise)

400/220के.वी. उपकेंद्र, भढाडर,राष्ट्रीय राजमार्ग -11,, पी.ओ. खुडींबड़ी ,सीकर, राजस्थान - 332001 द्रभाष: 09001893521, ई - मेल: पावरशिडसीकर@जीमेल.कोम 400 /220kV Substation, Bhadhadar, NII-(1,P,O, Khoribari, Sikar (Rajasihan) - 332001 Tel.: 09001893521, E - Mail : powergridsikar@gmail.com

प्रश्न: फसल का नुकसान हो जाने पर हमें सबूत के तौर पर क्या दिया जायेगा? उत्तर: फसल का नुकसान हो जाने पर मौके पर ही क्षतिग्रस्त फसल की नाप की जाएगी और आपसे उस खेत का खसरा न. पुछा जायेगा तत्पश्चात मुआवजा प्रपत्र भरा जायेगा, जिसमे दिनांक, आपका नाम, पता, टावर संख्या, क्षतिग्रस्त फसल का विवरण, उसका क्षेत्रफल, आपके द्वारा दिया गया खसरा संख्या इत्यादि भरी जाएगी तथा आपके और इस विभाग के किसी कर्मचारी के हस्ताक्षर होंगे | जिसकी दो और प्रतिलिपि होगी, मूल को तहसील में खसरा सत्यापन और मुआवजा निर्धारण के लिए भेजा जायेगा तथा एक प्रति आपके और हमारे पास रहेगी |

Jour

10011/0_0000 - केत क्रिफ अंदी मा¹ क्लार 1, गुलिस अन्द्रमन्द्र on the dealer while and the set of the second

HOLD PERSON AND A 1997 AN 1999 1



पावरग्रिड कारपोरेशन आफ इंडिया लिमिटेड (भारत सरकार का उपक्रम)

POWER GRID CORPORATION OF INDIA LIMITED (A Government of India Enterprise)

400/220के.ची. उपकेंद्र भढाइरराष्ट्रीय राजमार्ग -11 पी.आ. खुडीबडी सीकर राजस्थाल - 332001 दुरुआव: 09001893521 ई - मेल: पावरसिंडरीकर@जीमल.कोम 200-2228V Substation, Bradmidar, SH -1,2-O Remainant, SH e (Banashar) - 27206 Tel.: 09001993531, L. Shall presented of small.com

altand : 783KV DIC Ajmer - Balcana TIL

गांव का नाग इगा जल भारी Tunni chanatz (270120701)

विनांक 15/07/11/-

जनपरामशे कार्यक्रम

उपस्थित गणमान्य व्यक्तियों का विवरण :-

क.सं	नाम	पता	हस्ताक्षर	अन्य विवरण
	HAMARAN THANK	रगाजन चार्सी	the mention	2.3-01 (200)
	SIMOUTINIC	14	·	1 May
63	Capitor Control	5,		20720
ty.	Easth	ts:		हतराम
2-0-	MICSIA	¢ 1		हार राम विजयपाल
56	ather Hicoward	4)		
67	o ta arm	è.		L(Y)J
65	Surveyer and	Α.		जीकाराज्य
- 039	वोजाशम् । नाट	41		

(a) a second se second sec



(भारत सरकार का उपक्रम)

POWER GRID CORPORATION OF INDIA LIMITED

(A Government of India Enterprise)

180/220के ती. अपकेंद्र महाइरशब्दीय राजमांग -11 पी.ओ. खुडीवडी मॉकर राजम्यान - 332001

द्रामावः 09001893521 ई - मेलः पावरणिडसीकर:्जीसेल.कोम 100/2206" Substation, Wordfracher, NH-11,P.O. Rfurtham Silvar (Rapssiden) 33/2076 Tel. 09001893521, 1. Mail: powergadsikaen_gmail.com

क्र.सं.	नास	पता	हस्ताक्षर	अन्य विवरण
177	- hours	माजनवासी	31 (Jr1×2/	
17 -	1-4510117131	1.	105-1-11-11	
12-	CUSI TON	<i>l</i> ,	डोमारिङ	
13	ADNIER	t.	उराजीराज	
14	अमा शाज	15	SHUER	
-15	5-2115124	11	2.511 (1.5%	
		T		
		/		
	1	-		

उपस्थित गणमान्ध व्यक्तियों का विवरण :-

and an art of the set 11.22. on particular design of the second second



(भारत सरकार का उपक्रम)

POWER GRID CORPORATION OF INDIA LIMITED (A Government of India Enterprise)

400/220के.वी. उपकेंद्र, भढाइर, शब्ट्रीय राजमार्थ -11,, पी.झां, खुडीबड़ी ,सीकर, राजस्थान - 332001 द्रमापः 09001893521., ई - मेल: प्रावरविहसीकरतःजीमेल.कोम 400 (220kV Substation, Bhadhader, NH-11, P.O. Khasibari, Sikas (Rajasihan) - 332001 Tel: 09001893521, 1 - Mail: powergridstkar a grout com

विषयः पावरग्रिङ द्वारा हरित ऊर्जा गलियारा (अन्तर्राज्यीय पारेषण प्रणाली-आग प्रथम) के अन्तर्गत बनाये जा रहे ऊर्जा आधारभूत ढांचा विकास के तहत जन परामर्श कार्यक्रम में किसानो द्वारा पूंछे गए सवाल व उनके जवाबः

परियोजना का नाम: 765kV D/C Ajmer-Bikaner Transmission Line गांव का नाम: Anwaliyasar, District-Nagaur (Raj.) दिनाक: 15.07.2015

प्रश्नः लाईन/टावर के नीचे जो किसानो की फसल का नुकसान होगा, उसका क्या होगा ? उत्तर: लाईन/टावर के नीचे जो किसानो की फसल का नुकसान होगा, उसके उचित मुवावजे का भुगतान इस विभाग द्वारा, ग्राम प्रधान/तहसील द्वारा खसरा सत्यापन के पश्चात, फसल के मालिक को दिया जाता है |

प्रश्न: अगर यह लाईन मकान के ऊपर से जाती है तो उसका क्या होगा ? उत्तर: सर्वे के दौरान यह कोशिश की जाती है कि लाईन मकान के उपर से ना निकले, फिर भी यदि किन्ही कारणों से लाईन मकान के उत्पर से जाती है तो उसके उचित मुवावजे का भुगतान सरकारी प्रक्रिया द्वारा मकान मालिक को किया जाता है |



in and ind dependence (m)



(भारत सरकार का उपक्रम)

POWER GRID CORPORATION OF INDIA LIMITED (A Government of India Enterprise)

400/220के.वी. उपकेंद्र, भढाइर, राष्ट्रीय राजमार्ग -11., पी.ओ. खुडीबड़ी .सीकर, राजस्थान - 332001 दूरभाष: 09001893521., ई - मेल: पावरग्रिडसीकर@जीमेल.कोम 400/220kV Substation, Bhadhacar, NII-11.P.O. Khuribari, Sikar (Rajasthan) - 332001 Tel: 09001893521, E - Mail: powergridsikar@gmail.com

प्रश्नः फसल का नुकसान हो जाने पर हमें सबूत के तौर पर क्या दिया जायेगा ? उत्तरः फसल का नुकसान हो जाने पर मौके पर ही क्षतिग्रस्त फसल की नाप की जाएगी और आपसे उस खेत का खसरा न. पुछा जायेगा तत्पश्चात मुआवजा प्रपत्र भरा जायेगा, जिसमे दिनांक, आपका नाम, पता, टावर संख्या, क्षतिग्रस्त फसल का विवरण, उसका क्षेत्रफल, आपके द्वारा दिया गया खसरा संख्या इत्यादि भरी जाएगी तथा आपके और इस विभाग के किसी कर्मचारी के हस्ताक्षर होंगे | जिसकी दो और प्रतिलिपि होगी, मूल को तहसील में खसरा सत्यापन और मुआवजा निर्धारण के लिए भेजा जायेगा तथा एक प्रति आपके और हमारे पास रहेगी |

-in al



ाज हता. सिन्दु २ २५ जन्म र उस कर्म ही।



(आरत सरकार का उपक्रम)

POWER GRID CORPORATION OF INDIA LIMITED (A Government of India Enterprise)

400/220के.बी. उपकेंद्र भ्रेडाइरराष्ट्रीय राजमार्ग -11 भी.ओ. खुडीबडी सीकर राजस्थान 332001 द्रमाथः 08001893521 इ - मलः पाटरणिवसीलर<u>ाजीमेल को</u>म 40.1 ZOLV Substation, Bhadhadar, SH-(LPC) is such in the application of 32000 fel: 0200 LOGS2 1 Mat. powergeness are appendiated.

Billaner TIL AJMG2 -

D/C परियोजना : 76510V

TENTILEAS गोंच का नाम atierte inter

(計画 15/02/15-

अन्तपन गर्श कार्यक्रम

उपस्थित गणमान्य व्यक्तियों का विवरण -

新.荒.	नाम	पत्ता	हस्ताक्षर	अन्य विवरण
- TE	24/10-11 2124	अंति जिमासर्		4121-11/14
62	लच्छीमा	.L.e		
29	TUCLEUM'	έţ		
12/3	हुक्रगाराम	65		के जा भारत
05	कुम्भाराम	1.	-	4
56	Solart	В.	149105	t
63	पुर्णारम		fation	1 martin
42	किङ्गास्त्रास्त्र इत	r:	किंगू में में इस्ट्रेन हों।	<u>e</u>
60	CHAS PILM	£.+	0.9	

1 - 5 - 57 (904) 11-31-2 The set of THE R. · 101 4 + 01



पावरग्रिड कारगोरेशन आफ इंडिया लिमिटेड (आरत सरकार का उपक्रम)

POWER GRID CORPORATION OF INDIA LIMITED (A Government of India Enterprise)

400/220क.वी. उपकेंद्र महाइरराष्ट्रीय राजमार्ग -11 जी.ओ. खुडीवड़ी सोकर राजस्थान - 332001 दूरआषः 09001893521 ई अलः पावरचिडग्रीकर्@जीमल कोम 400 /26kV Substanno, Dhadhadao, MI-11,P.O. Khensbari, M.a. (E. gasthan) - 52/001 Tel. 50001893521, E. Mail, proceptidelkerogram.2001

क्र.सं.	व व्यक्तियों का विवरण :- नाम	पता	हस्ताभर	अन्य विवरण
st.tt.	Purenser!	अंबलिमासर	Da	
Q.	eta aim	-(+	Start	+
12	SIPER PART	9	रनिज्ञा	4 51
13	-उनी देवी-	7.0		
14	रामी हेनी	r	7 04	1
- 15	सन्तीष देन-		स्वोद्ध्य	8
16	प्रतारि ।	4.4	intal	
1.7	ीतकाश ि त	41	विछम 	
18	सिनी	1.	Baberry	
1.		- fr	Mangaro	
2	and the second sec	ar.	新闻 (1994)	14.
	१ पन्नराम	₽1.	C' TH	2
	3 atornaris shier.	1)	Des Her	9-
	3 monorst stact	<1° + · ·	(12)	31

THE PERSONNEL CONTRACT

THE WER IN THEFT



(आरत सरकार का उपक्रम)

POWER GRID CORPORATION OF INDIA LIMITED (A Government of India Enterprise)

400/220के.वी. उपकेंद्र भढाइर राष्ट्रीय राजमार्ग -11,, पी.ओ. खुडीबड़ी ,सीकर, राजस्थान - 332001 दूरभाष: 09001893521, ई - मेल: पावरग्रिइसीकर@जीमेल.कोम 400 /220kV Substation, Bhadhadar, NH-t1, P.O. Khuribari, Sikar (Rajasthan) - 332001 1el.: 09001893521, E - Mail powergridsikar@gmail.com

विषय: पावरग्रिड द्वारा हरित ऊर्जा गलियारा (अन्तर्राज्यीय पारेषण प्रणाली-भाग प्रथम) के अन्तर्गत बनाये जा रहे ऊर्जा आधारभूत ढांचा विकास के तहत जन परामर्श कार्यक्रम में किसानो द्वारा पूंछे गए सवाल व उनके जवाब:

परियोजना का नाम: 765kV D/C Ajmer-Bikaner Transmission Line गांव का नाम: Somna, District-Nagaur (Raj.) दिनांक: 15.07.2015

प्रश्नः फसल का मुआवजा किस आधार पर दिया जायेगा ? उत्तरः फसल का मुआवजा तहसील द्वारा लगाया जाता है जो कि आपके खेत की फसल की उपज और बाजार भाव के आधार पर दिया जाता है |

प्रश्नः लाईन/टावर के नीचे जो किसानों की फसल का नुकसान होगा, उसका क्या होगा? उत्तर: लाईन/टावर के नीचे जो किसानो की फसल का नुकसान होगा, उसके उचित मुवावजे का भुगतान इस विभाग द्वारा, ग्राम प्रधान/तहसील द्वारा खसरा सत्यापन के पश्चात, फसल के मालिक को दिया जाता है |

- प्रश्नः क्या इस लाईन का सर्वे हो चूका है, यदि हाँ तो हमारे गांव के किस किस खसरा संख्या से यह लाईन जा रही है ?
- उत्तरः हाँ । इस लाईन का सवैं हो चूका है परन्तु किस किस खसरा संख्या से यह लाईन जा रही है, यह बताना संभव नहीं है क्योंकि कार्य करने से पूर्व सम्बंधित खेत के किसान से ही खसरा संख्या ली जाती है | الرجل

anges setting the second of the presence solution point needs to be appointed. Parame

The second second



(भारत सरकार का उपक्रम)

POWER GRID CORPORATION OF INDIA LIMITED (A Government of India Enterprise)

400/220के.बी. उपकेंद्र, भढाडर,राष्ट्रीय राजमार्ग -11., पी.ओ. खुडीबड़ी सीकर, राजस्थान - 332001 दूरभाष: 09001893521., ई - मेल: पावरग्रिइसीकर@जीमेल.कोम 400/220kV Substation, Bhadhanar, NH-11.P.O. Khurlbari, Sikar (Rajasthan) - 332001 Tel: 09001893521, E - Mail: powergridsikar@gpail.com

प्रश्नः लाईन के नीचे जो किसानों के वृक्ष आयेंगे, उनका क्या होगा ? उत्तरः सर्वे के दौरान यह कोशिश की जाती है कि लाईन किसी हरे भरे बगीचे से ना जिकले, फिर भी यदि किन्ही कारणों से लाईन हरे भरे बगीचे के ऊपर से जाती है तो उसके उचित मुवावजे का भुगतान इस विभाग द्वारा, तहसील/वन विभाग द्वारा खसरा सत्यापन के पश्चात्, वृक्ष के मालिक को किया जाता है |

الا ه

and the first and the second section (



भन्म विवरण

पावरग्रिड कारपोरेशन आफ इंडिया लिमिटेड (भारत सरकार का उपक्रम)

POWER GRID CORPORATION OF INDIA LIMITED (A Government of India Enterprise)

Ajmes - Billianez.

TIL

400/720क.वी. उनकेंद्र अदाइरराष्ट्रीय राजमार्ग -11 पी.शो. खुदीबढ़ी मीकर राजस्थान - 332001 द्रमात्रः 09001893521 ई - मन पादरग्रिहसीक्रय@सोनेल.कोटा 400 CZERV Substation, Binachadan, MIT- (1, P.) - Knucibari Solar (Reparation) - 21200 161, 00001853521, 1 - Mail: powergrobal conjugation den

परियोजना > 735 ℃ \$ 0/2

गोव का लाम - २नो भक्षा

昭前毎-15107/15-

(min- state (Elaverin)

जनगरामर्श कार्यक्रम

उपस्थित गणगान्य व्यक्तियां का विवरण -

新闻	नाम	पता	इत्तादार जन्म गण्म
ui	Hailez	सोभवगि	HATEC
02-	IMPIPIE	10.	×1201 57 51/11
03 -	Partz_		Oan
1- 04	Transfier Ch	<i>i</i> y.,	Cont
- 25	अर्जुन कि	to .	1542
0.0	ditter and	(i)	करने राम
67-	सुरेजासह -	11	
D/8	मुरेश	e I	33 227
- 09	TETERLINT	11	Virtuar SA

con high



पावरग्रिड कारगोरेशन आफ इंडिया लिमिटेड (आरत सरकार का उपक्रम)

POWER GRID CORPORATION OF INDIA LIMITED (A Government of India Enterprise)

400/220के.वी. उपकेंद्र भडाउरराष्ट्रीय राजमार्ग -11 पो.ओ. खडीवडी सीकर राजस्थान - 332001 द्रभाष: 09001893521 ई - मेल: पावरणिडसीकर@जीमेल.कोस (0) 22 189 Substation, Hilaffandar, SH-11, P.O. Khardyan, Sikor (Remacharo), 737901 Tel. (1993) 591521. F. Mail. provergieds, Longgon, Com-tral. (1993) 1891521. F. Mail. provergieds, Longgon, Com

क.स.	नाम	्र पता	हस्ताधार	अन्य विवरण
10	וצורדינב	AUTION	0100/25	
1	all store is	AN SHOTT	व्यजोशभ	1
1-2	nordies	10	जनप्र) I
13	MANDI ZIX	is	finar	
14	qualitizi	11	יא דרולב ובי	0
15-	101121	r .	- Adisi)
16	477212	/ r	196718	121
17	ainita	Up.	18 1 N 10	

- policy of the first form of the other of the second s ----REPAIRED FOR THE PARTY OF T



(भारत सरकार का उपक्रम)

POWER GRID CORPORATION OF INDIA LIMITED (A Government of India Enterprise)

400/220के.वी. उपकेंद्र, अठाडर,राष्ट्रीय राजमार्ग -11,, पी.ओ. खुडीबड़ी ,सीकर, राजस्थान - 332001 दूरआष: 09001893521,, ई - मेल: पावरग्रिडसौकर@जीमेल.कोम 400 (220kV Substation, Bhadhadar, NTI-11,P.O. Khuribari, Sikar (Rajasthan) - 332001 Tel:: 09001893521, H - Mail: powergridsikar@gmail.com

विषयः पावरग्रिड द्वारा हरित ऊर्जा गलियारा (अन्तर्राज्यीय पारेषण प्रणाली-भाग प्रथम) के अन्तर्गत बनाये जा रहे ऊर्जा आधारभूत ढांचा विकास के तहत जन परामर्श कार्यक्रम में किसानो द्वारा पूंछे गए सवाल व उनके जवाबः

परियोजना का नाम: 765kV D/C Ajmer-Bikaner Transmission Line गांव का नाम: Bhawla, District-Nagaur (Raj.) दिनांक: 16.07.2015

प्रश्नः इस लाईन से हम ग्रामवासियों का क्या फायदा होगा?

- उत्तर: इस लाईन के निर्माण से आप सब के साथ साथ पुरे देश को फायदा है इस लाईन से पारेषित होने वाली बिजली राजस्थान सरकार को दी जाएगी और राजस्थान सरकार प्राप्त होने वाली बिजली को आपके गांव के साथ साथ राजस्थान राज्य के अन्य गांवो को भी बिजली बांटी जाएगी जिससे आपके गांव के साथ साथ राजस्थान राज्य के अन्य गांवो में बिजली संकट का समाधान होगा, रोजगार के नए नए अवसर पैदा होंगे और गांवों में खुशहाली आएगी |
- प्रश्नः अगर ग्राम पंचायत की जमीन पर टावर आता है तो उसका मुआवजा किसे दिया जायेगा ?
- उत्तर: अगर ग्राम पंचायत की जमीन पर टावर आता है तो उसकी क्षतिग्रस्त फसल का मुआवजा ग्राम पंचायत दिया जायेगा |

10-06

ՅԴ աջենտու (՝ "Ռջիլ, հայշել չ հացի՝ չել չշերել չչչել է չույիլ։ ⊐րորդ որողեցնարու չ՝ Աշխորհ, եր (։ շինքի չք հորդացիչ, (Բ՝ իեխ պատ

In the FTF F T T B T TO THE TO THE



(भारत सरकार का उपक्रम)

POWER GRID CORPORATION OF INDIA LIMITED (A Government of India Enterprise)

400/220के.वी. उपकेंद्र अढाइर राष्ट्रीय राजमार्ग -11,, पी.ओ. खुडीबडी .सीकर, राजस्थान - 332001 दूरआष: 09001893521, ई - मेल: पावरग्रिडसीकर@जीमेल.कोम 400/220kV Substation, Bhadhadar, NII-11,P.O. Kheribari, Sikar (Rajasthan) 332001 Tel:: 09001893521, E - Mail: powergridsikar(agmail.com

प्रश्नः लाईन के नीचे जो किसानो के वृक्ष आयेंगे, उनका क्या होगा ? उत्तरः सर्वे के दौरान यह कोशिश की जाती है कि लाईन किसी हरे भरे बगीचे से ना निकले, फिर भी यदि किन्ही कारणों से लाईन हरे भरे बगीचे के उपर से जाती है तो उसके उचित मुवावजे का भुगतान इस विभाग द्वारा, तहसील/वन विभाग द्वारा खसरा सत्यापन के पश्चात्, वृक्ष के मालिक को किया जाता है |

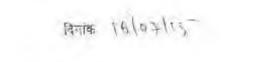
प्रश्न: यदि जमीन दो भाईयों के नाम है तो मुआवजा किसे मिलेगा ?

उत्तरः यदि जमीन दो भाईयों के नाम है तो तहसील द्वारा खसरा सत्यापन करते समय दोनों भाईयों का नाम मुआवजा प्रपत्र में भरा जाता है तत्पश्चात इस विभाग द्वारा या तो मुआवजा दोनों भाईयों में बराबर बराबर बाँट दिया जाता है या फिर किसी एक भाई से स्टाम्प पेपर पर दुसरे भाई को मुआवजा देने के लिए अनापति ले ली जाती है।



um प्रोमेलिये में प्रायम जिल्हा है।

naminanis a, anting to €, and a, train a strain annound Santa Strain (A' min (Santa Strain anno (Santa))



ann († 2007) Substation, Meadhadar, SHT-51,000, Klugdser, Sakar (Ray (than) † 53260) Tel. (99)(01897521 – L. Mail: powerg-doite-granul.com

तूरक्षाय: 09001893521 ई - मेल: पावरस्थिडसीकर@जीहेल कोम

पावरग्रिड कारपोरेशन आफ इंडिया लिमिटेड (आरत सरकार का उपक्रम)

POWER GRID CORPORATION OF INDIA LIMITED

(A Government of India Enterprise)

Avider - Billiance TIL

Contro - month

गविका नाम - अमादाकम

परियोजना :- 785168 510

जनपरामशे कार्यक्रन

उपस्थित गणमान्य व्यक्तियों का विवरण :-

ळ.सं	नाम	पसा	हरताधर अन्य विवरण
\$2.5 m	With Ist E	अमिला	अन्त गिर्धे
61_	Strail Stati	41	-yourded
43	Acau	<i>t</i> •	ment
10.4	स्याम	ŧ,	- 41×101
05	1418-03/2221	-14 -	रिग्रेअर्राम्
01.	अरत सिंह	¥3	- मार्ग्सिश्च - जानकीक्तान्त
01	र अभिकारी	τy	
08	Halland	**	they what
相当	AVE SUN	L.	sea data

a tribu Weller art part is differ i sufferie = 1944H ---Colo

of subject on the local

पावरगिड 400/220के.बी. उपकेंद्र शहाहरराष्ट्रीय राजमाले -11 पी.मी. खुडीबडी सीकर राजस्थान 332001



(आरत सरकार का उपक्रम)

POWER GRID CORPORATION OF INDIA LIMITED

(A Government of India Enterprise)

400/220क तो उपकेंद्र अव्यादरशाष्ट्रीय राजमार्च -11 पी ओ खुडीबडी साकर राजस्थान - 332001 द्रामाणः 09001893521 ई - मेलः पावरणिउसीवउळजीमेल कोन

100. (20) V Substitution, Bliadhadar, 511 (1, P.O. Khurilein, Sikar (Rajasiban), 332061 (p) 09001893521, E. Mail. proceedings. (primal.gov)

क्र.स	माम	पता	हस्ताक्षर	अन्य विवरण
10	STATE FOR	-Julant	A	
1.0	elledrill	÷).	orghy	
12-	आबर फ्रेंह	4	1 the second	int
13	3 ast TOIN NOT	٠٢.	Alexander	
14	\$1201 2187	4	द्री खोद्राम	
15	दानम्पाम	πų	20122/12	
16	ENGLOCH	11	122/11/2/0	t
13-	HEG DA	FT	adt .	
18	3 M Kel	11	त्रुषार्थह	

जनिमन गणगाच्य त्यतिनयौँ का तिवरण '-

HH 17195 -21/45 Ch gan Do no sta Certra 1.1.5 on their disease in which the states



(भारत सरकार का उपक्रम)

POWER GRID CORPORATION OF INDIA LIMITED (A Government of India Enterprise)

400/220के.वी. उपकेंद्र, भढाडर,राष्ट्रीय राजमार्ग -11,, पी.ओ. खुडीबड़ी .सीकर, राजस्थान - 332001 दूरभाष: 09001893521,, ई - मेल: पावर्खिडसीकर@जीमेल.कोम 400/220kV Substation, Bhadhadar, NH-11.P.O. Khuribari, Sikar (Rajasthan) - 332001 Tel::09001893521, E - Mail: powergridsikar@gnail.com

विषयः पावरग्रिड द्वारा हरित ऊर्जा गलियारा (अन्तर्राज्यीय पारेषण प्रणाली-भाग प्रथम) के अन्तर्गत बनाये जा रहे ऊर्जा आधारभूत ढांचा विकास के तहत जन परामर्श कार्यक्रम में किसानो द्वारा पूंछे गए सवाल व उनके जवाबः

परियोजना का नाम: 765kV D/C Ajmer-Bikaner Transmission Line

गांव का नाम: Paliyas. District-Nagaur (Raj.)

दिनांक: 16.07.2015

- प्रश्नः अगर ग्राम पंचायत की जमीन पर टावर आता है तो उसका मुआवजा किसे दिया जायेगा ?
- उत्तर: अगर ग्राम पंचायत की जमीन पर टावर आता है तो उसकी क्षतिग्रस्त फसल का मुआवजा ग्राम पंचायत दिया जायेगा |

प्रश्नः फसल का नुकसान हो जाने पर हमें सबूत के तौर पर क्या दिया जायेगा?

उत्तर: फसल का नुकसान हो जाने पर मौके पर ही क्षतिग्रस्त फसल की नाप की जाएगी और आपसे उस खेत का खसरा न. पुछा जायेगा तत्पश्चात मुआवजा प्रपत्र भरा जायेगा, जिसमे दिनांक, आपका नाम, पता, टावर संख्या, क्षतिग्रस्त फसल का विवरण, उसका क्षेत्रफल, आपके द्वारा दिया गया खसरा संख्या इत्यादि भरी जाएगी तथा आपके और इस विभाग के किसी कर्मचारी के हस्ताक्षर होंगे | जिसकी दो और प्रतिलिपि होगी, मूल को तहसील में खसरा सत्यापन और मुआवजा निर्धारण के लिए भेजा जायेगा तथा एक प्रति आपके और हमारे पास रहेगी |



ะสูปม้ายให้สีร้า (ปกรี่มีมีราย) - 1 (ปกรี่ยา 24,11/26) (ปรี่มีปกรี่ยา) ม∎นิยาศรี แต่การนะ (ปรี่ราย) คนให้น่า 55 (ปรี่ยาวิทางการ 11) - 25 (ปร



(भारत सरकार का उपक्रस)

POWER GRID CORPORATION OF INDIA LIMITED (A Government of India Euterprise)

400/220के.वी. उपकेंद्र, अटाडर,राष्ट्रीय राजमार्ग -11, पी.ओ. खुडीबड़ी सीकर, राजस्थान - 332001 दूरभाष: 09001893521, ई - मॅल: पावरश्चिडसीकर@जीमेल.कोम 400/220kV Substation, Bhadhadar, NH-11, P.O. Khuriban, Star (Rajasthan) - 332001 Tel.: 09001893521, L - Mail peworgridsikarriagmail.com

प्रश्नः फसल का मुआवजा किस आधार पर दिया जायेगा ? उत्तरः फसल का मुआवजा तहसील द्वारा लगाया जाता है जो कि आपके खेत की फसल की उपज और बाजार भाव के आधार पर दिया जाता है |

प्रश्नः लाईन के नीचे जो किसानों के वृक्ष आयेंगे, उनका क्या होगा?

उत्तरः सर्वे के दौरान यह कोशिश की जाती है कि लाईन किसी हरे भरे बगीचे से ना निकले, फिर भी यदि किन्ही कारणों से लाईन हरे भरे बगीचे के ऊपर से जाती है तो उसके उचित मुवावजे का भुगतान इस विभाग द्वारा, तहसील/वन विभाग द्वारा खसरा सत्यापन के पश्चात्, वृक्ष के मालिक को किया जाता है |

40-H



HILL FEITER AND TO MAN



पावरग्रिड कारपोरेशन आफ इंडिया लिमिटेड (भारत सरकार का उपक्रम)

POWER GRID CORPORATION OF INDIA LIMITED (A Government of India Enterprise)

Almer -

400/220क.बी. उपकेंद्र भवडरराष्ट्रीय राजगार्ग -11 पी.ओ. खुडीबडी सीकर राजस्थान - 332001 दूरमानः 09001893521 ई - मेलः प्रावरसिवसीकर:्जीनेत.कोन 400.0220/W Substation Bludbadar, NH-11, P.O. Schuebart Solar (Ransshan) (2) (20) Tel. (900) 80(3921, 7, - Mail: provergidation/grap.al.com

Billeante

76544 010 चरियोजना -

Mimure भैंग का नाम --Form - annie

日间南 16 07 19-

TIL

जनपरामर्श कार्यक्रम

उपस्थित गणभान्य व्यक्तियों का विवरण :-

क.सं. ज		पता यत्तक्रिमास	हस्ताधर स्वा दूज्य	अन्य विवरण ४ हा
<u>17</u>	200 \$1105	11 11		
63	शामानदु	*1		
¢ 4	3,01341215	0		
20	antalte	0		- [r
66	33 2 1802	¢.•	- Januar	a'E
07	Darr Rot	- Č E	A martine	
60	को दिन्द लाल	ч	"Fritestynk	
10 37	かえたれまいか	74	TT2241211	1

grastile Control SA. 1. Sale 小道寺下市 一げ れたわせて



(आरत सरकार का उपक्रम)

POWER GRID CORPORATION OF INDIA LIMITED (A Government of India Enterprise)

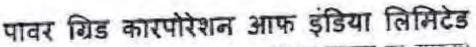
400/220के.वी. उपकेंद्र गढावरराष्ट्रीय राजमार्ग - 11 पी.जो. खुडीबडी सीकर राजस्थान - 332001 द्रमाथ: 09001893521 ई - अल: पावरशिष्टमीकरळ्डीसेल.कोय

4007.120kV Substation, Bhadbader, NH-11,P.1. Khurman, Sike (Rejasther) 3320.1 Tel.: 02001893521, E. Masi provergrins can ignation

आन्ध विवरण हस्ताक्षर पता नाम क.स. घतिमास OVELLING 52MR B 10 デリテタ」、発き 4.1 II. Jalis maksa T. 10 13 7821 14

उपस्थित गणमान्य व्यक्तियों का विवरण :-

 Ny los draw = 55 r.
 Ny los draw = 55 r.
 Ny los draw = 100 r.
 Anti-Lating - perform to supplies and the





(भारत सरकार का उपक्रम)

POWER GRID CORPORATION OF INDIA LIMITED (A Government of India Enterprise)

400/220के.बी. उपरेंद्र भडाइर.राष्ट्रीय राजमार्ग -11, पी.जो. बुडोबडी ,सोकर, राजस्थान - 332001 दूरभाष: 09001893521, ई - मेल: <u>पावरपिडसोकर वजीसेस.कोस</u> 4007220.V Substation, Bladfodar, NH-11,P.O. Reambari, Solar (Rajastian) - 332001 Tel. 09001893521, E - M.al. powergridskar<u>g.grad</u> com

विषयः पावरग्रिड द्वारा हरित ऊर्जा गलियारा (अन्तर्राज्यीय पारेषण प्रणाली-आग प्रथम) के अन्तर्गत बनाये जा रहे ऊर्जा आधारभूत ढांचा विकास के तहत जन परामर्श कार्यक्रम में किसानो द्वारा पूंछे गए सवाल व उनके जवाबः

परियोजना का नाम: 765kV D/C Ajmer-Bikaner Transmission Line गांव का नाम: Alniyawas, District-Nagaur (Raj.) दिनांक: 16.07.2015

प्रश्न: फसल का नुकसान हो जाने पर हमें सबूत के तौर पर क्या दिया जायेगा?

उत्तर: फसल का नुकसान हो जाने पर मौके पर ही क्षतिग्रस्त फसल की नाम की जाएगी और आपसे उस खेत का खसरा न. पुछा जायेगा तत्पश्चात मुआवजा प्रपत्र भरा जायेगा, जिसमे दिनांक, आपका नाम, पता. टावर संख्या, क्षतिग्रस्त फसल का विवरण, उसका क्षेत्रफल, आपके द्वारा दिया गया खसरा संख्या इत्यादि भरी जाएगी तथा आपके और इस विभाग के किसी कर्मचारी के हस्ताक्षर हौंगे | जिसकी दो और प्रतिलिपि होगी, मूल को तहसील में खसरा सत्यापन और मुआवजा निर्धारण के लिए भेजा जायेगा तथा एक प्रति आपके और हमारे पास रहेगी |



or party light 2 in research 1 and 4



(भारत सरकार का उपक्रम)

POWER GRID CORPORATION OF INDIA LIMITED (A Government of India Enterprise)

400/220के.वी. उपकेंद्र भढाइर राष्ट्रीय राजमार्ग -11, पी.ओ. खुडीबडी ,सीकर, राजस्थान - 332001 दूरभाष: 09001893521, ई - मेल: पावरग्रिडसीकर@जीमेल.कोम 400/220kV Substation, Bhadindar, NH-11,P.O. Khuribar, Sikar (Rajasthan) - 332001 Tel: 09001893521, E - Mail: powergridsikar/a-griail.com

प्रश्नः फसल का मुआवजा किस आधार पर दिया जायेगा ? उत्तरः फसल का मुआवजा तहसील द्वारा लगाया जाता है जो कि आपके खेत की फसल की उपज और बाजार भाव के आधार पर दिया जाता है ।

- प्रश्नः क्या इस लाईन का सर्वे हो चूका है, यदि हाँ तो हमारे गांव के किस किस खसरा संख्या से यह लाईन जा रही है ?
- उत्तरः हाँ । इस लाईन का सर्वे हो चूका है परन्तु किस किस खसरा संख्या से यह लाईन जा रही है, यह बताना संभव नहीं है क्योंकि कार्य करने से पूर्व सम्बंधित खेत के किसान से ही खसरा संख्या ली जाती है ।

1000

क्रमीन (69) इस कोन + , इन्ट के 2, 0 वर्ग 25 में 2008 (22.40), 10 त्राम्य 10 टेक्स - 12, 20 वर्ग 10 (11), 1, वक्क 2001 (इस्ट्रेक 12, 000), जात द

an (AB) (谷市 流 tang) (新 基本) ()

पावरग्रिड कारपोरेशन आफ इंडिया लिमिटेड

(आरत सरकार का उपक्रम)

पावरगिड

POWER GRID CORPORATION OF INDIA LIMITED

(A Government of India Enterprise)

400/226के.वी. उपकेद्र भवावरसब्द्रीय राजमाने -11 पी ओ. खुडीबडी सीकर राजस्यान - 332001 व्युकाण 09001893521 ई - मेन पावरसिडमीकर**ुजीमेल.**कोग 100/25084/ Substition, Blachana, BH 11, P.J. Loumban, Siker (Rajashar), 332001 Tel.: 09001893571, 1. Mial. powerg/doi/ar/22010.com

TIL

utilismi - 785HV DIC AIMEL - Bilcanez

गीव का राज- अगलका पा धारम किला- जातीय (शजारकार)

Raim- 16/07/15

जनपरामर्श कार्यक्रम

उपस्थित गणमान्य व्यक्तियों का विवरण :-

क.सं	माम	पत	हस्तामर	अन्य विवरण
Ê) j	-Algustik	- आलनिजानार्व	- mariner	
02-	हलाहेर मोहम्भद	tr.		
03	alout alin	4	gagyla	
04	Abada	n	Casilit	
05	Durler	i j	Sugard	
06	MAND BE	i.,	mail e	
07	SINGO	-69	ZAR-	
00	aparx101	¢.,	FINER	
20	NE-5 1855	**	a	

(c) a man (c) degree de la companya de la compa



पावरग्रिड कारपोरेशन आफ इंडिया लिमिटेड (आरत सरकार का उपकम)

POWER GRID CORPORATION OF INDIA LIMITED (A Government of India Enterprise)

400/220के ती. उपभेद भट डरराष्ट्रीय राजमार्ग -11 पी.ओ खुडीबडी सीफर राजस्थान - 332001

द्राधाभः 09001893521 ई - गेनः पावरणिडसीकरखजीसेल.कोम 200 (220kV Substation, B) addadar, NH-11, P/) Kitur Bat., Stlert (Reastrart) = 132001 Tel. 00001893521, B. Mat. powerg disks of 2000, rom

क्र.स.	भाम	षता	हस्ताक्षर अन्य विवरण
10	EAR ANA	अग्निमिमान ज	<u>त्रिष्ण</u> अग्निराहा
() e	Alldally-	N.	- तिमीद रहनाह - तिमीद रहनाह
1 4-	HER MIN	ti -	
13	नुनेका फरि केन्द्र - A	-0	
1.00	बेणुना जी	*(-शिख्या
12	(Boundrague	۴ſ	- राजीन
16	शतील	8	- Chara
(7 -	परमाराषद्व	a	GANNING21
		1.	

Consistence of the second of the second seco YP-LLB-CL

the pain gap and way in the and t



(भारत सरकार का उपकम)

POWER GRID CORPORATION OF INDIA LIMITED (A Government of India Enterprise)

400/220के.वी. उपकेंद्र, मढल्डर, सण्ट्रीय राजमार्च -11. थी.ओ. खुडीबडी .सीकर, राजस्थान - 332001 वूरमात्र: 09001893521. ई - मेल: पावरखिडसीकर@लीमेल.कोम 400/220kV Substation. Bliadhadar, NH-U.P.O. Khuribari, Sikar (Rajasthan) - 332001 Tel.: 09001593521, E - Mail: powergridsikar<u>ae gnail.com</u>

विषयः पावरग्रिड द्वारा हरित ऊर्जा गलियारा (अन्तर्राज्यीय पारेषण प्रणाली-भाग प्रथम) के अन्तर्गत बनाये जा रहे ऊर्जा आधारभूत ढांचा विकास के तहत जन परामर्श कार्यक्रम में किसानो द्वारा पूंछे गए सवाल व उनके जवाबः

परियोजना का नाम: 765kV D/C Bikaner-Moga Transmission Line गांव का नाम: Jamsar, District-Bikaner (Raj.) दिनांक: 14.07.2015

प्रश्नः लाईन/टावर के नीचे जो किसानों की फसल का नुकसान होगा, उसका क्या होगा ? उत्तरः लाईन/टावर के नीचे जो किसानों की फसल का नुकसान होगा. उसके उचित मुवावजें का भुगतान इस विभाग द्वारा, ग्राम प्रधान/तहसील द्वारा खसरा सत्यापन के पश्चात्, फसल के मालिक को दिया जाता है |

प्रश्न: फसल का मुआवजा किस आधार पर दिया जायेगा? उत्तर: फसल का मुआवजा तहसील द्वारा लगाया जाता है जो कि आपके खेत की फसल की उपज और बाजार भाव के आधार पर दिया जाता है |



CONTRACTOR AND A DECK



(भारत सरकार का उपक्रम)

POWER GRID CORPORATION OF INDIA LIMITED (A Government of India Enterprise)

400/220के.वी. उपकेंद्र, अटाइर राष्ट्रीय राजमार्ग -11., पी.ओ. खुडीबड़ी सीकर, राजस्थान - 332001 दूरआष: 09001893521, ई - मेल: पावरग्रिडसीकर@जीमेल.कोम 400 :220kV Substation, Bhadbadar, N1I-11.P.O. Khuribari, Sokar (Rajastinan) - 732001 Tel:: 09001893521, E - Mail: powergridsikar@gmail.com

प्रश्नः क्या इस लाईन का सर्वे हो चूका है, यदि हाँ तो हमारे गांव के किस किस खसरा संख्या से यह लाईन जा रही है ?

उत्तर: हाँ । इस लाईन का सर्वे हो चूका है परन्तु किस किस खसरा संख्या से यह लाईन जा रही है, यह बताना संभव नहीं है क्योंकि कार्य करने से पूर्व सम्बंधित खेत के किसान से ही खसरा संख्या ली जाती है ।

> > 11 TEN 11 - 11 T - 25 14 7 1 - 25 1

(आरत सरकार का उपक्रम)

POWER GRID CORPORATION OF INDIA LIMITED (A Government of India Enterprise)

पायर विड

400/220के.वी. उपकेंद्र भदाहरराष्ट्रीय राजमामें -11 पी.जो. खुत्रीबडी तीकर राजस्थाल - 332001 दूरभाष: 19601893521 ई - मेल भावरथिइसीकरत-जीमेल कॉम 400 2:08V Substation, Bhalladar, VH 11,P O Khurthan, Was Primated (1990) Tel. 19901893521, 1 - Mail private (4) program.com

utilion - 765/400H1 BUCAMEL SIS

गाव का नाम - (माउ) दार 151MI- alteriate Callerana

Buies 14/07/15

जनपरामर्श कार्यकम्

उपस्थित गणमान्य व्यक्तियों का विवरण :-

क्र.सं.	नाम	पता	हस्ताक्षर	जन्म विवरण
81	312-01	जामसर्	2. 2 cors (7)	
1.2	डसाव	<u>n</u>	gol 211ch	1
63	Prese MARTE	ų	5A	Ī
69	31492 2112	÷y.	- Sherick	1
65	341212 4221	157)	STANS	
el	2316161 2015	*	\$127:576-	1
67	atilla sure	ÿ.	the first	1
68	SEMISH ANG.	-01	द्राल-६३	
69	20-4120 M	4	- FRAN SA	

 $\frac{d(x_{i} - x_{i})}{d(x_{i} - x_{i})} = \frac{2V_{i}}{2V_{i}} + \frac{2V_{i}}{2} + \frac{2V$



पावरग्रिड कारगोरेशन आफ इंडिया लिमिटेड (भारत सरकार का उपक्रम)

POWER GRID CORPORATION OF INDIA LIMITED (A Government of India Enterprise)

400/220के.वी. उपकेंद्र श्रदाबरराण्ट्रीय राजमार्श -11 भी.ओ. खुडीयंडी सीकर राजस्थान - 332001 दूरकाष: 09001893521 ई - मेल: पावरविइसीकर: जीमेल.कौम 400 250kV Sub-muon, Bhadhadar, NH-11, P.O. Khuribari, Sikar (Barrythan), 732001 Tel. (2010/203521, L. Mail.) powerrank (karg rmanaasa

क.सं.	नाम	पत्ता	हस्ताक्षर	अन्य विवरण
(7)	ME NUA SIGIN	जनमस्त <u>र</u>	12771 M.H	the second se
11	PLANT BUE	4	Flow of Aler A	
			7	+
				+
		1-		
		6		
_	1			
				James

-- W = 17 14

आखरा सरकार को उपवत्ना

POWER CRID CORPORATION OF INDIA LIMITED (A Government of form biotecpose)

100.220क दी उपकेह महाहर राष्ट्रीय तलमाने -11 पी.जी. खुर्फ़बईो सोका राजस्थान - 352001 तरसल 09001893521 मेल प्रवर्णियसम्बद्धां जीवलाकाम नगर प्रथान विकास के राष्ट्रिय के प्रवर्णिय के प्रथा नगर प्रथान के राष्ट्रिय जिल्ला के राष्ट्रिय के राष्ट्रिय के राष्ट्र

विषयः नागरप्रीयः हास तरित ऊठाँ गलियाः (अन्तर्शाव्यीय मारण्यन प्रणाली भाग प्रथम) के अन्तर्गत नगये का रहे कथी आधारमूर) डावायदा विकास के तहन जन प्रसार्थ कार्यक्रम

पाली स्वम्नावर्क्स कोंधुम्लवस्वर का व्ययमा नाल हैंदूर का गोमने ना सितन्तवीक्सा आपत्र ता स्वर्थन हो स सादर कार्य्य ए 14 से स्वकारत ज्यूप पार्थ्य में स्वान्तवार्थ्य के स्वान्तवार्थ्य कि उन्हें ज्यूप का प्रत्याल ए स साम प्रेस निकाय प्रतर प्रवर्गाव्य का विव्या का विव्याप्रकार विद्यालय का स्वान्तवार्थ्य का स्वर्णना के स्वयं का साम प्रेस निकाय प्रतर प्रवर्गाव्य का विव्या क्या स्वान्य क्या क्या का ज्यूप्र का स्वान्तवार्थ्य का स्वान्तवार्थ

ात गणभार आरोकत में आ खात पावर विद्ध के रहेएयों का विवेणा '-

NATION IN

। तने । तन अभिवेश्वम् भाषत विद्धं जनपुष २. २,,२१ | । अन्ति जन्मनिश्वम् जनपुर्द

Hand I The MILLE RATE MILLER RATE

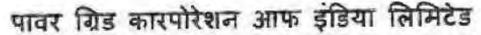
पावरगिड

परियोजना

गांव का नाग

दिनांक

जन गरामर्श कार्यक्रम





(भारत सरकार का उपक्रम)

POWER GRID CORPORATION OF INDIA LIMITED (A Government of India Enterprise)

400/220के.वी. उपकेंद्र, भढाइर राष्ट्रीय राजमार्ग -11, पी.ओ. खुडीबड़ी ,सीकर, राजस्थान - 332001 वूरमाप: 09001893521, ई - मेल: प्रावरविहसीकर@जीसेल.कोस 400/220kV Substation, Bhadhadar, NII-11, P.O. Khuribari, Sikar (Rejastian) - 332001 Tel., 09001893521, E - Mail: powerpridsitiar@gmail.com

विषय: पावरग्रिड द्वारा हरित ऊर्जा गलियारा (अन्तर्राज्यीय पारेषण प्रणाली-भाग प्रथम) के अन्तर्गत बनाये जा रहे ऊर्जा आधारभूत ढांचा विकास के तहत जन परामर्श कार्यक्रम में किसानो द्वारा पूंछे गए सवाल व उनके जवाब:

परियोजना का नाम: 765kV D/C Bikaner-Moga Transmission Line गांव का नाम: Haripura, District-Hanumangarh (Raj.) दिनांक: 13.07.2015

प्रश्नः लाईन/टावर के नीचे जो किसानों की फसल का नुकसान होगा, उसका क्या होगा ? उत्तरः लाईन/टावर के नीचे जो किसानों की फसल का नुकसान होगा, उसके उचित मुवावजे का भुगतान इस विभाग द्वारा, ग्राम प्रधान/तहसील द्वारा खसरा सत्यापन के पश्चात, फसल के मालिक को दिया जाता है |

प्रश्न: फसल का मुआवजा किस आधार पर दिया जायेगा ? उत्तर: फसल का मुआवजा तहसील द्वारा लगाया जाता है जो कि आपके खेत की फसल की उपज और बाजार भाव के आधार पर दिया जाता है ।

Saul armite in an and



(भारत सरकार का उपक्रम)

POWER GRID CORPORATION OF INDIA LIMITED (A Government of India Enterprise)

400/220के.बी. उपकेंद्र, भढाडर राष्ट्रीय राजमार्ग -11, पी.ओ. खुडीबड़ी ,सीकर, राजस्थान - 332001 दूरभाष: 09001893521,, ई - मेल: पावरग्रिडसीकर@जीमेल.कोम 400 /220kV Schstation, Bhaithadar, NH-11,P.O. Khoribari, Sikar (Rajasthan) - 332001 Tel., 09001893521, E - Mail : powergridsilar/@gmail.com

प्रश्नः क्या इस लाईन का सर्वे हो चूका है, यदि हाँ तो हमारे गांव के किस किस खसरा संख्या से यह लाईन जा रही है ?

उत्तर: हॉ । इस लाईन का सर्वे हो चूका है परन्तु किस किस खसरा संख्या से यह लाईन जा रही है, यह बताना संभव नहीं है क्योंकि कार्य करने से पूर्व सम्बंधित खेत के किसान से ही खसरा संख्या ली जाती है ।

- sout



- THE REPORT OF THE FULL



(आरत सरकार का उपक्रम)

POWER GRID CORPORATION OF INDIA LIMITED (A Government of India Enterprise)

400/220के.वी. उपकेंद्र अवाडरराष्ट्रीय राजमार्गे -11 पी.ओ. युडीवडी सीकर राजस्थान - 332001 वूर्गभाष: 09001893521 ई = मेल. पावसंवडसीकर, जीमल कोम 200 72057 Substance, Bladbodie, SH-112 O Kristian, Star (Reastant, 35200 Tel. 09001893/21, L. Mail. prevenue/objergemail.com

URADAMI :- TESILY DEC BURANCE - Moga TIL

भांव का नाम - हरिपुरा

Ration 13/07/15

(GILL ESTATION 215 (SINITAIOI)

जनपरामशे कार्यक्रम

उपस्थित गणमान्य व्यक्तियों का विवरण :-

1 2101-53 ERVIT 2 AMARTA II BRITT 3 AMARTA II SAMATE 3 AMARTE II 72 4 MARTE II 72 5 AMARTE II 72 5 AMARTE II 5 AMARTA II FORME II 1 AMARTE I	क.सं.	नाम	्यता	हस्ताक्षर	अन्य विवरण
3. MARTE " HATTAINE 3. MARTE " HATTAINE 6. SINTURE " HATTAINE 7. MART 3712 " DOMAINE	1		होरेपुरा		
4 AURRE 11 757 5 200105 11 A/072 6 2020102 11 421/1721 7. MART 2012 11 1200	2	Proved	74	- 3m-	
5 andres a policy 6 surface " yours of 7. Mars 3miz a pourson	3.		-4	- Con	
1. Ristard " yours	1	161188	¢ /	うすう	
7. Mars 3miz " bargont	5		¢,	2/2/2-	
	G	2 exercites	26		and the second s
	7.	PLACE BRIZ	t/	120137	12
	12	FULLERE	(34)		
9. de smal " aggitt	q	de aprist	14	244H	4-

a - main and the second second



(भारत सरकार का उपकम)

POWER GRID CORPORATION OF INDIA LIMITED (A Government of India Enterprise)

करियन कल्याना समित्रमों का विवरण --

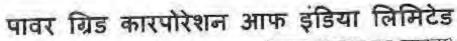
400/220के.वी. उपकेंद्र शहावरनाष्ट्रीय राजमार्ग -11 पी.ओ. खुडीवड़ी साकर राजस्थान - 332001

द्रभाष. 09001893521 ई - मल पावरगिडसीकर@जोमेल.कोम

400.220kV Substation Dividuadat \$311-11-0.81 Education Science Bases (Bases) = 132001 Tel: 09001893521, E. - Mail: proversited design action education.

क.सं.	नाम	पता	हस्ताक्षर	अन्य विवरण
110	Isurenite	- हरिपुरा 	2017-	
11	सहीयाम-	25.	(telera	1
12	Treferal	/11	Juny -	
1 = 1	Surger &	**	राज्य द	
19	weichz-	4	महाजीर	
		7		1
			_	
		F		

 $\begin{array}{c} a_{10} & a_{11} \\ a_{11} a_{12} & a_{12} \\ a_{11} a_{12} & a_{12} \\ a_{11} a_{12} & a_{12} \\ a_$ CARDA AREA DE TO 1515011 NUT CH TO PROVE 12 per 2 () the support of an E.





(भारत सरकार का उपक्रम)

POWER GRID CORPORATION OF INDIA LIMITED (A Government of India Enterprise)

400/220के.वी. उपकेंद्र, अढाडर, राष्ट्रीय राजमार्थ -11,, पी.ओ. खुडीबड़ी ,सीकर, राजस्थान - 332001 दूरभाष: 09001893521,, ई - मेल: पावरगिडसीकर@जीमेल.कोम 400.220kV Subscritton, Bhadhadar, NII-11, P.O. Rhuribari, Sikar (Rajasthan) - 332001 Tel.: 09001893521, E - Mail powergridsikar@gmail.com

विषयः पावरग्रिड द्वारा हरित ऊर्जा गलियारा (अन्तर्राज्यीय पारेषण प्रणाली-भाग प्रथम) के अन्तर्गत बनाये जा रहे ऊर्जा आधारभूत ढांचा विकास के तहत जन परामर्श कार्यक्रम में किसानो द्वारा पूंछे गए सवाल व उनके जवाबः

परियोजना का नाम: 765kV D/C Bikaner-Moga Transmission Line गांव का नाम: Mallar Khera, District-Hanumangarh (Raj.) दिनांक: 13.07.2015

प्रश्न: अगर यह लाईन मकान के ऊपर से जाती है तो उसका क्या होगा ?

उत्तर: सवें के दौरान यह कोशिश की जाती है कि लाईन मकान के उपर से ना निकले, फिर भी यदि किन्ही कारणों से लाईन मकान के ऊपर से जाती है तो उसके उचित मुवावजे का भुगतान सरकारी प्रक्रिया द्वारा मकान मालिक को किया जाता है |

प्रश्न: लाईन के नीचे जो किसानों के वृक्ष आयेंगे, उनका क्या होगा?

उत्तरः सर्वे के दौरान यह कोशिश की जाती है कि लाईन किसी हरे भरे बगीचे से ना निकले. फिर भी यदि किन्ही कारणों से लाईन हरे भरे बगीचे के ऊपर से जाती है तो उसके उचित मुवावजे का भुगतान इस विभाग द्वारा. तहसील/वन विभाग द्वारा खसरा सत्यापन के पश्चात, वृक्ष के मालिक को किया जाता है |

Kandl

alla parten alazian orazio e feso al greno (1000) o del a nemato nel all'anten al la Statematica associativa e a

भगि। ज्यान शिर्द्ध देगान करन्तु। २ (होस्त) 🕈



(आरत सरकार का उपक्रम)

POWER GRID CORPORATION OF INDIA LIMITED (A Government of India Enterprise)

> 400/220के.वी. उपकेंद्र. भढाडर.राष्ट्रीय राजमार्ग -11,. पी.ओ. खुडीबड़ी ,सीकर, राजस्थान - 332001 दूरभाष: 09001893521,, ई - मेल: पावरग्रिडसीकर@जीमेल.कोम 400/220kV Substation, Bhadhadar, NII-II.F.O. Khuribari, Sikar (Rajasthan) - 332001 Tel.: 09001893521, E Mail powergridsikar@gmail.com

प्रश्नः लाईन/टावर के नीचे जो किसानों की फसल का नुकसान होगा, उसका क्या होगा ? उत्तरः लाईन/टावर के नीचे जो किसानों की फसल का नुकसान होगा, उसके उचित मुवावजे का भुगतान इस विभाग द्वारा, ग्राम प्रधान/तहसील द्वारा खसरा सत्यापन के पश्चात्, फसल के मालिक को दिया जाता है |

प्रश्न: यदि जमीन दो भाईयों के नाम है तो मुआवजा किसे मिलेगा ?

उत्तर: यदि जमीन दो भाईयों के नाम है तो तहसील द्वारा खसरा सत्यापन करते समय दोनों भाईयों का नाम मुआवजा प्रपत्र में भरा जाता है तत्पश्चात इस विभाग द्वारा या तो मुआवजा दोनों भाईयों में बराबर बराबर बाँट दिया जाता है या फिर किसी एक भाई से स्टाम्प पेपर पर दुसरे भाई को मुआवजा देने के लिए अनापति ले ली जाती है।



NE いたい舌も フラボル ものもうく



(आरत सरकार का उपक्रम)

POWER GRID CORPORATION OF INDIA LIMITED (A Government of India Enterprise)

400/220के ती. उपकेट अठाउरराष्ट्रीय राजमार्ग -11 भी औ. खुडीबडी सीकर राजस्थाल - 332001 तूरभाषः 09001893521 ई - मल पादरशिवरीवर्णजीमेल,कोम 400 720% V Substation: Bhachplan: 545-11 (P.O. Khuriban 50) (Rajn-thau) 73400 Tel: 09001893521 1 Mail: provergines are guad som

785KN DIE Bilcance - Moga TIL परियोजना :-

गांव का नाम - हरलाडु उदेहा দিললা - হন্তমান গাঁহ (এফার্যেরা)

同時 13 07-115-

जनपरामर्श कार्यक्रम

उपस्थित गणमान्य व्यक्तियों का विवरण !-

क.सं.	नाम	पता	हस्ताक्षर	अन्य विवरण
ro	271840 2131	Hums InST	Higung.	ATTUNO
10 2	Result	14 L	S. MICH	523410)
20	Early	<i>X</i> 3	ANAL FT	
04	Hodel	1	21 2 day	1
15	र भीद भीरत्मर	is.	2=======	
tel.	sitel ame	ė,	वासत्रा	
F.J.	राजेन्द्र कार्ण	નો	Drow	
65	Therease and the	*)	Colord	T
pg	+कोरेश रेकेह	Ψ.	12/147	

Listen Uni



(आरत सरकार का उपक्रम)

POWER GRID CORPORATION OF INDIA LIMITED

(A Government of India Enterprise)

400/220के वी. उपकंत भडात्ररराष्ट्रीय राजमार्गे -11 मो.ओ. खुडीबडी सीकर राजस्थान - 332001 पुरमाव. 09001893521 ई - रोभ: पावरदितसीकर@जीमेल कोस 400 120kV Substition Bbadlindar, NH 11,P.O. Khurrowi, S.kar (Rejasiban) (1201) Tel. (2003)893521, E - Mail, provenzielskong/genaut.com

क.सं.	य व्याक्तया को विवरण :- नाम	पता	हस्ताक्षर	अन्य विवरण
Tra	stal stands	Macresal	Gindlan	- L
11 -	3 the phene	2.3	ने मझिम ति १	
12	मगर किन्द्र -	A.1	- 100 AT 13.	
13	analt the	et	ार्ग सीय	MZ
-		1 -	17-	
			1	
		1	1	
		1		
	-	-		_

arth more a dh Barnh-C that a can show so we will



(भारत सरकार का उपक्रम)

POWER GRID CORPORATION OF INDIA LIMITED (A Government of India Enterprise)

400/220के.वी. उपकेंद्र, भदाइर,राष्ट्रीय राजमार्ग -11,, पी.ओ. खुडीबड़ी .सीकर, राजस्थान - 332001 दूरआष: 09001893521,, ई - मेल: पावरशिडसीकर@जीमेल.कोम 400/220kV Substation, Bhadhadar, NH-11,P.O. Khuribari, Sikai (Rajasihan) - 332001 Tel.: 09001893521, F - Mail: powergridsikar@gmail.com

विषय: पावरग्रिड द्वारा हरित ऊर्जा गलियारा (अन्तर्राज्यीय पारेषण प्रणाली-भाग प्रथम) के अन्तर्गत बनाये जा रहे ऊर्जा आधारभूत ढांचा विकास के तहत जन परामर्श कार्यक्रम में किसानो द्वारा पूंछे गए सवाल व उनके जवाब:

परियोजना का नाम: 765kV D/C Bikaner-Moga Transmission Line. गांव का नाम: Dablikalan, District-Hanumangarh (Raj.) दिनांक: 13.07.2015

ातीय कार्य में सीवर में नाम

in on Suntr . 7 . 141

प्रश्नः इस लाईन से हम ग्रामवासियों का क्या फायदा होगा?

उत्तरः इस लाईन के निर्माण से आप सब के साथ साथ पुरे देश को फायदा है इस लाईन से पारेषित होने वाली बिजली राजस्थान सरकार को दी जाएगी और राजस्थान सरकार प्राप्त होने वाली बिजली को आपके गांव के साथ साथ राजस्थान राज्य के अन्य गांवो को भी बिजली बांटी जाएगी जिससे आपके गांव के साथ साथ राजस्थान राज्य के अन्य गांवो में बिजली संकट का समाधान होगा, रोजगार के नए नए अवसर पैदा होंगे और गांवो में खुशहाली आएगी |

- प्रश्नः अगर ग्राम पंचायत की जमीन पर टावर आता है तो उसका मुआवजा किसे दिया जायेगा ?
- उत्तरः अगर ग्राम पंचायत की जमीन पर टावर आता है तो उसकी क्षतिग्रस्त फसल का मुआवजा ग्राम पंचायत दिया जायेगा |

south

ייי זהי ושבעית דית בשירותו

- 100 - Trocom



(भारत सरकार का उपक्रम)

POWER GRID CORPORATION OF INDIA LIMITED (A Government of India Enterprise)

400/220के.वी. उपकेंद्र, अढाइर,राष्ट्रीय राजमार्ग -11., पी.ओ. खुडीबड़ी .सीकर. राजस्थान - 332001 दूरआष: 09001893521., ई - मेल: पावरविडसीकर@जीमेल.कोम 400/220kV Substation. Bhadhadar, NH-11.P.O. Khuribari. Sikar (Rajasihan) 332001 Tel::09001893521. E Mail: powergridsikar@gmail.com

प्रश्न: फसल का नुकसान हो जाने पर हमें सबूत के तौर पर क्या दिया जायेंगा ? उत्तर: फसल का नुकसान हो जाने पर मौके पर ही क्षतिग्रस्त फसल की नाप की जाएगी और आपसे उस खेत का खसरा न. पुछा जायेगा तत्पश्चात मुआवजा प्रपन्न भरा जायेगा, जिसमे दिनांक, आपका नाम, पता, टावर संख्या, क्षतिग्रस्त फसल का विवरण, उसका क्षेत्रफल, आपके द्वारा दिया गया खसरा संख्या इत्यादि भरी जाएगी तथा आपके और इस विभाग के किसी कर्मचारी के हस्ताक्षर होंगे | जिसकी दो और प्रतिलिपि होगी, मूल को तहसील में खसरा सत्यापन और मुआवजा निर्धारण के लिए भेजा जायेंगा तथा एक प्रति आपके और हमारे पास रहेगी |

السفنجر

energiant de la companya de la compa

आत स्त मिलियाद्व संदर्भ (त करेंगे)



पावरग्रिड कारपोरेशन आफ इंडिया लिमिटेड (आरत सरकार का उपक्रम)

POWER GRID CORPORATION OF INDIA LIMITED (A Government of India Enterprise)

400/220के.जी, अपनेद अदाहरराष्ट्रीय राजमान -11 की ओं खुडीबड़ी सीकर राजस्थान - 332001 द्रभागः 08001893521 ई - मेतः पावरसिङ्खीकर््डीनेत.कोम 400 220kV Substation, Oxalhadar, NH+114PO, Educibart of a Classification (2007) Tel. (2001)204574. [. Mail.; proveronded/artson/anacous

रिनॉक 13/07/15

Bircanta - Hoga TIL 765 24 010 गरिकोजना :-

गांव का नाम इवल्सी कार्ग

ICAMI - EMAIN JIT (ATTRIATION)

वनपुरामर्भ कार्यक्रम

उपस्थित गणमान्य व्यक्तियों का विवरण >

街,村.	्सम	पता	हस्ताक्षर	अन्य विवरण
61	महेन्द्र		- गहे-द्व	
01	Maal	24	भवन	
63	रीति हुने हुने	11	RIMEATAL	
04	ALISICI	44	72.48734	
65	acrest		50531	N
60	- कार्श्वाचाम खुरेडक 	• •1	245.5	2) 84 14
50	70/04/02/12/	14	SP # 2 12	
20	- आसाराम्	- e.1	1	
59	ी मेहा इन्हों			
			1172193	3

-899 P.V.



पावरबिड कारगोरेशन आफ इंडिया लिमिटेड (भारत सरकार का उपज्ञम)

POWER GRID CORPORATION OF INDIA LIMITED (A Government of India Enterprise)

a00/220के थे: उपकेंद्र अखडरराष्ट्रीय राजमार्थ -11 पी.ओ. खुरीबंडी सीरुर राजरथान - 332001 त्रभावः 09001893521 ई - मंत्र पावरवित्रसीकर ुजीभेत कोम 400/2200kV Substation Briddhedar 201011 P.D. Kheribari, "the (Briesthan) - 252001

Tel: 19001893521, E Alan powergadels mightad con

36.H.	नाम	पता	हस्ताधर अन्य विवरण
- Ta	Telen int	- इब्रेजिस्टॉ	The State
U	नित्र राम		
-9.44	र्गुभन	d i	347
1.2	बिरमा	11	
19	Stan A	- ()	12m#
1	malad -	-ù	RedeA
	ATT O	2.	
1=1	जानकी	L,	
18 13	eread	ti.	
			a second

C I STRATE - STORE orrata Carlos

a:0.,255

(-10) T 115 (Mg1)

- 29 8.

नारिशत गणसात्य व्यक्तियों का विवरण :-



(भारत सरकार का उपक्रम)

POWER GRID CORPORATION OF INDIA LIMITED (A Government of India Enterprise)

400/220के.वी. उपकेंद्र, भढाडर राष्ट्रीय राजमार्ग -11, पी.ओ. खुडीबड़ी ,सीकर, राजस्थान - 332001 दूरभाष: 09001893521,, ई - मेल: पावरखिडसीकर@जीमेल.कोम 400 /220kV Substation, Bhadhadar, NH-11,P.O. Khuribart, Sikar (Rajasthan) - 332001 Tel.: 09001893521, E - Mail: powergidsikar@gmail.com

विषयः पावरग्रिड द्वारा हरित ऊर्जा गलियारा (अन्तर्राज्यीय पारेषण प्रणाली-भाग प्रथम) के अन्तर्गत बनाये जा रहे ऊर्जा आधारभूत ढांचा विकास के तहत जन परामर्श कार्यक्रम में किसानो द्वारा पूंछे गए सवाल व उनके जवाबः

परियोजना का नाम: 765kV D/C Bikaner-Moga Transmission Line गांव का नाम: Rampura, District-Hanumangarh (Raj.) दिनांक: 13.07.2015

प्रश्नः लाईन/टावर के नीचे जो किसानो की फसल का नुकसान होगा, उसका क्या होगा ? उत्तरः लाईन/टावर के नीचे जो किसानो की फसल का नुकसान होगा, उसके उचित मुवावजे का भुगतान इस विभाग द्वारा, ग्राम प्रधान/तहसील द्वारा खसरा सत्यापन के पश्चात, फसल के मालिक को दिया जाता है |

प्रश्नः अगर यह लाईन मकान के ऊपर से जाती है तो उसका क्या होगा ? उत्तरः सर्वे के दौरान यह कोशिश की जाती है कि लाईन मकान के उपर से ना निकले, फिर भी यदि किन्ही कारणों से लाईन मकान के ऊपर से जाती है तो उसके उचित मुवावजे का भुगतान सरकारी प्रक्रिया द्वारा मकान मालिक को किया जाता है |



्रद्भारत्वीमाः अवस्थितः, १४, ११ सिम् २४ पुषिपतः । । विभव त्रुप्तः - देनवादः : प्रितः ((१९), २८२९-२३) । प्रमान्त्र स्थितः ,

OUT ALL THE & TH AND/IN THE PARTY

(आरत सरकार का उपक्रम)



POWER GRID CORPORATION OF INDIA LIMITED

(A Government of India Enterprise)

400/220के.वी. उपकेंद्र भढाइर.राष्ट्रीय राजमार्ग -11,, पी.औ. खुडीवडी .सीकर, राजस्थान - 332001 दूरभाष: 09001893521.. ई - मेल: <u>पावरसिडसीकर@जीमेल.कोम</u> 409/220kV Substation, Bhadhadar, NH-11,P.O. Khuribari, Sikar (Rejustian) - 332001 Tel.: 09001893521, E - Mail. pewergridsikar@gmail.com

प्रश्नः फसल का नुकसान हो जाने पर हमें सबूत के तौर पर क्या दिया जायेगा? उत्तरः फसल का नुकसान हो जाने पर मौके पर ही क्षतिग्रस्त फसल की नाप की जाएगी और आपसे उस खेत का खसरा न. पुछा जायेगा तत्पश्चात मुआवजा प्रपत्र भरा जायेगा, जिसमे दिनांक, आपका नाम, पता, टावर संख्या, क्षतिग्रस्त फसल का विवरण, उसका क्षेत्रफल, आपके द्वारा दिया गया खसरा संख्या इत्यादि भरी जाएगी तथा आपके और इस विभाग के किसी कर्मचारी के हस्ताक्षर होंगे | जिसकी दो और प्रतिलिपि होगी, मूल को तहसील में खसरा सत्यापन और मुआवजा निर्धारण के लिए भेजा जायेगा तथा एक प्रति आपके और हमारे पास रहेगी |

100M



0 CT 1 CT 1 CT 1 CT 1



(आरत सरकार का उपक्रम)

POWER GRID CORPORATION OF INDIA LIMITED (A Government of India Enterprise)

100/220के.बी. उपकेंद्र भदावरराव्हीय राजमार्ग -11 पी.ओ. खुडीवडी सीकर सजस्थान - 332001 दूरआवः 0909189352। ई - मेलः पास्रशिवसीबर@जीरीस.कोम 400 220KV Substation, Bloothaday, NIT (1, P.O. Educiba I. Sikov (Barpothan) - 45250) Tel.: 09001803521, F. M.of. provenue of an oppage can

Bilcaner - Moga TIL 765 KN DIC परियोजना -

गोंब का नाम - उत्तरपुरी मलेकिया tinner Eathing STE (STOKING)

(計画 13/07/15-

जनपरागर्श कार्यक्रम

उपस्थित गणमान्य व्यक्तियों का धिवरण :-

क्त.रने.	नाम	पता	इस्ताक्ष र	अन्य विवरण
	HISTORIES	AIN REL	mations	
2	GRAVIER	e(Ginand	
2	rest or rest	(+	-mehan teng	
3		τę	- Teng 13-59-54-17 16/3/5	-
5	131 207 Nim	()	me h	251
6	्रादेश	α)	37.231	
7	निराजनी	1)	(NINT?	181
8	m=====721m	-15	in the second	
9	314340	- AF	Sec.	
~			14	-
			214	A A A A A A A A A A A A A A A A A A A

1 = 55 (SINP #



(भारत सरकार का उपक्रम)

POWER GRID CORPORATION OF INDIA LIMITED (A Government of India Enterprise)

400/220के ची. उपकेंद्र भग्रावरराष्ट्रीय शजमार्ग -11 पी.जो. खुबीबडी सीकर राजस्थान - 332001 दूरमानः 09001893521 ई - गेलः पावरशिवसीकर@जीमेत्र.चौग 400 / /20kV Substation, Bindhadar, Nil-11,P.O. Khurthart, Stdu (Rajasina) (132.00) Tel. 09001893521, dr. Mail : powergrad-ikarts.graft.com

क.सं	বাদ	पता	हरताहार अन्य विवरण
13	Imany any	TYERIS	AND M
11	any atur	SIMAR	AIF The
12_	Buizin	×1	granest.
13	सुझील	-3/HG11	Scolif
14		/av	Sul
		1	
		1	
	-+		
-	L		

1.10 Tille 1.1 - Relation - Lett



(भारत सरकार का उपक्रम)

POWER GRID CORPORATION OF INDIA LIMITED (A Government of India Enterprise)

400/220के.वी. उपकेंद्र, अढाइर,राष्ट्रीय राजमार्ग -11,, पी.ओ. खुडीबड़ी ,सीकर, राजस्थान - 332001 दूरभाष: 09001893521,, ई - मेल: पावरग्रिडसीकर@ओमेल.कोम 400/220kV Substation, Bhadhadar, NH 11,P.O. Khuriban, Sikar (Rajasthan) 332001 Tet.: 09001893521, F Mail: powergridsikar@gmail.com

विषयः पावरग्रिड द्वारा हरित ऊर्जा गलियारा (अन्तर्राज्यीय पारेषण प्रणाली-भाग प्रथम) के अन्तर्गत बनाये जा रहे ऊर्जा आधारभूत ढांचा विकास के तहत जन परामर्श कार्यक्रम में किसानो दवारा पूंछे गए सवाल व उनके जवाबः

परियोजना का नाम: 765kV D/C Bikaner-Moga Transmission Line गांव का नाम: Pallu, District-Hanumangarh (Raj.) दिनांक: 14.07.2015

प्रश्न: लाईन के नीचे जो किसानों के वृक्ष आयेंगे, उनका क्या होगा?

उत्तर: सर्वे के दौरान यह कोशिश की जाती है कि लाईन किसी हरे भरे बगीचे से ना निकले, फिर भी यदि किन्ही कारणों से लाईन हरे भरे बगीचे के ऊपर से जाती है तो उसके उचित मुवावजे का भुगतान इस विभाग द्वारा, तहसील/वन विभाग द्वारा खसरा सत्यापन के पश्चात, वृक्ष के मालिक को किया जाता है |

प्रश्नः फसल का मुआवजा किस आधार पर दिया जायेगा?

उत्तर: फसल का मुआवजा तहसील द्वारा लगाया जाता है जो कि आपके खेत की फसल की उपज और बाजार भाव के आधार पर दिया जाता है |

प्रश्नः लाईन/टावर के नीचे जो किसानो की फसल का नुकसान होगा, उसका क्या होगा ? उत्तरः लाईन/टावर के नीचे जो किसानो की फसल का नुकसान होगा, उसके उचित मुवावजे का भुगतान इस विभाग द्वारा, ग्राम प्रधान/तहसील द्वारा खसरा सत्यापन के पश्चात, फसल के मालिक को दिया जाता है |

ional.

ार्थ देवताः । (1900 मा स्टाप्तः । उत्पत्निः किंदुर्वमा (1100 मा अन्य स्टी स्टिविय क्रियाक्षण्यम् (२२१)



(भारत सरकार का उपक्रम)

POWER GRID CORPORATION OF INDIA LIMITED (A Government of India Enterprise)

400/220के.वी. उपकेंद्र भढाइर राष्ट्रीय राजमार्ग -11, पी.ओ. खुंडीवडी ,सीकर, राजस्थान - 332001 दूरआष: 09001893521, ई - मेल: पावरग्रिडसीकर@जीमेल.कोम 400/220kV Substation, Bladhadar, Nil-LLP.O. Khuriban, Sikar (Rajasthan) - 332001 Tel.: 09001893521, E Mail: powergridsikar@gmail.com

प्रश्नः क्या इस लाईन का सर्वे हो चूका है, यदि हाँ तो हमारे गांव के किस किस खसरा संख्या से यह लाईन जा रही है ?

उत्तर: हाँ । इस लाईन का सर्वे हो चूका है परन्तु किस किस खसरा संख्या से यह लाईन जा रही है, यह बताना संभव नहीं है क्योंकि कार्य करने से पूर्व सम्बंधित खेत के किसान से ही खसरा संख्या ली जाती है ।

- dowel

The second second second



(भारत सरकार का उपक्रम)

POWER GRID CORPORATION OF INDIA LIMITED (A Government of India Enterprise)

408/220के.बी. उपकेंद्र सदाइरराष्ट्रीय राजमार्म -11 पी.ओ. खुडीबडी सीकर राजस्थान - 332001 दूरसाथ: 89901893521 ई - नेस पावरप्रिडसीकरळजीनेल.कोम 1007220KV Subranco, Bladhadar, NH (1,2.0) Khurtbar Silver (Briastown): 55200 Fel. 09001893521, F - Mail provergidance: grant op

altaloren - 78311 DIC Bilcanez - Moga TIL

गो। का नान रिक

विनांक 111 / 1-+ (15-

ESTAIL DIP (KIRTAILAI) Tinth

चनपरामर्श कार्यक्रम

उपरियत गणमान्य व्यक्तियों का विवरण !

क.स.	नाम	पता	हस्ताधर	अन्य विधरण
ā \	- 3 व्याम रेख कर्ण		Ound and	5
02	न-दलाल हिंह	4)	ASNIA	FF
03	अगम प्रवाश आष्ट्र	11	star yours	
40	-4201 HOE	±₽	N	1
02	27181	6.11		2 week
er (=	Those of	•ý	1. Dame	-
63	Enzeahl	4	सरस्वत	1
08	मनीयम	6	WEDIE	1
03	MARCHER	24	many	



(आरत सरकार का उपक्रम)

POWER GRID CORPORATION OF INDIA LIMITED

(A Government of India Enterprise)

400/220के.वी. उपकेह भढातरराष्ट्रीय एजमार्ग ना पी.ओ. खुरीहडी सीकर राजस्थान - 332001 दूरझाथ: 09001893521 ई - मेल: पावरप्रिडसीकर@जीमेल कोम 400 120kV Sebstation, Bladbada, Nd-11,P O. Khoribur: Sikur (Rejorden) - 162001 Tel: 09001893521, 1 - Mail: powergrid (Rejorden)

क.सं.	नाम	पता	हस्ताक्षर	जन्म विवरण
	EXCEN	Hech	6536	
VT -h	Remain Survey	11	Phuit	LUCIEN MOGA
12	sunday.	14	P-	
12	RIGICIE	12.7	Rugur	1
14	Mailin	51	MS ,	1
1.2	STRA WILL	27	Aresina	\$
		T		
		/		
	-4	6		

परिश्वत गणमान्य व्यक्तियों का विवरण !-

Equal 2 and 10 and 1 and 2 and 2



(भारत सरकार का उपक्रम)

POWER GRID CORPORATION OF INDIA LIMITED (A Government of India Enterprise)

400/220के.वी. उपकेंद्र. भढाडर,राष्ट्रीय राजमार्ग -11,. पी.ओ. खुडीबड़ी ,सीकर, राजस्थान - 332001 दूरभाष: 09001893521,, ई - मेल: पावरणिडसीकर@जीमेल.कोम 400/220kV Substation, Bhadhadar, NH-11,P.O. Khuribari, Sikar (Rajasihan) - 332001 (Lel.: 09001893521, 1 - Mail : powergridsikar@gmail.com

विषयः पावरग्रिड द्वारा हरित ऊर्जा गलियारा (अन्तर्राज्यीय पारेषण प्रणाली-भाग प्रथम) के अन्तर्गत बनाये जा रहे ऊर्जा आधारभूत ढांचा विकास के तहत जन परामर्श कार्यक्रम में किसानो द्वारा पूंछे गए सवाल व उनके जवाबः

परियोजना का नाम: 765kV D/C Bikaner-Moga Transmission Line गांव का नाम: Suin, District-Bikaner (Raj.) दिनांक: 14.07.2015

प्रश्न: इस लाईन से हम ग्रामवासियों का क्या फायदा होगा ?

उत्तरः इस लाईन के निर्माण से आप सब के साथ साथ पुरे देश को फायदा है इस लाईन से पारेषित होने वाली बिजली राजस्थान सरकार को दी जाएगी और राजस्थान सरकार प्राप्त होने वाली बिजली को आपके गांव के साथ साथ राजस्थान राज्य के अन्य गांवों को भी बिजली बांटी जाएगी जिससे आपके गांव के साथ साथ राजस्थान राज्य के अन्य गांवों में बिजली संकट का समाधान होगा, रोजगार के नए नए अवसर पैदा होंगे और गांवों में खुशहाली आएगी |

- प्रश्नः अगर ग्राम पंचायत की जमीन पर टावर आता है तो उसका मुआवजा किसे दिया जायेगा ?
- उत्तरः अगर ग्राम पंचायत की जमीन पर टावर आता है तो उसकी क्षतिग्रस्त फसल का मुआवजा ग्राम पंचायत दिया जायेगा ।

soul

18-10 A 1 1-17 (2) \$7 4-1 KI



(भारत सरकार का उपक्रम)

POWER GRID CORPORATION OF INDIA LIMITED (A Government of India Enterprise)

400/220के.वी. उपकेंद्र, अढाडर,राष्ट्रीय राजमार्ग -11,, पी.ओ. खुडीबड़ी .सीकर, राजस्थान - 332001 दूरभाष: 09001893521,, ई - मेल: पावरग्रिडसीकर@जीमेल.कोम 400/220kV Substation, Bhadmadar, NII-11,P.O. Educidari, Sikar (Rajasthan) - 332001 Tel.: 09001893521, E - Mad : powergridsikar/@gmail.com

प्रश्नः लाईन के नीचे जो किसानों के वृक्ष आर्थेंगे, उनका क्या होगा ? उत्तरः सर्वे के दौरान यह कोशिश की जाती है कि लाईन किसी हरे भरे बगीचे से ना निकले, फिर भी यदि किन्ही कारणों से लाईन हरे भरे बगीचे के ऊपर से जाती है तो उसके उचित मुवावजे का भुगतान इस विभाग द्वारा, तहसील/वन विभाग द्वारा खसरा सत्यापन के पश्चात, वृक्ष के मालिक को किया जाता है |

प्रश्नः यदि जमीन दो भाईयों के नाम है तो मुआवजा किसे मिलेगा ?

उत्तर: यदि जमीन दो भाईयों के नाम है तो तहसील द्वारा खसरा सत्यापन करते समय दोनों भाईयों का नाम मुआवजा प्रपत्र में भरा जाता है तत्पश्चात इस विभाग द्वारा या तो मुआवजा दोनों भाईयों में बराबर बराबर बाँट दिया जाता है या फिर किसी एक भाई से स्टाम्प पेपर पर दुसरे भाई को मुआवजा देने के लिए अनापति ले ली जाती है |



The second second

Bild Ann Bart B. mutha an an

(आरत सरकार का उपक्रम)



POWER GRID CORPORATION OF INDIA LIMITED (A Government of India Enterprise)

Butcalla - Hoga TIL

400/220के.सी. उपकेंद्र भवाडरराष्ट्रीय राजमार्ग -11 पी.जो. खुडीबड़ी सीकर राजस्थान - 332001 दूरभाष: 09001893521 ई - मेल. पाडरसिंग्सीक(ुजीमेल.कोम 2.0. 220kV Substation, Bhadhada, NH 11, MO Klambar, Souri Rayaberr, 332001 Tel, 0901893521, 1 - Viai, powergidessagrgami.com

परियोजना :- 78510 010

गोंव का नाम रेड्र IGHTIN - QUANTER (2110724101

विनांक 14/07/15-

जनपरामशे कार्यक्रम

उपरिश्वत गणमान्य व्यक्तियों का विवरण :-

क.सं	নাম	भता २ С	हस्ताक्षर	अन्य विवरण
ō I	HERCE	-df-	मरावि	
02	STAN ON US	10	12152010	
¢Ş	DINGAUS	t.,	- monthly	
04	- 8 m 1 2 m 13 5	tr	-O-07-371K	
05	H3010TC4	<i>*1</i>	MEMPATA	
06	MARIE	te .	77197606	
67	SIM al Cl	11	-3ch141 (61	
86	LIRAIN	17	-yalam	
09	भुलारम	* <i>i</i> :	- मेनाराम	



पावरग्रिड कारथोरेशन आफ इंडिया लिमिटेड (भारत सरकार का उपकर)

POWER GRID CORPORATION OF INDIA LIMITED (A Government of India Enterprise)

x

400/220के.वी. उनकेंद्र भटावरराष्ट्रीय राजमान -11 पी.ओ. खुडीबड़ी सीकर राजरणान - 332001 दूरआप: 09001893521 ई - मेल पावरणिडसीकररूजीमेल.कोम 400 220kV Substation, Bladhadar, SH-11,P.O. Khunban, Some (Kajashim) - 31200 Tel: 19001893521, E - Mail, powergradskeija gmail.com

क.सं	व्यक्तियों का विवरण नाम	पता	हस्ताधर	अन्य विवरण
	Missing	- de-		2112214
100				3-112Ment
14	H 21215	- U I		
12-	HERRY			आहातीर
				davin St
15	lat121	<i>*</i> X	-	1
		+		1
		f	-	
		A		
				T
	1			
	F		N.	

an and the a montree weath



(भारत सरकार का उपक्रम)

POWER GRID CORPORATION OF INDIA LIMITED (A Government of India Enterprise)

400/220के.वी. उपकेंद्र भढाडर,राष्ट्रीय राजमार्ग -11., पी.ओ. खुडीबड़ी ,सीकर, राजस्थान - 332001 दूरआष: 09001893521, ई - मेल: पावरग्रिडसीकर@जीमेल.कोम 400/220%V Substation, Bhadhadar, NII-11.P.O. Khuribari, Sikar (Rajasihan) - 332001 Tel.: 09001893521, 1: - Mail: powergrids.kar@gmail.com

विषयः पावरग्रिड द्वारा हरित ऊर्जा गलियारा (अन्तर्राज्यीय पारेषण प्रणाली-भाग प्रथम) के अन्तर्गत बनाये जा रहे ऊर्जा आधारभूत ढांचा विकास के तहत जन परामर्श कार्यक्रम में किसानो द्वारा पूंछे गए सवाल व उनके जवाबः

परियोजना का नाम: 765kV D/C Bikaner-Moga Transmission Line गांव का नाम: Nathwana (Lunkaransar), District-Bikaner (Raj.) दिनांक: 14.07.2015

- प्रश्नः अगर ग्राम पंचायत की जमीन पर टावर आता है तो उसका मुआवजा किसे दिया जायेगा ?
- उत्तरः अगर ग्राम पंचायत की जमीन पर टावर आता है तो उसकी क्षतिग्रस्त फसल का मुआवजा ग्राम पंचायत दिया जायेगा ।

प्रश्न: फसल का नुकसान हो जाने पर हमें सबूत के तौर पर क्या दिया जायेगा?

उत्तरः फसल का नुकसान हो जाने पर मौके पर ही क्षतिग्रस्त फसल की नाप की जाएगी और आपसे उस खेत का खसरा न. पुछा जायेगा तत्पश्चात मुआवजा प्रपत्र भरा जायेगा, जिसमे दिनांक, आपका नाम, पता, टावर संख्या, क्षतिग्रस्त फसल का विवरण, उसका क्षेत्रफल, आपके द्वारा दिया गया खसरा संख्या इत्यादि भरी जाएगी तथा आपके और इस विभाग के किसी कर्मचारी के हस्ताक्षर होंगे | जिसकी दो और प्रतिलिपि होगी, मूल को तहसील में खसरा सत्यापन और मुआवजा निर्धारण के लिए भेजा जायेगा तथा एक प्रति आपके और हमारे पास रहेगी |



കളിയ അതിനെ പെയിൽയും 'മറു' പൂഡിയും' മിനുമാനം 12,00 പിയാനി മുള്ളതായ മിലിയം കുടിപ്പിന്ന 'മറും' മായിയും നിന്നും നുറ്റും

The sub-lief \mathcal{Y} is collar $\omega = \max\{F_i\}$



(भारत सरकार का उपक्रम)

POWER GRID CORPORATION OF INDIA LIMITED (A Government of India Enterprise)

400/220के.ची. उपकेंद्र, अढाडर,राब्ट्रीय राजमार्ग -11,, थी.ओ. खुडीढडी ,सीकर, राजस्थान - 332001 दूरआष: 09001893521,, ई - मेल: पावरशिडसीकर@जीमेल.कोम 400/220kV Substation, Bhadhadar, NH-11,P.O. Khuribara, Sikar (Rajasthan) - 332001 Tel. 09001893521, E - Mail: powergridsikar@gmail.com

प्रश्नः फसल का मुआवजा किस आधार पर दिया जायेगा ? उत्तरः फसल का मुआवजा तहसील द्वारा लगाया जाता है जो कि आपके खेत की फसल की उपज और बाजार भाव के आधार पर दिया जाता है ।

प्रश्न: लाईन के नीचे जो किसानों के वृक्ष आयेंगे, उनका क्या होगा ?

उत्तरः सर्वे के दौरान यह कोशिश की जाती है कि लाईन किसी हरे भरे बगीचे से ना निकले, फिर भी यदि किन्ही कारणों से लाईन हरे भरे बगीचे के ऊपर से जाती है तो उसके उचित मुवावजे का भुगतान इस विभाग द्वारा, तहसील/वन विभाग द्वारा खसरा सत्यापन के पश्चात्, वृक्ष के मालिक को किया जाता है |

Saul I

त्रा तुन्त्र न्यून्त्र वर्ण्य हत्व्य तर्द्र देख्या ४ प्रसान ८६ तर हुम्प त्रियुव्वयां स्वित्त () (ग्री) यो । इत्युक्यते त्याल्यी () २०१४

sign "in state - thread - the El-



पावरग्रिड कारपोरेशन आफ इंडिया लिमिटेड (आरत सरकार का उपक्रम)

POWER GRID CORPORATION OF INDIA LIMITED (A Government of India Enterprise)

400/220के.बी. उपकेंद्र भढाइरराष्ट्रीय राजमार्ग नां। पी.ओ. खुडीबडी रहिकर राजस्थाल - 332001 द्राभाव: 09001893521 ई - संतः पावरणिडसंजर कौमत कोल

4/if (220kV Substitution, Bharthadar, NII-11, J. O. Khardhan, Jikar (Rahisthior, 31/06) Tel. (2001801514, F = Min) provergedancare granican

D/E BEIGNIER-DIOGA गरियोजना = 765100

ille an ind - and state in the second ाजला - सीकाले (शलरमान) विनांक 14-107 115°

जनपत्तमर्श कार्यक्रम

उपस्थित गणमान्य व्यक्तियों का विवरण :-

क्र.सं	नाम	पता	हस्ताक्षर अन्य विवरण
nţ	मुझोद	নাথ কাৰ্চ্যা	BAT ;
9	377 4101	<i>F2</i> 53	3701412
32	0-11'व्हों देवहाँ	1 11. 14	जनाज राजि
4	मोत्सन	······································	21 th of
5	2थो पत	())) (4)	8-1
N.	केनेशम्	bi j	The I
57	(cter) is	÷k.	17-116
<u>C</u>	31/528124	4	18-
9	67215 185	14	KIT 120

- 40,000 - 70 - 2000 - 111- 001 - 000 People of the



(कारत सरकार का उपक्रम)

POWER GRID CORPORATION OF INDIA LIMITED (A Government of India Enterprise)

400/220के.गी. उपकेंद्र अदाहरराष्ट्रीय राजमार्ग -11 पी.ओ. खुडीबडी सीकर राजस्थान - 332001 प्रभागः 09001893521 ई - जलः पामरविद्वसीकर@जीमेल कोम

460 / 206V Substation, Bhadhadar, NH-TLP.O. Khanbart, Sdart (Ratasthart) - 332001 Det.: 0900189352). E Mult: provergridskarganalijargh

क.सं.	न्य व्यक्तियों का विवरणः - नाम	पता	हस्ताधार	अन्य विवरण
10	155811-12124	6-F19-F (101)	18 (118° 44	4
11	(विस)द	11 [4]	(ज्यानगढ	
42	ीलंडा	¥1. (1)	2000 हा	1
13	5 28121	*	ELER HEN	
14.	र चिरूलाम	(I)	algeren.	21
	1	1		
_				
	1	1	1	
	1			

g to gradient ti e VIE ST THE Chiefel Philipping and to Citri The second second second second



(भारत सरकार का उपकम)

POWER GRID CORPORATION OF INDIA LIMITED (A Government of India Enterprise)

400/220के.वी. उपकेंद्र, मदाहर सब्दीय राजमार्ग -11. पी.भी. खुडीबड़ी ,सीकर. राजस्थान - 332001 दूरमाप: 09001893521., ई - मेल: पावरबिडसीका@जीमेल.कोम 400/220kV Sabsonion, Biashadar, NH-11.P.O. Khardaui, Salar (Rajastian) - 332001 121_09001893521. E - Mail: vowergedsilaety granitions

विषयः पावरग्रिड द्वारा हरित ऊर्जा गलियारा (अन्तर्राज्यीय पारेषण प्रणाली-भाग प्रथम) के अन्तर्गत बनाये जा रहे ऊर्जा आधारभूत ढांचा विकास के तहल जन परामर्श कार्यक्रम में किसानो द्वारा पूंछे गए सवाल व उनके जवाबः

परियोजना का नाम: 765kV D/C Bikaner-Moga Transmission Line गांव का नाम: Khari (Kujti). District-Bikaner (Raj.) दिनांक: 14.07.2015

प्रश्न: फसल का नुकसान हो जाने पर हमें सबूत के तौर पर क्या दिया जायेगा ?

उत्तर: फसल का नुकसान हो जाने पर मौके पर ही क्षतिग्रस्त फसल की नाप की जाएगी और आपसे उस खेल का खसरा न. पुछा जायेगा तत्पश्चात मुआवजा प्रपत्र भरा जायेगा, जिसमें दिनांक, आपका नाम, पता, टावर संख्या, क्षतिग्रस्त फसल का विवरण, उसका क्षेत्रफल, आपके द्वारा दिया गया खसरा संख्या इत्यादि भरी जाएगी तथा आपके और इस विभाग के किसी कर्मचारी के हस्ताक्षर होंगे | जिसकी दो और प्रतिलिपि होगी. मूल को तहसील में खसरा सत्यापन और मुआवजा निर्धारण के लिए भेजा जायेगा तथा एक प्रति आपके और हमारे पास रहेगी |

Saul

Erena in Million



(भारत सरकार का उपक्रम)

POWER GRID CORPORATION OF INDIA LIMITED (A Government of India Enterprise)

400/220के.वी. उपकेंद्र, भढाडर,राष्ट्रीय राजमार्ग -11,, पी.ओ. खुडीबड़ी ,सीकर. राजस्थान - 332001 दूरमाष: 09001893521,, ई - मेल: पावरशिडसीकर@जीमेल.कोम 400/220kV Substation, Bhadhadar, NII-11.P.O. Kiambari, Sikar (Rajasthan) 332001 Tel.: 09001893521, E Mail. powergridsikar@gmail.com

प्रश्नः फसल का मुआवजा किस आधार पर दिया जायेगा ? उत्तरः फसल का मुआवजा तहसील द्वारा लगाया जाता है जो कि आपके खेत की फसल की उपज और बाजार भाव के आधार पर दिया जाता है ।

- प्रश्नः क्या इस लाईन का सर्वे हो चूका है, यदि हाँ तो हमारे गांव के किस किस खसरा संख्या से यह लाईन जा रही है ?
- उत्तर: हॉ | इस लाईन का सवैं हो चूका है परन्तु किस किस खसरा संख्या से यह लाईन जा रही है, यह बताना संभव नहीं है क्योंकि कार्य करने से पूर्व सम्बंधित खेत के किसान से ही खसरा संख्या ली जाती है |

10.02

and the second s

There we are shown in the



(आरत सरकार का उपक्रम)

POWER GRID CORPORATION OF INDIA LIMITED (A Government of India Enterprise)

400/220के.वी. उपकेंद्र अवडरराष्ट्रीय राजभामें -11 मी.भी. युडीवसी सीकर राजस्थान - 332001 दूरआष: 09001803521 ई - मेल: पावरविडसीकर@जीवेल.कोम 400 720EV Substanton, Bhachadar, NFt 11,P. O. Khurikati, Sibar (Erusthan), A2200 Tel. 05001893521, F. Mail. powerondsisa: 0.9002/com

Bileaner - Moga TIL 016 76511 परियोजना --

जनपरामर्श कार्यक्रम

उपस्थित गणमान्य व्यक्तियों का विवरण --

क सं	नाम	पता	हस्ताक्षर	अन्य दिवरण
61	genant	रवारी, कुल	62	
02	101-Cardi	6 .	- Maria	
03	भाभतान् भोटी	9	1	
04	ZINGURINA	4	Si Handro	
105	中になって	ri	And the	/
n fr	रामान्द्र हि	et.	ZIMIG	
60	ald Tar lor	11	2107 Protect	
80	whenever af	31	-mart	17.51
-03	Sitiz Gia		न् । आ र मे	ter

art i him ar athan de sal which is the only of a



पावरग्रिड कारभोरेशन आफ इंडिया लिमिटेड (आरत सरकार का उपक्रम)

POWER GRID CORPORATION OF INDIA LIMITED (A Government of India Enterprise)

400/220के.वी. उपकेंद्र भढाउरराष्ट्रीय राजमार्ग -11 थी.ओ. खुडीबडी सीकर राजस्थान - 332001 द्रभाषः 09001893521 ई - मेतः पावरशिवसीकरकुजीमेल्लकोम 4.60 226kV Substation, Bhadhadar, E01411, P.O. Khardbitte Solar (Regardhar) - 332001 (el.: 09801893521-1. Mail: prowergrids/k2000/0384.6289

उपस्थित मणमान्य व्यक्तियों का विवरण :--अन्य दिवरण हस्ताहार पता B.R नम वीर्यहरत गोपास रतारी, कुणरे 111 मिल्लाका काम भी REHUILM T₈ 11 FUTAL STRING Torim 112 1.1 19 HIE01215 212 13 \mathbf{v}_{i} RESTRICT POHAICHY 14 63 1815 1120 15 61

POWER GRID CORPORATION OF INDIA LIMITED (A Government of India Enterprise)

Construction of 765 KV Bikaner - Moga

Power Grid Corporation of Italia Limited (A Government of Italia Enterprise) has been entrusted for construction all 755 kV D/C Bikaner - Moga Transmission (ne, Construction of this one will results increased availability of quality power in state of Punjab as well as Northern region. All Power Generating stations are being constructed for generating much needed electricity for people of the region and country This will boost the industrial and agriculture growth of Punjab and hence accelerate the economy of state as well as our country as whole; (imely execution of Transmission lines is of atmost priority for evacuation of Power generated by above mentioned projects to various constituent states of Northern region.

During the construction of Power projects and associated transmission lines and further during operation and maintenance, huge employment opportunity will be generated for heal people directly and indirectly. In course of construction local contractors and laborers will be benchted to large extent. The demand for construction material available locally will increase ind will contribute in overall economical and social development of the region.

This 765 KeV DA Bikaner Moga Transmission line will starts from Bikaner of Rajusthan and will passes through Bathinda, Mukatsar, Enridkot and Mogaete districts of Punjab. This line is passing through paddy field. Unnost care has been taken to avoid Forest land. However, the owners of trees/crops (failing under the line corridor) which will be famaged furing the essention of project, shall be properly compensated.

The contact address for any matter regarding this project is as follows

POWER GRID CORPORATION OF INDIA LIMITED #139 Urban Palate I. Ambala City Phone No. 0171-2550137,2550138

Tr Att ----

An and the second secon

110

ាញី 194 រក់ 4 ⁰⁴ លោក 31 កាល់ឆ្នាំ 201 ការអារី 403 សាក្រីអាររូវមិនិ

ਪਾਵਰ ਗਰਿੱਡ ਕਾਰਪੋਰੇਸ਼ਨ ਆਫ਼ ਇੰਡੀਆ ਲਿਮਟਿਡ (ਭਾਰਤ ਦਾ ਸਰਕਾਰ ਆਵਾਰਾ) 765 ਕੇ ਵੀ ਸੁਰਤਗੜ ਤੋਂ ਮੋਗਾ ਟ੍ਰਾੰਸਮਿਸ਼ਾਨ ਲਾਈਨ ਦੀ ਉਸਾਰੀ

ਜਨਤਕ ਸਲਾਹ ਮਸ਼ਵਰਾ ਪ੍ਰੋਗਰਾਮ

ਪਾਵਜ ਗਾਂਬਿੰਡ ਕਾਰਪੇਂਏਸਨ ਲਿਮਟਿਤ (ਤਾਰਤ ਦਾ ਸਰਕਾਰ ਆਦਾਰਾ) ਨੂੰ ਭਾਰਤ ਸਰਕਾਰ ਨੇ 765 ਕੇ ਵੀ ਸੁਰਤਗਤ ਤੋਂ ਮੇਂਗਾ ਟ੍ਰਾਂਸਮਿਸ਼ਾਨ ਲਾਈਨ ਦੀ ਉਸਾਰੀ ਦੇ ਕੰਮ ਦੀ ਜਿਸਵਾਯੇ ਦਿਤੀ ਗਈ ਹੈ । ਇਸ 765 ਕੇ ਵੀ ਸੁਰਤਗੜ ਤੋਂ ਮੋਗਾਂ ਟ੍ਰਾਂਸਮਿਸ਼ਨ ਲਾਈਨ ਦੀ ਉਸਾਰੀ ਨਾਲ ਪੰਜਾਬ ਵਿਚ ਬਿਜਲੀ ਦੀ ਜਰੂਰਤ, ਉਪਲੰਬਧਤਾ ਅਤੇ ਗੁਣਵੱਤਾ ਵਿਚ ਵਾਧੇ ਦੇ ਨਾਲ ਨਾਲ ਇਸ ਖੇਤਰ ਵਿਚ ਇਜਲੀ ਦੇ ਉਦਯੋਗਿਕ ਅਤੇ ਖੇਤੀਬਾਤੀ ਵਿਕਾਸ ਵਧੇਗਾ ਅਤੇ ਇਸ ਨਾਲ ਪੰਜਾਬ ਦੇ ਅਰਥਚਾਰੇ ਦੇ ਨਾਲ ਨਾਲ ਦੇਸ਼ ਦੇ ਅਰਥਚਾਰੇ ਵਿੱਚ ਵਾਧਾ ਹੋਵੇਗਾ। ਇਸ ਲਾਈਨ ਦੀ ਸਮ ਸਿਰ ਸ਼ੁਰੂ ਹੋਣ ਨਾਲ ਉੱਤਰੀ ਖੇਤਰ ਦੇ ਵੱਖ-ਵੱਖ ਭਾਈਵਾਲ ਰਾਜਾ ਦੇ ਬਿਜਲੀ ਪ੍ਰਾਜੈਕਟ ਦੁਆਰਾ ਬਣਾਈ ਬਿਜਲੀ ਦਾ ਸੰਦਾਤ ਹੋਵੇਗਾ।

ਪਾਵਰ ਪ੍ਰਾਜੈਕਟ ਅਤੇ ਸਬਧਿਤ ਸੰਚਾਰ ਲਾਈਨ ਦੀ ਉਸਾਰੀ ਦੌਰਾਨ ਅਤੇ ਨਿਗਰਾਨੀ / ਵੱਖ ਟਖਾਵ ਢੌਰਾਨ, ਜਿੱਥੇ ਅਤੇ ਅੰਸਿੱਧੇ ਤੌਰ ਤੇ ਵੱਡੀ ਗਿਣਤੀ। ਵਿਚ ਹੁਜ਼ਗਾਰ ਸਧਾਨਕ ਲੋਕ ਲਈ ਪੈਦਾ ਹੋਣਗੇ। ਉਸਾਰੀ ਦਾ ਬੋਸ਼ੱਕ ਸਥਾਨਕ ਨੇਕੇਦਾਰ ਅਤੇ ਮਜਦੂਰ ਤੱਕ ਲਾਭ ਹੋਵੇਗਾ ਪ੍ਰੰਤੂ ਉਪਲੱਬਸ ਲੇਕਲ ਨਿਰਮਾਣ ਸਮੱਗਰੀ ਦੀ ਮੰਗ ਵਿਚ ਵਾਧਾ ਹੋਵੇਗਾ ਅਤੇ ਸਮੱਚ ਖੇਤਰ ਦੇ ਆਰਥਿਕ ਅਤੇ ਸਮਾਜਿਕ ਵਿਕਾਸ ਵਿੱਚ ਯੋਗਦਾਨ ਹੋਵੇਗਾ।

ਇਹ 765 ਕੇ ਵੀ ਸ਼ੁਰਤਗਤ ਤੋਂ ਮੈਂਗਾ ਟ੍ਰਾੰਸਮਿਸ਼ਾਨ ਲਾਈਨ ਰਾਜਸਥਾਨ ਦੇ ਸੁਰਤਗੜ ਤੋਂ ਡਬਵਾਲੀ ਮਾਨਸਾ ਬਠਿੰਡਾ , ਬਰਨਾਲਾ ਮੋਰਾ ਆਦਿ ਜਿਲਿਆਂ ਵਿਚੇ ਗੁਜ਼ਢੇਗੇ। ਇਸ ਪ੍ਰਾਜੈਕਟ ਦੇ ਦੌਰਾਨ ਦਰਖਤਾ / ਤਸਲਾ ਦਾ ਜੋ ਨੁਕਸਾਨ ਹੋਵਗਾ (ਲਾਬੋਨ ਕੋਰੀਡੋਰ ਅਧੀਨ) ਉਸ ਦੋ ਜਾਲਕ, ਨੂੰ ਤੀਕ ਮੁਆਵਜ਼ਾ ਵਿਭਾ ਜਾਵੇਗਾ।

जॉव

1 130 Proce 1, Solid gales, Samon 2021, Contrast 114 (red 21 12, Genth, Universitiation, Americana Contrast 114 (UK

Const of India Link

ਇਸ ਪ੍ਰਾਜੈਕਟ ਬਾਰੇ ਕਿਸੀ ਵੀ ਮਾਮਲੇ ਤੋਂ ਕੋਈ ਵੀ ਹੋਠ ਲਿਖੇ ਪਤੇ ਤੇ ਸੰਪਰਕ ਕਰ ਸਕਦਾ ਹੈ

POWERGRID CORPORATION OF India LIMITED # 139, URBAN ESTATE -I, AMBALA Phone No. 0171- 2550137, 255013%

441161 (980) 3-अग्रेस मध्म भोग Power Grid Corp. Of India Lt. 16 Notes : क्रम सर राजन कि हरेका 19 व The BB IN CONT INTERNAL POUR CONTRACT SA

PUBLIC CONSULTATION FOR PROPOSED CONSTRUCTION OF 765 KV D/C BIKANER-MOGA TRANSMISSION LINE

Stage of Project	Preliminary survey	
Place Visited	As per enclosed list	
Date Village	: 23.07.2015 to 24.07.2015 ! Rori Kapura	

During the course of public consultation, some doubts and quarries persisted in the mind of people and in most of the cases were very interactive and came forward in getting their doubts clarified. The doubts in the mind of people were of very general type as listed below but people insisted upon detailed clarification and in some cases also discussed legal options also. Some of the most common quarries are as under:

- People raised their concern about the Very High voltage of this line and enquired about the risks involved with it to men and material.
- The area is connected through the narrow road and people asked whether there will be any damage to village roads.
 - In most of the cases People raised questions about the compensation of the land involved in the line corridor.
 - What will be the compensation paid in case of damage done due to crop / Tree.
 - 5. Whether there will be any type of pollution.
 - People enquired about the employment aspects generated by project.

Independ Employees াৰাজীয় কাৰ্যা, জাঁফ ভূঁইনা (ABO) Comp of India 1-1 1155 STATE I, and a party strange land reliant 131 Power Grid P. 10. Sec. L. Ortael Gaune, Ambrida City, http://

্রাস্যা রবন্ধির Greet Irange মরা।। র জার্ম আদ ইরিয়া বিয়ম । উপ্রেক্তর Gran Gora পি দেব না ।। । ৬ টে জিয়েং কেন্টা র রবা নে । শিংগ্রান নির্দেশনা এই প্রায়ার এর

dest efforts were made by POWERGRID to reply sincerely to the observations of the people who participated in the public consultation, which is as under:

Clarification given by POW/ERGRID:

- The compensation will be paid on the basis of area damaged or trees out as per the approved rates provided by the Govt. of Punjab. However it was clarified that Electricity ACT does not provide for Land Acquisition as such ownership will remain unchanged.
- Any damages caused to the roads during construction activities will be rectified by POWERGRID.
- It was clarified here will be no pollution or electrical hazard of any kind
- As regards to the risk involved due to EHV, it was clarified that no such risk is involved and due environment clearance is taken before commissioning of the project.
- 5. As regards the employment generation, it was clarified that there may not be direct employment generated by POWERGRID, however and immense magnitude of indirect employment to the people for two years will be available to the people in shape of sub-vendors required for execution of work.
- 6. Most of the people assembled, were satisfied with all the clarifications and agreed that this project is essential for improving in the power system and assured their full cooperation during construction of the project.

archugert Englande unstitut stitut the filtrat fellowie Power Grid Dona of India Lite o Har Suck I and set, Somer lad, Ream-198 out et M. Swall, Litem Entern, America Chy. Hry-134 out

ाजना पावसम्भूत प्रतास Managas नेवरणे दे कामी आगम इंडेगा लिमिरेड नेवरणे द कामी Corp Of India Lon मुल्लारा का हर, प्रस्ता में, राजना म 67 में किन्द्रा तक हिंदी प्रेल के (Managa 30)

765ਕੇਵੀ ਡੀ / ਸੀ ਸੁਰਤਗੜ ਤੋਂ ਮੋਗਾ ਟ੍ਰਾਂਸਮਿਸ਼ਨ ਲਾਈਨ (ਬਿਜਲੀ ਲਾਈਨ) (NR-II Portion) ਦੀ ਉਸਾਰੀ ਲਈਜਨਤਕ ਸਲਾਹ ਮਸ਼ਵਰਾ |

ਪ੍ਰੇਜੈਕਟ ਦੀ ਸਥਿਟੀ ' ਮੁਰੁਆਤੀ ਸਰਵੇ

ਵਿਜਿਟ ਦੀ ਜਗਾ : ਨਿਸਟ ਵਿਚ ਦਿਤੇ ਅਨੁਸਾਰ

ਮਿਤੀ 23.07.2015 ਤੋਂ 24.07.2015

Village:Rori Kapura

ਪਸ਼ਨਿਕ ਮੀਟਿੰਗ ਇਹ ਉਪਰੋਕਰ ਲਾਗੇਨ ਦੀ ਉਸਾਰੀ ਕਰਨ ਲਈ ਵਿਦਾਰ ਵਟਾਰਸ ਕੀਤਾ ਗਿਆ | ਇਸ ਵਿਚਾਰ ਵਟਾਰਥਾ ਦੇਰਾਨ ਪਟਨਿਕ ਦੁਆਰਾ ਨੂੰਡ ਕਾਮ ਰੇਂਜ ਨਾ ਜਿੰਦਗੀ ਵਿਚ ਆਉਣ ਜਨਰਲ ਮੁਝਾਲ ਪੁਛੇ ਗਏ | ਜਿਨਾ ਦਾ ਦੁਆਬ ਉਹਨਾ ਦੇ ਅਨੁਸਾਰ ਦੇ ਵਿਭਾ ਗਿਆ ਅਤੇ ਉਹਨਾਂ ਦਾ ਨੇਂਦਾ ਨੇ ਦਰ ਕੀਤਾ ਗਿਆ | ਪੰਬਲਿਕ ਹੁਆਬਾ ਪੁਛੇ ਵਤੇ ਤੁਝ ਸਵਾਲ ਹੋਰ ਦਿਤੇ ਅਨੁਸਰ ਸਨ |

- ਕਾਈ ਵੋਲਟੇਂਜ ਦੀ ਲਾਈਨ ਦੀ ਉਸਾਰੀ ਨਾਲ ਲੋਕਾ ਅਤੇ ਜਾਨਵਰੇ ਤੋਂ ਕੀ ਅੰਸਰ ਹੋਵੇਟਾ । ਇਸ ਲਾਈਨ ਦੇ ਉਸਾਰੀ ਨਾਲ ਕੀ ਰਿਸ਼ਕ ਹੋਵਰਾ ।
- ਕਾਇਸ ਕਾਈਨ ਨਾਲ ਆਮ ਪਬਠਿਕ ਦੇ ਆਉਣ ਜਨ ਤੋਂ ਕੋਈ ਅਸਦ ਹੋਵੇਗਾ।
- । ਸਮ ਤੋਂ ਜਿਆਦਾ ਲੋਕਾਂ ਨੇ ਲਾਈਨ ਦੀ ਉਸ ਹੀ ਵੈਰਾਨ ਮੁਆਰਜ਼ ਦੇ ਵਾਰੇ ਸਵਾਲ ਹਾਂਦਾਮ ਪੁੱਛੋਂ ਗਏ ।
- 4 ਤਸਲ ਅਤੇ ਰੁਖਾ ਦੇ ਬਰਾਬ ਦਾ ਮੁਆਫ਼ਜਾ ਕਿਸ ਤਰੀਕੇ ਨਾਲ ਦਿਤਾ ਜਾਵੇਗਾ ਦੇ ਵਾਰੇ ਸਵਾਬ -ਰੁਖਾਬ ਪੁਛੇ ਗਏ ।
- ਮੀ ਇਸ ਦੀ ਉਸ ਹੀ ਨਾਲ ਕਾਤਾਵਰਬ ਨੂੰ ਕੋਦੀ ਨੁਕਮਾਨ ਤਾ ਨਹੀਂ ਵੇਵੇਰਾ।
- 6 ਕਾਂ ਇਸ ਲਾਈਕ ਦੇ ਉਸਾਰੀ ਨਾਲ ਲੋਕਾਂ ਨੂੰ ਤੇਜਹਾਰ ਆਦਿ ਮਿਲੇਗ ਜਾ ਨਹੀਂ |

Th Enginee 同時調 कारण 30 India Ltd. ধায় হাইত ন 1 120, Brock 1, man york, screen Brd. Brann 114 503 1130, Sec. 1, Johns Extense Automic City Highton cold Pawar

U.

্রেম্বা এইন্দ্র হিন্দু গলতা,৫ । বংশিত রানী প্রাণ রাইয়া পা।কি Power God Corp Of Inska ৮৫. 13) কিন্দু ক্রী রাই প্রাণ দি নিজনাম ৫ 13) কিন্দু জিলি হারা, প্রাণ দি নিজনাম ৫ ਪਾਵਤਗ੍ਰਿਡ ਦੁਪਰਾ ਪਬਲਿਕ ਮਾਇੰਗ ਵਿਚਾ 64ਕੇਵਾਂ ਡਾਂ 7 ਸੀ। ਸੁਰਤਗੁਰ ਤੋਂ ਮੈਂਬਾ ਗ੍ਰਾਂਸੀਮੇਸ਼ਨ ਲਾਈਨ ਦੇ ਉਸਾਰੀ ਦੌਰਾਂਤ ਵਿਰਾਹ ਪੁਟਾਰਤੀ ਵਿਚ ਮੰਜਦਾ ਪਬਲਿਕ ਹੋ ਸੁਆਲਾ ਦਾ ਜਵਾਬ ਦਾ ਬਹੁਤ ਹੀ ਹਲੀਸੀ ਅਤੇ ਮੁੰਡਰਿੰਡਕ ਲਾਲਾ ਦਿਤਾ ਗਿਆ

ਪਾਤਰਜਿਡ ਦੁਆਰਾ ਪਬਲਿਕ ਦੇ ਸੁਆਰਾ ਦੇ ਸਵਾਬ - Answer during public ronsultation

- ਾਂ ਰਸਲਾ ਅਤੇ ਤੁਖਾ ਦੇ ਨੁਕਸਾਨ ਦਾ ਮੁਆਵਜਾ ਸਰਕਾਰਾਂ ਚੇਤਾ ਅਨੁਸਾਦ ਦਿਤਾ ਜਾਵੇਗਾ । ਇਹ ਸੀ ਸੰਪਸਟੀਕਰਨ ਦਿਤ ਗਿਆ ਕਿ ਜਸੀਨ ਦੀ ਪ੍ਰਾਪਤੀ (ਐਕਵਾਇਰ) ਨਹੀਂ ਕੀਤੀ ਜਾਂਦੀ ਅਤੇ ਜਮੀਨ ਦੀ ਮਲਾਪੇੜੀ ਵੀ ਬਰਲੀ ਨਹੀਂ ਕਾਂਦੀ ।
- ਇਸ ਲਾਈਨ ਦਾ ਉਸਾਰੀ ਦੇ ਸਮ ਕੋਈ ਵੀ ਨੁਕਸਾਨ ਜਿਵੇਂ ਰੋਡ , ਗਲੀ ਆਇ ਤੀ ਮੁਰਮੰਤ ਪਾਵਰਗ੍ਰਿਡ ਦੁਆਰ ਕਰਵਾਂ ਕੇ ਇਤੀ ਜਾਵੇਗੀ ।
 - । ਇਹ ਵੀ ਸਪਸਤੀਕਰਨ ਇਤਾ ਗਿਆ ਕਿ ਇਸ ਨਾਈਨ ਦੀ ਉਸਾਰੀ ਨਾਲ ਕਿਸੇ ਵੀ ਕਿਸਮ ਦੇ ਪ੍ਰਦੂਸ਼ਣ ਨਹੀਂ ਹੁੰਦਾ ।
 - ਵ ਇਸ ਫਾਈ ਵੋਲਟੇਜ ਲਾਈਨ ਦੀ ਉਸਾਰੀ ਨਾਲ ਰਿਸਕ ਤਾ ਹੁੰਦਾ ਹੈ ਅਗਰ ਇਸ ਨੂੰ ਵਿੱਕਰਿਅ ਜਾਵੇਂ | ਪਰੰਤੂ ਇਸ ਲਾਲ ਵਾਤਾਕਰਸ਼ ਨੂੰ ਕਿਸੇ ਵੀ ਕਿਸਮ ਦਾ ਨੁਕਸਾਨ ਨਹੀਂ ਹੁੰਦਾ |
- 5. ਪਾਵਰਬ੍ਰਿਡ ਦੁਆਰਾ ਲੋਕਾਂ ਨੂੰ ਰੋਜਰਾਨ ਆਦਿ ਮਿਲੇਗਾ ਜਾ ਨਹੀਂ ਇਸ ਬਾਰੇ ਦੱਸੋਆਂ ਗਿਆ ਕਿ ਪਾਟਰਗ੍ਰਿਡ ਦੁਆਦਾ। ਜਿਥੇ ਤੱਥ ਤੋਂ, ਰੋਜਰਾਰ ਤਾਂ ਨਹੀਂ ਦਿਤਅ ਜਾਂਦਾਂ, ਪਰੰਡੂ ਇਸ ਲਾਈਨ ਦੀ ਉਸਾਹੀ ਨਾਲ ਅਜਿਥੇ ਤੌਰ ਤੇ ਉਹ ਦਰ ਤੋਂ ਗੈਜਗਾਰ ਦੇ ਮੱਕੇ ਗਾਇਗੇ, ਜਿੰਦ ਕਿ ਹੁਕਨਦਾਰਾਂ , ਉਸ ਹੀ ਤੁਕਾਨ ਲੇਂਬੇਰ ਦੀ ਜ਼ਰੂਰਤ, ਅਤੇ ਉਸਰੀ ਦਾ ਸਮਾਨ ਦੀ ਜਰਤਤ ਅਤੇ ਨਿਯਨਾ ਲਿਸਾਣਾ ਆ^ਸਰ |
- ਾਰ, ਪਾਤਰਗ੍ਰਿਡ ਦੁਆਦਾ ਮੰਜੂਦਾ ਪਬਲਿਕ ਦੇ ਸੁਆਲਾ ਦਾ ਜਦਾਬ ਦਾ ਕਰਤ ਹੀ ਕਲੀਮੀ ਅਤੇ ਉਤਹਿੰਤਕ ਤਰੀਕੇ ਨਾਲ ।ਪਿਤਾ ਗਿਆ ਜਿਸ ਨਾਲ ਪਛਲਿਕ ਪੂਰੀ ਤਰਾ ਨਾਲ ਸੰਤੁਸ਼ਣ ਅਤੇ ਰਜਾਮੰਦ ਸੀ।

ENGLI ENGLISH

unations and, and elisar faller Power Grid Cons. of India 113 pass and 1, and sets some fall, Manner (1) and was set to be an Enname Anabala Cons. Have 154 002

Transmission Line

23/07/2015 Name of Village Rali Keepura Date Nome of thank Jeylin Signature Village Name of Participant SINO Jornail Shigh Sta Stehar Sig) 1 Jaygano Soft Stes - Ginder Sigt Labh Ship Bos Tar Singh 217/072-2 Kala Singh \$1/2 S. Baluson / Sigh 4 Schook Shift to Guronte Singh Nebab Single Jos Sadha Sing b. Sewerk Sig De S. M. The Sig) Gunpret Sigish chinder Sig Monlaut singh 8 Manpreet Sign Jos Parlapsing 4 Kanwalker Singh Kannal Leep Sign 38. Suppose Singh Consect Sight 105 Continued Shigh Sto from Sight 11 Gratin Jates 52001 Jacquelo Susas/00. Tos 12 Theursday Style 9's Jul Singh EX TON 13 Gurmai Sigh Bros Bathin Singh 14 4.x16 17 a gade metricing 18 HUE PRO PULT 1 mit TOWER and CORE C India L 19 खन्द का स Feddin I Unter Ettine and the 201 4 (FE) 9 Libur attenden Engineer ark derftes für deflauft master sont. aller flam lefters (enfette) Powar and Carp of indis Ltd. (enfette) Powar and and carp of indis Ltd. s the for the set and and the method of the method

PUBLIC CONSULTATION FOR PROPOSED CONSTRUCTION OF 765 KV D/C BIKANER-MOGA TRANSMISSION LINE

Stage of Project	: Preliminary survey
Place Visited	' As per enclosed list
Date Village	: 23.07.2015 to 24.07.2015 : Mallan

During the course of public consultation, some doubts and quarries persisted in the mind of people and in most of the cases were very interactive and came forward in getting their doubts clarified. The doubts in the mind of people were of very general type as listed below but people insisted upon detailed clarification and in some cases also discussed legal options also. Some of the most common quarries are as under:

- Whether there will be any improvement in the electrical supply to the village.
- The area is connected through the narrow road and people asked whether there will be any damage to village roads.
- In most of the cases People raised questions about the compensation
 of the land involved in the line corridor.
- What will be the compensation paid in case of damage done due to crop / Tree.
 - 5. Whether there will be any type of pollution.
 - People enquired about the employment aspects generated by project.

 सिद्धित होगों, ऑफ इंग्रिया लिसिस्टेड Power Grei Caro at India Liri, s 1.4. मिला 3, अल करेंद्र, अल्पल किंग, मेरेनल-134 005 का.स. बेल्टा , प्रमाण हिल्ल, आपले दिल, संप्राप्त 124 005

ানের প্রতন্ত্রের আলোমারের নির্মায়ের কার্টে এলেন রাংকা । মার Power Grid Corp Qi India । ন কি.মা. কি.মে. এলেন্টা, রাঞ্চান্টা, মি.ম.মে.মে.মে.মেল্টারাপে Kenaə (M) Best efforts were made by POWERGRID to reply sincerely to the observations of the people who participated in the public consultation. which is as under:

Clarification given by POWERGRID:

- It was clarified that POWERGRID is dealing with bulk transmission system throughout India and abroad with maximum efficiency and there will be overall improvement in Power scenario with the coming of this project.
- Any damages caused to the roads during construction activities will 2. be rectified by POWERGRID.
- It was clarified here will be no pollution or electrical fiazard of any 3. kind.
- As regards to the risk involved due to EHV, it was clarified that no such risk is involved and due environment clearance is taken before 4. commissioning of the project.

As regards the employment generation, it was clarified that there

- may not be direct employment generated by POWERGRID, however 5. and immense magnitude of indirect employment to the people for two years will be available to the people in snape of sub-vendors required for execution of work.
- Most of the people assembled, were satisfied with all the clarifications and agreed that this project is essential for improving in 6. the power system and assured their full cooperation during construction of the project,

THE DESIGN STREET WITH ST 377 5160, Fellion POWDY SPALCOTE OF MORE SP a train prove and in them in a The Sector of Home Server & some Children and the sector of the

Educieti Engina 后服之 元可 पावरतिङ कार्यो. जॉफ of India LtA 1 155 (अस्त) क्रमित हरदेत. अन्त्राला केर्प, हरियम्भान्) व - 3 Power Grid 1,45, SVCA, U-MAR, SW, HE, PHYSIAA City, Hey 144 ULL

765ਕੋਵੀ ਡੀ / ਸੀ ਸੁਰਤਗਰ ਤੋਂ ਮੋਗਾ ਟ੍ਰਾੰਸਮਿਸ਼ਨ ਲਾਈਨ (ਬਿਜਲੀ ਲਾਈਨ) (NR-II Portion) ਦੀ ਉਸਾਰੀ ਲਈਜਨਤਕ ਸਲਾਹ ਮਸ਼ਵਰਾ |

ਪ੍ਰੋਜੈਕਟ ਦੀ ਸਥਿਣੀ ਸ਼ੁਰੂਆਤੀ ਸਰਵੇ

ਵਿਜਿਟ ਦੀ ਜਗਾ। ਲਿਸਟ ਵਿਚ ਦਿਤੇ ਅਨੁਸਾਰ

ਜਿਤੀ 23.07.2015 ਤੋਂ 24.07.2015

Village: Mallan

ਾਸਲਿਕ ਸ਼ੀਟਿੰਗ ਵਿੱਖ ਉਪਰੋਕਤ ਕਾਈਨ ਦੀ ਉਸਾਨੀ ਕਰਨ ਲਈ ਵਿਚਾਰ ਵੋਟਾਦਰਾ ਕੀਤਾ ਹਿਆਂ । ਇਸ ਵਿਦਾਰ ਵਟਾਂਦਰੇਨੇ ਦੇਰਾਨ ਪੰਗਲੋਕ ਦੁਆਰਾ ਕੁਛ ਆਮ ਕੇਜਾਨਾ ਜਿੰਦਗੀ ਵਿਚ ਆਉਣ ਜਨਕਲ ਸਫ਼ਾਲ ਪੁਡੇ ਗਏ । ਜਿਨਾ ਦਾ ਸੁਆਸ ਉਹਨਾਂ ਦੇ ਅਨੁਸਾਰ ਦੇ ਦਿਤਾਂ ਗਿਆ ਅਤੇ ਉਰਟਾ ਦੀ ਸੰਕਾਂ ਨੂੰ ਦੁੱਚ ਕੀਤਾ ਗਿਆ । ਪੰਬਲਿਸ਼ ਦੁਆਜ਼ਾ ਪੁਛੇ ਗਏ ਤੁਝ ਸਵਾਲ ਹੋਣ ਦਿਤੇ ਅਨੁਸਰ ਸਨ ।

- L ਕੀ ਇਸ ਲਾਈਨ ਦੀ ਉਸਾਂਕੀ ਨਾਲ ਬਿਸਲੀ ਦੀ ਸਪਲਾਈ ਵਿਚ ਕੁਝ ਸੁਧਰ ਰੇਵੇਗਾ ਜਾ ਨਹੀਂ
 - 2. ਕੀ ਇਸ ਲਾਬੇਨ ਨਾਲ ਆਮ ਪਬਲਿਕ ਦੇ ਆਉਣ ਜਨ ਤੇ ਕੋਈ ਅਸਦ ਹੋਵੇਗਾ।
 - ਸਬ 3 ਜ਼ਿਆਦਾ ਲੋਕਾਂ ਨੇ ਲਾਈਨ ਦੀ ਉਸ ਹੀ ਵੱਡਾਨ ਸੁਆਬਜੇ ਦੇ ਵਾਰੇ ਮਵਾਲਾ ਜੁਆਬ ਪੁਛੇ ਹੁਣ 1
 - ਂ ਤਮਸ਼ਾ ਅਤੇ ਰੁਤਾਂ ਦੇ ਖਰਾਬੇ ਦਾ ਮੁਆਬਜ਼ਾ ਕਿਸ ਤੁਤੀਕੇ ਨਾਲ ਦਿਤਾ ਜਾਵੇਗਾ ਦੇ ਵਾਰੇ ਸਵਾਲ-ਜੁਆਬ ਮੁਡੇ ਗਏ |
- ਾ. 🔍 ਦੇ ਦੱਸ ਦੇ ਉਸਾਰਾਂ ਨਾਲ ਵਾਤਾਵਰਣ ਨੂੰ ਕੋਈ ਨੁਕਸਾਨ ਤਾਂ ਨਹੀਂ ਹੋਵੇਗ
- ਕੀ ਇੰਮ ਤਾਈਨ ਦੀ ਉਸਾਰੇ ਨਾਮ ਲੋਕਾ ਨੂੰ ਰੇਜਗਾਰ ਆਦਿ ਮਿਲੇਗਾ ਜਾ ਨਹਾਂ।

Asthere Enginee पावरणिंड करणे. उसेक इंडिया **御祭--**Power Grid Carp. of India Lin. a Us. Rect 1, and side, specer last, character () p115, Sec.1, Linten Estate, Annata City, My J., 1, Vol

রূপনা সমন্যক চোরা পেনা হয়। নামধারক কার্ণী মার্ম রাই বা লি। ন Power Grid Corp. Ci India _1 জি লিলে। সম্প্রিয় বালে বিচ্ লিখা _ শি সিয়েন বিজ চিক্ষ বিশেষ চোপালেন - বা ਪਾਵਰਤ੍ਰਿਡ ਦੁਆਰਾ ਪੋਸ਼ਸਿਕ ਮੀਟਿੰਗ ਇਸਟ65ਜ਼ੋਵੀ ਡੀ / ਸੀ। ਸੁਸ਼ਰਜਾਰ ਤੋਂ ਮੈਂਗ ਦ੍ਰਾਂਗਮਿਸ਼ਨ ਲਾਈਨ ਦੀ ਉਸਾਰੀ ਦੱਗਾਨ ਵਿਹਾਰ ਵਟਾਦਸ਼ ਹਿੱਦ ਮੰਜਦਾਂ ਪੰਥੀਲਕ ਦੇ ਸੁਆਲਾ ਦਾ ਜਵਾਬ ਦਾ ਬਹੁਤ ਕੀ ਹਨਸੀ ਅਤੇ ਇੰਟਰਿੰਤਕ ਨਾਲ 'ਦਿਤਾ ਗਿਆ।

। ব্যার রুপরা এছরিও ও দুগার। ও নারাষ্ঠ Answer during public consultation

- 1 ਪਾਕਜੀਨ੍ਰਤ ਦੁਆਰਾ ਏਂਗ ਸ਼ਾਪਸਟੀਕਰਨ ਦਿਤਾ ਗਿਆ ਕਿ ਪਾਰਚੀਪ੍ਰਡ ਦੁਆਰਾ ਕਰਤ ਅਤੇ ਇਰੇਜਾ ਵਿਚ ਬੁਰਾ। brok) ਆਤਵਾ ਵਿਚ ਤੁਹੀ ਕੁਸ਼ਲਤਾ ਨਾਅਲ ਇਸਲੀ ਦੀ ਟ੍ਰਾਂਸ਼ਮਿਸਨ ਕੀਤਾ ਜਾਂਦਾ ਹੈ। ਇਸ ਸ਼ਾਈਕ ਦੀ ਕੁਸਾਰੀ ਨਾਲ ਬਿਜਲੀ ਦੀ ਉਪਨੇਵਰਤਾ ਅਤੇ ਗੁਲਵਤਾ ਵਿੱਚ ਵਧਾ ਹੋਵੇਗਾ।
- ? ਇਹ ਸਾਲੇ ਹੋ ਦਾ ਉਸਾਂਗ ਦੇ ਸਮ ਭੋਈ ਵੀ ਨੁਕਸਾਨ ਜਿਵੇਂ ਹੈਂਡ , ਗਲੀ ਆਦਿ ਦੀ ਮੁਰਮੇਤ ਪਾਵੇਂ ਗ੍ਰਿਡ ਦੁਆਰਾ ਨਦਵਾਬੇ. ਦਿਤੀ ਜਾਵੇਗੇ ।
- ਤੇ ਇਹ ਵੀ ਸਪਸਟੀਕਰਨ ਇਤਾ ਗਿਆ ਕਿ ਇਸ ਲਾਈਨ ਦੀ ਖੁਸਾਰੀ ਨਾਲ ਕਿਸੇ ਵੀ ਕਿਸਮ ਦੇ ਪ੍ਰਦੂਸ਼ਾ ਨਹੀਂ ਹੁੰਦਾ ।
- 4. ਇਸ ਹਾਈ ਵੇਲਵੇਜ ਲਾਈਨ ਦੀ ਉਸਾਰੀ ਨਾਲ ਰਿਸਕ ਤਾ ਹੁੰਦਾ ਹੈ ਅਸਰ ਇਸ ਨੂੰ ਛੱਪਰਿਅ ਜਾਵੇ । ਪਰੇਤੂ ਇਸ ਨਾਲ ਵਾਤਕਰਨ ਨੂੰ ਪਿੰਸੇ ਵੀ ਕਿਸਮ ਦਾ ਨੁਕਸਾਨ ਨਹੀਂ ਹੁੰਦਾ ।
- 5. ਪਾਵਰਸ਼੍ਰਿਡ ਦੁਆਰਾ ਲੈਕਾ ਨੂੰ ਰੇਸਗਾਜ ਆਦਿ ਮਿਲਟਾ ਜਾ ਨਹੀਂ ਇਸ ਬਾਣੇ ਦਸਿਆ ਗਿਆ ਕਿ ਪਾਵਰਕ੍ਰਿਡ ਦੁਆਰਾ ਸਿੱਧ ਕਿਹਾ ਪੋਸਕਾਰ ਤਾਂ ਨਹੀਂ ਦਿੜਾਅ ਜਾਂਦਾ ਪਦੇਰੂ ਇਸ ਲਈਨ ਦੀ ਉਸਾਰੀ ਨਾਲ ਅਸਿੱਖ ਤੱਕ ਤੋਂ ਉਹ ਦਰ ਤੋਂ ਰੇਜਗਾਰ ਦੇ ਮੌਕੇ ਵਧਨਰੀ ਪੰਜਵੇ ਕਿ ਦੁਕਨਵਾਰੀ। ਉਸਾਵੀ ਦੁਸ਼ਾਨ ਲੋਬੰਬ ਦੀ ਤਰੂਰਤ ਅਤੇ ਉਸਦੀ ਦਾ ਸਮਨ ਦੇ ਤਹੁਤਰ ਅਤੇ ਨਿਯਨਾ ਲਿਜਾਣਾ ਆਦਿ |
- 10

ਪਾਵਰਇਨੂਡ ਦੁਆਰਾ ਮੌਜੂਦਾ। ਪੰਬਲਿਕ ਦੇ ਸੁਆਲਾ ਦਾ ਜਵਾਬ ਦਾ ਸਹੁੰਡ ਹੋ ਹਲੀਸੀ ਅਤੇ। ਸੁੱਖਚਿੱਤਕ ਤਹੀ ਮੇਲਾਂਸਾ ਵਿਤਾ 'ਗੋਪਾ ਜਿਸ ਨਾਲ ਪੰਬਲਿਕ ਪੂਰੀ ਤਹਾ ਨਾਲ। ਸੰਤੁਸ਼ਟ ਅਤੇ ਰਜਪੱਦ ਸ਼ਾਂ

Artingent Englissen attracture onthe sites store fellowin Power Grin Corp. of India Ltd 1 122 Janes I, add site, staren fud, stares-tra mis 1120 Sec.1, Network Bates, Ambala City, Mis-Cite att ुः आ प्रयत्मध्ये Chief Manaviei भिष्तरांग्रह कार्णे उतार हीति वा निर्मस्टेन् Power Grid Core Chilindia Litr 19, नेटा , अर्थ हरेट न नवा पिर, वर्रमह-1979 14 Servel Ution Esste Annala Gir Haraca 1979

Transmission Line

	Name of Participant	Village	Signature
1	Latther Singl \$75 S. Surger (Six)		My Eta Potry
-	Ajilsigt 87.5- Booky Bop	(2 Hora
3	Guament By P. 3. Sam Singh		such leh
4	Parchan Sup 1/2 Leggar 65)		Contraction of the second
5	Millhe Soft 963 Gurnamsoft		Durn-
17			(1) (1) (1)
Ž	Ohis Sirf Bas wall Sig ?		the bring
8	Parolee (Sto) to Jarnail Sug)		
9			and the second second
16			
22			_
12			
17			
14			
15			
10			
17			
18		p. Jarpan	ph V
19	Malla	n Sri Lut er Sat	RA WALKER
30			त्व्या ग्रह्मश्रक chiel गव गवर्त्तवड कार्पा आप होट्या nower Ghu Coip Of the

PUBLIC CONSULTATION FOR PROPOSED CONSTRUCTION OF 765 KV D/C BIKANER-MOGA TRANSMISSION LINE

Stage of Project	; Preliminary survey
Place Visited	- As per enclosed list
Date Village	23.07.2015 to 24.07.2015 Behbal Kalan

During the course of public consultation, some doubts and quarries persisted in the mind of people and in most of the cases were very interactive and came forward in getting their doubts clarified. The doubts in the mind of people were of very general type as listed below but people insisted upon detailed clarification and in some cases also discussed legal options also. Some of the most common quarries are as under:

- People raised their concern about the Very High voltage of this line and enquired about the risks involved with it to men and material.
- Whether there will be any improvement in the electrical supply to the village.
- In most of the cases People raised questions about the compensation of the land involved in the line corridor.
- What will be the compensation paid in case of damage done due to crop / Tree.
 - 5. Whether there will be any type of pollution.

ुल्पा एवन्द्राक्ष, Chiel Ministra मनिष्ठ गर्ने, भारत निष्या (नोपरे 1900मा Grid Corp., जीवप्रधान Ltd 1948मन् अन्तर, जीवन्द्र निर्मान, 24 प्रत द रेजना हो गरित्रम् - गर्जिन्द्र (न्द्र) (१९)

attagen Endhum Untilite enth atta plan Pattere Power and Core of Initia Lui erre, bast , attage to seam the stam. Initia pos erre, bast , attage to seam the stam. Initia pos erre, bast to base base seam to the initia pos Best efforts were made by POWERGRID to reply sincerely to the observations of the people who participated in the public consultation, which is as under:

Clarification given by POWERGRID:

- The compensation will be paid on the basic of area damaged or trees out as per the approved rates provided by the Govt. of Punjab, However it was clarified that Electricity ACT does not provide for Land Acquisition as such ownership will remain unchanged.
- It was clarified that POWERGRID is dealing with bulk transmission system throughout Iridia and abroad with maximum efficiency and there will be overall improvement in Power scenario with the coming of this project.
- It was clarified here will be no pollution or electrical hazard of any kind.
- 4. As regards to the risk involved due to EHV, it was clarified that no such risk is involved and due environment clearance is taken before commissioning of the project.
- 5. As regards the employment generation, it was clarified that there may not be direct employment generated by POWERGRID, nowever and immense magnitude of indirect employment to the people for two years will be available to the people in shape of sub-vendors required for execution of work

-1603

And 105 Jan 1 and Len and Got of the Len and Benn, make were total of the total Alexandre and the total of the total of

्यो प्रवस्थित Grad Manages विगण्ड करती आफ देडिया स्तिम्स्टेस Towar Grid Corp Of India Ltd विग, स्ट.क स्ट.के. विग्राप्त 20 फि. जूर्य कर विग्रा की अफ्टर, र्यं

765ਕੋਵੀ ਡੀ.। ਸੀ. ਸੁਰਤਗੜ ਤੋਂ ਮੇਗਾ ਟ੍ਰਾੰਸਮਿਸ਼ਨ ਲਾਈਨ (ਬਿਜਲੀ ਲਾਈਨ.) (NR-II Portion) ਦੀ ਉਸਾਰੀ ਲਈਜਨਤਕ ਸਲਾਹ ਮਸ਼ਵਰਾ |

ਪ੍ਰੋਜੈਕਟ ਦੀ ਸਥਿਤੀ - ਸੁਰੂਆਤੀ ਸ਼ਰਵੇ

ਵਿਜਿਟ ਦੀ ਜਗਾ। ਲਿਸਟ ਵਿਚ ਦਿਤੇ ਘਠਸ਼ਾਰ

ਸਿਤੀ : 23.07.2015 ਤੋਂ 24.07.2015

Village Behhal Kalan

ਪਸ਼ਇਸ ਸਾਇੰਗ ਇਹ ਉਪਰੇਂਕਤ ਲਾਈਨ ਦੀ ਉਸਾਰੀ ਕਨਨ ਲੰਬੇ ਵਿਚਾਰ ਬਹੁਦਰ ਕੀਤਾ ਗਿਆ । ਇਸ ਵਿਚਾਰ ਵਟਾਦਲੇ` ਦੈਰਾਨ ਪਰਲਿਕ ਹੁਆਰਾ ਤੁੱਝ ਆਮ ਜੇਜਾਨਾ ਜਿੰਦਗੀ ਵਿਚ ਆਉਣ ਜਨਰਲ ਸਫ਼ਾਲ ਪੁਛੇ ਗਏ । ਜਿਨਾ ਦਾ ਜੁਆਬ ਉਹਨਾ ਦੇ ਅਨੁਸਾਰ ਦੇ ਇਤਾ ਜਿਆ ਅਤੇ ਉਹਨਾ ਦੀ ਸੰਬਾ ਨੂੰ ਹੁਰ ਗੇਰਾ ਗਿਆ । ਪਬਲਿਕ ਦੁਆਰਾ ਪੁਛੇ ਗਏ ਕਰ ਸਵਾਲ ਹੈਰ ਇਤੇ ਅਨੇਸ਼ਰ ਸਨ ।

- ਾਈ ਵੈਲਟਸ ਦੀ ਲਾਈਨ ਦੀ ਉਸਾਰੀ ਨਾਲ ਲੋਕਾ ਅਤੇ ਜਾਨਵਰੇ ਤੋਂ ਕੀ ਅਸਦ ਹੋਵਰਾ । ਇਸ ਲਾਮੀਨ ਦੀ ਉਸਾਰੀ ਨਾਲ ਕੀ ਰਿਸਕ ਹੋਵੇਗਾ ।
- 2 ਕੀ ਇਸ ਲਾਈਨ ਦੀ ਉਸਾਰੀ ਨਾਲ ਬਿਜਲੀ ਦੀ ਸਪਲਾਈ ਵਿਚ ਕੁਝ ਸੁਧਰ ਨੋਵੇਗਾ ਜਾ ਨਹੀਂ
- ਸਬ ` ਦਿਆਦ ਲੋਕ' ਨੇ ਲਾਬ '' ਦੀ ਉਸਦੀ ਦੌਰਾਨ ਮੁਆਸਜ਼ ਦੇ ਵਾਰੇ ਸਵਾਜ਼ ਦੁਆਬ ਪੁਛੇ ਗਏ |
- ੀ 🐘 ਕਮਾਲ ਅਤੇ ਹੁਆਂ ਦੇ ਪੁਰਾਏ ਦਾ ਮੁਆਬਜਾ ਕਿਸ ਤਰਦੇਕੇ ਨਾਲ ਦਿਤਾ ਜਾਵੇਗਾ ਦੇ ਗਤੇ ਸਟਾਲ ਦੁਆਬ ਪੁਛਾਗੲ |
- 5 ਕੀ ਇਸ ਦੀ ਉਮਾਰੀ ਨਾਲ ਵਾਤਾਵਣਤ ਨੂੰ ਕੋਈ ਨੁਕਸਾਲ ਤਾ ਨਹੀਂ ਹੋਵੇਗਾ।

Engine (alie) अविक कोरिया रठाया. TRUE or India Lill Powar Grid Corp. a 139, August, and a pater, season Red, Alegon-134 (%), a 139, East I, Urnan Paunes, Annuals City, Hey-149 (%)

ুরুয়া এজনাক Griel Moriali গায়ন্দার জানী, আন্য রাইয়া নিনির্দ Power Grid Corp. Of India Li 15 মিলা, মন্য নির্দ্ধ লৈবে নির্দালয় (এ পদ্র ভাগা দিন নিয়া এপরা মিপালয় (ਸਾਨੇਸ਼ਨ੍ਰਿਡ ਦੁਆਰਾ ਪਬਲਿਕ ਸੀਟਿੰਗ ਫ਼ਿਰ 165ਕੰਡੀ ਡੀ / ਸੀ ਸੁਰਤਗਰ ਤੋਂ ਮੇਸ਼ਾ ਟ੍ਰਾਂਸੀਮਿਲ ਲਾਈਨ ਦੀ ਦੁਸਾਰੇ ਦੱਰਾਨ ਵਿਚਾਰ ਤਟਾਦ ਨੇ ਵਿਚ ਮੌਜੂਦ -ਪੰਬਲਿਕ ਦੇ ਸੁਆਨਾ ਦਾ ਜਵਾਬ ਦਾ ਬਹੁਤ ਦੀ ਚਲੀਮੀ ਅਤੇ ਸ਼ੁਰਦਿੱਤਕ ਨਾਲ ਦਿਤਾ ਗਿਆ

ार्यदर्णित होगाना भवसित्र से सुभव्या से सहाध - Answer puring public consultation

- ਰੋਸਲਾ ਘਰੇ ਤੁਖਾ ਦੇ ਨੁਕਸਾਨ ਦਾ ਮੁਆਫਜਾ ਸਦਬਾਬੀ ਹੋਤਾ ਅਨੁਸਾਦ ਦਿਤਾ ਜਾਵੇਗਾ । ਇਹ ਵੀ ਸਪਸਲੀਕਰਨ ਦਿਤਾ ਬਿਆ ਕਿ ਜਮੀਨ ਦੀ ਪ੍ਰਾਪਤੀ (ਐਕਵਾਇਰ) ਨਹੀਂ ਕੀਤੀ ਜਾਂਦੀ ਅਤੇ ਜਮੀਨ ਦੀ ਮਲਕੀਤੀ ਵੀ ਬਦਲੀ ਨਹੀਂ ਭਾਰੀ ।
 - 3. ਪਾਥਾ ਪ੍ਰਿੰਡ ਦੁਆਰਾ ਏਜ ਸਪਸਟੀਕਰਨ ਦਿਤਾ ਗਿਆ ਕਿ ਪਾਫਰਗ੍ਰਿੰਡ ਦੁਆਰਾ ਭਰਤ ਅਤੇ ਵਿਦੇਸ਼ਾ ਵਿਚ ਬੁਰਾ (800k) ਮ ਤੇਰਾ ਵਿਚ ਪ੍ਰਤੀ ਭੁਸਲਡਾ ਨਾਮਲ ਬਿਸਲੀ ਦੀ ਟ੍ਰਾਂਸਮਿਸ਼ਨ ਕੀਤਾ ਜਾਂਦਾ ਹੈ | ਇਸ ਲਾਸ਼ੀਨ ਦੀ ਉਸਾਗ ਨਾਲ ਸ਼ਿਜਲੀ ਦੀ ਉਪਲਵਦਤਾ ਅਤੇ ਗੁਨਵਤਾ ਵਿਚ ਵਧ ਹੋਵਗਾ |
 - 3 ਇਹ ਵੀ ਸਪਸਟੀਕਰਨ ਵਿਤਾ ਗਿਆ ਕਿ ਇਸ ਲਾਈਨ ਦੀ ਉਸਾਰੀ ਨਾਲ ਕਿਸੇ ਵੀ ਕਿਸਮ ਦੇ ਪ੍ਰਦੂਸਟ ਨਹੀਂ ਹੁੰਦਾ।
 - ੀ ਇਸ ਵਾਦੀ ਵੱਲਵੇਜ ਲਾਈਨ ਦੀ ਉਸਾਰੀ ਨਾਲ ਰਿਸ਼ਕ ਤਾ ਹੁੰਦਾ ਹੈ ਅਗਤ ਇਸ ਨੂੰ ਛੱ-(ਡਿਅ ਜਾਵੇ । ਪਰੰਤੂ ਇਸ ਨਾਲ ਵਾਤਾਵਰਬ ਨੂੰ ਕਿਸੇ ਵੀ ਕਿਸਮ ਦਾ ਨੁਕਸਾਨ ਨਹੀਂ ਹੁੰਦਾ ।
- ਾਂ ਪਾਵਸ਼ੀਸ਼ਤ ਦੁਆਰਾ ਲੋਕਾਂ ਨੂੰ ਵੇਜਗਾਰ ਆਦਿ ਮਿਲੇਗਾ ਜਾ ਨਹੀਂ ਇਸ ਬਾਰੇ ਤਸਿਆਂ ਰਿਆ ਕਿ ਪਾਵਵਾਂਗ੍ਰਡ ਰੁਆਰਾ ਸਿਖੇ ਪਾਰ ਦੇ ਕੇਜਸਾਰ ਤਾਂ ਨਹੀਂ ਦਿਤਾਮ ਜਾਂਦਾ ਘਰਤੂ ਇਸ ਲਾਮੇਨ ਦੀ ਉਸਾਹੀ ਨਾਲ ਅਸਿਖੇ ਤੱਖ ਤੇ ਉਹ ਦਰ ਤੋਂ ਰੇਜਧਾਰ ਦੇ ਮੱਕੇ ਵਧਬਾਈ ਜਿਵੇਂ ਕਿ ਦੁਕਕਦਾਰੀ, ਉੱਸਾਰੀ ਦੁਰਾਨ ਏਸ਼ੋਰ ਦੀ ਜ਼ਰੂਰਤ ਅਤੇ ਉੱਸਰੇ ਦਾ ਸਮਾਂ ਦੀ ਜ਼ਰੂਰਰ ਅਤੇ ਇਕਨਾ ਸਿਮਾਰ ਆਇ।

Indizora Engla िक्रिम =

eingefun anni, sins eiferi infin-Power Grid Comp. of Indie Ltd. # 135, Rep: 1, and pate manner Red. Hourd-134 003 0137 Sec.5, Urban Basen: Annuale Cry, Http://doi.003

्राधारं प्रयम्भक्त Unier Mail-age तथा (राज कार्गे अफ ध्या । तमिल -Power Grid Corp Of India Uco 131, असन अर्थ (रे), ज्यान महे गाल्का (- ४ भे Secol Utan Sch जेत्रेस्ट (क्ने देव्यान 12

Transmission Line

	Name of Participant	Village	Signature
	S. Gurdanshan Singh "Jos Nachathashi		राजराज संभाग
	Jagmston Singh St. L. Inetois Singh		signific size
3	Man of angl- of S. Subluewind's his		anoto + high
4	Wohan Stop 9. S. Recharm Sig!		MERIDIS
5	Desirely Smg Stors Harchannen Sing		2 thin
б	Deller Sign 905 Roop Sing 4.		Manage
7	Guppout Sing Stas . Mandar Sing)		austres + sweeth
8	Pasam Ji 2: 3 5 Harpal Sing)		Rochy it says-
кî	floor an And To Zina Sir		HABUAN Sweet
10	Beaut Sigi & S. Chatters Em		Em c. Mit
11	Jugie Sin So O. Janys Singt		
12	Kappiel Stirles. Mathan Sip		的法言
13	Gurder and By Engl's Rig)		\rightarrow
14	Bhulunder Singh		
15			IN CE
16			
17			
18			Par Start Const water
19			THE THE THE
2()		water the	Guiller Grid Corp Ber 1, at 172, 538 https://www. Ber 2008 files Amountains Ber Societ Core Files Amountains Ber
		A 4 - Miles	A le file

PUBLIC CONSULTATION FOR PROPOSED CONSTRUCTION OF 765 KV D/C BIKANER-MOGA TRANSMISSION LINE

Preliminary survey
: As per enclosed list
: 23.07 2015 to 24.07.2015 : Sekha Kalan

During the course of public consultation, some doubts and quarries persisted in the mind of people and in most of the cases were very interactive and came forward in getting their doubts clarified. The doubts in the mind of people were of very general type as listed below but people insisted upon detailed clarification and in some cases also discussed legal uptions also. Some of the most common quarries are as under:

- 1. Wnether there will be any type of pollution.
- People raised their concern about the Very High voltage of this line and enquired about the risks involved with it to men and material.
- The area is connected through the narrow road and people asked whether there will be any damage to village roads.
- In most of the cases People raised questions about the compensation of the land involved in the line corridor.
- People enquired about the employment aspects generated by project.

Thought Englished लिनिने ह कामा. जोस कामा वावरविति or india Ltd. Com Power Grid 1 139, להביה I, Salin Selit, Samer Hell, בלפר הי לשב ולט ATOR Sec 5, Union Escan, Ambrida City, Hry-104 (503

ुल्क प्रथमित जाव राज्याताताता जिन्द्रीय जाती, जाव राज्या राजम मिलल्हा Grid Corp. Crimitin Ltd राज्यात् कार्य, कार्य, ज्यान, ज्यान (२०) राज्य ज्याने (जाती जिल्हामार्ड) ज्यान होन्द्र

Best efforts were made by POWERGRID to reply sincerely to the observations of the people who participated in the public consultation, which is as under:

Clarification given by POWERGRID:

- 1 As regards the employment generation, it was clarified that there may not be direct employment generated by POWERGRID, however and immense magnitude of indirect employment to the people for two years will be available to the people in shape of sub-vendors required for execution of work.
- The compensation will be paid on the basis of area damaged or trees cut as per the approved rates provided by the Govt. of Punjab. However it was clarified that Electricity ACT does not provide for Land Acquisition as such ownership will remain unchanged.
- Any damages caused to the roads during construction activities will be rectified by POWERGRID.
- It was clarified here will be no pollution or electrical hazard of any kind.
- 5 Most of the people assembled, were satisfied with all the clarifications and agreed that this project is essential for improving in the power system and assured their full cooperation during construction of the project.
- 6. It was clarified that POWERGRID is dealing with bulk transmission system throughout India and abroad with maximum efficiency and there will be overall improvement in Power scenario with the coming of this project.

STRUME Engineer ाहिया BR. 310 WID2.dl

TREAS SHIT SILOS DEAT TRAFES PLANST DAVID CORP. OF India Litt. \$155 June 1 Alto See, monarthic there 134 705 \$155 June 1 Alto See, monarthic there 134 705 \$126, See 1, or account, Account of the hereits and

The section of the se

765ਕੇਵੀ ਡੀ / ਸੀ ਸੁਰਤਗਤ ਤੋਂ ਮੋਗਾ ਟ੍ਰਾੰਸਮਿਸ਼ਨ ਲਾਈਨ (ਬਿਜਲੀ ਲਾਈਨ) (NR-II Portion) ਦੀ ਉਸਾਰੀ ਲਈਜਨਤਕ ਸਲਾਹ ਮਸ਼ਵਰਾ |

ਪੇਜੈਕਟ ਦੀ ਸਥਿਣੀ ਸੁਰੁਆਤੀ ਸਰਵੇ

ਵਿਜਿਟ ਦੀ ਜਹਾਂ ਲਿਸਟ ਵਿਚ ਦਿਤੋਂ ਅਨੁਸਾਰ

HEI 23.07.2015 3 24.07.2015

Village: Sekha Kalan

ਾਬਸਿਕ ਮੀਨਿਗ ਵਦ ਉਪਰੇਕਟ ਲਾਈਨ ਦੀ ਉਸਾਰੀ ਕਰਨ ਲਈ ਵਿਭਾਰ ਵਟਾਰਤਾ ਕੀਤਾ ਸਿੰਘਾਂ । ਇਸ ਵਿਚਾਰ ਵਟਾਰਤੇ ' ਦੈਂਗਨ ਪ੍ਰਣਸ਼ਿਕ ਦੁਆਰਾ ਕੁਝ ਆਮ ਰੋਜਾਂਡਾ ਜਿੰਦਗੀ ਵਿਚ ਆਉਣ ਜਨਹਲਾ ਸਵਾਲ ਪੁਛੇ ਗਏ । ਇਨਾ ਦਾ ਜੁਆਬ ਉਹਨਾਂ ਦੇ ਅਨੁਸਾਣ ਦੇ ਦਿਤਾਂ ਸ਼ਿਆ ਅਤੇ ਉਹਨਾਂ ਦੀ ਸ਼ੱਕਾਂ ਨੂੰ ਦੂਰ ਕੀਤਾ ਜਿਆਂ । ਘਬਲਿਕ ਦੁਆਰਾ ਪੁਛੇ ਗਏ ਕੁਝ ਸਵਾਲ ਹੇਠ ਫਿਤੇ ਅਨੁਸਾਰ ਲਹ ।

- ਕੀ ਇਸ ਦੀ ਉਸ ਹੀ ਨਾਲ ਵਾਤਾਵਰਸ਼ ਨੂੰ ਕੋਈ ਨੁਕਸਾਨ ਤਾਂ ਨਹੀਂ ਚੋਵੇਗਾ |
- ਜਾਂ ਦੀ ਵੈਲਟੇਸ਼ ਦੀ ਲਾਈਨ ਦੀ ਉਸਾਜ਼ੀ ਆਲ ਖੇਗਾ ਅਤੇ ਜਾਨਵਰੇ ਤੋਂ ਬੀ ਆਸ਼ ਹੋਵੇਗਾਂ । ਇਸ ਲਾਈਨ ਦੀ ਉਸਾਜੀ ਕਾਲ ਕੀ ਰਸਕ ਬੇਵੇਰਾਂ।
- 4 ਤੀ ਇਸ ਤਾਈਨ ਨਾਲ ਆਮ ਪਸਲਿਕ ਦੇ ਆਉਣ ਜਨ ਤੇ ਕੋਈ ਅੰਸਰ ਹੋਵੇਗਾ ।
- 5 ਸਬ ਤੋਂ ਜਿਆਦਾ ਲੋਕ ਨੇ ਭਾਈਨ ਦੀ ਉਸਦੀ ਵੰਗਾਨ ਸੁਆਬਜੋ ਦੇ ਵਾਰੇ ਨਵਾਲ ਜਿਆਂਸ ਪੁਛੇ ਗਏ
- । ਕੇ ਇਸ ਤਾਈਨ ਦੇ ਉਸਾਰੀ ਨਾਲ ਲੋਕਾ ਨੂੰ ਰੇਜਗਾਰ ਘਾਇ ਮਿਲੇਗ ਜੋ ਤਹੀ ।

Individus Individue Englishen Individus Individue State State Powar Grid Corp. of India Litt 138, front 1, was hold, some the, statem-134 06-138, Sect, urgen Salam, ambais Gity, Hey-frances

31

र्तुच्चा प्रदानक र मही गांव त्युवः मवर्रावड कार्य आण्ड ईडिव निगम Power Grid Grip (1700) - 10 25 किए), कि होर, फल के जकवर्तन -भ उक्का (क्रिसिक क्लिक्ट) भारतिक प्र ਮਾਪਤਾਂਗ੍ਰੇਡ ਦੁਆਰਾ ਪਬਲਿਕ ਮੀ ਟੇਗ ਵਿਚਾਨ5ਖੋਵੀ ਡਾਂ . ਸੀ, ਸੁਰਤਗਤ ਤੋਂ ਮੰਜਾ ਟ੍ਰਾਂਸਮਿਸ਼ਨ ਲਾਸ਼ੇਲ ਹੀ ਉਸਾਰੀ ਦੇਜ਼ਾਂਸ (ਡਟਾਰ ਭਟਾਦਤੀ ਵਿਚ ਮੰਜੂਲ ਘਬਲਿਕ ਦੇ ਸੁਕਾਲਾ ਦਾ ਸਹਾਬ ਦਾ ਖ਼ਹੁਤ ਹੋ। ਹਲੀਮੀ ਅਤੇ ਮੁੰਡਚਿੰਤਕ ਨਾਲ (ਏਤਾ ਗਿਆ |

भोदनसिद्धि सुभाजा अधरित है मुभाषा से सहरू। Answer during public consultation

- 1. ਪਾਵਰਗ੍ਰਿਡ ਦੁਆਰਾ ਲੋਕਾਂ ਨੂੰ ਰੋਜਜਾਰ ਆਦਾ ਮਲੋਗਾ ਦਾ ਨਹੀਂ ਇਸ ਬਾਰੇ ਹੁਸਿੰਘਾ ਹਿੱਆਂ ਜਿ ਪਾਵਫ਼ਗ੍ਰਿਡ ਦੁਗਰਾ ਸਿਪੇ ਤੱਕ ਤੋਂ ਕੋਜਗਾਰ ਤਾਂ ਨਹੀਂ ਦਿਤਾਅ ਜਾਂਦਾ, ਪਵੇਂਤੂ ਇਸ ਲਾਈਨ ਦਾ ਉਸ ਹੀ ਨਾਨ ਅਸਿੱਧੇ ਤੱਰ ਤੋਂ ਉਹ ਦਰ ਤਾਂ ਕੋਜਗਾਰ ਦੇ ਮੱਕੇ ਵਧਣਕਾ, ਜਿਸ ਕਿ ਹੁਕਨਵਾਰੀ, ਉੱਕ ਕੀ ਦੁਵਾਨ ਲੇਬੰਰ ਦੀ ਜ਼ਰੂਰਾਡ, ਅਤੇ ਉਂਜਰੀ ਦਾ ਸ਼ਸ਼ਨ ਦੀ ਜਰੁਤਤ ਅਤੇ ਸਨਸਨਾ ਨਿਜਾਣਾ, ਆਦੇ।
- ।।ਾਵਕਸ਼ਿ੍ਰ ਦੁਆਰਾ ਏਹ ਸਾਂਸਟੀਕਰਨ ਦਿਤਾ ਵਿਆ ਕਿ ਪਾਵਰਗ੍ਰਿਤ ਦੁਆਰਾ ਡੇਟਰ ਅਤੇ ਇੰਦੇਸਾ ਵਿਚ ਪੁਰ (Bulk) ਆਰਚਾ ਵਿਚ ਪੂਜੀ ਕੁਸਲਣਾ ਨਾਮਲ ਬੰਗਲੀ ਦੀ ਟ੍ਰਾਂਸ਼ਮਿਸ਼ਨ ਕੀਤਾ ਜਾਂਦਾ ਹੈ | ਇਸ ਲਾਈਨ ਦੀ ਉਸਾਰੀ ਨਾਲ ਬਿਜਲੀ ਦੀ ਉਪਲਵਦਰਾਂ ਅਤੇ ਗੁਣਵਤਾ ਵਿਜ ਵਜਾਂ ਹੋਵੇਗਾ |
- 3। ਕਸਲਾ ਅਤੇ ਰੁਖਾ ਦੇ ਨੁਕਸਾਨ ਦਾ ਮੁਆਵਜਾ ਸਰਕਾਰੀ ਰੇਤਾ ਘਰੁਸਾਰ ਦਿਤਾ ਜਾਵੇਗਾ। ਇਹ ਵੀ ਸਪਸਟ ਕਰਨ ਦਿਤਾ ਆਿਆ ਕਿ – ਸਮੰਨ ਦੀ ਪ੍ਰਾਪਤੀ (ਐਡਵਾਇਰ) ਨਹੀਂ ਕਾਂਤੀ ਜਾਂਦੀ ਅਤੇ ਜਮੀਨ ਦੀ ਮਨਕੀਤੀ ਦੀ ਬਦਾਓ। ਨਹੀਂ ਜਾਂਦੀ ।
- 1 ਇਸ ਲਾਰੇਨ 13 ਉਸ ਹੀ ਦੇ ਸਮੇਂ ਕੋਈ ਵੀ ਨੁਕਸਾਨ ਜਿਵੇਂ ਹੋਣ , ਹਲੀ ਘਾਰਿ ਦੀ ਮੁਰਮੇਠ ਪਾਵਵਗ੍ਰਿਡ ਦੁਆਰਾ ਕਰਵਾ ਹੋ ਇਹੀ ਜਾਵੇਗਾਂ ।
- 5. ਇਹ ਦੀ ਜਪਸ਼ਨੀਕਰਨ ਦਿਤਾ ਗਿਆ ਕਿ ਇਸ ਲਾਈਨ ਦੀ ਉਸਾਰੀ ਨਾਲ ਜਿਸੇ ਦੀ ਕਿਸਮ ਦੇ ਪ੍ਰਦੂਸਣ ਨਹੀਂ ਹੁੰਦਾ ।
- 6. ਪਾਵਰਗ੍ਰਿੰਡ ਦੁਆਰਾ ਮੰਜੂਦਾ ਪੁਬਲਿਕ ਦੇ ਸੁਆਲਾ ਦਾ ਜਵਾਬ ਦਾ ਸਹੁਤਾ ਹੋ ਹੁਲੀਸੀ ਅਤੇ ਸ਼ੁੱਭਦਿੱਤਕ ਡਰੀਡੇ ਨਾਲ ਜਿਸ ਸਾਂਘਾ ਜਿਸ ਨਾਲ ਪੁਬਲਿਕ ਪੁਹਾਂ ਤਰਾ ਨਾਲ ਸੰਤੂਸ਼ਟ ਅਤੇ ਰਜਾਮੰਦ ਨਾਂ।

Englishe Tettar.

CITER THE SHEET SHEET STREET STREET POWER GHE FORP of HORE LIE a 150 That I was not been for the street of \$135, 596.7, Union Extense Annuals City Street, and

अध्या प्राप्तस्य Carel Maliago गण्डासम् कार्ते आतः इति स निमित्तः Perwer Grill Gorg, Official Lin अ मेदन्त् को ल्. अध्यत् तर्ह ज्वन्य अप अ फिल्म, मन्द्र ज्वे आत्मे ज्वन्य

Transmission Line

Nampost Village That A car in

Sexing Kulan

la	Name of Participant	Village	Signature
Ĩ.	mundup Simh Sta Dawting Sk	: Seicha Kala	1 Sundal Str
4	Bitter Start sto Sundal Stig		Jak Im
à	reamed sind it miller smill		201412
÷.	Propert Simple Standard Sin	¢.	Ingar hight
5	Kound Smile sto Janual Sugl		Ser Inter
Đ,	print simp sto contract sin	ж.	おかるいわえし
1	Just - Sind Ste Jaka Stand	L	140101
S	Martinet Smith Str. Karthad	5	
Ð	Gundhaman siding sta Jama Sh	inter	Josmin Jis Mar
10	Now's Simel Stor Knowling Sto		
11	Harmand Some sto bast		Contraction of the second
+2	Insuperint simple she Guess		Harmondar Single
13	storemented Snigh Sto Japan	Sout	Hartmandarts - Mingre
±4		-	
15		margare	Be
16		মার্টের শিল্প ফ্রি রাহান গ্রন্থাম্বর	
17	<u></u>	किल सक्ष (भेवा)	
43	N	गर्भा में में में	
39			USAL RETAILS STREET
763			AND STORE ST

ATATEAN Engineer 23 Untribe and, offer elder, and the Power Grid Corp. of India tol 105, Sec. 1, June 1955, and finding tol 1159, Sec. 1, Under Poter, Andreas City (199-114-101

PUBLIC CONSULTATION FOR PROPOSED CONSTRUCTION OF 765 KV D/C

Stage of Project: Preliminary surveyPlace Visited: As per enclosed listDate: 23.07.2015 to 24.07.2015Village: Kotla Mehar Singh Wala

During the course of public consultation, some doubts and quarties persisted in the mind of people and in most of the cases were very interactive and came forward in getting their doubts clarified. The doubts in the mind of people were of very general type as listed below but people insisted upon detailed clarification and in some cases also discussed legal options also. Some of the most common quarries are as under:

- In most of the cases People raised questions about the compensation of the land involved in the line corridor.
- People raised their concern about the Very High voltage of this line and enquired about the risks involved with it to men and material.
- Whether there will be any improvement in the electrical supply to the village.
- The area is connected through the narrow road and people asked whether there will be any damage to village roads.
- What will be the compensation paid in case of damage done due to crop / Tree.
- Whether there will be any type of pollution:
- People enquired about the employment aspects generated by project.

Carlies and Engineer Carlies and site sites for the Power ford Deep of table Las Power ford Deep of table Las Power ford Deep of table Las Power ford Deep of table Las

Power God Corp Criterian 1997 Andread Corp Criterian Best efforts were made by POWERGRID to reply sincerely to the observations of the people who participated in the public consultation, which is as under:

Clarification given by POWERGRID:

- It was clarified here will be no pollution or electrical hazard of any kind.
- 2. The compensation will be paid on the basis of area damaged or trees cut as per the approved rates provided by the Govt. of Punjab However it was clarified that Electricity ACT does not provide for Land Acquisition as such ownership will remain unchanged.
- It was clarified that POWERGRID is dealing with bulk transmission system throughout India and abroad with maximum efficiency and there will be overall improvement in Power scenario with the coming of this project.
- Any damages caused to the roads during construction activities will be rectified by POWERGRID.
- As regards to the risk involved due to EHV, it was clarified that no such risk is involved and due environment clearance is taken before commissioning of the project.
- 6. As regards the employment generation, it was clarified that there may not be direct employment generated by POWERGRID, however and immense magnitude of indirect employment to the people for two years will be available to the people in shape of sub-vendors required for execution of work.
- 7. Most of the people assembled, were satisfied with all the clarifications and agreed that this project is essential for improving in the power system and assured their full cooperation during construction of the project.

A DEPCH OFFICE WAR HALFTR SET HAF STATE OF ACH inversion Crindaud 19 국내 국내 국내 가격 등 또한 R Product Into Easter - Proje UN Provide (1973)

Alterna Engineer unation and Julia (Dia feliese Peavor Grid Corp. of India Ltd. 2 (3), Sec. 1, Statesta, Jacon Stat, Transmission 135, Sec. 1, Julia Statest Among City, Hard 1, 2005

765ਕੇਵੀ ਡੀ / ਸੀ ਸੁਰਤਗੜ ਤੋਂ ਮੋਗਾ ਟ੍ਰਾਂਸਮਿਸ਼ਨ ਲਾਈਨ (ਬਿਜਲੀ ਲਾਈਨ) (NR-II Portion) ਦੀ ਉਸਾਰੀ ਲਈਜਨਤਕ ਸਲਾਹ ਮਸ਼ਵਰਾ J

ਪ੍ਰੋਜੇਕਟ ਦੀ ਸਥਿਟੀ - ਸੁਰੁਆਤੀ ਸਰਵੇ

ਵਿਜਿਟ ਦੀ ਜਗਾ : ਲਿਸਟ ਵਿਚ ਦਿਤੇ ਅਨੁਸਾਰ

ਮਿਤੀ 23.07.2015 ਤੋਂ 24.07.2015

Village:Kotla Mehar Singh Wala

ਪਬਲਿਕ ਸੀਇੰਗ ਵਿਚ ਉਪਰਕਤ ਲਾਇੰਨ ਦੀ ਉਸਾਰੀ ਕਰਨ ਲਈ ਵਿਚਾਰ ਵਟਾਦਰਾ ਕੀਤਾ ਗਿਆ । ਇਸ ਵਿਰਾਰ ਵਟਾਦਰੀ ਵਿੱਚਾਨ ਪਸਲਿਕ ਦੁਆਰਾ ਭੁਡ ਆਮ ਚੋਜਾਨਾਂ ਜਿੰਦਗੀ ਵਿਚ ਆਉਣ ਜਨਰਨ ਸਵਾਲ ਪੁਛੇ ਗਏ | ਜਿਨਾਂ ਦਾ ਜੁਆਬ ਉਹਨਾਂ ਦੇ ਪਨੁਸ ਤ ਦੇ ਰਿਡਾ ਜਿਸਾ ਅਤੇ ਉਹਨਾਂ ਦੇ ਸੰਕਾਂ ਨੂੰ ਦੂਰ ਕੀਤਾ ਗਿਆ । ਪਬਲਿਕ ਦੁਆਰਾ ਪੁਛੇ ਗਏ ਗੁਡ ਸਹਾਲ ਹੇਠ ਇਤੇ ਅਰੁਸਰ ਸਨ ।

- 4 ਸਬ ਤੋਂ ਜਿਆਦਾ ਲੋਕਾ ਨੇ ਲਾਈਨ ਦੀ ਉਸਾਜ਼ੀ ਦੌਰਾਨ ਮੁਆਬਜੇ ਹੋ ਵਾਲੇ ਸਵਾਲ ਦੁਆਦ ਪੁਛੇ ਗਏ |
- 2. ਹਾਈ ਵੇਲਰੇਜ ਦੀ ਭਾਈਨ ਦੀ ਉਸਾਰੀ ਨਾਲ ਲੋਕਾ ਘਤੇ ਜਾਨਵਟੇ ਤੋਂ ਕਾ ਅਸਦ ਹੋਵੇਗਾ । ਇਹ ਲਾਈਲ ਦੀ ਉਸਾਜ ਨਾਲ ਪ ਰਿਸ਼ਕ ਹੋਵੇਗਾ ।
 - ਕੀ ਇਸ ਲਾਈਨ ਦੀ ਉਸਾਰੀ ਨਾਲ ਕਿਜਲੀ ਦੀ ਸਪਲਾਈ ਵਿਚ ਸ਼ੁਹ ਸੁਧਜ ਹੋਵਜਾ ਜ ਠਹਾਂ
 - 4 ਕੀ ਇੱਕ ਲਾਈਨ ਨਾਲ ਆਮ ਮੁੰਢਲੇਕ ਦੇ ਆਉਣ ਜੋਜ ਤੇ ਕੋਈ ਅਸਰ ਹੋਵੇਗਾ।
 - ਤ ਵਸਲ ਅਤੇ ਰੁਖਾ ਦੇ ਪੁਰਾਬ ਦਾ ਸੁਆਬੇਜਾ ਕਿਸ ਤਰੀਕੇ ਨਾਲ ਵਿਤਾ ਜਾਵੇਗਾ ਦੇ ਵਾਰੇ ਸਹਾਲ ਜੁਆਬ ਪੁਛੇ ਗਏ ।
 - 6. 🧃 ਇਸ ਦੀ ਉਸਾਰੀ ਨਾਲ ਵਾਤਾ ਵਰਣ ਨੂੰ ਕੋਈ ਨੁਕਸਾਨ ਤਾਂ ਨਹੀਂ ਹੋਵੇਗਾ |
 - / ਕੀ ਇਸ ਲਾਈਨ ਦੀ ਉਸਾਰਾਂ ਨਾਲ ਲੋਕਾ ਨੂੰ ਰੋਜਗਾਰ ਆਦਿ ਸਿਲੇਗਾ ਜਾ ਨਹੀਂ |

TE Enerse 1000 interest. होरेजा. STUS of India Lid. Grid Carp. Powat 1 134, Sets 1, and 1024, Arrest Roll, Strapp-134 (0) st 75, Sec.1. Unue Bicate, Amenia City, Hryst - Bio

্রুকা এরদেশ্রক Chuert পিনভাব পর্যায়র কার্যে, এবার্ডা ইবিজ্ঞা পিনি ১৯ Power Grid Corp. OY India Lui (৯, নকা , এক কো বের এবার্ডা বি, এক এক (৫০ পি Segni dran চরা), Artist Jay Arabitation ਅਮਰਤੀਬ੍ਰੇਡ ਦੁਆਰਾ ਪੁਬਲਿਕ ਸੀਟਿੰਗ ਵਿਰਾ 65ਕੋਵੀ 'ਡੀ ' ਸੀ' ਸੁਰਡਗਾਰ ਤੋਂ ਪੈਂਗਾਂ ਟ੍ਰਾਮਸਿਸ਼ਨ' ਲਾਈਨ ਦੀ ਉਸਾਹੀ ਦੇਗਨ ਇਜ਼ਾਜ਼ ਵਵਾਰਗੇ ' ਫਿਰ ਮੌਜੂਦ -ਪੁਬਲਿਕ ਤੇ ਮੁਆਲਾ ਦਾ ਜਵਾਬ ਦਾ ਬਹੁਤ ਜੀ ਹੋਈਸੀ ਅਤੇ ਸ਼ੁਤਜ਼ਿੰਤਕ ਨਾਲ 'ਜਿਤਾਂ ਗਿਆ |

ਪੁਤਰਸ਼੍ਰਿਡ ਦੁਆਰਾ ਪਿਛਲਿਕ ਦ ਸੁਆਲਾ ਦੇ ਜਵਾਬ । Answer during public consultation

- 1 ਇਹ ਵੀ ਸਪਸਟੀਕਰਨ ਵਿਭ ਗਿਆ ਕਿ ਇਸ ਲਾਈਨ ਦੀ ਉਸਾਰੀ ਨਾਲ ਕਿਸੇ ਵੀ ਕਿਸਮ ਦੇ ਪ੍ਰਦੂਸ਼ਣ ਨਹੀਂ ਹੁੰਦਾ।
- ੇ ਵੱਸਲਾ ਅਤੇ ਰੁਖ ਦੇ ਰੁਕਸਾਨ ਦਾ ਮੁਖਾਵਜਾ ਸਦਕਾਰੀ ਰੋਰਾ ਅਨੁਸਾਰ ਦਿਤਾ ਜਾਵੇਗਾ। ਸ਼ੁਰ ਵਾਂ ਸ਼ਾਹਰੇਕਰਨਾ ਦਿਤਾ ਸਿੰਘਾ ਕਿ ਜ਼ੁਸ਼ੱਨ ਦੀ ਪ੍ਰਾਪਤੀ (ਐਕਵਾਇਰ) ਖ਼ਹੀ ਕੀਤੀ ਜਾਂਦੀ ਅਤੇ ਜ਼ੁਮੀਨ ਦੀ ਮਸਕੱਤੀ ਦੇ ਬਾਹਲੇ ਹੁਗ ਸਾਂਦਾ।
- ਪਾੜਜ਼ਗ੍ਰਿਤ ਦੁਆਰਾ ਏਹ ਸਪਸਟੀਕਰਨ ਇਤਾ ਗਿਆ ਕਿ ਪਾਵਗਗ੍ਰਿਫ਼ ਦੁਆਰਾ ਭਰਤ ਅਤੇ ਵਿਦੇਸ਼ਾ ਵਿਚ ਸ਼ੁਹ (Bulk)
 ਮਾਤਰਾ ਵਿਚ ਪੂਰੀ ਕੁਸਲਤਾ ਨੁਆਸ ਬਿਜਲੀ ਦੀ ਟ੍ਰਾਂਸ਼ੀਮਸ਼ਨ ਕੀਤਾ ਜਾਂਦਾ ਹੈ | ਇਸ ਲਾਈਨ ਦੀ ਉਸਾਹੀ ਨਾਲ ਮਿਜਲੀ ਦੀ ਉਪਨਵਦਤਾ ਅਤੇ ਗੁਨਾਟਤਾ ਵਿਚ ਵਧਾ ਹੋਵੇਗਾ ।
- । ਇਸ ਲਾਈਨ ਦੇ ਉਸ ਹੀ ਦੇ ਸਮੇ ਕੋਈ ਵੀ ਨੁਕਸਾਨ ਜਿਵੇਂ ਚੋਡ , ਗਲੀ ਆਦੇ ਦੀ ਮੁਤਮੰਤ ਪਾਵਗਗ੍ਰਡ ਰੁਆਦਾ ਕਰਵਾ ਭ ਇਹੀ ਜਾਵੇਗੀ ।
- ਇਸ ਹਾਈ ਵੋਲਰੋਜ ਲਾਈਨ ਦੀ ਉਸ ਹੋ ਨਾਲ ਰਿਸਕ ਤਾਂ ਹੁੰਦਾ ਹੈ ਅਗਰ ਇਸ ਨੂੰ 'ਛੀ (ਇਅ ਜਾਂ ਛੇ | ਪਰੰਤੂ ਇਸ ਨਾਲ ਪੀਤੀ ਕਰਣ ਨੂੰ ਕਿਸੇ ਵੀ ਕਿਸਮ ਦਾ ਨੁਕਸਾਨ ਨਹੀਂ ਹੁੰਦਾ |
- ⁸ ਪਾਰੋਗੋਗ੍ਰੇਡ ਦੁਆਰਾ ਲੋਕਾਂ ਨੂੰ ਹੋਰਗਾਂਚ ਆਦਿ ਮਿਲੇਗਾ ਜਾ ਨਹੀਂ ਇਸ ਬਾਰੇ ਦੁਸ਼ਾਸਾ ਗਿਆ ਕਿ ਪਾਰਗੋਰ੍ਰੇਡ ਦੁਆਰਾ 'ਸ਼ੁਪ ਤੱਕ ਤੋਂ ਬੋਰਕਾਰ ਤਾਂ ਨਹੀਂ ਦਿਤਅ ਜਾਂਦਾ ਪਰੰਤੂ ਇਸ ਲਾਈਨ ਦੀ ਉਸਾਬੀ ਨਾਲ ਅਮਿਪੈ ਤੱਦ ਤੋਂ ਉਹ ਦਰ ਤੋਂ ਬੋਜਗਾਰ ਦੋ ਜੱਕੇ ਵਧਣਗੇ ਜਿਵੇਂ ਕੇ ਦੁਕਨਦਾਜ਼ੋਂ / ਉਸਾਰੀ ਦੁਰਾਨ ਲੇਬੈਂਤ ਦੀ ਜ਼ਰੂਰਤ ਾਪਤ ਉੱਸਰੀ ਦਾ ਸਮਨ ਦੀ ਜਦਤਰ ਅਤੇ ਲਿਯਣਾ ਲਿਜਾਬਾ ਆਦਿ |
- 7 ਪਾਵਰਗ੍ਰਿਡ ਵਾਅਗ ਐਜਦਾ ਪਬਲਿਕ ਦੇ ਮੁਆਲਾ ਦਾ ਜਵਾਬ ਦਾ ਬਹੁਤ ਹਾ ਹਲੀਮੀ ਘੜ ਨੁਤਦਿੱਤਕ ਤਰੀਕੇ ਨਾਲ ਦਿਤਾ ਗਿਆ ਜਿਸ ਨਾਲ ਪਬਲਿਕ ਪੁਰੀ ਭਰਾ ਨਾਲ ਸੰਤੁਪਟ ਅਤੇ ਰਜ ਮੰਦ ਕੀ

misizioni Enginee र्ताहेया 300 कार्य. India Ltd. and state 10 Power Grid Corp. 四日点,成100年-134 105 1129, Sac 1, Union Barote, Sentrate City, Hry-134 (1)3

Transmission Line

.

1

No	Name of Participant	Village	Signature
40	Kopen & Shigh S/o Philton Singh		ふしらんたい
1	-tiakan single she harmon single		ngnga
7	Braholeder Single Sto Jang Single		हारारा गर
3	-Eilan Elingh S/o Bundon Elingh		For the the
4	Donston Sligh spo winkal Eingh		ZEITTZ RI
5	Balalari Bligh Sjo Mander dingh		Beldeogy
44	Jagder Bingle sto Mander Strigh		Jerye constant
7	Badky single sto Teja Zingle		NTH (WWW
8	Jean Singh Sto Marinder Singh		Anti
ĝ.	-Hoorgindor singh stokarom sing	×.	Hussinda Sing h
10	Slamstor Single s/s Sortara Sing		Shomeshon a
11	Disante of a g		
44		1	
13			
.14			
15			1
16			
17		-	YOU THE WARD
12		1	in the set in the
-11		1	No Reput Vitor Sector Of Mode Science, We state and him from 1 to Sector 1, Vitor Sector and An City Hervie
21	est.	2 11 F [C C C C C C C C C C C C C C C C C C	AL.

Although Engineet artenant comprises mathematical solution and the second solution power thing comprises of statis Link 1 15% here's acts per second with elements of a 15% here's links per summ, summate city inter and

PUBLIC CONSULTATION FOR PROPOSED CONSTRUCTION OF 765 KV D/C BIKANER-MOGA TRANSMISSION LINE

Stage of Project	: Preliminary survey
Place Visited	As per enclosed list
Date	: 23.07.2015 to 24.07.2015
Village :	Bargari

During the course of public consultation, some doubts and quarries persisted in the mind of people and in most of the cases were very interactive and came forward in getting their doubts clarified. The doubts in the mind of people were of very general type as listed below but people insisted upon detailed clarification and in some cases also discussed legal options also. Some of the most common quarries are as under:

- Whether there will be any improvement in the electrical supply to the village.
- People raised their concern about the Very High voltage of this line and enquired about the risks involved with it to men and material.
- 3. Whether there will be any type of pollution
- People enquired about the employment aspects generated by project.

गावंदरान्ता Engineeri पाराणिक कार्यो आंज होटेला जिल्हान १ अस्त Grip Corp. of India Lतने १ अस्त Grip Corp. of India Lतने १ अस्ति प्रियंत इत्ये, अस्त्रासा दियं, इतियम-१४० व्यव १९३६ विच्या, प्राप्य इत्ये, अस्त्रासा दियं, इतियम-१४० व्यव १९३६ विच्या, प्राप्य इत्ये, अस्त्रासा दियं, स्त्रियम-१४० व्यव

াননা গুৱাৰাকা হোৱা পাঁঁ নান নামনা হৈ কাৰী আৰু হাইলা নিৰ্মাণিন Gwar Crid Corp. Of India Liu একনা কাহকৈ কাৰ্য কাৰ্যনাথ হয় বিষ্ণান্য কিহকে নিৰ্মাণিয়াসকাৰ হৈছে Best efforts were made by POWERGRID to reply sincerely to the observations of the people who participated in the public consultation, which is as under:

Claritication given by POWERGRID:

- It was clarified that POWERGRID is dealing with bulk transmission system throughout India and abroad with maximum efficiency and there will be overall improvement in Power scenario with the coming of this project.
- The compensation will be paid on the basis of area damaged or trees cut as per the approved rates provided by the Govt. of Punjab However it was clarified that Electricity ACT does not provide for Land Acquisition as such ownership will remain unchanged.
 - 3. As regards the employment generation, it was clarified that there may not be direct employment generated by POWERGRID, however and immense magnitude of indirect employment to the people for two years will be available to the people in shape of sub-vendors required for execution of work.
 - 4. Most of the people assembled, were satisfied with all the clarifications and agreed that this project is essential for improving in the power system and assured their full cooperation during construction of the project.

antizart Engineer 11577 साह मिन्द्र 任信元恩 Provide Grid Corp. of India Lid. ו נטט, Rees 1, גולא פלא, אדעאיז לעלי, אלימיה- 134 200 #135, Sec.1, Orcan Estate, Ambela City, Hry 434 (00

 Control Union view on the start april. Use offerer for the or Grid Corp. Of India 1.10 (5) Fabric also Sc. semi-view fram-124 apr 25 Sept. Phys. Rev. Annia Col. 4893 (1307)

765ਕੇਵੀ ਡੀ / ਸੀ ਸੁਰਤਗੜ ਤੋਂ ਮੋਗਾ ਟ੍ਰਾੰਸਮਿਸ਼ਨ ਲਾਈਨ (ਬਿਜਲੀ ਲਾਈਨ) (NR-II Portion) ਦੀ ਉਸਾਰੀ ਲਈਜਨਤਕ ਸਲਾਹ ਮਸ਼ਵਰਾ |

ਪ੍ਰੋਜੈਕਟ ਦੀ ਸਬਿਟੀ : ਸੁਰੂਆ ਤੀ ਸਰਵੇ

ਵਿਜਿਟ ਦੀ ਜਗਾ . ਲਿਸਟ ਵਿਚ ਇਤੇ ਅਨੁਸਾਰ

ਸਿਤੀ 23.07.2015 ਤੋਂ 24.07.2015

Village:Bargari

ਕਬਲਿਕ ਸੀਟਿੰਡ ਵਿਚ ਉਪਰੋਕਤ ਲਾਈਨ ਦੀ ਉਸਾਦੀ ਕਰਨ ਲਈ ਵਿਦਾਰ ਵਟਾਟਰਾ ਕੀਤਾ ਗਿਆ । ਇਸ 'ਟਢਾਰ ਵਟਾਦਰੇ'ਂ ਢੱਚਾਨ ਪਬਲਿਕ ਦੁਆਰਾ ਕੁਝ ਆਪ ਹੋਮਾਨਾ ਜਿੰਦਸੀ ਵਿਚ ਆਉਣ ਜਨਰਨ ਸਵਾਲ ਪੂੜੇ ਗਏ । ਜਿਨਾ ਦਾ ਗੁਆਸ ਉਹਨਾ ਦੇ ਅਨੁਸਾਰ ਦੇ ਦਿਤਾ ਗਿਆ ਅਤੇ ਉਹਨਾ ਦੀ ਸੰਬਾਂ ਨੂੰ ਦੂਦ ਕੀਤਾ ਗਿਆ। ਪਬਲਿਕ ਦੁਆਰਾ ਪਛੇ ਭਏ ਕੁਝ ਸਵਾਲ ਹੋਠ ਦਿਤੇ ਅਨੁਸਰ ਸਨ ।

- a) ਇਨ ਲਾਈਨ ਹੀ ਉਸਾਚੀ ਨਾਲ ਬਿਜਲੀ ਦੀ ਸਪਲਾਈ ਵਿਚ ਕੁਝ ਸੁਪਰ ਹੋਵੇਗਾ ਜਾ ਨਹੀਂ
 - ਹਾਈ ਵੇਖਵੇਜ ਦੀ ਲਾਈਨ ਦੀ ਉਸਾਜ਼ੀ ਨਾਲ ਲੋਕਾ ਅਤੇ ਜਾਨਵਰੇ ਤੋਂ ਕੇ ਅਸਰ ਸੇਵੇਗਾ। ਇਸ ਲਾਈਨ ਜੀ ਉਸਾਰੀ ਨਾਲ ਹੀ

ਜਿਸਕ ਹੋਵੇਗਾ।

- 3 ਕੀ ਇਸ ਦੀ ਉਸ ਹੀ ਨਾਲ ਵਾਤਾਵਜ਼ਣ ਨੂੰ ਕੋਈ ਨੁਕਸਾਨ ਤਾ ਨਹੀਂ ਹੋਵੇਗਾ।
- 4 ਕੀ ਇਸ ਲਾਈਨ ਵੀ ਉਸਾਜ਼ੀ ਤਾਲ ਲੋਕਾ ਨੂੰ ਰੋਜ਼ਬਾਰ ਆਦਿ ਮਿਲੇਗਾ ਦਾ ਨਹੀਂ |

Indiasen Engineen व्यवसील जायाँ जॉय TISU Fower forth Corrs. of India Livi # 153, Back1, Sta east, Staten Rule, Starr 165 or # 155, Sec 1, Shar Recent Ambors City Pty-Lor - ()

रुद्धा प्रयम्भक उनके Mai अस एकरणिक कार्यों आफ इंडिया शामके Power Grin Corp Cymria Lld श्रम्म श्रम्म ग्रम्म ज्यस्य भ्यान्य प्र ਖ਼ਾਵਰਤ੍ਰਿਡ ਦੁਆਰਾ ਪੰਥਲਿਕ ਮੀਟਿੰਗ ਵਿਚ765ਕੋਵੀਂ ਵੀ , ਸੀਂ ਸੁਹਤਗੜ ਤੋਂ ਮੇਂਗਾ ਟ੍ਰਾਂਸੋਮਿਸਨ ਲਾਈਨ ਹੀ ਉਸਾਰਾਂ ਦੇਰਾਨ ਵਿਚਾਰ ਵਟਾਦਰੇ ਵਿਚ ਮੈਂਜੂਦ ਪੰਥਲਿਕ ਦੇ ਸੁਆਲਾ ਦਾ ਜਵਾਬ ਦਾ ਸ਼ਹੂਤ ਦੀ ਹਲੀਮੀ ਅਤੇ ਸ਼ੁੱਬਰਿਤਕ ਨਾਲ ਦਿਤਾ ਗਿਆ |

ਪਾਵਤਗ੍ਰਿਡ ਦੁਆਰਾ ਪੁਣਤਿਕ ਦੇ ਸੁਆਲਾ ਦੇ ਜਵਾਬ - Answer ouring public consultation

- ਪਾਵਰਗ੍ਰਿਡ ਦੁਆਰਾ ਖੋਟ ਸਾਪਸਟੀਕਰਨ ਫਿਤਾ ਗਿਆ ਕਿ ਪਾਵਰਗ੍ਰਿਡ ਦੁਆਰਾ ਭਰਤ ਅਤੇ ਫਿਏਸ਼ਾ ਵਿਚ ਸ਼ੁਰ (Bulk) ਮਾਤਰਾ ਵਿਚ ਪੂਰੀ ਕੁਸ਼ਲਰਾ ਨਾਖਲ ਬਿਜਲੀ ਦਾ ਟ੍ਰਾਂਸਮਿਟਨ ਕਾਰਾ ਜਾਂਦਾ ਹੈ । ਪਿਸ ਲਾਮੀਨ ਦੀ ਉਸਾਰੀ ਨਾਲ ਇਜਲੀ ਦੀ ਉਪਲਵਟਤਾ ਅਤੇ ਗੁਰਵਤਾ ਵਿਚ ਵਧਾ ਹੋਏਗਾ ।
- 2 ਫਸਲਾ ਘੜੇ ਰੁਖਾ ਦੇ ਨੁਕਸਾਨ ਦਾ ਮੁਖਾਵਜਾ ਸਰਕਾਰੀ ਸ਼ੋਤਾ ਘਨੁਸ਼ਾਰ ਦਿਤਾ ਜਾਵੇਗਾ । ਇਹ ਵੀ ਸ਼ਪਸ਼ਲਾਂਕਰਨ ਵਿਭਾ ਗਿਆ कੇ ਜਮੀਨ ਹੀ, ਪ੍ਰਾਪਤੀ (ਪੰਕਵਾਇਰ) ਨਹੀਂ, ਕੀਤੀ ਜਾਂਦੀ ਅਤੇ ਦੁਪੀਲ ਦੀ ਮੁਖ਼ਕੀਤੀ ਵ ਪਦਲੀ ਨਹੀਂ ਜਾਂਦੀ ।
- 3. ਪਾਹਰਗ੍ਰਿਡ ਦੁਆਂਤਾ ਲੋਕ ਨੂੰ ਚੋਰਗਾਰ ਵਾਇ ਮਿਲੇਗਾ ਜਾਂ ਨਹਾਂ ਇਸ ਬਾਰੇ ਦੱਸਿਆ ਗਿਆ ਕਿ ਪਾਵਫ਼ਇ੍ਰਿਡ ਦੁਆਜਾ ਸਿੱਧੇ ਤੱਕ ਤੋਂ ਤੋਰਗਾਣ ਤਾਂ ਨਹਾਂ ਦਿਤਅ ਜਾਂਦਾ ਪਦੇਂਡੂ ਇਸ ਯਾਈਨ ਦੀ ਉਸਾਹਾ ਨਾਲ ਆਸਦੇ ਤੋਰ ਤੋਂ ਉਸ ਦਰ ਤੋ ਰੋਜਗਾਰ ਦੇ ਮੌਕੇ ਵਧਣਗੇ ਜਿਹੇ ਕਿ ਫੁਕਨਵਾਈ, ਉੱਜਾਵੀਂ ਦੁਰਾਨ ਲੋਖ਼ੰਬ ਦੀ ਜ਼ਰੂਰਤ ਅਤੇ ਉੱਸਰਾ ਦਾ ਸਮਨ ਦੀ ਜਵਰਤ ਅਤੇ ਲਿਯਨਾ ਇਜਾਣਾ ਆਨਿ ।
- .4

ਪਾਵਚਗ੍ਰਿਤ ਦੁਆਦਾ ਮੰਜੂਦਾ। ਪਬਨਿਕ ਦੇ ਸੁਆਨਾ ਦਾ ਜਵਾਬ ਦਾ ਬਹੁਤ ਹੈ ਹਾਂਸੀਜੀ ਅਤੇ 'ਮੁੰਤਦਿਰਕ ਤਰੀਕੇ ਨਾਲ। ਦਿਤਾ ਗਿਆ ਜਿਸ ਨਾਲ ((ਬੰਨਿਕ ਪੂਰੀ ਤਰਾ ਨਾਲ) ਸੰਤੁਸ਼ਟ ਪਤੇ ਦਜਾਸੰਦ ਸੀ।

ET Engine 10 Fm इंडिया 310 of India Ltd. and the

mpl

ুগরা এইনাই পেলি। মান্ডাল মির্বামার সাবী আজ , রানা মেবল Power Grid Corp Chinasa Lu 19 বিদেন, ধন রাল করা কি. রাজে-L4 % 19 জোলা দিক্র হার্য কেচন গৈ চলকামি

Transmission Line

1.2

Name of Village	BARGARÍ
Name of Thans	BAJA KHANA

4

a	Name of Earticipant	Village		Signature
2	Mithy Sing SJORNAZIR SINGH			
2	Karom Sigh 9/081 Gurcharon Dig	v		7571 APres
3	Kellwinder Sigl & Swinder Sigle			Kulwinder Sino
4	But's Singh Jos Subs Singh			Bainsmith BILA
Ē	Bolkir Single Sto S. Jamed Single.			
Ē,	Darshen Singh Statimer Singh			Brap Con
7	Naib Singh Jos. Nabor Singh.		Darstvint	
ji ji	Suchela Sing)-76 S. Balisneloos ??		HA	HZA A
9	Jackar Styp & makle Singh		-	Notobin
16	august Singh 865 Jastum Si		•	Astim
11	Saturdas ElSingly			Forming
12	Karniel And Mass Lila Sing)			
13				
14				
15)			_	
16				
12				
Ţģ				
19				1 mile
Z'n	~ ^ 11			1/11 / 1
	TRICEPTIN	0 /	A	ब्रह्म : , जन राज्य स्वतंत्र (स्त्रे, इत्यित) १९३४ - (१७४ - इत्रेश, भार (बे. तिर्मधाणक १९३४ - (१७४ - इत्रेश, भार (बे. तिर्मधाणक

HARE HIM TOUS TO LET !!

B. 2527. B.

PLATE-A

(PHOTOGRAPHS OF PUBLIC CONSULTATION)

PUBLIC CONSULTATION PHOTOGRAPHS OF PROPOSED AJMER-BIKANER 765 KV D/C TRANSMISSION LINE

PUBLIC CONSULTATION PHOTOGRAPHS OF PROPOSED AJMER-BIKANER 765 KV D/C TRANSMISSION LINE

Village : Bambloo

Date: 15.07.2015



Village : Mundsar

Date: 15.07.2015



Date: 15.07.2015

Village : Sajanvasi



Village : Anvilyasar

Date: 15.07.2015



Village : Somna

Date: 15.07.2015



Village : Bhavala

Date: 16.07.2015



Date: 16.07.2015

Village : Paliyawas



Village : Alniyawas

Date: 16.07.2015



PUBLIC CONSULTATION PHOTOGRAPHS OF PROPOSED BIKANER-BIKANER 765 KV D/C TRANSMISSION LINE

PUBLIC CONSULTATION PHOTOGRAPHS OF PROPOSED BIKANER-BIKANER 765 KV D/C TRANSMISSION LINE

Village: Jamsar

Date: 14.07.2015





PUBLIC CONSULTATION PHOTOGRAPHS OF PROPOSED BIKANER-MOGA 765 KV D/C TRANSMISSION LINE

PUBLIC CONSULTATION PHOTOGRAPHS OF PROPOSED BIKANER-MOGA 765 KV D/C TRANSMISSION LINE

Village: Haripura

Date: 13.07.2015



Village: Malarkhera

Date: 13.07.2015



Village: Dablikala

Date: 13.07.2015



Village: Rampura Materia

Date: 13.07.2015



Village: Pallu

Date: 14.07.2015



Village: Sui

Date: 14.07.2015



Village: Nathwana

Date: 14.07.2015



Village: Khari

Date: 14.07.2015



Village: Rori Kapura

Date: 23.07.2015



Village: Mallan

Date: 23.07.2015



Village: Behbal Kalan

Date: 23.07.2015



Village: Sekha Kalan

Date: 24.07.2015



Village: Kotla Mehar Singh Wala

Date: 24.07.2015



Village: Bargari

Date: 24.07.2015

