### Resettlement Plan

Project Number: 48424-002

October 2015

# KAZ: CAREC Corridors 1 and 6 Connector Road (Aktobe–Makat) Improvement Project

Prepared by the Ministry of Investments and Development, Republic of Kazakhstan.

This resettlement plan is a document of the borrower. The views expressed herein do not necessarily represent those of ADB's Board of Directors, Management, or staff, and may be preliminary in nature. Your attention is directed to the "terms of use" section on ADB's website.

In preparing any country program or strategy, financing any project, or by making any designation of or reference to a particular territory or geographic area in this document, the Asian Development Bank does not intend to make any judgments as to the legal or other status or any territory or area. This is a revised version of the draft originally posted in November 2015 available on <a href="http://www.adb.org/projects/documents/kaz-carec-corridors-1-6-connector-road-aktobe-makat-improvement-oct-2015-rp">http://www.adb.org/projects/documents/kaz-carec-corridors-1-6-connector-road-aktobe-makat-improvement-oct-2015-rp</a>.

««АЗАКС FAH PECHVIS URKACЫ MIBEC TE ЦИБЛАГ ЖОНЬ ДАМУ МИНИСТЕ ПЕТИНЕ АВЗОМОВИЛЬ ЖОЛ ЦАРЫ КОМИТЕТИ» PECHYЫЛИКАЛЫҚ MEMJEKETTIE MEKEMECI



PECTYBATEL ARC CO.

LOCYTAPCT BETHER PROPER, HARDER

KOMBLET ALTOMOBEL HABIN ZOPOL

MILITAC LEGEBRA DE LEIBER BERNESIN

E PABBUTHO

PECTYBATIKU KASANC LAH

30. 10.2015.

Office versus up not more up to a second transfer to a second transfer decision of the second transfer to a second transfer transfer to a second transfer trans

Asian Development Bank

Regarding publication of RAP and IEE at the website

Herewith Committee for Roads of the Ministry for Investment and Development of the Republic of Kazakhstan sends the documents agreed with the Bank and approved by the Committee – "Land acquisition and resettlement Framework" and "Initial Environmental Examination" on project "Aktobe – Makat" for publication at ADB website.

Appendixes: RAP and IEE.

Deputy Chairman

A. Bekov

Ex.: A. Karymbaeva Tel.: 754641 ~ 23-23-05/2814 30. W. 2015.

#### Азиатский Банк Развития

Касательно размещения на санте ППЗП и ПЭО

Комитет автомобильных дорог Министерства по инвестициям и развитию Республики Казахстан направляет согласованные с Банком утвержденные Комитетом документы — «План выкупа земель и переселения» и «Предварительная оценка воздействия на окружающую среду» по проекту «Актобе-Макат» для размещения на сайте АБР.

Приложение: ППЗП и ПЭО.

Заместитель председатель

Д. Беков

Исп.: А. Карымбаева Тел.: 754641

Bely Fart

# Resettlement Planning Document

Land Acquisition and Resettlement Plan

Document Stage: Draft Project Number: 48424 Date: October 2015

# Republic of Kazakhstan CAREC Corridors 1 and 6 Connector Road (Aktobe-Makat) Improvement Project

Prepared by the Ministry of Investments and Development, Republic of Kazakhstan.

The draft Land Acquisition and Resettlement Plan is a document of the borrower. The views expressed herein do not necessarily represent those of ADB's Board of Directors, Management, or staff, and may be preliminary in nature.

#### **CONTENTS**

EXECUTIVE SUMMARY	7
CHAPTER 1. INTRODUCTION	13
1.1 Project Overview	13
1.2 LAŔ-Related Conditionalities	20
CHAPTER 2. IMPACT ASSESSMENT	21
2.1 Data Collection Methodology	21
2.2 Land Losses	21
2.3 Loss of Trees and Perennial Plants	
2.4 Structure Losses	
2.5 Business Losses	
2.6 Employment Loss	
2.6 Relocation Impact	23
2.7 Number of Affected Persons	
2.8 Vulnerable DPs	
2.9 Severely affected DPs	
2.10 Consultations, Perceived Impacts and Suggestions	
2.11 Temporary impacts	24
2.12 Access issues to be considered during final design stage	25
CHAPTER 3. SOCIO-ECONOMIC PROFILE	26
3.1 General Characteristics of Aktobe Oblast	26
3.2 General Characteristics of Atyrau Oblast	
3.3 Profile of the Displaced Population	27
CHAPTER 4. OBJECTIVES, POLICY FRAMEWORK AND ENTITLEMENTS	30
4.1 Kazakhstan Legal Framework and Practices	
4.2 ADB's Provisions on Involuntary Resettlement under the SPS (2009)	
and Actions to Address the Difference	,151ati011 2 <i>6</i>
4.4 Actions to Address the Gaps	
4.5 Policy Framework and Entitlements	
CHAPTER 5. CONSULTATIONS AND DISCLOSURE  5.1 Consultations	
5.2 Disclosure of information.	
C.2 Diodiodre of miletimatori	
CHAPTER 6. GRIEVANCE REDRESS MECHANISM  6.1 Levels and Procedure for Grievance Redress	46
6.2 Grievance Focal Points	
6.3 Disclosure of the Grievance Process	
0.0 Diodocare of the Orievance ( 100000	43
CHAPTER 7. COMPENSATION, RELOCATION, AND INCOME RESTORATION 7.1 Compensation for Leased Lands	<b>50</b>
7.2 Compensation for trees and plants	50

CHAPTER 8. INSTITUTIONAL FRAMEWORK	
8.1 Committee of Roads	51
8.2 JSC «NC KazAutoZhol»	51
8.3 Akimats	52
8.4 Project Management Consultant	52
8.5 Construction Supervision Consultant	53
8.6 Other Agencies and Institutions	53
8.7 ADB	53
CHAPTER 9. RESETTLEMENT BUDGET AND FINANCING	55
CHAPTER 10. IMPLEMENTATION SCHEDULE	56
10.1 General	56
10.2 LARP Preparation Phase	56
10.3 LARP Implementation Phase	56
CHAPTER 11. MONITORING AND EVALUATION	59
ANNEXES	
ANNEX A. LIST OF DISPLACED PERSONS AND AFFECTED LAND PLOTS / PROF	PERTY 60
ANNEX B. SOCIO-ECONOMIC SURVEY FORM	62
ANNEX C. CENSUS FORM	70
ANNEX D. INFORMATION BROCHURE	75
ANNEX E. LIST OF PARTICIPANTS OF PUBLIC CONSULTATIONS	84
ANNEX F. PHOTOGRAPHS MADE DURING PUBLIC CONSULTATIONS	100
ANNEX G. GRIEVANCE REGISTRATION FORM	104

#### **CURRENCY EQUIVALENTS**

(as of 27 July 2015)<sup>1</sup>

Currency Unit – Kazakhstan Tenge (KZT)

United States Dollar (USD, \$)

KZT 1.00 = USD 0.005346 USD 1.00 = KZT 187.05

#### **ACCRONYMS AND ABBREVIATIONS**

ADB - Asian Development Bank

CAREC - Central Asia Regional Economic Cooperation Program

CC - Construction Contractor
Col - Corridor of Impact
CoR - Committee on Roads

CSC - Construction Supervision Consultants

DMS - Detailed Measurement Survey

DP - Displaced Person
EA - Executing Agency
GDP - Gross Domestic Product

GoK - Government of Kazakhstan
GRM - Grievance Redress Mechanism

GRM Guideline - Guideline on Grievance Redress Mechanism on

Environment and Social Safeguards for Road Sector

**Projects** 

GRC - Grievance Redress Committee

Ha - hectare

IsDB - Islamic Development Bank

NPTsZem - Land State Scientific and Production Center

for Land Management

LAR - Land Acquisition and Resettlement
LARP - Land Acquisition and Resettlement Plan

km - kilometer

MID - Ministry of Investments and Development

NGO - Non-government Organization

NTP - Notice-to-Proceed

PFR - Periodic Financing Request PMC - Project Management Consultant

PPTA - Project Preparatory Technical Assistance

Project - CAREC Corridors 1 and 6 Connector Road (Aktobe-Makat)

Improvement Project
- Republic of Kazakhstan

RoK - Republic of Kazakhstan SPS - Safeguard Policy Statement

sq. km - Square kilometer

\_

<sup>1</sup> http://www.nationalbank.kz/?furl=cursFull&switch=eng

#### **DEFINITION OF TERMS**

Compensation – refers to any payment in cash or in kind of the replacement cost

of the acquired assets.

Corridor of Impact – it is the area that is impacted by the road civil works or by the

need to retain sites for use in road maintenance. In the context of involuntary land acquisition and resettlement, it is the area where the displaced persons will be identified who are eligible to receive compensation based on the cut-off date established under the

project.

Cut-off-date – means the date prior to which the occupation or use of the Project

area makes residents/users of the Project area eligible to be categorized as Displaced Persons (DPs). The cut-off date for the

Projects will be the date of issuance of decrees on land acquisition for state needs by Akimats of Temir and Baiganin rayons of Aktobe oblast, and Akimats of Kzylkoga and Makat

rayons of Atyrau oblast.

Displaced Persons – are individuals, households, collective owners or other legal

entities who are physically displaced (relocation, loss of residential land, or loss of shelter) and/or economically displaced (loss of land, assets, access to assets, income sources, or means of livelihood) as a result of (i) involuntary acquisition of land, or (ii) involuntary restrictions on land use or on access to legally designated parks and protected areas, regardless of their legal

rights to the affected lands.

Entitlement – is a range of measures comprising compensation in cash or in

kind, income restoration, transfer assistance, income substitution, and relocation which are due to DPs, depending on the nature of

their losses, to restore their economic and social base.

Grievance Procedures – is the process established under law, local regulations, or

administrative decisions to enable property owners and other DPs to redress issues related to acquisition, compensation, or other

aspects of resettlement.

Household – means all persons living together as a single social unit. They are

identified in a census being an instrument of their recognition and legitimacy to receive compensation, rehabilitation and assistance

under the Project.

Income Restoration – is the reestablishment of income sources and livelihoods of DPs

to their pre-project levels.

Indigenous Peoples – a distinct, vulnerable, social and cultural group possessing the

following characteristics in varying degrees: (i) self-identification as members of a distinct indigenous cultural group and recognition of this identity by others; (ii) collective attachment to geographically distinct habitats or ancestral territories in the project area and to the natural resources in these habitats and territories; (iii) customary cultural, economic, social, or political institutions that are separate from those of the dominant society

and culture; and (iv) a distinct language, often different from the

official language of Kazakhstan.

Land Acquisition and Resettlement Plan –

is the planning document that describes the activities to be done in addressing the direct social and economic impacts associated

with involuntary taking of land.

Relocation – is the physical shifting of DP from his/her pre-Project place of

residence and/or business.

Replacement Cost – the value determined to be fair compensation for land based on

its productive potential, the replacement cost of houses and structures (current fair market price of building materials and labor without depreciation or deductions for salvaged building material), and the market value of residential land, crops, trees, and other

commodities.

Resettlement – all measures taken to mitigate any and all adverse impacts of the

Project on DP's property and/or livelihood, including compensation, relocation (where relevant), and rehabilitation.

Severely Affected Persons –

are persons who will: (i) lose 10% or more of their productive assets, such as agriculture/aguaculture landholding, and/or (ii)

physically displaced from housing.

Vulnerable household – a household, which might suffer disproportionately or face the risk

of being further marginalized by the effects of resettlement such as a household living below the poverty line; large household with 4 or more children below 18 years; household with disabled members; female headed household; or elderly with no family

support.

#### **EXECUTIVE SUMMARY**

- 1. The Government of the Republic of Kazakhstan has approached the Asian Development Bank (ADB) for financing the reconstruction of the Aktobe Makat road section of the Aktobe-Atyrau-border of the Russian Federation (to Astrakhan). The proposed CAREC Corridors 1 and 6 Connector Road (Aktobe-Makat) Improvement Project (the Project) will enhance regional cooperation and inclusive economic growth in Kazakhstan, particularly in the Atyrau and Aktobe provinces. The project will (i) reconstruct approximately 299 km of road section between Aktobe-Makat and upgrade to category standard, and (ii) improve road safety and maintenance.
- 2. The Aktobe Makat road is a two-lane republican road constructed in the 1970s -1980s. It has a length of 459 km, largely category III/IV roads, and passes main districts in the oil and mineral-rich provinces of Aktobe and Atyrau whose population totals about 1.7 million. Pavement is currently in poor condition (with potholes, cracks, rutting, etc.). In some areas pavement is almost non-existent. Complete reconstruction of the road pavement with strengthening of the entire pavement structure will reduce travel time of vehicles on the road, fuel consumption and vehicle operation costs; also it will contribute to increase in transport connection and economic development in the region. The road will be reconstructed to Category II road according to the national standard of the Republic of Kazakhstan (RoK).
- 3. The proposed Project is limited to the reconstruction of km 160 km 468 and km 487 km 504 of Aktobe-Makat road, including: (i) km 160 km 330 in Aktobe Oblast; and (ii) km 330 km 468 and km 487 km 504 in Atyrau Oblast.
- 4. This draft Land Acquisition and Resettlement Plan (LARP) is prepared under the Project Preparatory Technical Assistance (PPTA) for CAREC Corridors 1 and 6 Connector Road (Aktobe-Makat) Improvement Project. The displaced persons (DPs) and affected assets were identified based on preliminary information made available by design consultants «Gazdorproject» LLP, «Kustanaidorproject» LLP and Industrial Company «Arnay» LLP. The final design is expected to be available in autumn of 2015 and the final impacts will be precisely defined based on that. Initial assessment was made by the PPTA resettlement / social development consultants in July
- August 2015. Based on the final design and identified impacts, and Land Use Plan will be developed by the Land State Scientific and Production Center for Land Management (NPTsZem) for Aktobe and Atyrau oblasts in close collaboration with CoR, and the Akimats of Temir and Baiganin rayons of Aktobe oblast, and Akimats of Kzylkoga and Makat rayons of Atyrau oblast will issue decrees on land acquisition for state needs.<sup>2</sup>
- 5. Based on available data, in July 2015, a work team comprising of representatives of the PPTA resettlement / social development consultants, CoR, Akimats, JSC «NC KazAutoZhol», design consultants carried out preliminary survey of the affected plots and consulted lessees of these plots to collect the data required for development of this draft LARP.
- 6. This Draft LARP includes: (i) preliminary information on number and valuation of affected assets (leased land plots and perennial plants) and affected legal entities; (ii) information on respective legal framework, compensation calculation principles; (iii) summary of consultations carried out; (iv) grievance redress mechanism, and (v) LARP implementation budget and tentative timeline.
- 7. Overall, the Project will affect 17 state owned land plots. Out of 17 plots 11 are leased by 11 legal entities, including 10 peasant farms and 1 limited liability company, while the remaining 6 plots are used by state organizations. For the census and survey purposes, efforts were made by

\_

The DP list used for this draft LARP is considered preliminary. Only after the issuance of a decrees on land acquisition for state needs by the respective Akimats and submission of formal notifications to the DPs, the DP list will be considered final. The final list of DPs referred to in the decrees will be used as basis for the preparation of a final LARP. The final LARP will be based on a formal socio-economic survey and census of DPs, official and detailed valuation of affected assets and businesses by licensed valuators and follow-up consultations with DPs.

PPTA resettlement / social development consultants jointly with Akimats to identify and contact the heads of the affected legal entities. In total, the ten heads of 10 peasant farms were contacted to collect information necessary for draft LARP and to provide information on ADB LAR approaches. In the meantime, despite all efforts applied by Akimat and PPTA resettlement / social development consultants, the head of the limited liability company leasing one of the land plots was not contacted. Draft LARP will be updated and finalized at the detailed design stage to reflect final design solutions. A final LARP will be prepared following the adoption by the decrees on land acquisition for state needs by Akimats of Aktobe and Atyrau, expected in September – November 2015.

8. Due to the linear design and limited number of agricultural plots, the impacts are not expected to be significant. All of the affected 17 land plots (557.09 ha) are owned by the State. Out of 17 land plots, 11 plots (152.04 ha) are leased by legal entities, including 13.80 ha provided for short-term lease (up to 5 years) and 138.24 ha provided for long-term lease (up to 49 years). Only leased plots are considered as impacted lands for this draft LARP. In addition there is agropyron perennial plant naturally growing on these leased land plots. All of the 11 leased plots will be partially affected and do not have structures on the part of the land to be taken for the project purposes (the area of the land to be taken varies from 0.04% to 1.65% of the overall area of the respective plot). No structures will be affected due to the Project. No businesses or employees will be affected by the Project. There are no informal dwellers observed. None of the households were identified in the socio-economic survey as vulnerable (households with income below subsistence minimum, households having a disabled member, households with four or more children below 18 years old, female headed households, or elderly with no family support). No DPs will be severely affected due to the project. The estimated number of DPs is 11. A summary of the LAR impacts is given in Table E-1 below.

Table E-1. Summary Land Acquisition and Resettlement Impacts
--

No.	Description	Number/Amount	
1	Total number of land parcels to be acquired - privately owned lands	- 14	
	- leased lands (from State)	11	
2	Total area of permanently affected leased land (in ha) - short-term lease (from State)	152.04 13.80	
	- long-term lease (from State)	138.24	
3	Total number of affected legal entities	11	
4	Total estimated number of DPs	11	

- 9. For the draft LARP, a socio-economic survey covering 91% of the DPs was conducted to obtain social, demographic and economic information. Results from the survey show that half of the households (50 %) have 4-6 members. Households with less than 3 members constitute 30% of surveyed group, while households with 7-9 members comprise 20%. None of the households is headed by a woman. The average household size is 5.0 persons. In terms of ethnic composition, all of the affected households (100%) are Kazakhs.
- 10. Heads of the surveyed households have a mean age of 50.1. Most are between 30 49 years old (70%). However, some of the household heads (30%) are already 60 years old and above. In terms of marital status, 90% of heads of the household are married. However, there is 1 single head of the household. With respect to education level, half of the household heads (50%) have completed higher education. A considerable proportion (30%) was able to obtain secondary education. In the meantime, 20% of interviewed household heads have specialized secondary education.
- 11. All of the households covered by the socio-economic survey rely on salary and pensions as their primary income source, thus all of then depend on more than one source of income. None of the surveyed households was deriving its income from the affected leased land plots.

None on them relies on trading and service or social assistance. Most households (90%) have more than 1 income-earning member. Among the interviewed households, only one has one income-earning member (single head of the household). Average monthly income per household member is around KZT 29,400.00. Half of the households (50%) have houses made of saman (mixture of clay and hay). The rest have houses are made of limestone (30%), bricks (10%), and wood (10%). During information socio-economic survey and census no squatters / informal dwellers were found.

- 12. Public consultations regarding the proposed Project were carried out during preliminary design preparation in July 2015. Public consultations were conducted in Aktobe and Atyrau Oblasts to provide key information on proposed Project with a special focus on LAR impacts and issues. Three public consultations were carried out in July 2015, including consultation in Shubarkudyk and Karaulkeldy communities (Aktobe oblast) carried out on July 21, 2015 and consultation in Sagiz community (Atyrau oblast) that took place on July 22, 2015. Overall, more than 130 participants attended three public consultations, including representatives from state entities, owners of lands/property and businesses located nearby the project road, and civil society. The information brochure summarizing the LAR approaches was developed and distributed during the public consultations.
- 13. A grievance mechanism is available to allow DPs to appeal any disagreeable decision, practice or activity arising from land or other assets compensation. Efforts will be made to resolve/clarify issues at the level of the regional and central Grievance Redress Committees. If the case remains unsolved after being considered at above-mentioned levels, a complaint can be lodged to the court.
- 14. Compensation and entitlements for this Project aims to assure that the DPs maintain or improve their standard of living after the project. The table E-2 below provides a summary of the compensation entitlements for various categories of DPs and degrees of impacts related to the Project.

Table E-2. Entitlement and compensation matrix

Asset Specifications		DPs	Compensation Entitlements
Permanent Los	S		
Agricultural land	Cropped / cultivated land or pastureland	Owners	<ul> <li>Land for land compensation with plots of equal value to the plots lost; or</li> <li>Cash compensation for affected land plot at full replacement value without deduction for taxes, transaction, registration or transfer costs and other applicable payments.</li> </ul>
		Renters long-term/ short term	<ul> <li>Land for land compensation with plots of equal productivity to the plots lost.</li> <li>If the land is not available, consider providing compensation reflecting terms of lease and impact;</li> </ul>
		Squatters (if any)	<ul> <li>Leased plot on State land, with no charges for taxes, transaction, registration costs;</li> </ul>
	Severe impact: 10% or more of their productive assets (income generating)	Owners, leaseholders of cropped/ cultivated land	<ul> <li>Additional cash compensation equivalent to one-year gross harvest.</li> <li>Additional cash compensation to cover livelihood expended for one month due to relocation.</li> </ul>

Asset	et Specifications DPs		Compensation Entitlements				
Residential and commercial land		Owners  Renters long-term/ short term	<ul> <li>Land for land compensation with plots of equal value to the plots lost; or</li> <li>Cash compensation for affected land plot at full replacement value without deduction for taxes, transaction, registration or transfer costs and other applicable payments.</li> <li>Land for land compensation with a plot comparable in value to the lost plot.</li> <li>If the land is not available, consider</li> </ul>				
		Squatters (if any)	providing compensation at replacement cost reflecting terms of lease and impact;  A land plot to be provided from the State Land Fund for lease (with no charge for taxes, transaction, registration and land legalization)				
Structures	Residential houses and commercial buildings	Owners of permanent structures, including squatters	House for house swap (at the owner option): if replacement is of lower value, cash compensation for the difference; or Cash compensation at the current market value for affected structures and other real assets at existing prices at the moment of acquisition with no deduction for depreciation or transaction costs. Compensation will include the value of affected connections to water supply and other public utilities.  If immediate accommodation/storage is unavailable, housing/storage rental allowance covering rent for at least 1 month or more if rental requirement period is longer.				
	Temporary structures (kiosks, stalls)	Owners of temporary/ movable structures	Approved site to relocate structure with the relevant permissions and access to the road, if required.				
	Rented structures	Renters with valid rental contract	<ul> <li>Rental allowance in accordance with the conditions of the rent agreement but not less than cost of rent for 3 months. Refund of the unused portion of the rent or lease fees paid in advance.</li> </ul>				
Crops	Crops affected	All DPs including squatters	<ul> <li>Crop compensation in cash at full market rate for 1 year gross harvest.</li> </ul>				
Trees	Trees affected	All DPs including squatters	Cash compensation reflecting income replacement. Fruit trees value is based on age category and calculated as gross market value of one-year income times the number of years to grow a tree to similar productivity, plus purchase cost of seedlings and starting materials. For wood/timber trees, compensation will be based on the cost of dry wood volume.				
Business and employment	Temporary or permanent business/	Business owners (including	<ul> <li>If permanent business loss, cash compensation equal to one year net income (lost profit).</li> </ul>				

Asset Specifications DPs		DPs	Compensation Entitlements			
	employment loss	those with no formal rights on the land) and their affected workers	<ul> <li>If temporary business loss, cash compensation for the period of income loss.</li> <li>If permanent employment loss, 3 months average registered wages (if not registered, based on the official minimum wage in RoK).</li> <li>If temporary employment loss, average registered wage during disruption (if not registered, based on the official minimum wage in RoK).</li> <li>Note: Affected workers will be paid through their employers as per the Labor Code)</li> </ul>			
Relocation	Transport and transitional livelihood costs	All persons affected by relocation	<ul> <li>Transportation allowance sufficient to cover transport expenses;</li> <li>Relocation allowance equivalent to monthly rental cost for similar land plots/structures multiplied by the number of months needed to rebuild and relocate to new site.</li> <li>Transition allowance to cover their households needs during transition period.</li> </ul>			
Community			Rehabilitation or replacement of affected			
assets Vulnerable population groups		HH below the poverty line; large families having 4 or more children below 18 years; HH with disabled members; female headed household; or elderly with no family support	structures to pre-project function.  Assistance equivalent to minimum living wage for 3 months; Enrolment in government social assistance program if not yet enrolled; Priority in local employment for able members of vulnerable household.			
Temporary Loss			Contractor nave each compensation at			
Land for construction sites, camps or temporary service roads, etc.	Negotiated between owner and contractor	Owners (private or public	<ul> <li>Contractor pays cash compensation at existing local rental rates for duration of temporary use plus income/crop/structure loss due to temporary land use, if any as provided for in the entitlements for crops, business and structure losses.</li> <li>Land restored to original status at the end of rental.</li> <li>Contractor pays for making land management and legal documents.</li> </ul>			
		Renters long-term/ short term	<ul> <li>Contractor pays cash compensation at local state rental rates for duration of temporary use plus income/crop/structure loss due to temporary land use, if any as provided for in the entitlements for crops, business and structure losses.</li> <li>Land restored to original status at the end of rental.</li> <li>Contractor pays for making land management and legal documents.</li> </ul>			

Asset	Specifications	DPs	Compensation Entitlements		
		<ul> <li>Environmental safeguard measures.</li> </ul>			

- 15. The CoR, Akimats of Temir and Baiganin rayons of Aktobe oblast and Akimats of Kzylkoga and Makat rayons of Atyrau oblast will support finalization of this draft LARP and after the approval/disclosure of the final LARP will fully implement it with support from Project Management Consultant.
- 16. According to the preliminary estimates, a budget of approximately KZT 2,016,798.03 (USD 10,782.13) will be required for LARP implementation activities. This includes the cost for compensation of losses, transaction costs such as re-registration of remaining portions of land plots, registration of new land plots, expenses required for notary services, bank account opening and closing fees, bank operational fees and charges, other administrative expenses.
- 17. Civil works for the Project will commence after the full implementation of the compensation program described in this LARP including full delivery of compensation to the DPs, and preparation of monitoring reports, and review by ADB. If construction is to be implemented section by section, based on the construction schedule, monitoring reports will be submitted to ADB confirming LARP implementation for the relevant section.

#### **CHAPTER 1. INTRODUCTION**

#### 1.1 Project Overview

- The Government of the Republic of Kazakhstan (GoK) has approached the Asian 1. Development Bank (ADB) for financing the reconstruction of the Aktobe – Makat road section of the Aktobe-Atvrau-border of the Russian Federation (to Astrakhan). The proposed Central Asia Regional Economic Cooperation Program (CAREC) Corridors 1 and 6 Connector Road (Aktobe-Makat) Improvement Project (the Project) will reconstruct about 300 kilometer (km) of Aktobe Makat road section, a key part of the Western Kazakhstan Transport Corridor. This will enhance regional in particular western Kazakhstan road connectivity and mobility, improve quality and efficiency of road transport service, and promote inclusive economic growth in the western part of the country.
- The Project fully complies with ADB's Strategy 2020<sup>3</sup> and is consistent with the National 2. Development Strategy "Kazakhstan 2030" that declares infrastructure and especially transport among the long-term priority goals and strategies, as well as with the Transport Strategy of the Republic of Kazakhstan<sup>5</sup> (RoK) stipulating for progressive development of transport and communication sectors. In particular, sixth long-term priority "Infrastructure, particularly transport and communication" (in total there are seven long-term priorities) declares importance of development of roads to ensure international transit flow and creation of high-speed sections. The project also complies with the State Program for Development and Integration of Transport Infrastructure 2020<sup>6</sup> that aims to form a modern transport system in Kazakhstan. The Project also directly responds to ADB's partnership priorities for Kazakhstan highlighting ADB focus on transport sector 7,8. The project is consistent with the ADB Country Partnership Strategy for Kazakhstan, 2012-2016 and fits with ADB's Midterm Review of Strategy 2020. It supports the CAREC Transport and Trade Facilitation Strategy 2020 and is included in the Country Operations Business Plan for Kazakhstan, 2015-2017.
- The Aktobe Makat road is a two-lane republican road constructed in the 1970s 1980s. It has a length of 459 km, largely category III/IV roads, and passes main districts in the oil and mineral-rich provinces of Aktobe and Atyrau whose population totals about 1.7 million (about 10% of RoK population). As a result of inadequate maintenance and lack of rehabilitation and/or reconstruction work over the years, road pavement lost its structure and bridges and culverts can barely withstand the fast rising traffic that serves the oil production and refinery factories in the region.
- Pavement is currently in poor condition (with potholes, cracks, rutting, etc.), In some 4. areas pavement is almost totally non-existent. The road has been operated for more than 30 years. This section was originally designed for axial loads up to 8 tons and in some places up to 6 tons; however, in fact vehicles moving on this road carry cargo capacity of 13 tons or more on a single axis.
- Despite poor road condition, some sections are carrying daily traffic of up to 7,000 vehicles, which poses serious traffic safety concerns. As the main transport artery of the region

ADB & Kazakhstan, Fact Sheet, Asian Development Bank, 2014, 4p.

13

Strategy 2020, The Long-Term Strategic Framework of the Asian Development Bank 2008-2020, April 2008

National Development Strategy "Kazakhstan 2030", recent version highlighted by President of the Republic of Kazakhstan in his address to the Nation made on 21 December 2014.

Transport Strategy of the Republic of Kazakhstan 2020, approved by Government Decree dated 31 January 2005

State Program for Development and Integration of Transport Infrastructure to 2020, adopted by the Government on 13 January 2014 Annual Report 2014, Asian Development Bank, 2014, 52p.

and connecting to rest of the country, the poor road condition has likewise caused negative social effects as the rural population feel somewhat disconnected and abandoned by the cities and district centers. Road connectivity has become a key development issue particularly for the western part of the country. The reconstruction of Aktobe Makat road will be part of an overall network upgrade program that will also enhance existing links between Astana and the Caspian Sea port town of Aktau. Taking into account the standards and costs, the 459 km section will be mainly a two lane corridor (upgraded to category II), with consideration for expansion to 4 lanes (upgraded to category I) through some critical urban locations. Besides benefits accrued to regional trade and transit traffic, improvements to this road will also improve access to markets and social services for local communities and stimulate development of non-oil sector industries that in return create more job opportunities and improve the region's living standards. The road sector in Kazakhstan has made impressive strides in institutional and capacity development with assistance from development partners.

- **6.** Complete reconstruction of the road pavement with strengthening the entire pavement structure will reduce travel time of vehicles on the road, fuel consumption and vehicle operation costs; also it will contribute to increase in transport connection and economic development in the region.
- 7. The overall project is a road rehabilitation project involving 457 km of national highway A-27 between Aktobe and Makat rehabilitated in six sub-sections, three of which will be funded by the ADB under this specific Project (about 299 km in total). The road section proposed to be reconstructed with ADB funding will be confined within the right-of-way with the exception of two proposed changes in alignment at Shubarkudyk and Karaulkeldy (totalling around 14km). The six sub-sections are funded by the ADB, the GoK and the Islamic Development Bank (IsDB) as follows:

Sub-Section 1 (Aktobe oblast, km 11 – km 160) - funded by the IsDB;
Sub-Section 2 (Aktobe oblast, km 160 - km 220) - funded by the ADB;
Sub-Section 3 (Aktobe oblast, km 220 - km 236) - funded by the GoK;
Sub-Section 4 (Aktobe oblast, km 236 - km 330) - funded by the ADB;
Sub-Section 5 (Atyrau oblast, km 330 - km 458) - funded by the ADB;
Sub-Section 6 (Atyrau oblast, km 458 – km 468) - funded by the GoK.

- **8.** Further on, a new section km 487 km 504 located in Atyrau oblast was added to the project and will be reconstructed with the funding provided by the ADB.
- **9.** The proposed ADB project is limited to the reconstruction of km 160 km 458 of Aktobe-Makat road, including:

```
    □ km 160 – km 330 in Aktobe Oblast;
    □ km 330 – km 458 in Atyrau Oblast;
    as well as km 487 – km 504 section in Atyrau Oblast.
```

- **10.** The draft LARP herewith focuses only on the sub-sections funded by the ADB.
- **11.** The road will be reconstructed to Category II road according to the national standards of the Republic of Kazakhstan.
- **12.** The location of the proposed project road section Aktobe Makat is demonstrated on the Figure 1 below.
- 13. Two potential changes in the existing alignment have been proposed as part of the project design. The first relates to a bypass at km 172 km 180 located north of the community of Shubarkudyk in Temir rayon of Aktobe oblast (see bypass 1 on Figure 2-1), the second to a bypass at km 236.5 km 248 located close to the village of Karaulkeldy of Baiganin rayon of Aktobe oblast to accommodate an elevated crossing of the existing railway line (see bypass 2 on Figure 2-1). Location of the road section at km 487 km 504 is presented in figure 2-3. While

deciding on bypass location the design consultant («Gazdorproject» LLP) positioned the road on state owned lands, as well as considered perspective development plans of the communities. It should be noted that rehabilitation of the existing pavement within the communities will also be undertaken, but this will involve only replacement of the asphalt surface.

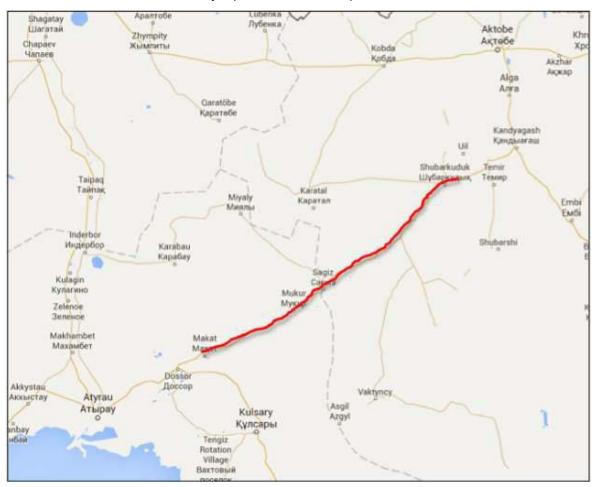
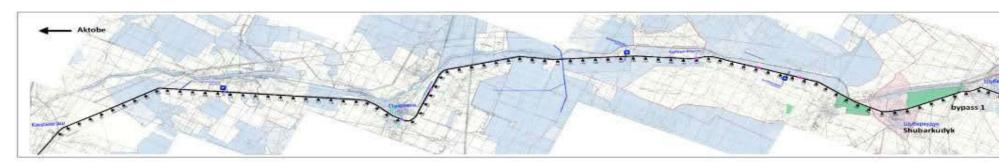



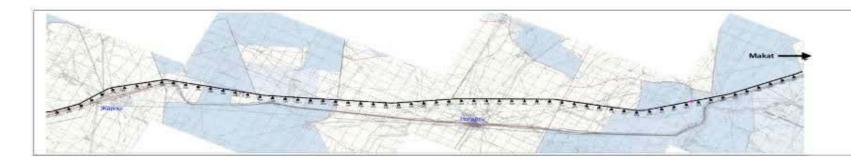
Figure 1: Location of project road section Aktobe – Makat

- 14. The proponent for this Project is the Republic of Kazakhstan (RoK) acting through Committee on Roads (CoR) of the Ministry of Investments and Development (MID). Specific information on road reconstruction works proposed under this Project will be defined based on the final design and will be subject to the decision of the CoR of the MID. The regional representative of the CoR will be responsible for day-to-day management of the Project, including supervision of the detailed design, coordination of implementation of civil works, etc.
- 15. The Project aims at providing an efficient and safe road transportation system for the movement of passengers, goods and services in an environmentally sustainable manner. Overall, the Project will improve transport infrastructure of the Aktobe and Atyrau oblasts, provide improved corridor for the national and international movement of passengers and freight. It will facilitate regional trade, support poverty reduction while accelerating growth and development in the country as a whole, establish fast transportation link, and accelerate social and economic development while raising the living standard of local inhabitants. The road reconstruction will promote traffic safety. It will also contribute to reduction of overall emissions by eliminating/reducing the deceleration-acceleration cycles due to smooth road surface. In addition, operation of improved section will contribute to reduction of commercial risks during goods delivery, decrease in transport costs and passengers travel time. It should be also noted, that the Project will create temporary employment opportunities during construction works.

Figure 2-1: Road section in Aktobe oblast (km 160 – km 330)







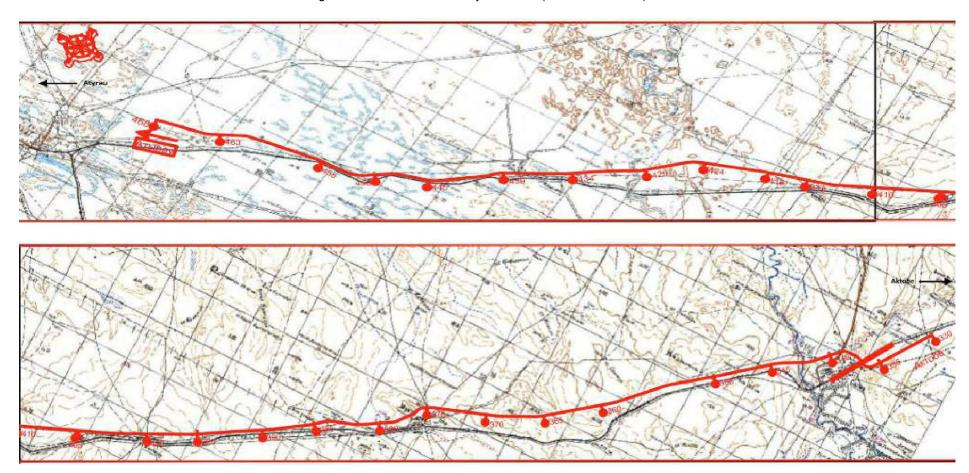


Figure 2-2: Road section in Atyrau oblast (km 330 – km 458)

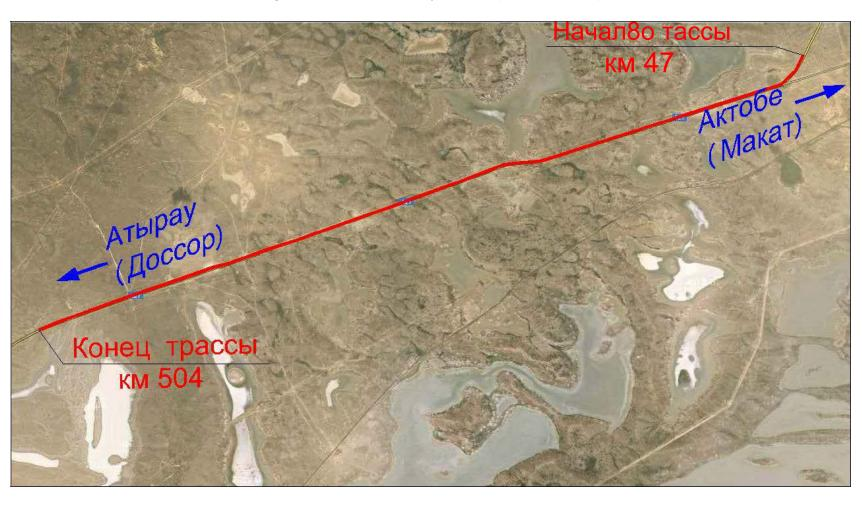
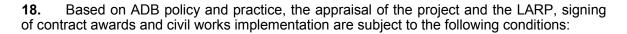


Figure 2-3: Road section in Atyrau oblast (km 487 – km 504)

- 16. This draft Land Acquisition and Resettlement Plan (LARP) has been developed in order to assess the land acquisition and resettlement (LAR) impacts associated to reconstruction of the section Aktobe Makat included in the CAREC Corridors 1 and 6 Connector Road (Aktobe-Makat) Improvement Project, and was prepared for ADB. This draft LARP was prepared in July September 2015 based on the relevant laws on LAR in the RoK and the provisions of the 2009 Safeguard Policy Statement (SPS) of ADB.
- 17. The displaced persons (DPs) for this Project were identified based on the initial preliminary design stage data provided by design consultants «Gazdorproject» LLP, «Kustanaidorproject» LLP and Industrial Company «Arnay» LLP in July September 2015. Census and socio-economic survey covering 91% of DPs was carried out by the PPTA resettlement / social development consultant team, while preliminary valuation was implemented by a licensed valuation company supported by the CoR.

#### 1.2 LAR-Related Conditionalities



Contract	awards	signing	and	LARP	implementation:	approval	of	the
final/imple	mentation-	ready LAR	P by A	DB and t	the Government;			

Provision of no-objection to initiation of civil works: (i) full implementation of the
compensation program described in the LARP including the full delivery of
compensation to the DPs, and (ii) satisfactory review by ADB and the Government of
the LARP completion report.

#### **CHAPTER 2. IMPACT ASSESSMENT**

#### 2.1 Data Collection Methodology

- 19. DPs and affected assets were identified based on preliminary information made available by design consultants «Gazdorproject» LLP and «Kustanaidorproject» LLP. The final design is expected to be available in autumn of 2015, and the final impacts will be precisely defined based on that. Initial assessment was made by the PPTA resettlement / social development consultants in July-August 2015. Based on the final design and identified impacts, and Land Use Plan will be developed by the Land State Scientific and Production Center for Land Management (NPTsZem) for Aktobe and Atyrau oblasts in close collaboration with CoR, and the Akimats of Temir and Baiganin rayons of Aktobe oblast, and Akimats of Kzylkoga and Makat rayons of Atyrau oblast will issue decrees on land acquisition for state needs.
- **20.** In July 2015, a work team comprising of representatives of the PPTA resettlement / social development consultants, CoR, Akimats, JSC «NC KazAutoZhol», design consultants carried out preliminary survey of the affected plots and consulted lessees of these plots to collect the data required for development of this draft LARP.
- 21. The questionnaires for census and socio-economic survey developed by PPTA resettlement / social development was used (Annexes B and C). The PPTA resettlement / social development consultants completed the questionnaires and assessed completeness of the census and socio-economic forms and identified major impacts. A complete assessment of impact will be done through the official valuation of assets / detailed measurement survey and census following the issuance of the decrees on land acquisition for state needs by Akimats of Temir and Baiganin rayons of Aktobe oblast, and Akimats of Kzylkoga and Makat rayons of Atyrau oblast, which will be reflected in the final LARP. For this project, the date of the decrees on land acquisition for state needs will be considered as the cut-off date for entitlements. After the cut-off date the persons who have neither formal legal rights nor recognized or recognizable claim to the affected land will no longer be eligible for resettlement assistance.
- 22. Overall, the Project will affect 17 state owned land plots. Out of 17 plots 11 are leased by 11 legal entities, including 10 peasant farms and 1 limited liability company. For the census and survey purposes, efforts were made by PPTA resettlement / social development consultants jointly with Akimats to identify and contact the heads of the affected legal entities. In total, the heads of 10 peasant farms were contacted to collect information necessary for draft LARP and to provide information on ADB LAR approaches. In the meantime, despite all efforts applied by Akimat and PPTA resettlement / social development consultants, the head of the limited liability company leasing one of the land plots was not contacted. That particular DP avoids any contact with local authorities or other entities, since the company he owns is currently in the process of being recognized as bankrupt <sup>10</sup>.

#### 2.2 Land Losses

23. Impacts identified based on preliminary design stage revealed that there are no privately owned land plots to be impacted due to the Project and only State lands will be acquired for permanent use. In total, there are 17 land plots located in the corridor of impact (CoI) of the Project covering an estimated area of 152.04 ha. All the land plots are owned by State, out of which 11 land plots are leased by 11 legal entities. Only these 11 leased plots are considered as

Reference was provided by deputy Akim of Baiganin rayon of Aktobe oblast to the director of Aktobe regional branch of JSC «NC KazAutoZhol» (No 04-1824 dated 21 July 2015).

The DP list used for this draft LARP is considered preliminary. Only after the issuance of a decrees on land acquisition for state needs by the respective Akimats and submission of formal notifications to the DPs, the DP list will be considered final. The final list of DPs referred to in the decree will be used as basis for the preparation of a final LARP. The final LARP will be based on a formal socio-economic survey and census of DPs, official and detailed valuation of affected assets and businesses by licensed valuators and follow-up consultations with DPs.

impacted lands for this draft LARP. All of leased land plots are used for agricultural purposes (natural pastures). None of land plots is used for residential or commercial purposes. None of land plots will be acquired fully, as they are only partially affected and none of them has structures on the part of plot affected by the Project. Most of the affected lands (10 plots) with total area of 138.24 ha or 90.9% are leased from the State on a long-term basis (5-49 years) and only one land plot with an area of 13.80 ha or 9.1% is leased from the State on a short-term basis (up to 5 years). See table 1.

Table 1. Number of plots and area of permanently affected leased agricultural lands by tenure status

Land Type	Number of plots by tenure status			Total number	Area of land (in ha) by tenure status			Total area,
	Privately owned	Short- term Lease	Long- term Lease	of plots	Privately owned	Short- term Lease	Long- term Lease	in ha
Agricultural land	0	1	10	11	0	13.80	138.24	152.04
Total	0	1	10	11	0	13.80	138.24	152.04

#### 2.3 Loss of Trees and Perennial Plants

**24.** Taking into account that the road is passing through semi-desert and steppe areas the vegetation is very scarce. It is estimated that 11 legal entities will lose wild agropyron (perennial plant) naturally growing on the pasturelands leased by them. The final estimate of loss of perennial plants will be determined during the official census, updating of inventory of losses and valuation, and will be reflected in the final LARP. See table 2.

Table 2. Trees and perennial plants grown on affected land plots leased by legal entities

Type of trees and perennial plants	Area (ha)	Number of affected LEs
Wild Agropyron	152.04	11 LE
Total	152.04	11 LE

#### 2.4 Structure Losses

**25.** There are no structures located on the parts of the land plots to be taken for the project purposes. None of the 11 affected legal entities will permanently lose their structures and will be displaced.

#### 2.5 Business Losses

**26.** None of the legal entities will be permanently or temporarily affected due to the Project activities. None of affected legal entities will lose income from business activities.

#### 2.6 Employment Loss

**27.** No workers are employed specifically at affected part of the land plot, thus no person will consequently be affected by the acquisition of land used by the legal entities. As a result of the project implementation no one is losing jobs.

#### 2.6 Relocation Impact

**28.** None of the affected legal entities will permanently lose their structures and will be displaced.

#### 2.7 Number of Affected Persons

**29.** 11 displaced legal entities (10 peasant farms and 1 limited liability company) will likely experience various losses / impacts from the implementation of the Project. All of these legal entities will lose access to part of their leased agricultural lands used as the natural pastures. All the 11 leased plots will be partially affected and do not have structures on the part of the land to be taken for the project purposes (the area of the land to be taken varies from 0.04% to 1.65% of the overall area of each plot). No businesses will be permanently affected. There are no informal dwellers affected. The estimated number of DPs is 11. See table 3.

Table 3. Details of affected DPs by category

DP Category	Number of affect legal e	Estimated number of	
	(impact type)	Absolute (without double counting)	DPs
A. Land loss			
A1. Agricultural land (permanent loss) - owned/leased by households - owned/leased by legal entities	- 11	- 11	- 11
A2. Residential land (permanent loss)	-	-	-
A3. Commercial land (permanent loss)	-	-	-
Sub-total (A)	11	11	11
B. Loss of perennial plants			
- owners/leaseholders (households) - owners/leaseholders (legal entities)	- 11	-	
Sub-total (B)	11	-	-
C. Business/Income Losses			
C1. Temporary business losses - owners (household) - owner (legal entity)	- -	-	
C2. Wage workers/Employees from affected businesses	-	-	-
Sub-Total (C)	-	-	-
D. Permanent structure losses	-	-	-
Sub-total (D)	-	-	-
E. Total (A+B+C+D)		11	11

#### 2.8 Vulnerable DPs

**30.** In Kazakhstan, the law on State Targeted Social Assistance (N246 II dated 17 July 2001, last amendment 19 May 2015) considers families with an average per capita income below the poverty line (defined as 40% of the subsistence minimum) are considered vulnerable and are

entitled to the targeted social assistance. As of July 2015, the official minimum salary in Kazakhstan is 21,364.00 KZT per capita<sup>11</sup>. The poverty line therefore is 8,545.60 KZT per capita<sup>12</sup>. In addition, large families with 4 or more children below 18 years old, and households with a disabled member are also considered vulnerable and are entitled to the allowance from state. Akimats is mandated to identify poor and vulnerable households in their territories.

**31.** Efforts were made during the socio-economic survey to identify poor and vulnerable households. None of the DPs was identified as vulnerable during the socio-economic survey. These include households with income below subsistence minimum, households having a disabled member, households with four or more children below 18 years old, female headed households, or elderly with no family support. An update of assessment of the vulnerability status of all displaced households will be made during the preparation of the final LARP.

#### 2.9 Severely affected DPs

**32.** Based on data available at draft LARP stage, none of the DPs will lose their entire income generating asset. Size of the affected part of the land plots varies between 0.04 - 1.65% of the entire land plot area. Information on severely impacted DPs will be verified and updated during preparation of the final LARP.

#### 2.10 Consultations, Perceived Impacts and Suggestions

**33.** During socio-economic survey and census activities, surveyed households were provided with information regarding proposed project, peculiarities of land acquisition and resettlement, as well as were handed with information brochure. There will be ongoing consultation during finalization of the LARP. All of the respondents (100%) were aware of the road section reconstruction project. All of the respondents (100%) emphasized that after the road reconstruction they will have reliable, safe and speedy road. The majority of respondents (60 %) thought that after the road reconstruction, they will have improved access to healthcare infrastructure as well as entertainment places. Some of the respondents believe that after the completion of the project they will have improved market and shops (40%). The vast majority of respondents (90%) mentioned that they do not move their cattle / animals across or along the project road. Even considering the fact that land plots rented by peasant farms will be taken for the road reconstruction all of the respondents (heads of affected peasant farms) reported that they think that the Project will have positive impact on their households and farms. When asked for suggestions, 7 respondents emphasized provision of more cattle crossings in final design, and another 3 respondents noted importance of increase of number of roadside businesses and better access to roadside services, including vehicle service stations.

#### 2.11 Temporary impacts

**34.** No requirement for temporary land acquisition was identified during the preliminary design stage. In case land will be needed temporarily during construction, priority will be made in using State-owned lands. However, this will be known only during detailed design stage. In case privately-owned or leased land will be needed temporarily during construction by the contractors, the lease arrangements will be documented in the monthly progress reports and in the internal monitoring reports.

According to Law "On Republican Budget for 2015-2017", the monthly minimum salary for 2015 is 21,364.00 KZT.

Poverty line is defined as a 40% of subsistence minimum, which for July 2015 was established at a level of 21.364.00 KZT.

#### 2.12 Access issues to be considered during final design stage

**35.** There are no structures and businesses located in the CoI of the Project. However, there are several structures and businesses located outside of the CoI but are connected to the project road. Access to these structures / businesses should be ensured through integrating appropriate solutions into the final design, in order to provide and maintain access to them both during implementation of construction works and afterwards during operation of the road. List of these structures / businesses located along the existing road is provided below for both Aktobe and Atyrau oblasts:

☐ Aktobe oblast (design consultant «Gazdorproject» LLP):

- o km 240 tea house «Bolashak», located right after the railway crossing in Karaulkeldy community on the left side of the road (direction to Atyrau);
- km 244 tea house «Akbota», located in Karaulkeldy community on the right side of the road (direction to Atyrau);
- km 246 hotel and cafe «Gibrat», located in Karaulkeldy community on the right side of the road (direction to Atyrau). After the road reconstruction, this business will be accessed through currently existing road, as in the section bypass will be arranged;
- km 248 hotel and cafe «Atyrau», located after the bypass section of Karaulkeldy community on the left side of the road (direction to Atyrau);
- km 248 hotel and cafe «Abylhair», located after the bypass section of Karaulkeldy community on the left side of the road (direction to Atyrau);
- km 274 tea house, two storey building located before approaching Zherly community, on the right side of the road (direction to Atyrau);
- km 274 tea house «Dam» (made of railway tank car, located nearby Zherly community on the left side of the road (direction to Atyrau).

Atyrau oblast (design consultant «Kustanaidorproject» LLP)

- km 337 two-storey structure under construction, located on the left side of the road (direction to Atyrau);
- km 337 structure under construction with fence, located on the right side of the road (direction to Atyrau);
- km 339 petrol station «KazMunaiGaz», located on the right side of the road (direction to Atyrau);
- km 341 abandoned petrol station, located on the right side of the road (direction to Atyrau);
- o km 344 cafe, located on the left side of the road (direction to Atyrau);
- km 344 cafe, located nearby existing rest area, located on the right side of the road (direction to Atyrau);
- km 376 cemetery of Mukur community, located on the left side of the road (direction to Atyrau);
- o km 377 cafe, located on the left side of the road (direction to Atyrau);
- o km 400 cafe, located on the right side of the road (direction to Atyrau);
- km 401 cemetery of Zhanterek community, located on the left side of the road (direction to Atyrau);

km 4	ŀ1	7 ·	<ul><li>cafe,</li></ul>	, locat	ted	l on	the	left	sid	e o	f the	roac	l ((	direct	tion	to A	٩t١	yrau)	١;

km 436 - cat	fe, located	nearby the	Zhamansor	community,	on the left	side o	of the
road (direction	n to Atyrau)			-			

#### **CHAPTER 3. SOCIO-ECONOMIC PROFILE**

## 3.1 General Characteristics of Aktobe Oblast 13

- Aktobe oblast is located in in the north-western part of the Republic of Kazakhstan and borders the Orenburg oblast of Russian Federation (to the north), Karakalpakstan autonomous region of Uzbekistan (to the south), as well as six other Kazakhstan oblasts: Western Kazakhstan, Atyrau and Mangystau oblasts (to the west), Kustanai, Karaganda and Kyzylorda oblasts (to the east). Aktobe - a major economic center in western Kazakhstan. In Aktobe region there are large exploited and unexploited oil and gas fields.
- Total area of the oblast is 300.6 thousand sq. km. (as of January 1, 2014), which comprise 11% of Kazakhstan's territory. It is the second largest oblast of the country. Population of the oblast as of January 1, 2015 comprises 822.7 thousand people (urban population - 510.7 thousand and rural population 312.0 thousand) and population density per 1 sq. km. is 2.7. There are 12 rayons (Alga, Ayteke Bi, Bayganin, Kargaly, Kobda, Martuk, Mugazhar, Oiyl, Shalkar, Chromtau, Temir and Yrgyz), 8 towns and 410 rural communities. The project road section passes through two rayons of Aktobe oblast – namely Temir and Bayganin.
- 38. Over the past 15 years Kazakhstan achieved remarkable economic growth, averaging 6.5% per annum and fuelled by the extractive industries, especially oil, gas and minerals. This strong growth has contributed to reducing the incidence and the depth of poverty by providing employment opportunities, cutting back under/unemployment, providing access to capital, social and economic infrastructure and services and increasing income per capita. This has resulted in remarkable improvements in living standards and households. From 2005 to 2013, the country's gross domestic product (GDP) grew in average by 2.5% annually 14. Gross regional product in Aktobe oblast for January - September 2014 amounted to 1,255.5 billion KZT. In total, the economically active population of the Aktobe oblast in 2014 comprised 432.6 thousand people (52.6%), out of which 413.4 thousand people were employed, including 314.3 thousand hired workers and 99.1 thousand self-employed. Economically inactive population comprised 96.6 thousand people. Total number of unemployed comprised 21.2 thousand people. Number of registered unemployed comprised 1,207 people.
- 39. Kazakhstan has cut poverty by almost 90% in a decade. Since the implementation of the state poverty reduction programs since 2002, the share of people with income lower than subsistence level declined dramatically. Poverty was significantly cut from about 46.7% in 2001 to about 6.5% in 2010 and severity was reduced by more than 4.9 times between 2005 and 2010. The poverty rate for Kazakhstan comprised 6.5% in 2010 and the extreme poverty rate was registered at a level of 0.4%, while the same parameters for Aktobe oblast comprised 6.0% and 0.2% respectively.
- The population is composed of more than 40 ethnic groups (nationalities). Kazakhs (70.7%) are the largest permanent population of Aktobe oblast followed by Russians (16.7%) and Ukrainians (6.9%). Tatars (1.7%), Germans (1.6%), Belorussians (0.4%) and Moldavians (0.3) represent smaller share of population. The share of all other nationalities in Aktobe oblast comprises 1.7% in total. All ethnic groups are fully integrated into Kazakh majority, having the same access to land and natural resources, health, education, livelihood systems, and social security status.
- Average monthly salary in Aktobe oblast in 2014 comprised 135,787.0 KZT. The average 41. monthly salary for Aktobe town is 140,249.0 KZT, for Temir rayon is 101,004.0 KZT and for Bayganin rayon is 101,408.0 KZT. The highest average monthly salary of employees in 2014 was registered in transport and warehousing, as well as professional, scientific and technical sectors (KZT 212,073.0 – 210,550.0), industry, construction, information and communication,

Data provided in this section is based on the information available from statistical information sources. GDP data source: http://data.worldbank.org/indicator/NY.GDP.MKTP.KD.ZG

finance and insurance, arts and recreation, state administration sectors (KZT 186,782.0 – 121,183.0). The lowest average monthly salaries of employees in 2014 were registered in the agricultural sector, fish-farming services, administrative support, education (KZT 57,300.0 – 78,505.0). Average nominal income per capita comprised 62,033.0 KZT, while average expenditures comprised 72,969.0 KZT.

#### 3.2 General Characteristics of Atyrau Oblast 15

- **42.** Atyrau oblast is located in Pricaspian lowland, in the west of Kazakhstan at the shore of Caspian Sea. Atyrau oblast borders the Astrakhan oblast of Russian Federation (to the west), as well as three other Kazakhstan oblasts: Aktobe oblast (to the east), Mangystau oblast (to the south) and West Kazakhstan oblast (to the north-east). Overall, the oblast is one of the most oil-rich regions of Kazakhstan.
- **43.** Total area of the oblast is 118.6 thousand sq. km. (as of January 1, 2014), which comprise 4.35% of Kazakhstan's territory. It is the third least populated oblast of the country. Population of the oblast as of January 1, 2015 comprises 581.4 thousand people (urban population 274.6 thousand and rural population 306.7 thousand) and population density per 1 sq. km. is 4.9. There are 7 rayons (Zhylyoi, Makhambet, Isatai, Kzylkoga, Kunmangazi, Makat and Inder), 1 oblast-level town (Atyrau), 1 rayon-level town (Kulsary), and 165 rural communities. The project road passes through two rayons of Atyrau oblast namely Kzylkoga and Makat.
- **44.** Gross regional product in Atyrau oblast for 2013 comprised 3,590,140.7 million KZT, while GDP per capita amounted to 6,393.4 thousand KZT. Gross regional product in Atyrau oblast for January September 2014 amounted to 2,895 billion KZT. In total, the economically active population of the Atyrau oblast in 2014 comprised 299.3 thousand people (51.5%), out of which 284.7 thousand people were employed, including 251.6 thousand hired workers and 33.1 thousand self-employed. Economically inactive population comprised 96.6 thousand people. Total number of unemployed comprised 14.6 thousand people. Number of registered unemployed comprised 4,173 people. The poverty rate for Atyrau oblast comprised 5.9% in 2010 and the extreme poverty rate was registered at a level of 0.8% respectively.
- **45.** The population of Atyrau oblast is composed of more than 40 ethnic groups (nationalities). Kazakhs (89.0%) are the largest permanent population followed by Russians (8.6%). Tatars (0.6%), Koreans (0.6%) and Ukrainians (0.3%) represent smaller share of population. The share of all other nationalities in Atyrau oblast comprises 0.9% in total. All ethnic groups are fully integrated into Kazakh majority, having the same access to land and natural resources, health, education, livelihood systems, and social security status.
- **46.** Average monthly salary in Atyrau oblast in 2014 comprised 271,922.0 KZT. The average monthly salary for Atyrau town is 287,184.0 KZT, for Makat rayon is 250,153.0 KZT, for Kzylkoga rayon is 185,278.0 KZT. The highest average monthly salary of employees in 2014 was registered in professional, scientific and technical sectors (KZT 606,282.0), industry, transport, construction, information and financial sectors (KZT 172,966.0 114,141.0). The lowest average monthly salaries of employees in 2014 were registered in the agricultural sector, fish-farming services, art and entertainment (KZT 25,906.0 42,334.0). Average nominal income per capita comprised 73,202.0 KZT, while average expenditures comprised 24,562.0 KZT.

#### 3.3 Profile of the Displaced Population

**47.** To obtain information on the socio-economic profile and living conditions of the affected legal entities and further assess the impacts of land acquisition on the DPs, secondary data

Data provided in this section is based on the information available from statistical information sources.

obtained from state institutions and a survey of 91% of DPs was conducted. Formal and informal interviews were carried out in July 2015 using questionnaires translated to Russian. English versions of the questionnaires used for socio-economic survey, as well as census forms are presented in Appendix B and C. Socio-economic survey was carried out based on the preliminary list of affected assets and persons provided by design consultants.

- **48.** For this draft LARP, an estimated 17 land plots owned by state are affected. Out of 17 plots 11 are leased by 11 legal entities, including 10 peasant farms and 1 limited liability company. In total, the heads of 10 peasant farms were contacted to collect information on socio-economic profile used for this draft LARP. In the meantime, it was impossible to establish a contact with one of the affected legal entities despite all the efforts applied by PPTA resettlement / social development consultants and respective Akimats.
- **49.** A licensed independent valuation company carried out preliminary informal valuation of the assets based on review of available data. Several assumptions were made by valuation company to provide estimates.

#### 3.3.1 Number and Size of Displaced Households

**50.** Half of the surveyed households (50%) have 4-6 members, while households including with less than 3 members comprise 30%, and those with 7-9 members constitute 20%. None of the surveyed DPs is headed by women. The average household size is 5.0. All of 10 interviewed parties agreed to provide information on their households, which was used for the analysis. See table 4.

Table 4. Size of the surveyed households

Household Size	Number	Percent
3 and below	3	30.0
4 – 6	5	50.0
7 and above	2	20.0
Total	10	100.0

#### 3.3.2 Age, Marital Status and Education Level of Household Head

**51.** Heads of the surveyed households have a mean age of 50.1. Most are between 30 – 49 years old (70%). However, heads of a part of households (30%) are already 60 years old and above. In terms of marital status, vast majority of heads of the household (90%) are married. However, there is also 1 single head of the household. With respect to education level, half of the household heads (50%) have higher education. A considerable proportion (30%) was able to obtain secondary education. In the meantime, 20% of interviewed household heads have completed secondary specialized education. See tables 5 and 6.

Table 5. Age profile of the heads of the surveyed households

Age of Household Head	Men	Women	To	tal
	Number	Number	Number	%
Below 30	0	0	0	0
30 – 39	3	0	3	30
40 – 49	4	0	4	40
50 – 59	0	0	0	0
60 – 69	1	0	1	10
70 and above	2	0	2	20
Total	10	0	10	100

Mean age =

50.1

Table 6. Education profile of the heads of surveyed households

Education	Men	Women	Total		
	Number	Number	Number	%	
Higher	5	0	5	50	
Specialized Secondary	2	0	2	20	
Secondary	3	0	3	30	
Total	10	0	10	100.0	

#### 3.3.3 Ethnic Composition

52. In terms of ethnic composition, all of the affected households (100%) are Kazakhs. The Kazakhs constitute the native local population. The other ethnic groups are migrants who settled in the area for many years. None of these ethnic groups maintain cultural and social identifies separate from the mainstream Kazakhstan's society fitting the ADB definition of Indigenous Peoples. They have full and equal access to institutions and economic opportunities as the rest of the population and live or own assets within the central city. Based on these data it is concluded that the ALRT Project will not trigger the ADB policy on Indigenous Peoples.

#### 3.3.4 Household Income

- **53.** Majority of the displaced households rely on salaries. All of the 10 interviewed households depend on wages and pension. None on them relies on trading and service or social assistance.
- **54.** Most households (9) have more than 2 income-earning member. Among the interviewed households, only one has one income-earning member. In terms of reported income, only 20% of households earn KZT 100,000.0 or less per month. Majority of households (60%) earn KZT 101,000.0 200,000.0 per month. Another 20% surveyed households earn more than KZT 201,000.0 per month. Average monthly income per household member is around KZT 29,400.0. Average data for 10 interviewed DPs is provided in the table 7.

Table 7. Reported monthly household income of surveyed households (per household member)

Income Range (in KZT)	Number of HH	%
50,000.0 and below	1	10
51,000.0 - 100,000.0	1	10
101,000.0 - 150,000.0	4	40
151,000.0 – 200,000.0	2	20
201,000.0 and above	2	20
Total	10	100.0

#### 3.3.5 Living Conditions

**55.** Households of heads of peasant farms leasing land plots partially affected by the Project, live in single-detached houses. Half of houses are made of saman – a mixture of clay and hay – (50%). The rest of houses are made of limestone (30%), bricks (10%), and wood (10%). Majority of houses (80%) were built after 2000, while 20% of houses were constructed during 1950-1999. An average house has 1 floor with 6 rooms, as well as is connected to the centralized water supply system and has power supply. 70% of the houses are connected to gas supply system and 80% of houses have telephone lines. None of the affected of houses are connected to centralized sewerage system and all are using outdoor pit latrine.

#### **CHAPTER 4. OBJECTIVES, POLICY FRAMEWORK AND ENTITLEMENTS**

**56.** This draft LARP defines the eligibility for compensation and rehabilitation assistance, and details the entitlements for each impact type, as well as procedures for valuation, compensation, complaints consideration, consultations and disclosure and monitoring / evaluation. It combines existing legal framework and procedures for land acquisition in RoK and involuntary resettlement safeguards requirements as stipulated in ADB SPS 2009.

#### 4.1 Kazakhstan Legal Framework and Practices

57. In RoK, land is owned by the State but can be transferred, sold or leased to individuals or legal entities. Most leases are on a long-term basis (generally for 49 years). However, a few others prefer to lease only for the short-term (between 1 to 5 years). The State can reclaim private lands only for specific uses, including road construction, and only after compensating the owner for the asset and other losses.

#### 4.1.1 Hierarchy of Legal Acts in Kazakhstan

<b>5</b> 8.	Hierarchy of legal acts in the Republic of Kazakhstan corresponds to the following levels:
	The Constitution of the Republic of Kazakhstan;
	International treaties ratified by the parliament;
	Constitutional laws of the Republic of Kazakhstan and decrees of the President of the Republic of Kazakhstan that have the force of the constitutional law;
	Codes and ordinary laws; and
	Other regulations, normative decrees, and so forth.

#### 4.1.2 Kazakhstan Constitution

**59.** Kazakhstan laws and regulations regarding land and land ownership are derived from the Constitution, which states that land (surface and underground) is owned by the State, but can also be privately-owned (Article 6.3). Article 26.3 also states that no one may be deprived of property unless stipulated by a court decision. Forcible alienation of property for state needs stipulated by law may be exercised on condition of its equivalent compensation.

#### 4.1.3 The Land Code

- **60.** The Land Code of the Republic of Kazakhstan (RK Code No. 464-IV adopted on 20 June 2003, last amendment dated 15 June 2015) establishes the foundations, conditions and limits for modifying or terminating ownership of land and land-use rights, describes the rights and responsibilities of landowners and land users, and regulates land relations. It also establishes conditions for granting to citizens and legal entities temporary or permanent use rights to State-owned land (Article35).
- 61. The Code does not permit alienation of land ownership and land use rights without the consent of the owner/land-user, except for alienation for state needs (Article 81.2.2). A land plot can be alienated for state needs by way of purchase or by granting an equivalent plot with the consent of the owner or land user, or by decision of the court (Article 84.1). Construction of the road and railroad transport infrastructure is one of several grounds for compulsory acquisition of a land plot for state needs (Article 84.2.4). Leaseholders of State-owned lands are compensated in full for the losses and, at their request, may be granted an alternative plot subject to availability of suitable land (Article 84.3).

- 62. The owner of the land or land user must be notified in writing by the body that made the decision to purchase date for starting LAR shall be indicated in the LAR Decree but not earlier than 3 months from the date of official publication of the Decree. unless the owner or land user agrees to release the land before which is regulated by the Law "On State Property" (Article 63). If the remaining portion of the land can no longer be used for the intended purpose, then the entire plot must be purchased (Article 86.1).
- If the owner or land user disagrees with the decision to purchase his land for state 63. needs, or disagrees on the price of the acquired land or other terms of acquisition, the local executive authority which decided on acquisition may file expropriation case (Article 88.1) after three months from the date of receipt of notification by the owner or the land user, but not later than the deadline stated in the decision on acquisition of the land plot for state needs (Article 88.2, as well as Article 65.7 of RoK law on state property). Civil cases for claims on acquisition of land for state needs shall be considered and resolved within one month from the date of finalization of the case preparation for trial (Article 88.3).
- 64. Upon termination of land ownership or land use right the cost of land or land-use right is defined by the amount paid to the state (Article 96). Upon termination of land ownership or land use right the value of the land granted for individual housing construction, for individual part-time farm (except field plots) on which an individual house is located, is defined by the cost of the land, not exceeding market cost (Article 96 as well as Article 67.2 of the RoK law on state property). Upon termination of land ownership right the cost of the land, passed to the owner or user by a contract or court decision is defined by the value specified in a contract or a court decision, but not exceeding the market cost. In case the land cost is not specified in the contract or the court decision, the value of the land is assessed by its cadastre (estimated) cost (Article 96).
- 65. The Land Code provides for base rates of payment for the land plots and the cadastral value of land in order to determine the cost of the land. Basic rates of payment for the land plots when they are transferred to private property in the capital are established by joint decisions of the representative and executive bodies of the capital, depending on local conditions and peculiarities. The rates of payment for land use shall not be established at a level below the land tax rates. Payment for selling the right to lease is differentiated from the cadastral (estimated) cost of a particular plot of land. Base rate of payment for land plots is calculated in accordance with the Decree of the Government of the Republic of Kazakhstan from September 2, 2003 № 890 "On establishment of base rates for the land plots". However, according to the latest amendments of the abovementioned decree (The Decree of the Government of the Republic of Kazakhstan from October 10, 2011 № 1154<sup>16</sup>), local government bodies of the capital, depending on local conditions and peculiarities must develop and approve the base rates for the land plots, except for lands used for agricultural purposes.
- Cadastral (estimated) cost of a land plot is determined by specialized state-owned enterprises responsible for operation of the state land cadastre, in accordance with the base rates of payment for land plots transferred to private property, with application of corrective (increasing or decreasing) coefficients to account for inflation, land conditions and location.
- In determining the amount of compensation, following shall be included: (a) the cost of land 67. or land-use rights; (b) the market cost of the assets located on the plot, including fruit trees and perennial plantings; (c) cost of the expenditures associated with development of the land, its operation, implementation of protective measures, improvement of soil fertility taking into

Press-release from December 3, 2011 to the Decree of the Government of the Republic of Kazakhstan from October 10, 2011 № 1154 On introduction of changes and additions to the Decree of the Government of the Republic of Kazakhstan from September 2, 2003 № 890 "On establishment of base rates for the land plots, when they are transferred to private property, leased by the state or state land-user, as well as payment for selling the right to lease the land plots"; http://www.auzr.kz/en/news-list/784--03-2011

consideration their inflation; (d) all losses inflicted on the owner or land user as a result of land acquisition at the time of termination of ownership or land-use right, including losses they incur due to early termination of their obligations to third parties; and (e) loss of revenue (Article 166.2).

- **68.** The amount of compensation is established based on the agreement among the parties (Article166.3). In case of disagreement, the land cannot be taken until the court adjudicates a settlement (Article 166.7).
- **69.** The Land Code does not entitle encroachers to compensation for the right to use the lands they use informally (squatters) or those who have not registered their claims to lands.

#### 4.1.4 Law on State Property

**70.** Law on State Property (№ 413-IV LRK adopted on 1 March 2011, last amendment dated 22 April 2014; Article 63.1) states that in case of compulsory acquisition of land or other real property for state needs, the government agency or local executive body should issue a decree that indicates:

purpose and grounds for compulsory acquisition for state needs;
location, size, cadastre number of land plot;
property owner or private land user;
date of compulsory acquisition, but not earlier than three months from the date of official publication of the decree;
place of application for land owner or land user for conciliation procedures (Article 63.2).

- **71.** The Decree shall be published in national or local mass media, within three working days from the date of adoption (Article 63.5).
- 72. In case the right of private ownership of land plot is not registered in accordance with the legislation of the Republic of Kazakhstan, the owner, after the adoption of the decree, may make the necessary arrangements to register his/her right on the affected land plot. The period of compulsory acquisition for state needs set by the decree cannot be extended by more than six months (Article 63.7).
- 73. The acquiring authority is required to send to the owner or land user a written notification on the compulsory acquisition for state needs not later than 3 calendar days after the publication of the decree. The notification shall also include the draft purchase agreement for the land plot or other real property in connection with the seizure of land plot for the state needs. The notification shall be sent by mail with the mandatory notice of receipt (Article 64.1).
- 74. The compulsory acquisition of the land plot or other real property in connection with the seizure of land plot for state needs is carried out after the expiry of the deadline set in the Decree, either with the consent of the land owner or land user, or by court decision (Article 65.1). Termination of the rights to private property and land use rights, as well as the State's right to land and other real property is subject to state registration by the authority responsible for state registration of rights to real property, the purchase agreement for land plot or other real property, or a court decision and the statement of the authority that adopted the Decree (Article 65.4).
- **75.** A local executive authority shall submit to the relevant local representative authority the draft purchase agreement for the land or other real property within two months after receipt of notification by the landowner or land user about the acquisition of the land plot or other real property. The draft agreement is considered by the standing commission of the local representative authority not later than two weeks from the date of its submission to the

The agreement for purchase of land plot or other real property in connection with the

mandatory invitation of the owner and people whose rights in respect of alienated property will be terminated or limited. Upon reaching an agreement with the owner or land user of acquired property and other people whose rights in respect to the acquired property will be terminated or limited, the purchase agreement for the land or other real property is approved by the executive authority in accordance with the local representative authority and is signed by the owner or land user (Article 65.5).

76.

sei	izure	e of land plot for state needs shall include:
		price for the alienated land plot and characteristics of the real property or land given to the owner or land user as a replacement for the alienated one;
		difference in cost, if the price of the alienated land plot is higher than the price (value) of the land provided as a replacement for the alienated one;
		amount of damages to be reimbursed, including the value of real property taken in connection with the alienation of land plot for state needs, in case when such damages are caused as a result of compulsory acquisition;
		term of payment of the cost for the alienated land plot or other real property in connection with the alienation of land plot for state needs or transfer of land plot (or other real property) given to the owner as a replacement for the one alienated for state needs;
		composition of the property alienated for state needs;
		list of people whose rights in respect to the alienated property will be terminated or limited;
		procedure for financing the government expenditures for the acquisition of property for state needs (Article 65.6).

- 77. The actual transfer of land or other real property alienated for state needs can only take place after the land owner or land user gets fair compensation. State registration of the termination of the rights of the owner or user and the beginning of the rights of the state on the property is subject to submission to the body conducting the state registration of rights to immovable property, of a document confirming the payment of compensation (Article 65.9).
- The value of land plot alienated for state needs, granted for individual housing construction or for individual part-time farm (except field plots), on which an individual house is located, is defined by the cost of the land, not exceeding its market cost (Article 67.2 and Article 96 of the Land Code of the RoK)17. The cost of the real property located in the land plot, is determined in an amount not exceeding its market cost. The market cost of the land plot or other real property is determined by an independent valuator at the time when the land owner or land user gets a notification on the upcoming compulsory acquisition of land plot for state needs (Article 67.3). In agreement with the land owner or land user, as a replacement for the land plot alienated for state needs, another land plot can be granted, by offsetting the costs of provided land plot or rights to it in the cost of the alienated land or rights to it on the cadastral (estimated) cost (Article 67.6). Reimbursement of the cost for land plot or other real property in connection with the alienation of land plot for state needs and losses is subject to compensation in full, before the transition to the Republic of Kazakhstan or the administrative unit of the right of ownership to such property is carried out (Article 68.1). Reimbursement is made from the budget (Article 68.2). Non-cash compensation is allowed by agreement between the RoK represented by GoK or the administrative unit represented by the local executive authority and owner of the property. The mentioned agreement shall be made in writing in the form of the purchase agreement for the land plot or other real property alienated for state needs (Article 68.3). Reimbursement is made at a time no later than one month after the date of signing the purchase agreement for land plot or other real property in connection with the alienation of land plot for state needs or from the date of entering into force of the decision of the court (Article 68.4).

33

<sup>17</sup> This gap with the ADB policy regarding compensation at replacement rate is addressed in the Kazakhstan constitutional provision regarding international treaties.

## 4.1.5 Law on Housing Relations

79. The Law on Housing Relations (№ 94-I, adopted on 16 April 1997, last amendment dated 15 June 2015) regulates the issues on provision of housing to the property during the demolition of a residential building as a result of involuntary acquisition of land plots for state needs. During the demolition of a residential building as a result of the involuntary acquisition of land plots for state needs, the owner before the demolition of the house, in accordance with his/her preference, is offered a well-maintained place of residence as a property or compensation in an amount of the market cost of the house taken. If the cost of the offered house is higher than the cost of the one to be demolished, the difference in cost is not charged from the owner. If the cost of the house to be demolished is higher than the cost of a place of residence offered as a replacement, then the owner is reimbursed in the amount of the cost difference (Article 15).

#### 4.1.6 Labor Code

**80.** According to the Labor Code (№ 251-III, adopted on 15 May 2007, last amendment dated 15 June 2015), registered employees of enterprises / institutions who are losing their jobs as a result of termination of employment agreement by the employer in the event of termination of the employer's activities are entitled to compensation in the amount of average salary for one month (Article 157).

#### 4.1.7 Standard Land Acquisition Practices and Process

81. accord	Land acquisition for public needs in Kazakhstan is generally implemented in lance with the following procedures:
	Proposed alignment and estimates of the amount of land to be acquired permanently or temporarily; as well as estimated cost of acquisition, rental and restoration of affected lands are included in the feasibility study/design;
	The feasibility study/design is sent to the oblast and rayon government levels for review and comments. In the case of republican roads, the feasibility study/design is sent to the Committee of Roads in Astana for review;
	Based on the tentative alignment, registered owners/leaseholders are notified initially that their land will be acquired;
	The detailed design is prepared which firms up the alignment and assessment of land acquisition requirements, including detailed maps and individual landholdings to be affected, ownership data from the cadastre and estimated compensation for acquisition and losses;
	Once the final alignment is agreed with local officials, the agency that requires the land requests the appropriate Akimat(s) to issue a resolution on the land acquisition;
	The Akimat(s) issue(s) a resolution on the land acquisition and register(s) the resolution with the oblast Department of Justice. Owners are officially notified of the extent of land acquisition of their properties;
	The Akimat(s) establish(es) an evaluation commission that includes officials and land owners. Inputs are sought from licensed assessors in establishing official compensation amounts;
	Once the official compensation amounts have been established, negotiation between government and DPs starts. Signed agreements are again registered with the oblast Department of Justice. Based on the agreements, compensation amounts are processed and delivered to the displaced persons;

- If agreement cannot be reached, the government agency requiring the land has right to initiate a court appeal for expropriation after three months from the date of receipt of the notification by the owner;
   Once the court renders a decision, the compensation amount will be transferred to the account of the displaced land user. Land cannot be accessed until compensation is completed and the title is transferred;
   Financing for compensation costs is made available, and payments should be conducted within one month after the court decision or the signing the land acquisition agreement.
- 82. The final design will identify possible locations for work camps, storage and staging facilities, borrow pits and other sites for temporary use during construction. Contractors can use the information to estimate costs and logistics, but are not required to use the recommended sites. Civil works contracts will require the contractors to be responsible for the temporary acquisition and reinstatement of all land required outside of the right of way for construction camps, offices, borrow pits, materials storage sites, materials processing sites and haul roads. The contracts will select the land parcels they require and they will be responsible for negotiating agreements with land owners to use the land and extract materials. If a contractor fails to obtain an agreement with a landowner, the contractor must select an alternative site and negotiate a new agreement. No land can be occupied involuntarily for temporary construction purposes. Construction Contractors (CC) are assumed to prefer to rent State land, rather than private property, but the choice is theirs. In either case, the arrangements must be subject to a written agreement between the CCs and the owner and lands are required to be returned to their original state after work is concluded.

## 4.2 ADB's Provisions on Involuntary Resettlement under the SPS (2009) 18

- 83. The ADB Policy on Involuntary Resettlement is based on the following principles:
  - I. Screen the project early on to identify past, present, and future involuntary resettlement impacts and risks. Determine the scope of resettlement planning through a survey and/or census of displaced persons, including a gender analysis, specifically related to resettlement impacts and risks.
  - II. Carry out meaningful consultations with DPs, host communities, and concerned nongovernment organizations. Inform all DPs of their entitlements and resettlement options. Ensure their participation in planning, implementation, and monitoring and evaluation of resettlement programs. Pay particular attention to the needs of vulnerable groups, especially those below the poverty line, the landless, the elderly, women and children, and indigenous peoples, and those without legal title to land, and ensure their participation in consultations. Establish a grievance redress mechanism to receive and facilitate resolution of the affected persons' concerns. Support the social and cultural institutions of DPs and their host population. Where involuntary resettlement impacts and risks are highly complex and sensitive, compensation and resettlement decisions should be preceded by a social preparation phase.
  - III. Improve, or at least restore, the livelihoods of all DPs through (i) land-based resettlement strategies when affected livelihoods are land based where possible or cash compensation at replacement value for land when the loss of land does not undermine livelihoods, (ii) prompt replacement of assets with access to assets of equal or higher value, (iii) prompt compensation at full replacement cost for assets that cannot be restored, and (iv) additional revenues and services through benefit sharing schemes where possible.
  - IV. Provide physically and economically displaced persons with needed assistance, including the following: (i) if there is relocation, secured tenure to relocation land, better housing at resettlement sites with comparable access to employment and

<sup>18</sup> ADB. Safeguard Policy Statement, 2009, Manila

- production opportunities, integration of resettled persons economically and socially into their host communities, and extension of project benefits to host communities; (ii) transitional support and development assistance, such as land development, credit facilities, training, or employment opportunities; and (iii) civic infrastructure and community services, as required.
- V. Improve the standards of living of the displaced poor and other vulnerable groups, including women, to at least national minimum standards. In rural areas provide them with legal and affordable access to land and resources, and in urban areas provide them with appropriate income sources and legal and affordable access to adequate housing.
- VI. Develop procedures in a transparent, consistent, and equitable manner if land acquisition is through negotiated settlement to ensure that those people who enter into negotiated settlements will maintain the same or better income and livelihood status.
- VII. Ensure that DPs without titles to land or any recognizable legal rights to land are eligible for resettlement assistance and compensation for loss of non-land assets.
- VIII. Prepare a resettlement plan elaborating on displaced persons' entitlements, the income and livelihood restoration strategy, institutional arrangements, monitoring and reporting framework, budget, and time-bound implementation schedule.
- IX. Disclose a draft resettlement plan, including documentation of the consultation process in a timely manner, before project appraisal, in an accessible place and a form and language(s) understandable to affected persons and other stakeholders. Disclose the final resettlement plan and its updates to DPs and other stakeholders.
- X. Conceive and execute involuntary resettlement as part of a development project or program. Include the full costs of resettlement in the presentation of project's costs and benefits. For a project with significant involuntary resettlement impacts, consider implementing the involuntary resettlement component of the project as a stand-alone operation.
- XI. Pay compensation and provide other resettlement entitlements before physical or economic displacement. Implement the resettlement plan under close supervision throughout project implementation.
- XII. Monitor and assess resettlement outcomes, their impacts on the standards of living of displaced persons, and whether the objectives of the resettlement plan have been achieved by taking into account the baseline conditions and the results of resettlement monitoring. Disclose monitoring reports.

## 4.3 Comparison of ADB Involuntary Resettlement Safeguards and Kazakhstan's Legislation and Actions to Address the Difference

- **84.** There are a number of differences between the requirements of Kazakhstan legislation and the ADB resettlement policy. In particular, ADB's Resettlement Policy does not consider the absence of land rights of DPs as a bar to receive compensation for non-land assets, and entitles vulnerable groups to additional support. While ADB Policy specifically focuses improve the livelihood of vulnerable DPs, such objective is not sought under national legislation. A major difference relates to the compensation of privately-owned land. Under the local legislation, compensation is based on the amount paid by the private owner to the state (cadastre price) that shall not exceed market value. On the other hand, ADB policy requires compensation at full replacement costs.
- **85.** Key differences between ADB Resettlement Policy and RoK legislation are outlined in Table 8 below.

Table 8. Comparison of RoK Land Acquisition / Resettlement Practice / Policy and ADB SPS

Kazakhstan's Land Acquisition Practice	ADB Safeguard Policy Statement
Compensation of privately-owned land is based on	Compensation of privately-owned land is based
the amount paid to the state with adjustments	on full replacement cost 19.
made based on inflation and could not be more than	
the market cost.	
Compensation for land and non-land assets is only	DPs without formal legal rights and claims are
explicitly provided for titled landowners or	entitled to compensation for non-land assets
leaseholders, who purchased the right to land and	(e.g. crop, tree and structure losses).
leasing from the State. Unregistered land user may	
have six additional months for land registration.	
Objective does not explicitly include restoration of	Objective focuses on restoring livelihood and
livelihood and standards of living. In addition to	standards of living for DPs, regardless of tenure
compensation for lost assets, physically displaced	or legal status. Physically displaced persons
persons losing land are provided with land rental	(regardless of their legal status on the land) are
allowance for 6 months. No requirement for	provided with:
provision of relocation assistance and for exploring	i. relocation assistance, secured tenure to
opportunities for the DPs to benefit from the project.	relocation land, better housing at resettlement sites with comparable
	•
	access to employment and production opportunities, and civic infrastructure and
	community services as required;
	ii. transitional support and development
	assistance, such as land development,
	credit facilities, training, or employment
	opportunities; and
	iii. opportunities to derive appropriate
	development benefits from the project.
No provision required for assisting economically	Economically displaced persons are provided
displaced persons other than compensation for	with:
affected assets and lost income from affected	i. assistance (i.e. credit facilities, training,
business (including future losses)	and employment opportunities).
	ii. opportunities to derive appropriate
	development benefits from the project.
	iii. compensation for (i) the costs of
	reestablishing commercial activities
	elsewhere; (ii) the net income lost during
	the transition period; and (iii) the costs of
	transferring and reinstalling plant,
No requirement for conducting a census and socio-	machinery, or other equipment. Socio-economic survey(s) and a census, with
economic survey	appropriate socio-economic baseline data is
Goonomie curvey	required to identify all DPs and to assess the
	project's socio- economic impacts on them.
No specific requirements to identify and assist	Requires the identification of vulnerable groups
vulnerable groups	and development of targeted measures so that
	adverse impacts do not fall disproportionately
	on them and they are not disadvantaged in
	sharing the benefits and opportunities resulting
	from development.
No requirement for LARP preparation and	Requires the preparation, approval, disclosure
approval. No requirement for DP consultation.	and monitoring of LARP based on DP
	consultation and social impact assessment.
Uses negotiated settlement as an initial approach	Encourages acquisition through a negotiated
to acquiring land without the requirement for third	settlement subject to third party validation to
party validation. If agreement cannot be reached,	ensure compensation at replacement costs and

Replacement cost is calculated based on the following elements: (i) fair market value; (ii) transaction costs; (iii) interest accrued; (iv) transitional and restoration costs; and (v) other applicable payments. (ADB SPS 2009, Appendix 2, paragraph 10, page 45

Kazakhstan's Land Acquisition Practice	ADB Safeguard Policy Statement
initiates expropriation procedures	conduct of meaningful consultations with DPs.

**86.** ADB can only finance projects that comply with its Safeguard Policy Statement (2009). If gaps exist between ADB's safeguards requirements and countries' laws, specific gap-filling measures need to be made to ensure that policy and safeguards requirements are achieved.

## 4.4 Actions to Address the Gaps<sup>20</sup>

87. To bridge the gaps between national legislation and practice and ADB resettlement safeguards, the following actions should be implemented for the Aktobe-Makat section of road connecting CAREC Corridors 1 and 6: Land acquisition and other involuntary resettlement impacts will be avoided or minimized exploring all viable alternative project designs; DPs will be assisted in improving or at least restoring their pre-project standards of living; Compensation at replacement cost for houses and structures will be provided to DPs: Land will be compensated either by provision of replacement plot or in cash at full replacement value; □ DPs without legal rights to land will be compensated for non-land assets; DPs will be assisted to restore their livelihood: DPs who will need to relocate will be provided with transportation allowance, relocation allowance, as well as transition allowance; □ Vulnerable DPs will be provided special allowance; Appropriate redress mechanisms to resolve DPs grievances will be established: Census and socio-economic surveys and consultation with DPs will be conducted; A LARP based on the census and socio-economic surveys, valuation, and DP consultation will be prepared and submitted to ADB as a condition for loan appraisal. The LARP will be disclosed to DPs in a language and form that is understandable to them and posted on the web for general public disclosure; Compensation payments will be initiated only after ADB has approved the LARP; Civil works in project road section will only commence after the LARP implementation has been completed, and verified by monitoring. 4.5 Policy Framework and Entitlements 88. The following groups of DPs are eligible for entitlements under this draft LARP: □ individuals, households and collective owners of land or facilities who lose their assets for state needs: private individuals, households or enterprises whose livelihood comes from rented/leased land acquired for state needs or whose livelihood is primarily dependent on road users; private and collective owners who cede the use of their assets temporarily during construction, or allow material to be removed from their land for construction, but whose livelihood sources are not sacrificed: persons who neither own nor rent affected land, but who are using it for economic purposes and would suffer some economic impacts if they are prevented from doing so in the future: and □ workers who stand to lose their jobs/income temporarily or permanently as a result of the disruption of businesses or operations of affected farms or establishments

The ratification of the Loan Agreement will provide the legal basis for undertaking measures to address the gaps in compensation payments and rehabilitation assistance provided in this LARP.

- 89. Compensation eligibility will be limited by a cut-off date (date of issuance of decrees on land acquisition for state needs by Akimats of Temir and Baiganin rayons of Aktobe oblast, and Akimats of Kzylkoga and Makat rayons of Atyrau oblast). DPs who settle in the affected areas after the cut-off date are not eligible for compensation. If such situations occur, such DPs will be given reasonable advance notice, requested to vacate premises and dismantle affected structures prior to Project implementation. Their dismantled structures materials will not be confiscated and they will not pay any fine or suffer any sanction.
- **90**. Table 9 below provides the entitlements for various categories of DPs and degrees of impacts related to the Project.

Table 9. Entitlement and Compensation Matrix

Asset	Specifications	DPs	Compensation Entitlements
Permanent Loss			
Agricultural land	Cropped / cultivated land or pastureland	Owners	<ul> <li>Land for land compensation with plots of equal value to the plots lost; or</li> <li>Cash compensation for affected land plot at full replacement value without deduction for taxes, transaction, registration or transfer costs and other applicable payments.</li> </ul>
		Renters long-term/ short term	<ul> <li>Land for land compensation with plots of equal productivity to the plots lost.</li> <li>If the land is not available, consider providing compensation reflecting terms of lease and impact;</li> </ul>
		Squatters (if any)	<ul> <li>Leased plot on State land, with no charges for taxes, transaction, registration costs;</li> </ul>
	Severe impact: 10% or more of their productive assets (income generating)	Owners, leaseholders of cropped/ cultivated land	<ul> <li>Additional cash compensation equivalent to one-year gross harvest.</li> <li>Additional cash compensation to cover livelihood expended for one month due to relocation.</li> </ul>
Residential and commercial land		Owners	<ul> <li>Land for land compensation with plots of equal value to the plots lost; or</li> <li>Cash compensation for affected land plot at full replacement value without deduction for taxes, transaction, registration or transfer costs and other applicable payments.</li> </ul>
		Renters long-term/ short term	<ul> <li>Land for land compensation with a plot comparable in value to the lost plot.</li> <li>If the land is not available, consider providing compensation at replacement cost reflecting terms of lease and impact;</li> </ul>
		Squatters (if any)	A land plot to be provided from the State     Land Fund for lease (with no charge for     taxes, transaction, registration and land     legalization)

Asset	Specifications	DPs	Compensation Entitlements
Structures	Residential houses and commercial buildings	Owners of permanent structures, including squatters	<ul> <li>House for house swap (at the owner option): if replacement is of lower value, cash compensation for the difference; or</li> <li>Cash compensation at the current market value for affected structures and other real assets at existing prices at the moment of acquisition with no deduction for depreciation or transaction costs. Compensation will include the value of affected connections to water supply and other public utilities.</li> <li>If immediate accommodation/storage is unavailable, housing/storage rental allowance covering rent for at least 1 month or more if rental requirement period is longer.</li> </ul>
	Temporary structures (kiosks, stalls)	Owners of temporary/ movable structures	<ul> <li>Approved site to relocate structure with the relevant permissions and access to the road, if required.</li> </ul>
	Rented structures	Renters with valid rental contract	Rental allowance in accordance with the conditions of the rent agreement but not less than cost of rent for 3 months. Refund of the unused portion of the rent or lease fees paid in advance.
Crops	Crops affected	All DPs including squatters	Crop compensation in cash at full market rate for 1 year gross harvest.
Trees	Trees affected	All DPs including squatters	□ Cash compensation reflecting income replacement. Fruit trees value is based on age category and calculated as gross market value of one-year income times the number of years to grow a tree to similar productivity, plus purchase cost of seedlings and starting materials. For wood/timber trees, compensation will be based on the cost of dry wood volume.
Business and employment	Temporary or permanent business/ employment loss	Business owners (including those with no formal rights on the land) and their affected workers	□ If permanent business loss, cash compensation equal to one year net income (lost profit). □ If temporary business loss, cash compensation for the period of income loss. □ If permanent employment loss, 3 months average registered wages (if not registered, based on the official minimum wage in RoK). □ If temporary employment loss, average registered wage during disruption (if not registered, based on the official minimum wage in RoK). Note: Affected workers will be paid through their employers as per the Labor Code)
Relocation	Transport and transitional livelihood costs	All persons affected by relocation	<ul> <li>Transportation allowance sufficient to cover transport expenses;</li> <li>Relocation allowance equivalent to monthly rental cost for similar land plots/structures</li> </ul>

Asset	Specifications	DPs	Compensation Entitlements
			multiplied by the number of months needed to rebuild and relocate to new site.  Transition allowance to cover their households needs during transition period.
Community assets			<ul> <li>Rehabilitation or replacement of affected structures to pre-project function.</li> </ul>
Vulnerable population groups		HH below the poverty line; large families having 4 or more children below 18 years; HH with disabled members; female headed household; or elderly with no family support	<ul> <li>Assistance equivalent to minimum living wage for 3 months;</li> <li>Enrolment in government social assistance program if not yet enrolled;</li> <li>Priority in local employment for able members of vulnerable household.</li> </ul>
Temporary Los			
Land for construction sites, camps or temporary service roads, etc.	Negotiated between owner and contractor	Owners (private or public	<ul> <li>Contractor pays cash compensation at existing local rental rates for duration of temporary use plus income/crop/structure loss due to temporary land use, if any as provided for in the entitlements for crops, business and structure losses.</li> <li>Land restored to original status at the end of rental.</li> <li>Contractor pays for making land management and legal documents.</li> </ul>
		Renters long-term/ short term	<ul> <li>Contractor pays cash compensation at local state rental rates for duration of temporary use plus income/crop/structure loss due to temporary land use, if any as provided for in the entitlements for crops, business and structure losses.</li> <li>Land restored to original status at the end of rental.</li> <li>Contractor pays for making land management and legal documents.</li> <li>Environmental safeguard measures.</li> </ul>

- **91.** The entitlements provided in the matrix are further elaborated below:
  - a. Agricultural land impacts. The household with legal title to agricultural lands will be compensated at full replacement value either through (i) cash compensation at current market rates of the land (inclusive of fair market value, transaction costs, interest accrued, transitional and restoration costs and other applicable payments), or (ii) granting of replacement land equal in value/productivity to the plot lost as preferred by the owner. Actual transaction taxes/fees will be paid by the GoK or waived by the concerned agency. Compensation will also include costs incurred by the owner related to land plot development, maintenance, protective measures and soil fertility improvement, taking into account the inflation, as well as losses that the owner incurred related to early termination of obligations to third parties.

Almost all of the agricultural lands in both oblast are used as natural pastureland by households and peasant farms that lease these lands from the State. Leaseholders (whether long-term or short-term) will be provided with an alternative pastureland as they may require for maintaining their livestock. If the land is not available, a compensation reflecting terms of lease and impact will be provided.

**b.** Residual agricultural land impacts. Residual portions of the acquired lands which are rendered unusable will be included in the affected land and compensated as indicated above subject to the preference of the DP.

The main criterion to determine whether the residual part (plough land or pasture) is or is not suitable for its earlier purpose is its economic impracticability based on the following: a) small area of the remaining (cut) part; b) difficult access to it (driving of agricultural machinery or cattle/animals via highway); c) high cost for plot development and insignificant profits that can be obtained from its further use. This will be determined by the independent valuator in consultation with the owner or long-term leaseholder.

Alternatively, the DP has the option of seeking an alternative plot or of changing the intended use of the remaining plot i.e. from agricultural to commercial. Moreover, DPs may explore the reorganization and swapping of plots with adjacent owners to improve the economic viability of the remaining agricultural lands. EA (CoR) / responsible regional level representative of the EA will coordinate with the Aktobe and Atyrau oblasts NPTsZem in assisting DPs who opt to change the use of portions of their remaining plot or in swapping with adjacent plot owners/leaseholders.

- c. Severe impact losses. When 10% or more of a DP's productive assets (income generating) is affected, DP (owners, leaseholders, sharecroppers, and squatters) will get an additional allowance for severe impacts equal to the market value of the yield for 1 crop year from the acquired land. The amount of the crop is determined based on the average yield in the past three years. This amount is on top of the compensation the DP will receive for crop losses described in item (f) below.
- d. Residential/commercial land. Households and legal entities which own commercial lands that will be affected by the Project will be compensated at full replacement rate either: (i) in form of land for land with equal characteristics and agreed with the owner; or (ii) cash at current market rates free of transaction costs and depreciation (inclusive of fair market value, transaction costs, interest accrued, transitional and restoration costs and other applicable payments).
- **e. Buildings, and structures** will be compensated in cash at replacement cost free of deductions for depreciation, salvaged materials, and transaction costs irrespective of the registration status of the affected item. The cost of lost connections to water supply and other public utilities will be included in the compensation.

Partial or complete damage to irrigation, drainage and erosion-preventive structures (systems) will be determined based on the cost of constructing new facilities or rehabilitating existing structures (systems), including the cost of design and survey works.

- **f. Crops.** Standing crops on the acquired lands will be compensated at market rates for their gross value of 1 year's harvest losses. Crop compensation will be paid both to landowners and tenants based on their agreed sharing scheme.
- g. Trees. Trees and/or perennial plants planted by private land users will be paid cash compensation reflecting replacement of income derived from the trees and/or perennial plants. The economic value of fruit trees and/or productive perennial plants will be based on the age category and valued equivalent to one year income times

the number of years to grow a tree and/or a perennial plant to similar productivity. The cash compensation will also include the price of seedlings and starting materials. For wood/timber trees, cash compensation will be based on the price of dry wood volume.

- h. Businesses. If business is lost permanently, it will be compensated in amount equal to 1-year net income (loss of profit). If disruption is temporary, the DP will be paid cash compensation for the period of business interruption period based on tax declaration or, if unavailable, official monthly minimum salary, taking into account compensation for employed workers based on the Labor Code and the specific labor agreement/contract between the employer and employee. Losses that the owner incurred related to early termination of obligations to third parties, and expenses related to business development will also be considered.
- i. Employees. Workers whose employment will be disrupted, will be provided with indemnity for lost wages for the period of business interruption up to a maximum of 3 months, based on their registered monthly wages/salaries, or, if unavailable, official monthly minimum salary.
- j. Relocation assistance and transitional allowance. DP households/owners of structures who need to relocate will be provided with (i) transportation allowance or transport to help them transport their structures, goods and personal items to a new site; (ii) relocation allowance equivalent to monthly rental cost for similar land plots/structure multiplied by the number of months needed to rebuild and relocate to a new site; (iii) transition allowance to cover their household expenses during the transition period. The transition allowance will be computed based on the official minimum wage multiplied by the number of months needed for them to rebuild and relocate to a new site.
- **k.** Community structures and public utilities will be fully replaced or rehabilitated to maintain their pre-project functions.
- I. Vulnerable people. Displaced households below the poverty line, large families having 4 or more children below 18 years, households with disabled members, female headed households, or elderly with no family support will be provided cash assistance equivalent to 3 months minimum wage, and will be enlisted in existing special programs and other initiatives for socially vulnerable people (i.e. Targeted Social Assistance and State social benefits) if not yet enrolled. Able-bodied (and qualified, after training if necessary) members of vulnerable households will be given priority in project-related jobs.
- **m. Temporary impacts.** In case of temporary land acquisition, compensation will be based at local commercial rental rates for the duration of use, plus income/crop/structure loss due to temporary land use, if any as provided for in the entitlements for crops, business and structure losses. The Project will ensure that the land is restored to its original status at the end of the rental period.
- **92.** For unexpected adverse effects during the project implementation, CoR and respective Akimats will undertake measures in accordance with the objectives of the LARP to restore the socio- economic and living conditions of DPs. Expenses related to re-registration of land plots or registration of right of use with respect to new land plots and documentation requirements shall be covered by CoR and respective rayon akimats.

#### **CHAPTER 5. CONSULTATIONS AND DISCLOSURE**

#### 5.1 Consultations

- 93. Public consultations regarding the proposed Project were carried out preliminary during design preparation in July 2015. Public consultations were conducted in Aktobe and Atyrau oblasts to provide key information on proposed Project with a special focus on LAR impacts and issues. Three public consultations were carried out in July 2015, including consultation in Shubarkudyk and Karaulkeldy communities (Aktobe oblast) carried out on July 21, 2015 and consultation in Sagiz community (Atyrau oblast) that took place on July 22, 2015. Overall, more than 130 participants attended three public consultations, including representatives from state entities, owners/users of lands/property and businesses located nearby the project road, and civil society (scans of registration lists are provided in the Annex E and photographs are available in the Annex F). The information brochure summarizing the LAR approaches was developed and distributed during the public consultations. The CoR, JSC «NC KazAutoZhol», Akimat representatives and PPTA resettlement / social development consultants also took part in consultations.
- **94.** The representatives of regional branches of JSC «NC KazAutoZhol» delivered a presentation on engineering and technical details of the proposed road reconstruction and provided information on preliminary design solutions related to road section located in respective oblast. Further on the presentation on presentation on land acquisition and resettlement approaches has been provided, including information of on relevant legislation and approaches, details of entitlements and compensation, grievance redress mechanism, roles and responsibilities of entities involved in LAR activities, as well as ongoing LAR activities and next steps.
- **95.** Attendees actively participated in the discussion. Questions and comments revolved around details of the project activities, including schedule of construction activities, opportunities for jobs, information on the process of land acquisition, etc. Representatives of regional branches of JSC «NC KazAutoZhol» and PPTA resettlement / social development consultants responded to the questions and provided clarifications.
- **96.** In addition to public consultations, separate meetings were carried out by PPTA resettlement / social development consultants with representatives of relevant Akimats and other state entities, as well as discussions were held with heads of peasant farms and representative of roadside business.

Table 10. Summary Consultation Matrix

Date	Location	Participants	Key Issues Discussed
21 July 2015	Shubarkudyk community, Temir rayon of Aktobe oblast	Representatives of the JSC «NC KazAutoZhol», Akimat of Temir rayon, PPTA resettlement / social development consultants, public	Presentation of preliminary design information on the road section. Presentation and discussion of land acquisition and resettlement approaches and issues, ADB resettlement requirements, entitlements for compensation, grievance procedures, data collection and other LAR processes, monitoring activities.
21 July 2015	Karaulkeldy community, Baiganin rayon of Aktobe oblast	Representatives of the JSC «NC KazAutoZhol», Akimat of Baiganin rayon, PPTA resettlement / social development consultants, public	Presentation of preliminary design information on the road section. Presentation and discussion of land acquisition and resettlement approaches and issues, ADB resettlement requirements, entitlements for compensation, grievance procedures,

Date	Location	Participants	Key Issues Discussed
			data collection and other LAR processes, monitoring activities.
22 July 2015	Sagiz community, Kzylkoga rayon of Atyrau oblast	Representatives of the JSC «NC KazAutoZhol», Akimat of Kzylkoga rayon, Akimat of Sagiz community, PPTA resettlement / social development consultants, public	Presentation of preliminary design information on the road section.  Presentation and discussion of land acquisition and resettlement approaches and issues, ADB resettlement requirements, entitlements for compensation, grievance procedures, data collection and other LAR processes, monitoring activities.

#### 5.2 Disclosure of information

- **97.** Public information brochure that summarized LAR approaches was prepared in English, Russian and Kazakh languages and distributed during consultations and discussions (brochure is presented in Annex D).
- 98. The LARP document will be translated into the Russian and Kazakh languages and presented to DPs as well as disclosed on the website of the Committee of Roads. Copies of the LARP will be distributed to the JSC "NC KazAutoZhol", Akimats of Aktobe and Atyrau Oblasts, Akimats of Temir and Baiganin rayons of Aktobe oblast, and Akimats of Kzylkoga and Makat rayons of Atyrau oblast, Akimats of Shubarkudyk, Karaulkeldy, Sagiz, Mukur communities, etc. The DPs can approach any of the above akimats and obtain copies of LARP. In addition public consultations will be arranged and carried out in every affected community to inform the population on project details, as well as explain details on entitlements and compensation, grievance redress, LAR related processes to DPs. The LARP in English will likewise be submitted for uploading to the ADB website.

#### **CHAPTER 6. GRIEVANCE REDRESS MECHANISM**

**99.** Complaints consideration procedures aim to provide an effective and systematic mechanism for the Project in responding to queries, feedbacks and complaints from affected persons, other key stakeholders and the general public.

#### 6.1 Levels and Procedure for Grievance Redress

- **100.** The Grievance Redress Mechanism (GRM) is available to people living or working in the areas impacted by the project activities. Any person impacted by or concerned about the project activities has the right to participate in the GRM, should have the easy access to it, and be encouraged to use it. The proposed GRM does not replace the public mechanisms of complaint and conflict resolution envisaged by the legal system of the RoK, but attempts to minimize use of it to the extent possible.
- **101.** Overall responsibility for timely implementation of GRM lies with the CoR and JSC «NC KazAutoZhol» supported by teams of consultants, such as Project Management Consultant (PMC), Construction Supervision Consultants (CSC) involved in managing and supervising the civil works and other activities under the investment program, while Construction Contractors (CC) undertake the actual civil works. Relevant oblast, rayon and community Akimats, who are mandated by law to perform grievance redress related tasks, and mediators / non-governmental organizations (NGO), who are involved in facilitating amicable resolution of grievances are also included in GRM.
- **102.** This GRM envisages two levels of grievance resolution for the road sector projects implemented under the supervision of the CoR: Grievance Redress Committees (GRC) at regional (oblast) and central (Astana) levels in accordance with the Guideline on Grievance Redress Mechanism on Environment and Social Safeguards for Road Sector Projects approved by the CoR in August 2014 (GRM Guideline). GRCs are usually composed of members nominated from CoR, Akimats, JSC «NC KazAutoZhol», PMCs, CSCs, CCs. GRCs at regional and central levels are chaired by the Heads responsible for the overall operation of GRM and its efficient and timely implementation, while the Coordinators are responsible for involving the relevant parties and coordinating the works of GRCs at regional/central levels.

## 6.1.1 GRM: Regional (Oblast) Level

- **103.** At the first stage, the resolution of grievance will be attempted through GRC at regional level through the following steps.
- **104.** *Grievance registration*: complainants or concerned individuals can visit, call or send a letter or e-mail or fax to community Akimat, grievance focal point at CCs and PMC, GRC Coordinator at JSC «NC KazAutoZhol» regional branch. Receipt of grievances lodged in person, via phone, through a letter or e-mail or fax will be acknowledged. GRC at the regional level also considers the anonymous complaints, in case the complainant refuses to provide contact details or no contact information is available in the grievance received by e-mail / mail / fax. Grievances will be recorded in a standard format, provided in the Annex G.
- **105.** *Grievance processing*: Queries and complaints that are clarified and resolved at the intake point are closed immediately. Cases requiring further assessment and action are considered by the GRC at regional level. The GRC at regional level: (i) holds meetings on bi-monthly basis, however special ad hoc meetings can be arranged, as needed; and (ii) discusses the grievance case within ten working days and recommend its settlement to parties. GRC Coordinator at regional level circulates relevant information among the members of GRC,

prepares Minutes of GRC meeting and progress reports, and ensures that actions and decisions are properly documented.

- **106.** Feedback provision: Receipt of grievances lodged in person or via phone will be acknowledged immediately. Receipt of grievances received through a letter or e-mail or acknowledged through a letter / e-mail / fax within 3 working days upon receipt by GRC coordinator at regional level. In case the grievance is not related to project activities or impacts generated due to the project implementation and cannot be considered under this GRM Guideline, the feedback will be provided to the complaining party specifying to which entity (community / rayon / oblast level Akimat, as relevant) it has been forwarded.
- **107.** If grievance was resolved at regional level, the complaining party will be informed of the outcome. If grievance was not resolved at the regional level and was passed to the GRC at the central level for consideration and resolution, appropriate information will be provided to the complaining party, including the date when the case was passed to GRC at the central level and the date by which the outcome at the central level is expected.
- **108.** In case of anonymous complaints, the printed response will be posted at the information board of the JSC «NC KazAutoZhol»'s respective regional branch, as well as at the information board of the relevant Akimat, so as the complaining party can approach and review the feedback.

#### 6.1.2 GRM: Central Level

- **109.** Following unsuccessful consideration of grievance by GRC at the regional level, complaint resolution will be attempted at a central level through following steps.
- **110.** *Grievance processing*: If grievance cannot be resolved by the GRC at the regional level, it will be forwarded for consideration by the GRC at the central level, including all relevant documents. The GRC at central level: (i) holds meetings on monthly basis, however special ad hoc meetings can be arranged, as needed; and (ii) discusses the grievance case within twenty working days and recommend its settlement to parties. GRC Coordinator at central level circulates relevant information among the members of GRC, prepares Minutes of GRC meeting and progress reports, and ensures that actions and decisions are properly documented.
- **111.** Feedback provision: If the grievance was resolved, the complaining party will be informed on the outcome of grievance resolution. If grievance was not resolved by the GRC at central level, appropriate information will be provided to the complaining party, including details why the case was not resolved, as well as recommendation to seek for resolution through the RoK legal system.
- **112.** For anonymous grievances or in cases when the complainant refused to provide contact details, the information on status of grievance redress and outcomes of resolution process will be posted on the information boards of relevant regional branch of JSC «NC KazAutoZhol» and relevant community / rayon / oblast Akimats.

### 6.1.3 GRM: Legal System

- **113.** If after the intervention and assistance from the GRCs at both regional and central levels, no solution has been reached, and if the grievance redress system fails to satisfy the complaining parties, the case will be referred to the court for resolution in accordance with the RoK legislation.
- **114.** In the meantime, it should also be emphasized that the GRM Guideline does not limit the right of the complaining party to submit the case to the court of law in the first stage of grievance process.

#### 6.2 Grievance Focal Points

**115.** DPs or other concerned individuals may visit, call or send a letter or fax to GRC at the regional level for Aktobe and Atyrau Oblasts.

#### GRC Contact Details in Aktobe Oblast (Regional Level):

Aktobe regional branch of JSC «NC KazAutoZhol»

Address: 89 Maresyev str., Aktobe

Phone: 8 (7132) 55-50-15, 54-76-29, 54-98-838

Fax: 8 (7132) 54-65-71

E-mail: a.muhanbetkaliev@kazautozhol.kz

Akimat of Aktobe Oblast

Address: 40 Abylkhayir khan ave., Aktobe

Phone: 8 (7132) 56-77-82 E-mail: info@akto.kz

Akimat of Bayganin Rayon

Address: 36 Konaev str., Karaulkeldy community, Bayganin Rayon

Phone: (8-71345) 2-28-74 E-mail: baiganin@akto.kz

Akimat of Temir Rayon

Address: Zheltoksan str., Shubarkudyk community, Temir Rayon

Phone: (8-71346) 2-24-95 E-mail: temir@akto.kz

#### GRC Contact Details in Atyrau Oblast (Regional Level):

Atyrau regional branch of JSC «NC KazAutoZhol»

Address: 5 Isatay str., Atyrau

Phone: 8 (7122) 29-06-77, 29-06-75

Fax: 8 (7122) 29-01-49

E-mail: a.dyusenov atrfil@mail.ru

Akimat of Atyrau Oblast

Address: 77 Ayteke Bi str., Atyrau

Phone: 8 (7122) 354-092

E-mail: atyrau\_akimat@global.kz

Akimat of Kzylkoga Rayon

Address: 4 Abay str., Miyaly community, Kzylkoga Rayon

Phone: (8-71238) 2-13-37 E-mail: kizilkoga\_akimat@mail.ru

Akimat of Makat Rayon

Address: 1 Tsentralnaya square, Makat community, Makat Rayon

Phone: (8-71239) 3-03-99 E-mail: makatorg@mail.ru

### **116.** At the Central GRC the key persons are:

Head of GRC: Kalymov E Head of Department of Investment Projects Implementation;
Coordinator of GRC: Akhmetov B Leading Specialist of Department of Investment Projects Implementation;
Coordinator of GRC: Ibrayeva D Leading Specialist of Department of Projects Preparation.

## **GRC Contact Details (Central Level)**:

Address: 32/1 Kabanbay Batyr ave., Astana, 010000, Kazakhstan Committee of Roads,

Ministry of Investments and Development of the Republic of

Kazakhstan Tel: +8 (7172) 75-46-41 E-mail: a.karymbaeva@mid.gov.kz

#### 6.3 Disclosure of the Grievance Process

**117.** The complaints resolution process for this LARP was and will continue to be disseminated through information brochures and posted to the community / rayon / oblast Akimats and the EA (or regional level representative of the EA). Grievance redress mechanism will also be presented during the public consultations and informal meetings at Project area during preparation of final LARP, during its implementation and later during civil works. The information of grievance resolution will be summarized in EA/CoR progress reports to be submitted to ADB.

### CHAPTER 7. COMPENSATION, RELOCATION, AND INCOME RESTORATION

#### 7.1 Compensation for Leased Lands

118. The proposed project affects lands leased on both short-term and long-term agreements. Both short-term and long-term leased lands are used for agricultural purposes. According to the Entitlement and Compensation Matrix, preference should be given for land-for-land compensation with plots of equal productivity to the plots lost. In the meantime if the land is not available the provision of compensation reflecting terms of lease and impacts shall be made. According to the discussions with respective Akimats there are land plots of equal productivity available to be provided to the DPs. In the meantime, to facilitate LARP finalization, further negotiations and LARP implementation, the assessment of compensation for affected parts of the leased land plots was made by the independent licensed valuator involved by the CoR. Table 11 below provides the summary information on leased land plots and estimated compensation.

Table 11. Preliminary valuation of affected leased lands

Purpose of leased land plot use	Unit cost per ha, KZT	Area acquired, in ha	Calculated compensation, in KZT
Short-term lease			
Agricultural	25	13.80	345.00
Long-term lease			
Agricultural	25	138.24	3456.00
Total		152.04	3,801.00

#### 7.2 Compensation for trees and plants

**119.** Compensation to users of affected agricultural lands also includes compensation for perennial plants. Based on the assumptions made by valuators while assessing impact of the proposed project the estimated amount of agropyron perennial plants was defined. It was assumed that all the leased land plots affected by the Project have wild agropyron plant naturally growing on them. Table 12 below shows the computation of compensation for agropyron plants growing on 11 land plots leased by 11 legal entities.

Table 12. Estimated valuation of affected perennial plants

Perennial plant	Unit cost per ha, KZT	Area acquired, in ha	Calculated compensation, in KZT
Wild Agropyron	1,300.00	152.04	197,652.00
Total	1,300.00	152.04	197,652.00

#### **CHAPTER 8. INSTITUTIONAL FRAMEWORK**

**120.** The preparation, implementation, monitoring and evaluation of LARP require adequate organizational and institutional support. This section describes the tasks of various units in LAR-related activities.

#### 8.1 Committee of Roads

- **121.** EA/CoR through the respective Akimats supported by JSC «NC KazAutoZhol» has the overall responsibility for LARP preparation, implementation, financing, reporting and evaluation. The CoR will: (a) appraise and approve the LARP prior to submitting to ADB; (b) make decisions related to the land acquisition and compensation of affected people; (c) steer government units and Akimats involved in land acquisition, plot allocation and complaint handling/grievance resolution; (d) ensure that sufficient budget is provided for compensation, support and resettlement activities; (e) ensure compliance of land acquisition and resettlement activities with the approved LARP; and (f) engage consultant(s) to conduct of LARP monitoring/evaluation activities.
- 122. The CoR is also responsible for ensuring cross-agency coordination and liaison with relevant state agencies involved in implementation of all LAR tasks, making high-level decisions, including resolving DP grievances and facilitating court processes. With regard to grievance redress, the CoR will be responsible for establishing and ensuring the operation of the Grievance Redress Committee(s). The CoR is responsible for safeguards implementation and compliance with the loan agreement and all relevant safeguard documents. The safeguard specialist of the CoR will be responsible for supervision and monitoring of land acquisition and resettlement relatd issues, including LARP preparation and implementation.

#### 8.2 JSC «NC KazAutoZhol»

Day-to-day coordination of implementation of LAR activities will be the responsibility of the JSC «NC KazAutoZhol». A focal point on LAR issues within the JSC «NC KazAutoZhol» will be responsible to provide support and coordinate the preparation and implementation of the final LARP for the Project. This focal point shall report to the Director of the JSC «NC KazAutoZhol» and his/her duties will include but not limited with the following:
Provide support during census, socio-economic survey of the DPs and valuation of the land / property to be taken;
Coordinate with the appropriate state agencies to provide all needed documentation and data required for LARP preparation and finalization;
Follow up and provide support to respective Akimats during drafting and adoption of the decree on land/property acquisition for project purposes;

Follow up and provide support to respective Akimats during notification of DPs on upcoming land/property acquisition, further negotiation and signing of agreements;
 Coordinate activities of the Grievance Redress Committees established at regional

 Coordinate activities of the Grievance Redress Committees established at regional level, ensure their proper function and reporting;

Follow up with receiving, recording, resolving and reporting of grievances related to land acquisition process and other aspects of the Project;

☐ Provide support during monitoring activities.

**124.** JSC «NC KazAutoZhol» will also be supported by PMC and CSC, which will have the necessary specialists to handle LAR and environmental issues related to the project.

#### 8.3 Akimats

125. Although CoR / JSC «NC KazAutoZhol» will take the role in coordinating implementation of the LARP, the Akimats of Temir and Baiganin rayons of Aktobe oblast, and Akimats of Kzylkoga and Makat rayons of Atyrau oblast play central roles in DPs consultation, issuance of decrees, grievance resolution and in the provision of alternative land leases for long-term leaseholders, allocation of LAR budgets and paying the compensation. Akimats issue the decrees on land acquisition for state needs as well as are in charge of initiation of the LAR process and informing of the DPs. Akimat also coordinate the works on valuation in case of assets and/or business loss. Akimats will also cover expenses related to re-registration of land plots from local/rayon budgets, as well as associated administrative and bank operation related costs. In particular the functions of Akimats with respect to LAR activities will be coordinated by the focal point on LAR issues and will include but not limited with the following:

Aktobe and Atyrau oblasts (e.g. NPTsZem, Justice Department), and respective Akimats;
Follow up with drafting and adoption of the decree on land/property acquisition for project purposes;
Follow up with notification of DPs on upcoming land/property acquisition;
Provide support during census, socio-economic survey of the DPs and valuation of the land / property to be taken;
Prepare documents for negotiation of compensation with the DPs;
Prepare documents for formalizing agreements with DPs and processing of compensation payments;
Disclose the LARP and the information brochures;
Plan and manage LARP implementation and the distribution of compensation;
Facilitate the work of project consultants;
Follow up with expropriation cases;
Facilitate conduct of field surveys, and re-registration of the remaining portions of the DPs land plots;
Coordinate with the appropriate state agencies to provide all needed documentation and ensure prompt allocation of LAR budgets to the DPs;
Assist in receiving, recording, resolving and reporting of grievances related to land acquisition process and other aspects of the Project;
Assist in facilitating discussions and agreements among DPs and other adjacent land users for land swapping and land reconsolidation;
Assist DPs who may wish to reclassify the remaining portions of their plots that are no longer viable for continued agricultural activities;
Facilitate the conduct of field surveys, and re-registration of the remaining portions of the DPs lands;
Monitor/supervise the temporary land acquisitions done by contractors engaged for the Project;
Provide support during monitoring activities.

### **8.4 Project Management Consultant**

**126.** The PMC will assist the JSC «NC KazAutoZhol» in carrying out the duties related to finalization, implementation, supervision, monitoring and evaluation of LAR activities. PMC staff will include a full time national specialist to be responsible for LAR tasks and monitoring activities. In addition, a person responsible for community liaison and a grievance redress can be involved by PMC, if needed, to ensure communication with DPs and stakeholders, as well as grievance resolution. In particular, the PMC's assistance to CoR will include but not limited with the following:

Ensure that Akimats have properly implemented the LARP before construction starts,
ensure that CCs take full responsibility for implementing the LAR activities related with
temporary impacts during the civil works;
Implement immediate remediation for any non-compliance with the LARP;
Provide support during monitoring activities;
and CoR on LAR issues and grievance redress;
Provide appropriate reporting on LAR.

#### **8.5 Construction Supervision Consultant**

127. The CSC will support EA/CoR, JSC «NC KazAutoZhol», regional level representative of the EA/CoR and will coordinate with the PMC to ensure that all the LAR activities and fully completed prior to the commencement of civil works. The CSC will also ensure that CCs properly undertook all necessary measures in case of any temporary land acquisition and provide details in the monthly progress reports. The CSC will be responsible for implementation of LAR internal monitoring and preparation of internal monitoring reports. The CSC will participate in grievance redress during project implementation. One of the main responsibilities of the CSC will include provision of guidance and monitoring of Contractors' compliance with stipulated measures to mitigate, enhance for social and environmental impacts related to implementation of the Project. CSC staff will include a full time national specialist to be responsible for LAR tasks and monitoring activities.

### 8.6 Other Agencies and Institutions

128.	Several	other	institutions	will	take	part	in	the	preparation	and	implementation	of	LAR
activ	ities. The	ese are	<b>)</b> :			•			•		·		

- □ GoK will participate in financing the compensation for land / property acquisition and resettlement. On behalf of the GoK the Ministry of Finance will also sign the loan agreement with ADB for this project;
- □ Local Courts. The court system will be involved in LAR process in case the agreement is not reached between GRC and the owner/user of the affected land plot / property. The RoK court system has a pyramidal hierarchy and includes (i) district (rayon) courts; (ii) regional courts; and (iii) Supreme court of the RoK. Meantime the trial process has the following steps: (i) Court of First Instance; (ii) Appeal Court; (iii) Cassation Court; and
  - (iv) Supreme Court. In case of expropriation issues Akimats shall rely on the court system, which based on due legal process will review the expropriation cases, carry out a hearing and decide whether the land / property can be expropriated and at what price;
- Independent Valuators. These will be accredited / licensed private firms hired by Akimats / design consultants / CoR / JSC «NC KazAutoZhol» to evaluate the affected assets subject to acquisition / expropriation.

#### 8.7 ADB

- **129.** Besides carrying out the periodic supervision of the Project, ADB will review LARP and clear contract awards signing and initiation of civil works, and reviews LAR monitoring progress and results.
- **130.** During inception activities ADB will arrange a capacity building activities, such as provision of intensive training and orientation on safeguards, including LAR related topics with participation of EA/CoR, JSC «NC KazAutoZhol», relevant Akimats, design consultants, CSC and CC to ensure awareness and proper understanding of ADB requirements and further implementation of project LAR activities in compliance with LARP provisions and ADB SPS

requirements. These trainings shall take place before finalization of the detailed design to ensure that all the relevant LARP related issues are taken into consideration during finalization of detailed design, as well as later before implementation of the final LARP to ensure tht all relevant parties involced in LARP implementation clearly understand steps of implementation process and respective responsibilities.

**131.** Figure 3 below, shows the LAR implementation arrangements and relations among various stakeholder agencies involved in the LAR activities for the Project.

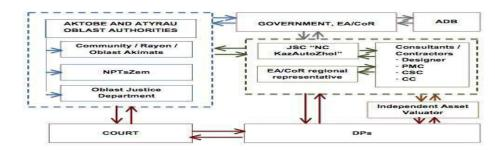


Figure 3. LARP Implementation Arrangements

#### **CHAPTER 9. RESETTLEMENT BUDGET AND FINANCING**

132. The GoK / Akimats of Temir and Baiganin rayons of Aktobe oblast, and Akimats of Kzylkoga and Makat rayons of Atyrau oblast are responsible for all land acquisition costs associated with the implementation of the LARP. A budget of approximately KZT 2,016,798.03 (USD 10,782.13) will be allocated for all LARP implementation activities for the Project 21. This includes the cost for compensation of losses, re-registration of remaining land plots, registration on new land plots, as well as all associated administrative and bank operation related costs. The budget breakdown is shown in Table 13.

Table 13. Land acquisition and resettlement budget

	Particulars/Items	Number of DPs	Quantity	Estimated Budget (KZT)	Estimated Budget (USD)
1	Compensation for leased lands	11 LE	152.04 ha	3,801.00	20.32
2 Compensation for perennial plants (152.04 ha on 11 plots)		11 LE	152.04 ha (covered by wild agropyron plant)	197,652.00	1,056.68
3 Registration of DPs new land plots or re-registration of existing land plots, notary verification and registration of new/revised lease agreements, bank account opening and bank related charges		11 LE	51 units (assuming some of the land plots might be split in parts, as well as re- registration of state owned plots)		8,724.94
То	tal			1,833,453.00	9,801.94
Со	ntingencies (10%)			183,345.30	980.19
То	tal + Contingencies			2,016,798.03	10,782.13

<sup>21</sup> It shall be noted that the budget provided in the draft LARP is tentative and will be precisely defined during the preparation of the final LARP.

#### **CHAPTER 10. IMPLEMENTATION SCHEDULE**

#### 10.1 General

- **133.** The time for implementation of resettlement plan is scheduled as per the overall Project preparation and implementation The tentative schedule for LARP finalization and implementation provided below is subject to modification depending on the progress of the Project activities, including preparation of final design. CoR and respective Akimats will ensure proper implementation of LAR activities.
- **134.** Final design for the project road is expected to be available by end of September 2015, while CC for the civil works is expected to mobilize in March-April 2016. The LARP needs to be fully implemented and evaluated by the end of 2015. In best case scenario implementation is expected to take about 2 months from the after issuance of the decrees on land acquisition for state needs, including finalization of LARP, its approval, negotiation, compensation payments, re-registration / registration of plots and monitoring. However if there are court processes, implementation of LARP for such DPs may take up to one year.

## 10.2 LARP Preparation Phase

**135.** This draft LARP is prepared under the PPTA for CAREC Corridors 1 and 6 Connector Road (Aktobe-Makat) Improvement Project. DPs and affected assets were identified based on preliminary information made available by design consultants «Gazdorproject» LLP and «Kustanaidorproject» LLP. The final design is expected to be available in autumn of 2015 and the final impacts will be precisely defined based on that. Based on the final design and identified impacts, and Land Use Plan will be developed by the NPTsZem for Aktobe and Atyrau oblasts in close collaboration with CoR, and the Akimats of Temir and Baiganin rayons of Aktobe oblast, and Akimats of Kzylkoga and Makat rayons of Atyrau oblast will issue decrees on land acquisition for state needs, and final LARP will be developed. Upon the approval, the final LARP should be disclosed.

## 10.3 LARP Implementation Phase

- **136.** Upon the approval of the final LARP, all the arrangements for fixing the compensation and the disbursement have to be done. Akimats will be responsible for LARP implementation with support from CoR and JSC «NC KazAutoZhol». Internal monitoring will be the responsibility of CSC (or if not engaged yet, the PMC or JSC «NC KazAutoZhol») and will start early during the Project when implementation of final LARP starts and will continue till the completion of the Project.
- **137.** Table 14 shows the activities involved in the LARP preparation, finalization and implementation and the agencies/units involved.

Table 14. LARP preparation, finalization and implementation process

No.	Work Description	Responsible Agency
A. LA	ARP Preparation	
A1	Akimats' decrees and notification of DPs	Akimats of Temir and Baiganin rayons of Aktobe oblast, and Akimats of Kzylkoga and Makat rayons of Atyrau oblast
A2	Detailed surveys (census, socio-economic survey and	PPTA resettlement / social

## CAREC Corridors 1 and 6 Connector Road (Aktobe–Makat) Improvement Project (RRP KAZ 48424)

No.	Work Description	Responsible Agency
	valuation, as needed)	development consultants, design consultants, CoR, Akimats, independent licensed valuators
А3	Public consultations	CoR, Akimats, JSC "NC KazAutoZhol", PPTA resettlement / social development consultants
A4	Final LARP drafting	PPTA resettlement / social development consultants (with support of design consultants, CoR, Akimats, JSC "NC KazAutoZhol")
A5	Final LARP review / approval / disclosure	CoR / ADB
A6	No objection to signing of civil works contract	ADB
B. LA	ARP Implementation	
B1	Signing of agreements	Akimats of Temir and Baiganin rayons of Aktobe oblast, and Akimats of Kzylkoga and Makat rayons of Atyrau oblast / CoR
B2	Registration of new plots / re-registration of plots	Akimats of Temir and Baiganin rayons of Aktobe oblast, and Akimats of Kzylkoga and Makat rayons of Atyrau oblast
В3	Monitoring	SCS / PMC / CoR
B4	Issuance of Notice to Proceed for civil works is issued	ADB

Table 15. Schedule for LARP Implementation

Milestones/Activities			2015			2016						
	Aug	Sep	Oct	Nov	Dec	Jan	Feb	Mar	Apr	May	Jun	K
A. Final LARP Preparation, Approval and Disclosure												•
A1. Final LARP drafting			Į.									
A2.Detailed surveys (census, socio- economic survey, valuation)		-										
A3. Final LARP review / approval / disclosure												
A4. Signing of civil works contract												
B. Final LARP implementation					Į.					L		
B1. Signing of agreements												
B2. Registration of new plots / re-registration of plots												
B3. Monitoring		9								45		
B4. Issuance of Notice to Proceed for civil works												
Start of civil works												
Compensation of temporary impacts during civil works												

#### **CHAPTER 11. MONITORING AND EVALUATION**

- **138.** The LARP implementation will be subject to monitoring. Results of the monitoring will be used as basis for issuance of Notice-To-Proceed (NTP) to the CC(s) in project road sections with LAR impacts.
- 139. The primary objective of monitoring is to identify as early as possible progress on LARP implementation achieved and the cause(s) of constraints so that arrangements in LARP implementation can be adjusted. Monitoring is important because LARP implementation is often the critical path for any project where civil works are involved, due to issues on land acquisition, compensation and resettlement that may cause delay in civil works. The early identification of the causes of delay will enable the CoR (with support from individual consultants), JSC «NC KazAutoZhol», Akimats, PMC and CSC to prepare the mitigating measures during LARP implementation. For the project the mechanisms of internal monitoring by CSC in collaboration with PMC and CoR will be used.
- **140.** All activities in LAR are time bounded. CC and CSC will routinely perform internal monitoring of LAR activities with results to be reported to CoR and ADB every six months, but may be requested quarterly depending on scale and significance of impacts. Related information will be collected from the field to assess the monthly progress and results of implementation, and to adjust the work program, when necessary. Indicators subject for integrated internal monitoring will be those related to process and immediate outputs and results, such as the following: (i) disclosure, information campaign and consultations with DPs and stakeholders; (ii) payments of compensation on lands and affected assets; (iii) provision of alternative land leases; (iv) re-registration / registration of plots; and (v) restoration of living standards.
- **141.** The preceding indicators will be monitored monthly by applying the following approaches: (a) review of DMS for all DPs; (b) consultations and informal interviews with DPs; (c) in-depth case studies; (d) sample survey of DPs; (e) key informant interviews; and (f) public meetings with people in the villages traversed by the Project road.
- **142.** In case of significant resettlement impacts or any unanticipated impacts, the corrective action plan should be prepared approved and disclosed before the EA/CoR can proceed with implementation of the specific project components for which LAR impacts were identified.
- **143.** Monitoring will be carried out during LARP implementation and will be concluded after the LARP is fully implemented, which will be the basis for MID's request to ADB for its "no-objection" for the award of civil works contract.

## **ANNEXES**

## ANNEX A. LIST OF DISPLACED PERSONS AND AFFECTED LAND PLOTS / PROPERTY

No DP	Displaced Person	Location of leased land plot	Purpose of land use	Land use right	Total area of the land plot (ha)	Area of the affected part of the land plot (ha)	Market cost of the affected land plot, KZT	Compensation for agropyron, KZT
1	Zhuldyz peasant farm	Temir rayon	Agricultural, pasture	Lease for 49 years	1820.00	0.80	20.00	1,040
2	Kukzhan M. peasant farm	Baiganin rayon	Agricultural, pasture	Lease for 49 years	1000.00	6.37	159.35	8,284
3	Edilbay-Baiganin LLP	Baiganin rayon	Agricultural, pasture	Lease for 49 years	3000.00	26.37	659.35	34,286
4	Sayak peasant farm	Baiganin rayon	Agricultural, pasture	Lease for 49 years	560.00	6.82	170.50	8,866
5	Kosbol peasant farm	Baiganin rayon	Agricultural, pasture	Lease for 49 years	1300.00	14.07	351.70	18,288
6	Akanseri peasant farm	Baiganin rayon	Agricultural, pasture	Lease for 49 years	1000.00	16.46	411.50	21,398
7	Nurlybek peasant farm	Baiganin rayon	Agricultural, pasture	Lease for 5 years	1000.00	13.80	345.00	17,940
8	Tilektes peasant farm	Baiganin rayon	Agricultural, pasture	Lease for 49 years	1000.00	8.32	207.95	10,813
9	Zheksebay S. peasant farm	Baiganin rayon	Agricultural, pasture	Lease for 49 years	1520.00	9.70	242.60	12,615
10	Bobek peasant farm	Baiganin rayon	Agricultural, pasture	Lease for 49 years	3400.00	19.38	484.50	25,194
11	Kosay-ATA peasant farm	Baiganin rayon	Agricultural, pasture	Lease for 49 years	2000.00	29.94	748.50	38,922

## CAREC Corridors 1 and 6 Connector Road (Aktobe–Makat) Improvement Project (RRP KAZ 48424)

TOTAL:	17600.00	152.04	3,800.95	197,646.80

#### ANNEX B. SOCIO-ECONOMIC SURVEY FORM

# CAREC CORRIDORS 1 AND 6 CONNECTOR ROAD (AKTOBE-MAKAT) IMPROVEMENT PROJECT

#### SOCIO-ECONOMIC SURVEY QUESTIONNAIRE

	Questionnaire ID:
Hello! My name is	. The Government of Kazakhstan applied for the support
from the Asian Development Bank to development. Within the framework of the project section of the road We're carrying out survey project. The main goal of our interviews is proposed route, as well as the perception of	op a project on improvement of the road section Aktobe – it is planned to rehabilitate approximately 300 km long ey amongst the people affected by the road improvement to study the situation on roads and transport along the population about the proposed project. Your answers and nent. Any information you will provide to us will be used to
A. QUESTIONNAIRE PASSPORT A1. Place of the survey:	
A2. Date of the survey: July 2015 A3. Name of the interviewer:	
B. INFORMATION ABOUT RESPONDE B1. Full name of household head:	
B2. Sex: Male Female B3. District:	_
B4. Address, phone:	_

B5. Information on household members:

Before we start our this section, I would like to explain the exact meaning of the word "household", which we are going to use often during our conversation. I mean that household is made of people who live permanently in your house and share your household expenditures, at least those related to nutrition. Let us talk about your household. <u>Please start from yourself</u> (household head should be the first in the table) and name all members of your household, including small children, and also those who live in your house and share his or her income and expenditures with your household.

INTERVIEWER: FILL THE TABLE STARTING FROM THE RESPONDENT

Order No	Name	Gender: 1- male 2 - female	g a at last birthday); children under YE L = e s the 1 AR D 0	Adults  1 — did not complete school (have no school certificate) 2 — secondary education 3 — completed specialized secondary, vocational education (vocational technical school, specialized vocational technical school, technical college, lyceum, college) 4 — completed higher education, postgraduate education, etc.  Children, schoolchildren and students 5- preschool child 6 — child under 16 years old, who neither attend educational establishments, nor have employment 7-school student 8- student of lyceum, college 9 — student of higher educational establishment (full time course student)	Basic occupation  1 – preschool child  2 – school student  3 – child under 16 years old, who neither attend educational establishments, nor have employment  4 – student of lyceum, college  5 – student of higher education or postgraduate student (full time students)  Permanent employment (including those who are on childcare leave):  6 – in budget-funded organization or institution (healthcare, education, administration, enforcement institutions, etc.)  7 – in the private or state-owned enterprises (transport, construction, industry, telecommunications, etc.)  Owning private business:  8 – Patented entrepreneurship  9 – Registered as legal entity  10 – Unregistered business  Self-employed  11 – Self employed in trade and commerce  12 – Self employed in agriculture  Unemployed  13 – Officially registered as an unemployed person  14 – Unregistered unemployed, seeking employment and ready to accept employment immediately  Other categories  15 – Unemployed and do not seek employment for any reason  16 – Retired	Additional job/ employment  1- have 2 - do not have
					17 – Disabled registered with social security authorities - only 18 years old and above 18 – disabled children between 16 and 18 years old	
1					your su	
2						
3						
4						
5						
6						
7						
8						
9						
10						

## **B6.** Land and asset ownership

Land	
Total area of land plot, sq.m	
Area of cultivated land, sq.m	
Area of uncultivated land, sq.m	
Crops being cultivated (mention)	
Yield, kg	
Building/structure	
Total area of building, sq.m.	
Residential area of building, sq.m	
Non-residential area of building, sq.m	

## B7. Land type

Type of the land	
Residential land	
Commercial land	
Agricultural	
Other	

## B8. Information on the structures that belong to the household head

	Type of structure	Materials (concrete, bricks, clay, etc.)	Number of stores	Number of rooms	Has water supply/ wastewater?	Has gas supply?	Has electricity?	Has phone line?	Year built
ĺ									
ſ									

## B9. Other assets owned by your family

Asset	Quantity
Real property	
Car	
Trading and Business	
Construction equipment	
Agricultural equipment	
Livestock / animals by type	
Other (please specify)	

# B10. Family members who generate income (specify all of them including pensioners)

Member's name (father, mother, son, daughter etc.)	Income source (salary -1, pension-2, other income (mention)	Monthly income, in KZT

## B11. Information on family expenditure (for month of June 2015)

L	
Item of Expenditure	Amount in KZT
Food	
Clothing	
Gas	
Electricity	
Water	
Dwelling house and other accommodation	
Gasoline, fuel	
Medical/health	
Education	
Household appliances/utensils	
Telephone	
Transport expenses	
Payment of loan/credit	
Maintenance cost of household structures and equipment	
Smoking	
Alcohol	
Entertainment	
Other (if any)	
TOTAL	

## B12.Information on family income (for month of June 2015)

Source of Income	Amount in KZT
Salary	
Trade/Business	
Allowance	
Pension	
Renting light vehicles (car, van)	
Renting heavy vehicles (bus, minibus, lorry, tractor)	
Interest (bank deposit, money lending)	
Rent of land or real assets	
Household products	

Horticulture	
Herding / Livestock	
Other (specify)	
TOTAL	

## B13. Does your household income level vary during the year? Answer # [ ]

higher in summer 1 higher in winter 2 same all year round 3

## B14. Please indicate your family borrowings during the last 12 months

No	Name of borrowing family member	Name of source (institution or private	Amount taken, KZT	Amount returned, KZT	Balance, KZT
1					
2					
3					
4					
5					
TOT	AL				

## B15. What illness did you and your family members experience during the last 12 months?

# B16. Did you and your family members apply for medical service to a hospital, out-patients' clinic or maternity hospital during the last 12 months?

Family member	Illness	Medical institutions you applied to

## B17. Are there members of your family who work in locations outside the Aktobe / Atyrau Oblast?

1.Yes [ ] 2. No [ ]

## If "Yes", please fill in the following:

Name	Type of work (agriculture, industry, construction, trade and business, other.)	Location of work (region/city in Kazakhstan, CIS, foreign countries (specify where)	Frequency and duration of work (shift team, permanent, years?)	Monthly income of this member, in KZT

## B18. What ethnicity do you consider yourself belonging to?

1	Kazakh	1
2	Russian	2
3	Other (please specify)	3
4	Other (please specify)	4
5	Other (please specify)	5

CAREC Cor	ridors 1 and 6 C	onnector Roa	ıd (Aktobe–Makat) lı	mprovement Projec	et (RRP KAZ 48424)
B19. Do you consider (in case the answer					] / No [ ]
B20. Do you consider	yourself as o	disadvanta	aged because o	f low income? Yes [	
B21. Do you/your hou	sehold get s	ocial assis	stance/allowand	e? Yes [	]/No[ ]
C. TRANSPORT C1. Please provide us					
Purpose of travel	C 1.1 Type of transportation: A – public transport B – private car C – bicycle D – motorcycle E – none (walking)	– in km)	C1.3 How often: A – Everyday B – 2 or times a week C – Every week D – 2 or more times a month E – Every month F – less than every months	C 1.4 How much you spend for one way trip (KZT)	C 1.5 How much time you spend for one way trip in minutes (excluding time spent for waiting)
School or kindergarten			monus		
College/ University					
Policlinic					
Hospital		1			
Work		1			
Market or trade					
agricultural product					
Other (specify):					
C2. Is there seasonal f					
	Summ	er	Winter	Doesn't change	e
C2_1 Increase in Freque			1	1	
C2_2 Increase Time	2		2	2	
C2_3 Increase costs	3		3	3	
C3. What are the main answers:				Numbers [ ], [	
Lack of public transport (	unavailability o	f routes / lad	ck of the	1	
transport means)					
Buses/minibuses are over	ercrowded			2	

transport means)	
Buses/minibuses are overcrowded	2
Long waiting time between two buses/minibuses	3
Traffic jams/ slow traffic in peak hours	4
Safety of transportation means	5
Quality of the road (technical condition of the road)	6

Lack of lightening along the road High cost of transportation tariffs 8 High cost of benzine and gas 9 Others (Specify):

**C4. Who has to drive/use public transport more often than others?** ONLY 1 OPTION OF ANSWER IS ALLOWED

1	Everyone have to go nearly equally	1
2	Men have to go more often	2
3	Women have to go more often	3
4	Children have to go more often	4
5	Women and children have to go more often	5

Number [ ]

6	Men and children	6

## C5. Have your household members got serious diseases and attended to the hospital and/or polyclinic within last 12 months? Yes [] / No []

If "Yes" continue with the next question.

If "No" proceed to D1.

## C6. How did you go to hospital / polyclinic?

Household	Type of health	How did	How did he/she go to there?			How many times within last 12 months		
member	care institution	By bus	By car	By walking	By bus	By car	By walking	
Men	Hospital	1	2	3				
	Policlinic	1	2	3				
Women	Hospital	1	2	3				
	Policlinic	1	2	3				
Children	Hospital	1	2	3				
	Policlinic	1	2	3				

C7. How much did	your household spend for	treatment of these	diseases within the
last 12 months?	KŻT		

### **D PROJECT IMPACT**

D1.	The Go	vernment	of Kazakhs	tan tog	ether wit	h the A	Asian De	velopr	ment l	Bank
is p	olanning	to improv	e the road	section	Aktobe	– Maka	t. Have	you he	eard a	bout
the	propos	ed project1	?					-		

Yes	 	 	 	
No.	 	 		

## D2. Do you think if your household will get better access to the infrastructure and services when the works are completed?

Yes	1
No	2
Do not know	3

## D3. Does access to the improved transportation services increase the value of land / housing?

Yes	1
No	2
Do not know	

# D4. Do you think that after completion of the works you will have (Please select top three answers)? Numbers [ ], [ ] and [ ]

	Name	Yes	No	Do not know
1	Reliable, safe and speed road	1	2	0
2	Better access to education	1	2	0
3	Better access to work	1	2	0
4	Better access to markets/ shops	1	2	0
5	Better access to healthcare infrastructure	1	2	0
6	Better access to entertainment places	1	2	0
7	Better access to airport/railway	1	2	0

D5. In order of priority how you believe the transportation sector should invest in improvements (Please select top three answers)? Numbers [], [] and []

Ways of investments	#
Rehabilitation of existing roads	1
Construction of new roads	2
Improvement of facilities of transport stations and bus stops for passengers	3
Increased frequency of public transport means	4
Improvement of public transport coverage/better routes	5
Improvement of road maintenance services	6
Improvement of road safety and security measures	7
Reduced Carbon emission	8
Other	9

If Other, please pro	de details:	
D6. Do you currently o	oss the project road with animals or move the animals along th	nat?
Yes 1		
No	2	
If Yes, please provide	details:	

# D7. In order of priority what are the most important issues to be resolved by design? (Please select top three answers)? Numbers [ ], [ ] and [ ]

Issues	#
Arrange for adequate road crossings for people	1
Arrange for adequate road crossings / passes for livestock / animal	2
Arrange for adequate access to communities and roadside facilities	3
Ensure access to land located on both sides of the road	4
Ensure access to irrigation and other infrastructure	5
Other	6

If Other, please provide details:	

## **E QUESTIONS TO WOMEN**

(Question for women–heads of households or family members of the person filling the Questionnaire)

# E1. Do you think that women in your area have sufficient opportunities to participate in decision-making in:

	Yes	No	Limite
Landuse	1	2	3
Bankcredits	1	2	3
Household development	1	2	3
Land selling or renting	1	2	3
Temporary workers hiring	1	2	3
Household income distribution	1	2	3
Purchasing equipment, appliances	1	2	3
Other (specify)	1	2	3

E2. (	For respondents who think that there are	re limited opportunities for women) Wh	hat
do y	ou think are the possible reasons why the	here are limited opportunities for wom	ıer
to pa	articipate in decision-making in their fami	nily and society?	

\_\_\_\_\_\_

4. Do you consider yo	ourself as disadvantaged beca	use of gender?
,	ŭ	Yes [ ] / No [ ]
5 Should the women	receive any supplemental assi	istance related to land
cquisition for improve	ement of the road section?	
cquisition for improve	ement of the road section?	

Thank you very much for your participation in the survey!

### **ANNEX C. CENSUS FORM**

# CAREC CORRIDORS 1 AND 6 CONNECTOR ROAD (AKTOBE-MAKAT) IMPROVEMENT PROJECT

## **CENSUS OF AFFECTED PERSONS**

		emale: there other breadwi	nners in the hou	sehol	d? 1.Y	es 2. No	If Yes, ho	ow many	?
	Add	ress, phone:							
5.	Natio	onality:	a lala						
ъ.	wern #	nbers of the househ	Relation to	Age	Sex	Marital	Education	Occupat	on Any
	"	T dil Hame	household head (husband, wife, son, daughter etc.)	, ige	CCX	status	Luddation	Оосира	disabilities Yes/No
	1								
	3								
	4								
	<u>5</u>								
	7								
	8								
	10								
	#	Description of Impact					Tempoi	rary	Permanent
	1	Loss of some portion of Loss of structure (house	lands (residential, o			<u>=</u>	Tempoi	rary	Permanent
	1 2 3	Loss of some portion of Loss of structure (house Loss of business, livelih	lands (residential, o			<u>=</u>	Tempor	rary	Permanent
	1	Loss of some portion of Loss of structure (house	lands (residential, o			<u>=</u>	Tempor	rary	Permanent
8. \	1 2 3 4	Loss of some portion of Loss of structure (house Loss of business, livelih	lands (residential, de, shop-house, seco	ondary s	structure	<u>=</u>	Tempor	rary	Permanent
8. \	1 2 3 4	Loss of some portion of Loss of structure (house Loss of business, livelih Loss of crops or trees  are your rights to t	lands (residential, de, shop-house, seco	ondary s	structure	<u>=</u>	Tempoi	rary	Permanent
8. \	1 2 3 4 <b>What</b> a) P b) Lo	Loss of some portion of Loss of structure (house Loss of business, livelih Loss of crops or trees  are your rights to terivate ownership ong-term lease for 4	lands (residential, one, shop-house, second or income  he land plot/property years:	ondary s	rructure /? Unpaid	es etc.)	Tempor	rary	Permanent
8. \	1 2 3 4 What a) P b) Lo c) S	Loss of some portion of Loss of structure (house Loss of business, livelih Loss of crops or trees  are your rights to t rivate ownership ong-term lease for 4 hort-term lease for	he land plot/pro	operty aid taid t	rructure  /?  Unpaid  Jnpaid	es etc.)	Tempoi	rary	Permanent
8. \	1 2 3 4 What a) P b) Lo c) S d) P	Loss of some portion of Loss of structure (house Loss of business, livelin Loss of crops or trees  are your rights to trivate ownership ong-term lease for 4 hort-term lease for _ ermanent lease:	he land plot/pro	operty aid taid t	rructure /? Unpaid	es etc.)	Tempoi	rary	Permanent
8. \	1 2 3 4 What a) P b) Lo c) S d) P e) S	Loss of some portion of Loss of structure (house Loss of business, livelin Loss of crops or trees  are your rights to trivate ownership ong-term lease for 4 hort-term lease for _ ermanent lease: tate ownership:	he land plot/pro	operty aid taid t	rructure  /?  Unpaid  Jnpaid	es etc.)	Tempoi	rary	Permanent
8. \	1 2 3 4 What a) P b) Lo c) S d) P e) S	Loss of some portion of Loss of structure (house Loss of business, livelin Loss of crops or trees  are your rights to trivate ownership ong-term lease for 4 hort-term lease for _ ermanent lease:	he land plot/pro	operty aid taid t	rructure  /?  Unpaid  Jnpaid	es etc.)	Tempoi	rary	Permanent
	1 2 3 4 What a) P b) Lo c) S d) P e) S f) Ot	Loss of some portion of Loss of structure (house Loss of business, livelin Loss of crops or trees  are your rights to trivate ownership ong-term lease for 4 hort-term lease for _ ermanent lease: tate ownership:	he land plot/progress:  years:  Pyears:  Pyears:  Pyears:  P	operty aid l aid L aid l	tructure  /?  Unpaid Unpaid Unpaid	d d	Tempoi	rary	Permanent
	1 2 3 4 What a) P b) Lo c) S d) P e) S f) Ot Land a) T	Loss of some portion of Loss of structure (house Loss of business, livelih Loss of crops or trees  are your rights to terivate ownership ong-term lease for 4thort-term lease for ermanent lease: tate ownership: ther (please specify):  plot /property own ype of land/property	he land plot/properties  9 years:  years:  P  P  P  P  P  P  P  P  P  P  P  P  P	operty aid laid laid laid listrati	/? Unpaid Unpaid Unpaid	d d d d d d d d d d d d d d d d d d d	Tempoi	rary	Permanent
	1 2 3 4 What a) P b) Lo c) S d) P e) S f) Ot Land a) T b) D	Loss of some portion of Loss of structure (house Loss of business, livelih Loss of crops or trees  are your rights to the rivate ownership ong-term lease for 4thort-term lease for 4thort-term lease; tate ownership: ther (please specify);  plot /property own ype of land/property ate of issue of the la	he land plot/property ownership/use regroup/operty own	operty aid l aid l aid l aid l registrati	/? Unpaid Unpaid Unpaid On do ation (b)/use (c)	d d d d d d d d d d d d d d d d d d d		rary	Permanent
	1 2 3 4 What a) P b) L c) S d) P e) S f) Ot Land a) T b) D c) E	Loss of some portion of Loss of structure (house Loss of business, livelih Loss of crops or trees  are your rights to the crivate ownership ong-term lease for 4thort-term lease for ermanent lease: tate ownership: ther (please specify):  plot /property own ype of land/property vate of issue of the lantity that issued the lantity	he land plot/pro  g years: years: P years: P years: P ownership/use regiond/property ownership/use ind/property ownership/use ind	operty aid Laid Laid Laid Leastrati registrati registratise registrati	/? Unpaid Unpaid Unpaid Unpaid on do ation co	d d d d d d d d d d d d d d d d d d d		rary	Permanent
	1 2 3 4 Vhat a) P b) Lo c) S d) P e) S f) Ot Land a) T b) D c) E d) F	Loss of some portion of Loss of structure (house Loss of business, livelih Loss of crops or trees  are your rights to the rivate ownership ong-term lease for 4thort-term lease for 4thort-term lease; tate ownership: ther (please specify);  plot /property own ype of land/property ate of issue of the la	he land plot/pro  g years:  years:  ership/use reg ownership/use ind/property own and ownership/us proving property is proving property is proving the property of the property of the property of the property is proving the property of the	operty aid L aid L aid L registrati registrati registrati registrati	/? Unpaid Unpaid Unpaid Unpaid on do ation co	d d d d d d d d d d d d d d d d d d d	t:	rary	Permanent

Yes

No

				mber:		
	<del>-</del>		penditure for land improvement d	luring the la	ast 3 yea Yes	rs?
1	Bank loan	•				1
2	Trees and					1
3	Watering s	<u> </u>				
4		nent of access ro	pads			1
5	Parking lot	/ garage				
6	Other (spe	cify)				
b) Did years		any expend	diture for structure/building impr	ovement di	uring the	last
#	Type of im	provement			Yes	No
1		/ reconstruction				
2	Renovation	•				-
3		ure improvemen	t			<u> </u>
5	Bank loan Other (spe					
vill be	able to co	that after a ontinue with ppropriate bo	cquisition of a portion of your land your former activities or you had by):	nd plot /pro ve to reloca	perty yo ate, in	u
	•	1. Yes	2. No, but has alternative land plot / property to reside	alterna	and has no ative land p rty, thus ha	lot /
, ig. i	idential life	1. Yes	<ol><li>No, but has alternative land plot / property to reside</li></ol>	alterna	and has no ative land p rty, thus had ocate	lot /
0	nderradi inc				and has no	1
Res	ding, iness	1. Yes	<ol> <li>No, but has alternative land plot / property to continue trading or business activity</li> </ol>	alterna	ative land p rty, thus ha	lot /

### 17. Only for business owners:

Type of business	Is it basic or secondary activity?	Monthly income from this activity, in KZT	Amount of lost income, in KZT

### 18. Only for persons engaged in trading, commerce or service:

When did you start the	Do you have a licens	se to carry	State authority that issued a trading
mentioned (year)	out this activity? (tick ap	propriate box)	license
	Yes	No	

## 19. Do you employ workers for your activities on the land plot to be affected due to road improvement? (tick appropriate box)

1. Yes (permanent workers)

2. Yes (temporary workers)

3. No

### 20. If you have permanent hired workers, please fill in the table below for each of them:

#	Work being done by hired worker	Age	Sex	Education	Worker's monthly income, in KZT
1					
2					
3					
4					
5					

## 21. Main trees and crops growing on the land plot to be affected due to road improvement:

Type of tree/crop	Total area of land plot (sq.m.)	Area to be acquired (sq.m.)	Year of sowing	Amount of trees / crops	Total cost of the profit lost, in KZT

#### 22. Structures on the land plot to be affected due to road improvement:

Type of building/structure	Area (sq. m)	Cost, in KZT

## 23. Information on basic premises (house, shop, building) on the land plot to be affected due to road improvement:

	Building	Materials	Number of stores	Number of rooms	Has electricity?	Has phone line?	Has gas supply?	Has water / wastewater infrastructure?	Year built
İ									
									_

### 24. For persons whose structures will be affected due to road improvement:

a) Did you obtain any credit to build this/these structure/structures? (tick appropriate box)

1. Yes	2. No
b) If yes, please specif	fy your source(s) of credit for building the structure? (tick appropriate box)
Bank     Credit organization	3. Individual 4. Other (specify)
to road improvement:	
a) Monthly rent K	u have been renting the affected structure years
	ntend to rent the structure (tick appropriate box):
1. Less than 6 month 2. 6 to 12 months	
<b>d)</b> Do you know anoth	er (new) place to rent? (tick appropriate box)  2. No
e) If no, will you need a box) 1. Yes 2. No	assistance in finding another place to rent? (tick appropriate
	to relocate your business as a result of road ould you prefer? (tick appropriate box)
1. Self relocate to anoth	ner site
<ul><li>2. Relocate in a site to b</li><li>3. Do not know</li></ul>	pe identified and provided by local authority (Akimat)
	es and livelihood assistance do you expect from the oject to help restore your livelihood?
Employment from r     Skill training (specif	foad construction fy kind of training) credit/soft loan (specify type of business)
28. Are you a member of a	any local civil organization? (tick appropriate box)
1. Yes	2. No
If Yes, please indicate	the name of organization:
29. What portion of your improvement?	our income (in KZT) you will lose due to land acquisition for road
30. What impact will appropriate box)	I the road improvement have on your household? (tick
<ol> <li>Positive</li> <li>Negative</li> <li>Neither positive, no</li> </ol>	-

31. What do you think are the advantages that you and your family would get due to road improvement?

32. What are your suggestions to minimize the losses or adverse impacts due to road improvement?

Thank you very much for your participation in the survey!

#### ANNEX D. INFORMATION BROCHURE

Committee of Automobile Roads, MID, RoK

Republic of Kazakhstan CAREC Corridors 1 and 6 Connector Road (Aktobe-Makat) Improvement Project

## INFORMATION BROCHURE

On entitlements and compensation of displaced persons and entities, grievance redress mechanism and resettlement implementation steps with respect to land acquisition for state needs

July 2015

### **The Proposed Project**

The Republic of Kazakhstan (RK) through the Ministry of Investments and Development (MID) is planning to renovate Aktobe – Makat road section with funds provided by international financial institutions, including Asian Development Bank (ADB). The existing Aktobe–Makat road is a two-lane, category III/IV republican road constructed about 30 years ago. It has a length of 460 km and connects the oil and mineral-rich provinces of Aktobe and Atyrau, where approximately 1.7 million people live. It is part of the Trans-Caspian Sea Transit Corridor Baku

– Astrakhan – Atyrau – Aktobe – Aktau – Turkmen border which connects Kazakhstan with Azerbaijan and Europe in the West, with Russia in the North, and with Turkmenistan in the South. It also connects the Central Asia Regional Economic Cooperation (CAREC) Corridors 1b and 6b at Aktobe and Makat respectively, providing further access to PRC and South East Asia. As a result of neglected and improper maintenance, the deteriorated road pavement as well as bridges and culverts are barely able to cope with the rapidly rising and heavy traffic loads generated by the oil wells and refineries in the region. Road safety hazards are a direct result of these conditions. Accordingly, the project road of 299 km starting from Makat is proposed to be reconstructed and upgraded from categories III/IV to two-lane category II road. The current project is limited to the reconstruction of km 160 – km 468 of Aktobe-Makat road, including:

section km 160 – km 330 in Aktobe Oblast;
section km 330 – km 468 in Atyrau Oblast;
as well as km 487 - km 504 section in Atyrau Oblast.

Design for the project is developed by the «Gazdorproject» LLP (section km 160 – km 330), «Kustanaidorproject» LLP (section (km 330 – km 468) and Industrial Company «Arnay» LLP (km 487 – km 504). At present, the preparatory works are undertaken for the submission of appropriate documentation to ADB.

The location of the proposed project road section Aktobe - Makat is demonstrated on the Figure below.



### Property acquisition principles adopted for the project

Civil works in the Aktobe – Makat road section will require acquisition of land and property.

Efforts were made at the feasibility study and currently at the design stage to minimize possible adverse impacts on land plots and existing structures. For unavoidable impacts, measures will be taken to ensure that wellbeing of displaced persons (DPs) will not worsen and will be improved to the extent possible. To achieve these, legislative norms of the Republic of Kazakhstan will be applied, along with the requirements set forth in the ADB's Safeguard Policy Statement of 2009 (SPS 2009).

As part of the review of the Project by ADB, a draft Land Acquisition and Resettlement Plan (LARP) for Aktobe – Makat road section will be prepared based on the preliminary list of affected assets (to be provided by CoR and respective akimats). This draft LARP will be finalized once the design is finalized and the akimats have issued the Decrees on land acquisition for state needs and subsequent notification of DPs. Moreover, adjustments, if needed, will be made on the LARP based on detailed design solutions.

The following core principles will be followed for the Project:

Land acquisition, and other involuntary resettlement impacts will be avoided or minimized exploring all viable alternative project designs;
Where unavoidable, DPs will be assisted in improving or at least regaining their standard of living before displacement;
Compensation at replacement cost for all items will be provided to DPs;
Valuation of land and assets will be based on ADB SPS requirements;
DPs without legal rights to land will be compensated for non-land assets;
DPs will be assisted to restore their livelihood;
Persons who will need to relocate will be provided with relocation assistance, transitional

support and development assistance, such as provision of alternative land, credit

	facilities, training, or employment opportunities as required;
	Vulnerable DPs will be provided special allowances;
	Appropriate redress mechanisms to solve DPs grievances will be established;
	Census and socioeconomic surveys and consultation with DPs, will be conducted;
	A LARP based on the census and socioeconomic surveys, valuation and DP consultation will be prepared. The LARP will be disclosed to DPs in local language and posted on the web for general public disclosure;
	Compensation payments will be initiated only after ADB has approved the LARP. Moreover, LARP implementation will be monitored by an independent monitor to be agreed with ADB; and,
	Civil works in Project road sections with land acquisition and resettlement will only commence after the LARP implementation has been completed, and verified by an independent monitor.
The f house needs	us, socioeconomic survey and cut-off date inal census to prepare asset inventory of DPs and socio-economic survey of affected cholds will be concluded after the issuance of the Decrees on land acquisition for state and subsequent notification of DPs. The date of the adoption of the Decrees will serve t-off date for entitlement.

Persons will NOT be indemnified for the expenditures and losses incurred related to improvement of land plot, new construction, extension or improvement of buildings (facilities, structures) on the land plot to be taken AFTER the cut-off date.

## Eligibility for compensation

as

The following groups of DPs will be included in the LARP for the project:
<ul> <li>All DPs losing land either with legal title, lease holding land rights or without legal status</li> </ul>
$\hfill \square$ Owners of buildings, crops, trees, or other objects attached to the land; and
□ DPs losing business, income, and salaries temporarily or permanently.

Compensation and rehabilitation assistance to be provided to DPs will be provided according to the entitlement and compensation matrix presented in the Table below.

Asset	Specifications	DPs	Compensation Entitlements
Permanent Lo	ss		
Agricultural land	Cropped / cultivated land or pastureland	Renters long-term/ short term	<ul> <li>Land for land compensation with plots of equal value to the plots lost; or</li> <li>Cash compensation for affected land plot at full replacement value without deduction for taxes, transaction, registration or transfer costs and other applicable payments.</li> <li>Land for land compensation with plots of equal productivity to the plots lost.</li> <li>If the land is not available, consider providing compensation reflecting terms of lease and impact;</li> </ul>
		Squatters (if any)	<ul> <li>Leased plot on State land, with no charges for taxes, transaction, registration costs;</li> </ul>

Asset	Specifications	DPs	Compensation Entitlements
	Severe impact:	Owners,	Additional cash compensation equivalent to
	10% or more of	leaseholders	one-year gross harvest.
	their productive assets (income	of cropped/ cultivated	Additional cash compensation to cover livelihood expended for one month due to
	generating)	land	relocation.
Residential and	gonoraang	Owners	Land for land compensation with plots of
commercial			equal value to the plots lost; or
land			Cash compensation for affected land plot at
			full replacement value without deduction for
			taxes, transaction, registration or transfer
		Renters	costs and other applicable payments.  Land for land compensation with a plot
		long-term/	comparable in value to the lost plot.
		short term	If the land is not available, consider
			providing compensation at replacement cost
			reflecting terms of lease and impact;
		Squatters	A land plot to be provided from the State
		(if any)	Land Fund for lease (with no charge for
			taxes, transaction, registration and land legalization)
Structures	Residential	Owners of	House for house swap (at the owner option):
	houses and	permanent	if replacement is of lower value, cash
	commercial	structures,	compensation for the difference; or
	buildings	including	Cash compensation at the current market
		squatters	value for affected structures and other real
			assets at existing prices at the moment of acquisition with no deduction for
			depreciation or transaction costs.
			Compensation will include the value of
			affected connections to water supply and
			other public utilities.
			•
			unavailable, housing/storage rental allowance covering rent for at least 1 month
			or more if rental requirement period is
			longer.
	Temporary	Owners of	Approved site to relocate structure with the
	structures	temporary/	relevant permissions and access to the road,
	(kiosks, stalls)	movable structures	if required.
	Rented	Renters with	Rental allowance in accordance with the
	structures	valid rental	conditions of the rent agreement but not less
		contract	than cost of rent for 3 months. Refund of the
			unused portion of the rent or lease fees paid
	-		in advance.
Crops	Crops affected	All DPs	Crop compensation in cash at full market
		including squatters	rate for 1 year gross harvest.
Trees	Trees affected	All DPs	Cash compensation reflecting income
		including	replacement. Fruit trees value is based on
		squatters	age category and calculated as gross
			market value of one-year income times the
			number of years to grow a tree to similar
			productivity, plus purchase cost of seedlings
	<u> </u>		and starting materials. For wood/timber

Asset	Specifications	DPs	Compensation Entitlements
			trees, compensation will be based on the
			cost of dry wood volume.
Business and employment	Temporary or permanent business/ employment loss	Business owners (including those with no formal rights on the land) and their	<ul> <li>If permanent business loss, cash compensation equal to one year net income (lost profit).</li> <li>If temporary business loss, cash compensation for the period of income loss.</li> <li>If permanent employment loss, 3 months average registered wages (if not registered,</li> </ul>
		affected workers	based on the official minimum wage in RoK).  If temporary employment loss, average registered wage during disruption (if not registered, based on the official minimum wage in RoK).  Note: Affected workers will be paid through their employers as per the Labor Code)
Relocation	Transport and transitional	All persons affected by	<ul> <li>Transportation allowance sufficient to cover transport expenses;</li> </ul>
	livelihood costs	relocation	Relocation allowance equivalent to monthly
			rental cost for similar land plots/structures multiplied by the number of months needed
			to rebuild and relocate to new site.
			<ul> <li>Transition allowance to cover their households needs during transition period.</li> </ul>
Community			Rehabilitation or replacement of affected
assets			structures to pre-project function.
Vulnerable		HH below the	☐ Assistance equivalent to minimum living
population		poverty line;	wage for 3 months;
groups		large families having 4 or	<ul> <li>Enrolment in government social assistance program if not yet enrolled;</li> </ul>
		more children	□ Priority in local employment for able
		below 18	members of vulnerable household.
		years; HH	
		with disabled	
		members;	
		female headed	
		household; or	
		elderly with	
		no family	
		support	
Temporary Loss			
Land for construction	Negotiated between owner	Owners (private or	Contractor pays cash compensation at existing local rental rates for duration of
sites, camps or	and contractor	public	temporary use plus income/crop/structure
temporary	and contractor	Pablic	loss due to temporary land use, if any as
service roads,			provided for in the entitlements for crops,
etc.			business and structure losses.
			<ul> <li>Land restored to original status at the end of rental.</li> </ul>
			<ul> <li>Contractor pays for making land management and legal documents.</li> </ul>
-		Renters	Contractor pays cash compensation at local
		long-term/	state rental rates for duration of temporary
		short term	use plus income/crop/structure loss due to

Asset	Specifications	DPs	Compensation Entitlements
			temporary land use, if any as provided for in the entitlements for crops, business and structure losses.  Land restored to original status at the end of rental.  Contractor pays for making land management and legal documents.  Environmental safeguard measures.

### Dispute settlement and grievance redress procedure

Persons or entities displaced by the project have the right to file complaints and/or queries on any aspect of land acquisition compensation, and resettlement. In order to ensure that grievances and complaints are addressed in a timely and satisfactory manner and that all possible avenues are available to DPs to air their grievances, the mechanism for grievance redress will be included in the LARP.

At this stage the grievances can be lodged to the representatives of the Akimats in Aktobe and Atyrau oblasts. DPs or other concerned individuals may visit, call or send a letter or fax to any of the below Grievance Focal Points to register their comments or complaints related to land acquisition or other aspects of the project.

### **Aktobe Oblast**

**Akimat of Aktobe Oblast** 

Address: 40 Abylkhayir khan ave., Aktobe

Phone: 8 (7132) 56-77-82 E-mail: info@akto.kz

Akimat of Bayganin Rayon

Address: 36 Konaev str., Karaulkeldy comminuty, Bayganin Rayon

Phone: (8-71345) 2-28-74 E-mail: baiganin@akto.kz

**Akimat of Temir Rayon** 

Address: Zheltoksan str., Shubarkudyk comminuty, Temir Rayon

Phone: (8-71346) 2-24-95 E-mail: temir@akto.kz

## **Atyrau Oblast**

**Akimat of Atyrau Oblast** 

Address: 77 Ayteke Bi str., Atyrau

Phone: 8 (7122) 354-092

E-mail: atyrau\_akimat@global.kz

Akimat of Kzylkoga Rayon

Address: 4 Abay str., Miyaly community, Kzylkoga Rayon

Phone: (8-71238) 2-13-37

E-mail: kizilkoga\_akimat@mail.ru

**Akimat of Makat Rayon** 

Address: 1 Tsentralnaya square, Makat community, Makat Rayon

Phone: (8-71239) 3-03-99 E-mail: makatorg@mail.ru

## ANNEX E. LIST OF PARTICIPANTS OF PUBLIC CONSULTATIONS

Consultation in Shubarkudyk community of Temir rayon of Aktobe oblast, July 21, 2015

шу бор суму , dl шілде 2015 ж.

#### List of Participants of the Public Consultation for CAREC Corridors 1 and 6 Connector Road (Aktobe-Makat) Improvement Project

### Список участников общественных слушаний по проекту улучшения автомобильной дороги соединяющей коридоры 1 и 6 ЦАРЭС (Актобе-Макат)

ОААЭЫ 1 және 6 дәліздерін байланыстыратын автомобиль жолдарын жаңарту жобасы (Ақтөбе – Макат) жоспары бойынша қоғамдық тындаудың қатысушылардың тізімі

Шубарьцевск ,21 июля 2015 года,

Shuberkudyk , July 24, 2015

$N_9$	Name, Surname Ф. И.О. А.Т.Ж.	Occupation Место работы Жумыс орны	Contact details (phone, e-mail ) Контактные дянные (тел. эл. адрес) Байланые акпарат (тел., эл. яекен-жайы)	Signature Подпись Қолы
1	Typutaeba A.A.	TUSPE	8.7028761256	Byfy
A.	Jaypman D b.	7486	8-702 3755127	Berg
3	Dreipier baide All	TYPE	87028956139	May.
4	Нурмухамова У Н.	TUSPS	8475 1183328	Jegypest
8.	Ерманамыетова С. В	7495	deory	the.
6	Murmuse myses	7486	8775676 52 14	8-
	Cragarueba B.K.	九4亿	B - 402-822-0893	to
	9	TUPE	8-705-836-83-02	Hy.
9	Kymuc saela & K Conaela H 5	PUPE -	8-775-425-25-56	19-
	Cepusol A.C	TUPE	8702-623-40-94	1

<u>Пубарендые</u> . 21 тілде 2015 ж.

### List of Participants of the Public Consultation for CAREC Corridors 1 and 6 Connector Road (Aktobe-Makat) Improvement Project

## Список участников общественных слушаний по проскту удучшения автомобильной дороги соединяющей коридоры 1 и 6 ЦАРЭС (Актобе-Макат)

ОААЭЫ 1 және 6 дәліздерін байланыстыратын автомобиль жолдарын жаңарту жобасы (Ақтөбе – Макат) жоспары бойынаға қоғамдық тыңдаудың қатысушылардың тізімі

Шубаркурки, 21 нюля 2015 года,

Shubart rolyk, July 21, 2015

. sucresocobo &

No Name, Surname Occupation Contact details (phone, e-mail ) Signature Ф. И.О. Место работы Контактиме данные (тел. эл. адрес) Полинсь A.T.JK. Жумые орны Байданые акпарат. (тел., эл. мекен-жайы) Колы 8+1346/2-22-491 and august wife lux aus emmanuete 7. so ween relemmen temin - Kultura (-3) wormola J. Ja 877346 /49-027 ancener pacientecti engel 871346 ( AT 84) expandences, se ency adequated to me 121346 22127 MOREKOGORE DRUGEREN Do Callely no ere 406 axuser Kaucalote. nore ourse. NG FEREZU everen 1713 46-231-64 19 Befronlesson.

WG Fleright weekmen 871346 -2-31-63.

## Список участников общественных слушаний по проекту улучшения автомобильной дороги соединяющей коридоры 1 и 6 ЦАРЭС (Актобе-Макат)

ОААЭЫ 1 және 6 дәліздерін байланыстыратын автомобиль жолдарын жанарту жобасы (Актөбе – Макат) жоспары бойынша қоғамдық тындаудың қатысушылардың тізімі

Shularkudyk, July 24, 2015

Шубореноск , № июля 2015 года,

Шубаркудыц, 21 шілде 2015 ж.

$N_2$	Name, Surname Ф. И.О. А.Т.Ж.	Occupation Место работы Жумыс орны	Contact details (phone, e-mail ) Контактные данные (тел. эл. адрес) Байланыс акпарат (тел., эл. мекен-жайы)	Signature Подпись Колы
21.	wanternet t. E	tonsunge	12. 82016110356	h week
ole.	Hyere exercise u	Asorgan	Mer verytyraysin	Agree
23.	Lykanol . A. b	" Hyp Or an "asprover	My Sagraygon outi	dely
24	Femael W. C	Por Depol	i Wysapuy ogy	ale
25	Cemusad H.T.	ОДО Темирика рио	n Mys aprayo xl	1 Spice
26	Hypromille A. M	Blurenswa	п шуберкудун	Hymray ,
27	Defaceb 8. 2	offer setting	4 mys of ryge	freg
28.	Heavenmens & H.	mument cere	a llegisquegge	M
29.	Eagrap man T.	unners chie	1. Mysapyma	Eaf
30	Jopheneno C	amorell Class	n. Wylopsofgyk	w/M

### Список участников общественных слушаний по проекту улучшения автомобильной дороги соединяющей коридоры 1 и 6 ЦАРЭС (Актобе-Макат)

ОААЭЫ 1 және 6 дәліздерін байланыстыратын автомобиль жолдарын жаңарту жобасы (Ақтөбе – Макат) жоспары бойынша қоғамдық тындаудың қатысушылардың тізімі

Shulatkuolyt , July 2, 2015

Плугареновее, 21 июля 2015 года,

<u>Шубаркусьек</u>, 21 шілде 2015 ж.

,N <sub>2</sub>	Name, Surname Ф. И.О. А.Т.Ж.	Occupation Место работы Жумыс орны	Contact details (phone, e-mail ) Контактные данные (тел. эл. адрес) Байланые акпарат (тел., эл. мекен-жайы)	Signature Подпись Қолы
34.	Dyeambail T. II	on war	2-21-31	Toglins
31	Васимьева Р. Н.	515 " Lawayca	2-23-13	Macak
33	Aimmanay Demoka M.		1 2-28-18	Af
34.	Кулиагамбетова 3. б.	б/б. балдаурен"	2-36-40	Stepaster
35.	Oponusaca fota S.O.	S. baegoyfer"	2-36-40-	Special
36	Byunteneauber L. F.	K sei skefuik Eosleise	2-24-52,49-1-31	Lower
34	Genande J. 4	hypuruse Ruici	2-32-49	Kepto
38	Fueuel S. T.	**	2-27-58	1
39	Asmob. H. A.	Мастар ресурстых дотами	w 2-36-24	Lay ,
40	Caggingacol H	Chopin wexself	2-23-97	shot
41	Hyurrepees Y.V.	Kasnoza	2-25-00	F-(1)

Список участников общественных слушаний по проекту улучшения автомобильной дороги соединяющей коридоры 1 и 6 ЦАРЭС (Актобе-Макат)

ОААЭЫ 1 және 6 дәліздерін байланыстыратын автомобиль жолдарын жаңарту жобасы (Актөбе – Макат) жоспары бойынша қоғамдық тындаудың қатысушылардың тізімі

Shylartudyk, July 21, 2015	Шубартурие ,21 июля 2015 года,	<u>Шубъркувин</u> , <u>21</u> шілде 2015 ж.
----------------------------	--------------------------------	---

$N_2$	Name, Surname Ф. И.О. А.Т.Ж.	Occupation Место работы Жумые орны	Contact details (phone, e-mail ) Контактиме данные (тел. эл. адрес) Байланыс акпарат (тел., эл. мексн-жайы)	Signature Подпись Колы
42	Hypranice A M	социальных програми	87753602650, 87053984650 23093 Nurgation az matóma	Ast.
	Cosi wopin K R	opramen ren gatemy	8701 922 4122 , 871346 43-0-61 Kalizhan-k@mail.ru	las
44	Baxar8 LC	neprenoteep	8701485844B	Thahalf
45	Dat gutuel 5D	to LadasTerenold	874721 82 87 87013854318	Stanly.
46	Emaranterol +	Trebeun blan		defe
47	Mayorly rust. C. Pl.	Omyset specopuseuniona	16. 88022822508, juri 861346 23432	Many 1
48	Umercha V. L	M Kepcel gma useresi	87753065735 gola_1692@reilx	Tay of
49	Casulerote P. K.	n. Repeel app musis	84788025950	Eath,
50	Surgubo A. To.	arragam warey	8775 331 31 8 taizat alixulara	finley.
		1	@ mail.ru	

## Список участников общественных слушаний по проекту улучшения автомобильной дороги соединяющей коридоры 1 и 6 ЦАРЭС (Актобе-Макат)

ОААЭЫ 1 және 6 дәліздерін байланыстыратын автомобиль жолдарын жанарту жобасы (Ақтөбе – Макат) жоспары бойынша қоғамдық тындаудың қатысушылардың тізімі

Шубаненськи, 21 пюля 2015 года, Shubarkeedyk, July 21, 2015 Шубариченц , 21 шілде 2015 ж. No Name, Surname Occupation Contact details (phone, e-mail) Signature Ф. И.О. Место работы Контактные данные (тел. эл. адрес) Полиись A.T.XC. Колы Жумыс орны Байланые акпарат (тел., эл. мекен-жайы) Law anner Francisco PJW 2521424 292 2-32-16 5 essect Bapon ourepour 51 инимант. Памирокито 87CL-447-96-86 "Long" Josefenso C. J parienea-52 tota 230993 @ mail w Tampanot P.C. AD Kastero Hon P7132 54743R 53 Consultant ADB serdalier-Kagmail. Ty Strdelier Kennt 54 asmins @ simonyars com Henrine Simourgan Consultant MBB 55

CAREC Corridors 1 and 6 Connector Road (Aktobe–Makat) Improvement Project (RRP KAZ 48424)

Consultation in Karaulkeldy community of Baiganin rayon of Aktobe oblast, July 21, 2015

### Список участников общественных слушаний по проекту улучшения автомобильной дороги соединяющей коридоры 1 и 6 ЦАРЭС (Актобе-Макат)

ОААЭЫ 1 және 6 дәліздерін байланыстыратын автомобиль жолдарын жаңарту жобасы (Ақтөбе – Макат) жоспары бойынша қоғамдық тындаудың қатысушылардың тізімі

_k	Carackeloly, July 21, 2015 Kapayano	<i>еци</i> , <u>24</u> июля 2015 года,	Kopaynewayer, 21 min	це 2015 ж.
N <sub>2</sub>	Name, Surname Ф. И.О. А.Т.Ж.	Occupation Место работы Жумыс орны	Contact details (phone, e-mail ) Контактные данные (тел. эл. адрес) Байланыс акпарат (тел., эл. мекен- жайы)	Signature Подпись Колы
1	Magegoob A. M.	аудин үүргжий	13665	23
2	CRONOB K. K.	Organ Experies	74399	18-4
3	Б. Башионов	аудан тургыны	227.98	E. toulf.
4.	Дузбаева Гулдгурен Санстзбайстэ		22 - 1 - 35	Amon
5.	Ориганова Римина Т.	аудан туптын	22-4-42	Ruist-
6.	Ayerral Dayramusz	dyg scep sosisii.	22-5-57	Syc &
7.	FII miny Jan	dig Experienc. Ton.	22-5-07	\$
5	Rymunob Olcencer	KIK 4 505 en	87012962122	Dael
9	Thousen Depin Duxangryyun	2.	22 474	Deel
10	Ceermeagn Bennon Dakeryen	Ayg cmat Eorineis Dependent 19 4 perenne Tainen	23-1-41	fly
丑	Эригов Бектай Даугетугы	эконош Евиши	23-1-06	Food

Городиния . 21 шілле 2015 ж.

## List of Participants of the Public Consultation for CAREC Corridors 1 and 6 Connector Road (Aktobe-Makat) Improvement Project

Список участников общественных слушаний по проекту улучшения автомобильной дороги соединяющей коридоры 1 и 6 ЦАРЭС (Актобе-Макат)

ОААЭЫ 1 және 6 дәліздерін байланыстыратын автомобиль жолдарын жаңарту жобасы (Ақтөбе – Макат) жоспары бойынша қоғамдық тындаудың қатысушылардың тізімі

Караушилия , 21 июля 2015 года,

Rosaukelolu July 21, 2015

	asaukubu , suiy si, 2013	, or mount 2015 loga,	Repugnitarias, or missi	the service of other
Nu	Name, Surname Ф. И.О. А.Т.Ж	Оссираtion Место работы Жумыс орны	Contact details (phone, e-mail ) Контактные данные (тел. эл. адрес) Байланыс ақпарат (тел., эл. мекен- жайы)	Signature Подпись Колы
12.	MEKANAES CATHAH KAPMAYSACONY	AND AMERIK ORING	22-9-65	promper
13.	Умаклан жандарбек	tygan mypsoneor	22-9-65	most
LY	KYNEGTER OSIFERM	KX ATINEKTEC	25-3-74	ceff.
15	mayasai Rayapolk maeoruyun	Popularenen yanty opiany	Mn 23-6-90	1 Forms
K.	Ramed Epiazap Aurepeabur.	W 0 / 2w1	12-5-65	- Steam
7	ficyrou deongater Ucrantemons	Diana House Market as all	23-7-00	Lucal
18	Шаудирьясь Нурболам Мырастовиг	MANUAL OF STAN MINISTER	22 - 9- 90	10/1
9	GENAPOB BONATTEK CEPINANT	Bair Bayung XXX	23-1-08	M.
RO.	Тамданов Руглан Согинтевич	AD Korstbrotten	544432	1980
ä.	Epanuel france Managarten	Aurapar cercuit	22159	-afri
21.	Cepganuel Konor	ионецитонт АБР	87057227074	Kee,
23.	Simonyan acmine	councidant, ADB	as nine @ simourgaus com	Densey

CAREC Corridors 1 and 6 Connector Road (Aktobe–Makat) Improvement Project (RRP KAZ 48424)

Consultation in Sagiz community of Kzylkoga rayon of Atyrau oblast, July 22, 2015

### Список участников общественных слушаний по проекту улучшения автомобильной дороги соединяющей коридоры 1 и 6 ЦАРЭС (Актобе-Макат)

ОААЭЫ 1 және 6 дәліздерін байланыстыратын автомобиль жолдарын жаңарту жобасы (Ақтөбе – Макат) жоспары бойынша қоғамдық тындаудың қатысушылардың тізімі

Ф. И.О.  А.Т.Ж.  Место работы Жумыс орны  Контактные данные (тел. эл. агрес) Байланые акпарат (тел., эл. мекен- жайы)  Кинкен еболево перислум одом пурто изуу 71 – 191  Кинкен еболево Вилик одом пурто изуу 71 – 191  Кинкен еболево Вилик одом пурто изуу 71 – 191  Кинкен еболе одом одом изуу 71 – 191  Кинкен еболе одом одом одом одом одом одом одом одо	- A	Sagl , July 22, 2015 Cazu	<u>д</u> , <u>22</u> июля 2015 года,	Cazny , 22 minu	е 2015 ж.
2. Ryseysecteroba Shemen ayan myptana 77-292 Sym 3 Bazumota eurous. oyan syproun. 62-190 Sach 4 Raign Sergien Hernitoen 21. check waring 87026817244 Aff 5 Augureuma Budarnuca bugh norginerneri 87486263220 Afrece 6 Ausemota Arenestyn bugh norginerneri 87929259051 And 7 Ecentreob Sexas requirem 87023463172 Dec 8 Docemezoba Pour requestry 87019179232 pres 9 lepix Typoma aren Same 87752925657 end	N <sub>2</sub>	Ф. И.О.	Место работы	Контактные данные (тел. эл. адрес) Байланыс ақпарат (тел., эл. мекен-	Signature Подпись Колы
2. Ryseyseletoba Sumen ayan myptana 77-292 Syan 3 Bazumeta suspon. oyan Egopoun. 62-190 Stack 4 Rosen Bergen Arawan 21. Creequaring 87026817244 Af 5 Ananceuna Embarrena legt noqueinepi 8778626320 Afreu 6 Automobe Accustyn beyt noqueinepi 87929259051 Ans 7 Scenceob Sexat depenneng 87023463172 Stace 8 Documezoba Para regienneng 8701417132 Dies 9 Sepir Typom area seguenceny 87716643965 Dies 10 Korkingenyan Lemiter 21. Creequaring 87716643965 Def	1	Kurkenedalba neymanys	ayou mypzonyogon	71-191	Kenness
3 Danimola elaport.  y Kriza Eergen Aemiten 21. chergurius 87026817244  3 Augureura Budanua Verst ryvjuernesi 87186263220  4 Leenevaly verstering 87129259051  A Ceeneval Aexas Repensery 87029259051  A Docemezoba Pona Regionary 87019171232  9 Cepix Typou aren Comes 8772525657  21. Chergurius 7 augure 877325657  21. Chergurius 7 augure 87736643965	2.	Пунуниветова выпил	ayun myptoma		Syreny
У Клика бекум Лемийек гл. специаний 87026817244 В Г. Аманична Бибагина шул крумейней 87186263220 Наси 6 Амень Амень Амень Мури види крумейней 87189259051 Амя 2 Ссепленов Лемай перешисту 87023463172 года в Достигодова Рома перешисту 87019174232 риз 9 Серік Турпи амень бализ 87776643965 года 10 Хакабенум Лемибек 21. Спецания 7 пиния 87776643965 года	3	Вагитова маром.	160 20 3		Frack
5 Аманиция Бибании Veryl купристици 87786263220 Жаси 6 Аметь Алендур Veryl купристици 87829259051 Аму 7 Ссеквнов Аская Ясренносту 87023463172 23 8 Достигозова Роня перистану 87019171232 риз 9 Серік Турпи арин Баниз 8773 2925657 году 10 Холкпбекунт Аспибек 21. Спициання 87776643965 год	У		U U	87026817244	2-1
7 Ccencres Sexas Represent 87023463172 25 8 Documeszoba Pona negrenessy 870191717252 Dres 9 Cepix Typonu aren Coneg 87752925657 entit	5		wyt noguerneri	87786263220	Freed
7 Ccencero Sexas Represent 8702 3463172 Des 8 Documezoba Pona Reguerosay 87019174282 Des 9 Cepix Typona acum Conney 8775 2925657 entire 10 Xorknockym Leonoten 21. Cremanus 7 manus 87776643965 24	6	and the second s	very grymeing		And
8 Досниедова Рома пециания 37019174232 рим 9 верік Турги асин вания 8775 2925657 сий, 10 Холкпбекции Лепибек 21. Спициания 7 пиния 87776643965 год	7		depensen	87023463172	29
9 Cepix Typou acun Corney 8775 2925657 enter	8		requencery	87014174282	prest
10 X OLKNER GUN LEONETER 21. CNEW MARINET WARMER 87776643965 25	9	Δ		8775 2925657	evere
10 mm to small audia	(0				24
person or as 2 - 12 - 22	((	many werd 5.6.	generatell and	871238 2-12-22	Oliver

## Список участников общественных слушаний по проекту улучшения автомобильной дороги соединяющей коридоры 1 и 6 ЦАРЭС (Актобе-Макат)

ОААЭЫ 1 және 6 дәліздерін байланыстыратын автомобиль жолдарын жаңарту жобасы (Актөбе – Макат) жоспары бойынша қоғамдық тындаудың қатысушылардың тізімі

T. L. 00 0015

-	Sagit July 22, 2015 Carry	, 🎎 нюля 2015 года,	<u>Селена</u> , <u>22</u> шілд	(е 2015 ж.
Ne	Name, Surname Ф. И.О. А.Т.Ж.	Occupation Место работы Жумыс орны	Contact details (phone, e-mail ) Контактные данные (тел. эл. адрес) Байланыс акпарат (тел., эл. мекен- жайы)	Signature Подпись Колы
12	Дановой Тулбариич	-8080mgaz	cakez cenons +1-515	stage ,
	Margraseoba Careexa	Godon ugos	lating conocor	many.
	Придассво Нашкания	Жумассоздак	Cogaz cucaco	Hriff-
	Myunnyrobe Fridurys	nequencery	Carry cerear	Thymark
	Toparenoba Samoinia	myuneenz	Carry courses 55-1-32	Feprils
or bound?	Maurischa Mariena	nyumcenzynk	Cally coleccu.	Moung
	Euganob Asat	женипослудац	Caluz conoca	Eup
	Супеченова разманум	Мумистрога	Cogney Currow	Cycg-
	Kyam Salbo Akarapad.	myuncayou	Caruz cueven	By and
	Koyme Saela Kynic	my wa cor zyny	L. Control of the Con	Keyra
A.	Яненова Каргани	require coygon	Carry center	forf,

## List of Participants of the Public Consultation for CAREC Corridors 1 and 6 Connector Road (Aktobe-Makat) Improvement Project

Список участников общественных слушаний по проекту улучшения автомобильной дороги соединяющей коридоры 1 и 6 ЦАРЭС (Актобе-Макат)

ОААЭЫ 1 және 6 дәліздерін байланыстыратын автомобиль жолдарын жаңарту жобасы (Ақтөбе – Макат) жоспары бойынша қоғамдық тындаудың қатысушылардың тізімі

-	Sefiz , July 12, 2015 Coruz	, <u>"</u> июля 2015 года,	<u>Casy</u> , 22 min	це 2015 ж.
,Ne	Name, Surname Ф. И.О. А.Т.Ж.	Occupation Место работы Жумыс орны	Contact details (phone, e-mail ) Контактные данные (тел. эл. адрес) Байланые акпарат (тел., эл. мекен- жайы)	Signature Подпись Колы
23	Houssonobe Tourciter	There composed	71-2-86	story
	Воготова Кидирия	apput 4 penin	71-344	200
	Lygasach Touckyo	agone Typzniu	55-254	Rym
26	Уакрава Сантанат	ayour oupteren	55-259.	Harrief
	Kimsenessach neymarys	аупл турганы.	77-696	Times
22	Megeyob Doyontoni	ogazal myprosono.	77-696	neg Eyob
23	Mondemuto To glype	Myber Legy.	41-6-98	neour
	supranceho leanunge	4 leegence eeggly	H-6-93	rep
31	Leceub I So In Idace	gop. PM. Kadasasing	41.3.20	Deginno
32	Documental &	зейнет кер	72-118	Colourf
	Hago infacola. 14.	TYPZONE Ayola	11-605	Jeff V

## Список участников общественных слушаний по проекту улучшения автомобильной дороги соединяющей коридоры 1 и 6 ЦАРЭС (Актобе-Макат)

ОААЭЫ 1 және 6 дәліздерін байланыстыратын автомобиль жолдарын жаңарту жобасы (Ақтөбе – Макат) жоспары бойынша қоғамдық тындаудың қатысушылардың тізімі

_	Seg 14 , July 22, 2015 Cory	, <u>Д</u> нюля 2015 года,		це 2015 ж.
N2	Name, Surname Ф. И.О. А.Т.Ж.	Occupation Место работы Жумыс орны	Contact details (phone, e-mail) Контактные данные (тел. эл. адрес) Байланыс ақпарат (тел., эл. мекен- жайы)	Signature Подпись Қолы
34	THROUP DOWNY	ayou Typtoko	71-396	Dream
	Junipobo Zeetreen	ayou typroun	71-396	tueu.
	Histor Sherpe	agent Typznika	71-395	Beitel
	Mobalysola Tguscanam	ayour Typ For HIS	H-396	FRO FOR
	Liemoba Tyrenotic	ayou Typrover	74- 396	great
	Азилова Омергера	agree Typowan	H- 3-98.	g/zs/
	hourelouceta sinouco	Cay exercis!	71-433	Thernst
	1 26 resta Porcoure	log ment e 5i	71-738	Pay
	вишиюв вржан	1461A 74PF61HE1	Cerry caroch	Lucus
	всканива пакаргун	эперстор -	84025088045	Locas
	Ажильтинезова Сония	бас манери	87011513630	Hacel

, 22 шілде 2015 ж.

## List of Participants of the Public Consultation for CAREC Corridors 1 and 6 Connector Road (Aktobe-Makat) Improvement Project

## Список участников общественных слушаний по проекту улучшения автомобильной дороги соединяющей коридоры 1 и 6 ЦАРЭС (Актобе-Макат)

ОААЭЫ 1 және 6 дәліздерін байланыстыратын автомобиль жолдарын жаңарту жобасы (Ақтөбе – Макат) жоспары бойынша қоғамдық тындаудың қатысушылардың тізімі

Самия , 22 июля 2015 года,

, July 22, 2015

№	Name, Surname Ф. И.О. А.Т.Ж.	Occupation Место работы Жумыс орны	Contact details (phone, e-mail ) Контактные данные (тел. эл. адрес) Байланые ақпарат (тел., эл. мекен- жайы)	Signature Подпись Колы
45	Knewwood Bauam	on yprizy wi	71-6-54	Kneed
16	Kansvenuobu Fapypa	gupen Top allypun		Skouy
87	Ų.	Junegaemypan	71-5-54	elleprole
18		June 1	ceraj cewen	Curacy
19	Пенирганов Збагапар	Royalagia memerai	Carry cerous	Theel
50	The state of the s	21. creyvaine T	71-557	Karf
51	Kommineyob Taltom	начанник понория		Tom
52				Harrif
53	Successo A.	gow. gefrerope	71-101. 8701342 94-58	0/
54	лукаенев Б.	us, onequanter Kapatronian	8701 769 - 4058	Myst
55	Ceppeleel Rour	anagern BBP	8305713074	Res
56	Simonyan Womine	consultand, A10B	amine@simonyans.com	- Acres

## ANNEX F. PHOTOGRAPHS MADE DURING PUBLIC CONSULTATIONS

Consultation in Shubarkudyk community of Temir rayon of Aktobe oblast, July 21, 2015

















Consultation in Karaulkeldy community of Baiganin rayon of Aktobe oblast, July 21, 2015

















Consultation in Sagiz community of Kzylkoga rayon of Atyrau oblast, July 22, 2015













CAREC Corridors 1 and 6 Connector Road (Aktobe–Makat) Improvement Project (RRP KAZ 48424)





## ANNEX G. GRIEVANCE REGISTRATION FORM

GRIEVANCE REGISTRATION FORM					
CONTACT INFORMATION					
Name:	Gender: □ Male / □ Female				
Address:					
Community:	Telephone:				
Rayon and Oblast:	E-mail:				
Anonymous grievance: □ Yes / □ No	Preferred mode of communication for feedback: □ Mail / □ Phone / □ E-mail				
DESCRIPTION OF GRIEVANCE / SUGGESTION	/ QUESTION				
Please provide details (who, what, where, who	en) of your grievance below:				
In case any other actions were undertaken by the complainant with respect to the grievance case, please provide details on past actions (if any):					
Please provide details on your suggested reso	olution for grievance:				
GRIEVANCE REGISTRATION DETAILS  Name of registrant:					
	Desition				
Organization:	Position:				
How the grievance was lodged: □ in person / □ mail / □ e-mail / □ phone / □ fax / □	Type of grievance:  □ type A / □ type B / □ type C				
Documents attached:	Grievance is relevant to project: □ Yes / □ No if "No" it was forwarded to:				
Remarks:					
Signature of registrant:	Date of grievance:				