Document stage: Final Date: 10 August, 2017

National Highway Authority (NHA)

Government of Pakistan

National Highway Network Development in Balochistan Project

Internal Monitoring Report (IMR) on Resettlement Plan (RP) Implementation for N-50

Zhob - Mughal Kot Section

Prepared by

National Highway Authority; Environment, Afforestation, Land and Social Wing (EALS)

Reviewed by

Jointly reviewed and finalized by Mr. Azeem Resettlement Specialist (Consultant) ADB and NHA Project team

Notes

This IMR is a document of the borrower. The views expressed herein do not necessarily represent those of ADB's Board of Directors, Management, or staff, and may be preliminary in nature.

Asian Development Bank

NATIONAL HIGHWAY AUTHORITY



(N-50)

Zhob – Mughal Kot (81 km)

Road Project

Internal Monitoring Report

Of RP Implementation

10th August 2017

1st Quarterly Report (May – July, 2017)

Contents

1. Int	roduction	1
1.1.	Objectives of the IMR	1
1.2.	Monitoring Methodology	1
2. Up	dated Resettlement Plan and RP implementation set-up	2
2.1.	Project Description	2
2.2.	Updated Resettlement Plan	2
2.4.	LAR institutional Set-up and RP implementation process	3
3.1.	Compensation Payment Progress achieved	4
3.2.	Sections where Compensation is fully Paid or impacts are avoided	4
3.3.	Sections where Compensation Payment is under process	5
4. RP	disclosure, Consultations, and Grievance Redress.	7
4.1.	Public Consultations/Meetings	7
4.2.	Grievance Recording and Redress	7
5. Co	nclusion and Recommendations	9

Quarterly Internal Monitoring Report of Zhob – Mughal Kot Road Project (N-50)

1. Introduction

1. Through ADB financial support, National Highway Authority (NHA), Pakistan is upgrading ZHob – Mughal Kot Section of N-50 road as two lanes 7.3 meter wide carriageway with 2.5 meter shoulders on each side. As per design the total pavement width of the road will be 13.3 meters (44 ft). The designated NHA owned ROW of project road section is 110 feet in urban areas and 220 feet in rural areas and project did not entail acquisition of land. However, to address the resettlement issues in sections wherever ROW was encroached near settlements and agricultural land along the project road, NHA endorsed updated resettlement plan was cleared by ADB in May 2017. Immediate after clearance of updated resettlement plan, implementation activities were started for compensating impacted before clearing the encroached sections of ROW and to ensure implementation of project is consistent with ADB's IR requirements. The RP implementation require day to day monitoring of implementation progress and compile quarterly monitoring reports for ADB's review and acceptance. Accordingly this 1st Internal Monitoring Report is prepared that covers the implementation progress achieved between May to July 2017.

1.1. Objectives of the IMR

- 2. The objective of this internal monitoring report is to:
- Review and assess the process of ongoing progress on payment of compensation for assets and entitled allowances to the DPs;
- Review implemented coordination progress and payment activities performed to project affected families and facilitate them in compensation processing and payment.
- Consultations, recording, tracking and handling of grievances at local and GRC levels.
- Recommend actions for improved RP implementation and execution of project works.

1.2. Monitoring Methodology

3. Methodolgy for this monitoring report includes a continued review of LARP implementation progress data and consultations with key informants and the displaced persons. The monitoring instruments included review of progress on the a) institutional set-up placed for RP implementation, b) RP dislosure and community outreach efforts implemented, c) compensation payment progress achieved for impacted assets, d) consultations progress and meeting proceedings by DPC and project GRC etc. Based on the review the results are summarized in the sections below explaining the achieved progress and actions required to improve the progress,

2. Updated Resettlement Plan and RP implementation set-up.

2.1. Project Description

4. The project road section is 81 km long single carriageway that starts outside the city premises of Zhob District in Baluchistan and terminates at the Mughalkot in Khyber Paakhtoonkhawa. For rehabilitation and improvement works the project road has been divided into two contract packages: Contract package Lot-1 is from RD 0+000 to RD 49+000, and second contract package Lot-2 is from RD 49+000 to RD 81+300. The project works include rehabilitation and upgrading of existing single lane Zhob – Mughal Kot Section of N-50 road into 7.3 meter wide carriageway with 2.5 meter shoulders on each side. As per design the total pavement width of the road is13.3 meters (44 ft.).

2.2. Updated Resettlement Plan

5. Identified resettlement impacts are scattered in small portions of the road, hence to facilitate implementation of project works in parallel with LARP updating work, ADB allowed the construction in LAR free areas based on due diligence reports cleared in October 2016 and the identified LAR section were kept on hold to update the RP after completing design review in LAR sections. Accordingly, after completing design review, NHA updated the draft RP into final implementation ready RP. NHA, endorsed updated RP was reviewed and cleared by ADB in May 2017. As per updated RP total 46 DPs are entitled for compensation for their lost assets including structures, trees and other assets located in the ROW. A summary of DPs entitled for compensation by category of impact due to clearance of COI is presented in table 2.1 below.

Table 2.1 Impact type with number of displaced households

S#	Impact Type	Displaced Persons
1	Agricultural Infrastructure (farm boundary walls, well, Hand	10
	Pump, Rooms Check Posts etc)	
2	Shops and Veranda	13
3	Other miscellaneous structures (kiosks, Huts, Cabins, sign	17
3	board requiring shifting	''
4	Community Rooms (Non Residential)	1
5	Rental Business Operators	4
6	Privately owned Trees	10
7	Community Structures/Mosques	2
8	Public / Government Structures	2
9	Households facing loss of rented in commercial structures	2
10	Impacted Communal Trees ¹	1

2.3. RP costs and availability of Funds

6. As per updated RP total RP cost is Rs. **20.035** million released from NHA HQ, which include Rs **16.031** million for delivery of compensation costs against affected assets and entitled allowances and Rs.**4.003** million as RP implementation support cost. Initially, based on draft RP, Rs 9.44 million was released to facilitate the RP updating work and start its implementation of updated RP. Immediate after clearance of final RP remaining RP cost amounting to Rs10.594 million was released and deposited in the project account in June 2017 for ensuring its early implementation.

¹ During updating of RP impacted wild olive trees grown within ROW near Hasuband mouza (RD 28+800 to 37+550) were claimed as communal asset of Marhail (Shirani) tribe which was confirmed by the forest department and local administration and is included in the updated impact inventory.

2.4. LAR institutional Set-up and RP implementation process.

7. The LAR unit including Resettlement Specialist mobilized by the DCSC is established and project grievance redress committee already operationalized during the monitoring period. Besides, a team of two social mobilizers (one male and one female) is engaged through RP implementation support costs to assist the Resettlement Specialist and LARU in community coordination and consultations. The project grievance redress committee is established and operational. The DPs have been explained on the GRM system available to them. For improved coordination, consultations and DPs participation in the GRM, 3 (2 male & 1 female) Displaced Persons Committees are constituted and functional at village level. Through DPC meetings, the DPs representatives and local notables are being coordinate and engaged in the grievance redress process.

3. RP Implementation Progress

8. Immediate after clearance of updated RP by ADB in May 2017, it disclosure was started and the DPs were informed about their impacted assets, entitlements and the process for submission of claim and payment of compensation. Compensation processing and payment scheduled was designed and accordingly compensation cases were processed in three batches to ensure full implementation of RP in a speedy manner and keep a track of implementation progress and make adjustments if required.

3.1. Compensation Payment Progress achieved

9. In total 40 DPs had been paid their entitled compensation during monitoring period in three batches. In Batch -1, compensation cases for 23 DPs were processed and entitled compensation amount of Rs. 4,519,810/- was paid in May 2017. This followed payment of compensation for 11 DPs in June and 6 DPs in July 2017 in batch-2 and batch-3 and compensation amount Rs. 8,180,864 was disbursed. Thus out of total payable compensation amount Rs. 16,031,894 for 46 DPs, compensation amount Rs. 12,700,674/(79%) has been paid to 40 DPs (87%). The efforts are in progress to ensure the DPs having administrative issues or those went out of project area are paid as and when they are available to receive compensation. On payment of compensation paid DPs were advised to clear the ROW by removing their assets to facilitate execution of project works. The lists of DPs compensated as Batches – 1, 2 and 3 including signatures/thumb impressions of DPs and Pictures presenting disbursement process are attached as Annex I. The breakup of payment disbursement detail is shown in table 3.1 below.

Table 3.1 Compensation Payment Status during the reporting Period

S#	Date	Total DPs	Paid DPs	Remainin g DPs	Total unpaid Amount	Amount Disbursed	Balance Amount
1	22.05.2017	46	23	23	16,031,894	4,519,810	11,512,084
2	09.06.2017	23	11	12	11,512,084	2,856,196	8,655,888
3	26.07.2017	12	6	6	8,655,888	5,324,668	3,331,220

10. Achieved progress on compensation payment by close of monitoring report reflect that out of total payable compensation amount Rs. 16,031,894 for 46 DPs, compensation amount Rs. 12,700,674/- (79%) has been paid to 40 DPs (87%). The payment process for remaining 6 DPs (13%) including 3 DPs facing loss of their private assets and 3 government/community owned assets (one mosque which is avoided and 2 security check posts) is ongoing and compensation amount Rs. 3,331,220 (21%) is available in project account. The table below updated payment status as of 31 July 2017. Table 3.1.2 Compensation Payment Current Status

S#	No of Total DPs	Paid DPs	Remaining DPs	Govt / community assets	Total Amount	Paid Amount	Remaining Amount
1	46	40	3	2	20,035,083	12,700,674	3,331,220

3.2. Sections where Compensation is fully Paid or impacts are avoided

11. During the reporting months the LARP implementation process was continued and the payable 40 DPs were paid their entitled compensation. After payment of compensation the DPs were advised to remove their assets for clearing the construction limits. In cases where DPs requested for uprooting of trees by use of machinery, they were facilitated in removing trees through machinery provided by the contractor and salvage material was

allowed to the DPs. The handing over of salvage material to DPs was properly documented by the project team.

12. Meanwhile, one mosque (community structure) located in Sangar Bazar (RD 54+850) moza Norask has been avoided through making design adjustment at site. The community have been informed and clarified about the design adjustments made to avoid impacts on the mosque and assured about compensation under LARP provisions in case if any part of avoided asset is affected during execution of construction works. Consensus statements duly signed by the DPs confirming their no objection to the construction activities at site have been recorded **Annex-III**. The LAR sections cleared through full payment of compensation and by avoiding impact to one community structure (mosque) in Sangar Bazar are reported in table 3.3 below.

Table. 3.2: Shows	below the A	Area Cleared b	y Cheques.
-------------------	-------------	----------------	------------

	LOT - 1			LOT - 2	
S#	Compensation paid LAR sections	Km	S#	Compensation paid LAR sections	Km
1	5+800 – 5+900	0.1	1	51+500-51+800	0.3
2	7+600 – 7+750	0.150	2	54+800 – 55+100	0.3
3	9+400 – 13+550	4.15			
4	22+200 – 22+300	0.1 Graveyard			
5	29+600 – 29+675	0.075			
6	37+100 – 37+850	0.75			
7	45+000 – 45+500	0.5			
	Total	5.825Km		Total	0.6 Km

Area of Graveyard has been cleared in design review by squeezing construction limit

13. The table above represent that the RP has been implemented in **5.825 Km** out of 5.95 Km of withheld LAR sections in Lot-1 and **0.6 Km** of withheld LAR area is cleared in Lot-2 in the reporting months. Based on achieved progress a linear plan is attached as Annex-II showing sections where LAR implementation is completed (green), the sections where RP implementation is still ongoing (red) and LAR free sections (white). Thus upon acceptance of the IMR by ADB, the reported clear areas can be allowed and handed over to contractor for construction.

3.3. Sections where Compensation Payment is under process

14. Although after payment of compensation most of the withheld areas are cleared in lot-1 and lot-2, but the payment for 6 DPs including 3 private assets owners, 2 government departments (affected security check posts) and a mosques (impacts avoided) is still pending. The main reason for pending payments to 3 DPs include assets owner ship dispute for one DP and other 2 DPs were not available in project corridor. The efforts to resolve the dispute and locate DPs are in progress with the assistance of the DPCs and it is expected that the DPs could be approached and paid by October 2017. For government owned security check posts, the security agencies (FC and Levis) are being coordinated for shifting of check posts out of the construction limits. Efforts will be ensured to convince the security agencies to relocate their posts out of COI at their own and if required by them the compensation will be provided as per RP provisions by October 2017. Due to unpaid assets in Lot-01 total **0.125 Km** area is not cleared yet. Table 3.3 below shows the remaining LAR area that are shown as red in the liner plan attached as annexure –II.

Table. 3.4: Shows the Area under LARP.

	Un P				AR Sections		
		LOT - 1				OT - 2	
S#	LAR se	ctions	Kms	S#	LAR se	ctions	Km
1	13+550	13+600	0.050		-	-	-
2	29+675	29+700	0.025		-	-	-
3	37+850	37+900	0.05		-	-	-
		Total	0.125 Km		-	-	-

4. RP disclosure, Consultations, and Grievance Redress.

15. Immediate after clearance of RP by ADB, the DPs were coordinated to disclose RP provisions and compensation claim notices were delivered at their door steps. Meanwhile, the DPs were clarified on compensation payment mechanism, grievance redress system available to them and were mobilized and supported to submit their compensation claims. The DPs lacking bank accounts were informed payment through their nominated special attorneys having bank accounts and were facilitated to provide the requisite documents including power of attorney in the name of their relative for processing of their claims. For effective coordination the DPs were guided and supported to constitute the displaced persons committee by nominating their representatives. Accordingly the 3 DPCs (2 male and 1 female) constituted by the DPs and were notified by the PMU during the monitoring period. The Sections below explain community consultations and grievance redress progress achieved through participation of the DPCs.

4.1. Public Consultations/Meetings

16. Besides approaching DPs individually to deliver notices for claiming compensation, structured public consultations were arranged through the DPCs at different locations of the project to ensure the involvement and participation of project DPs and local community. During the consultation process, resettlement specialist and his team discussed the issues with DPs and community, explained project design and provided information to the DPs regarding resettlement impacts, compensation payment process and mechanism for recording and redress of grievances. The DPs concerns on payment of compensation through bank accounts were responded and they were explained that the compensation will be paid through cross cheques and were advised to open and share their bank accounts for processing of their claims. For DPs lacking bank accounts or those unwilling to open accounts due to small compensation amounts, delivery of compensation through DP's nominated special attorney was also explained during consultation meetings. During reported period, 2 consultation meetings of male DPCs has been conducted (1 in Lot-I and 1 in Lot-II) and 1 meeting of female DPCs were conducted in Lot-1. Minutes of DPC meetings (male and female) were recorded and are attached as **Annex IV**.

4.2. Grievance Recording and Redress

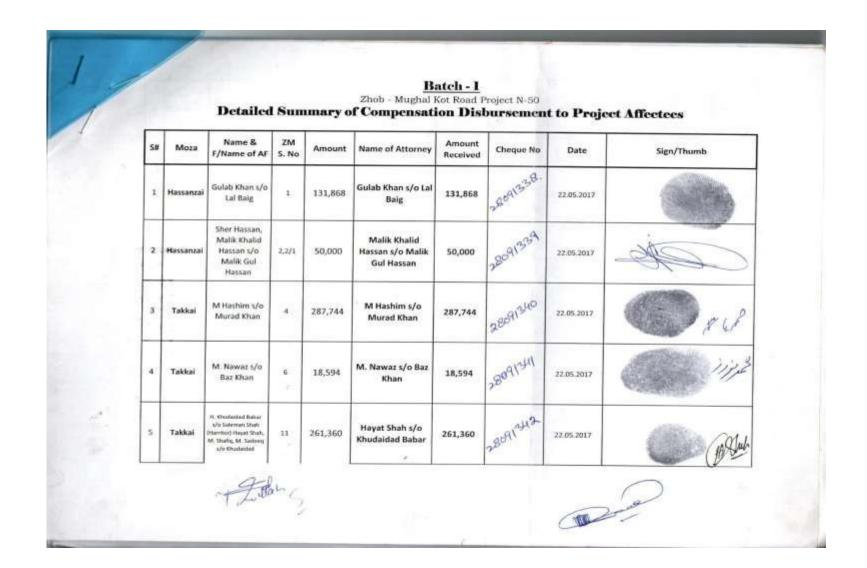
- 17. Immediate after start of RP implementation, the DPs started approaching the project GRM for raising their concerns about impacts assessment, compensation payment and construction related issues. During the reporting months, 15 applications were received to GRC regarding assessment of trees, structures and land etc. All applications have been properly registered in Grievance register. Out of total 15 applications, 7 were related to land compensation, while the remaining 8 were about compensation of trees and structures. After reviewing 7 complaints about land compensation, the project LAR team informed DPs that the NHA owned ROW as per decision of Government of Balochistan is 110 ft in urban sections and 220 ft in rural areas. The same is confirmed by commissioner Zhob division and SMBR. It was also explained that project impacts will be limited to the construction limits only and the assets located within construction limits will be compensated as per RP prepared for the project and ADB's safeguards policy.
- 18. Meanwhile, GRC reviewed the 8 complaints/applications and advised resettlement team to verify and assess the claimed loss of trees and structures and conduct consultations with the complainants and the local notables to address the concerns raised by the aggrieved DPs. In this regards, the resettlement specialist assisted by social mobilizers is coordinating with the DPs and the DPC members in the area to verify and assess the impacts if any. The Assessment work will be completed in August and accordingly the GRC will convene its meetings in the project area to resolve the issues pending 8 complaints during next monitoring period. Tables below shows the overall status of grievances recorded and redressed during the reporting months.

Table. 6.1: GRC Complaints Recorded

					01	ver All Statu	ıs			
S.N	District		Type o rievan		Total Complaints	Resolved	Out Standin g/ Bogus	Status Complai	-	Remarks
		May 2017	June 2017	July 2017						
1	Zhob and Sherani	5	3	7	15	Payment Regarding Land, Trees, and Structure etc.	7+8= 15	7 Resolved	8 pendi ng	7 DPs claiming land compensatio n informed on ROW limits. 8 complaints about impact assessment are being verified.

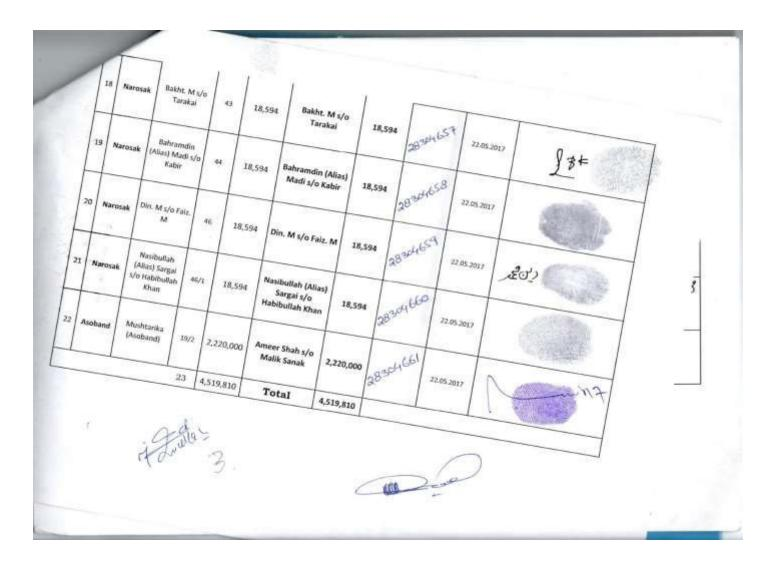
5. Conclusion and Recommendations

- 19. The RP implementation progress achieved during this monitoring period (May-July 2017) illustrate that out of 46 unpaid DPs in withheld LAR sections 40 DP (87%) have been fully paid and an amount Rs 12.701/- million (79%) is disbursed on account of payable compensation. The remaining balance compensation amount Rs. 3.331 million (21%) is due for unpaid 6 DPs (13%). Out of withheld 5.95 KM LAR section in Lot-01, 5.825 Km LAR sections are cleared either through payment of compensation or by avoiding the impacts on one grave yard. While in Lot 02 0.6 Km withheld LAR sections are cleared through payment of compensation and by avoiding impacts to one mosque in Sangar urban section (RD 54+850).
- 20. The left over unpaid 6 DPs include 2 government security agencies, 3 DPs having legal and administerative impediments (i.e asset ownership dispute for one DP and 2 are not available in project area) and one mosque that are avoided through design adjustment. Total unpaid compensation amount Rs. 3.331 million (10.6%) is available in project account to compensate unpaid assets. Due to unpaid compensation to 6 DPs with impediments and unpaid government assets 0.125 Km area in Lot-1 is still under LAR impacts.
- 21. Institutional set-up for delivery of unpaid compensation, management of emerging LAR issues and redress of grievances is in place and operational. However, for delivery of pending compensation, improved consultation and early resolution of grievances following actions will be ensured during next monitoring period:
 - Three unpaid DPs will be followed and facilitated to resolve their issues to ensure delivery of compensation as and when they come up after resolving their disputes. Meanwhile the mechanism for relocation of government assets (security check posts) will be sorted out with the two security agencies in September 2017 and if required they will be compensated under RP provisions by October 2017.
 - The site verification and assessments of unanticipated impacts and other emerging LAR issues will be completed and presented in next GRC meetings to be scheduled in September 2017 for decision and resolving grievances on construction related emerging LAR issues.
 - The community consultation, participation and information disclosure at village level will be improved through increased frequency of DPC meetings. The project based GRM, its roles and responsibilities will be clarified to the communities. The project GRC will convene its meetings regularly to review and redress grievance in a timely manner. All consultation and GRC meetings will be recoded and meeting records will be maintained.
- 22. Based on achieved progress it can be safely concluded that the RP implementation is substantially completed in most of the LAR sections in Lot-01 and is fully completed in withheld LAR section in Lot- 02 as presented in table 3.3. In Lot-01, only unpaid 0.125 Km section scattered at three locations as presented in table 3.4 is due to non-availability of DPs and pending payment for security check posts of government agencies. Therefore it is recommended that ADB may be requested to consider allowing construction works in all withheld LAR section of Lot-01 and Lot-02, meanwhile the efforts will be ensured to deliver compensation to unpaid.



6	Killi Kamal	Mehmood Khan s/o (brahim Khan (Forest)	12	106,920	Mehmood Khan s/o Ibrahim Khan (Forest)	106,920	28 811 344	32,05.2017	0b
	Parvezaan	Wali. M s/o Sultan Shah	15	47,520	Wali. M s/o Sultan Shah		288H345	22.05.2017	~
7	Parvezaan	Khaliqdad s/o Zahto Khan	17	71,874	Khaliqdad s/o Zabto Khan	71,874	28091246	22.05.2017	
8	Parvezaan	Darya Khan s/o Zabto Khan	16	123,716	Darya Khan s/o Zabto Khan	123,716	28091347	22.05.2017	دريان
9	Parvezaan	Karimdad s/o Zabto Khan	18	19,800	Karimdad s/o Zabto Khan	19,800	28091398	22.05.2017	4
10	0 Asoband	Allauddin s/o Umar Dataz	22	18,594	Allauddins/o Umar Daraz	18,594	18 3,516 X	9-6-17	
1	1 Asoband	Noor, M s/o Jalal Alias Beran	27	18,594	Noor. M s/o Jalal Alias Baran	18,594	250	22:05:2017	-

11	2	Asoband	Kashmeer s/o Rab Nawaz	28	18,594	Kashmeer s/o Rab Nawaz		28304651	22.05.2017	حافظ کی ا
1	3	Sar-e-Toi	M. Amin s/o Sardar Khan	31	61,114	M. Amin s/o Sardar Khan	61,114	2830H652	22.05.2017	
1	14	Sar-e-Tol	Nemat Khan s/o Jalal Khan (Hotel)	33	33,594	Nemat Khan s/o Jalai Khan (Hotel)	33,594	283H653	22.05.2017	خان دان در
+	1		Abdul Rauf s/o Sanzar	30	228,096			28254554	Le Le	2007
1	15	Khaorina	M. Hanif s/o	35	171,072	Atta, M s/o Abdul Rauf	636,768	283-64	22.05.2017	
1			Zardad s/o Atlahdad	39	237,600				1	£ 0.74
	16	£'Wara	Abdul Qaim s/o Abdullah Khan	40	104,940	Abdul Qaim s/o Abdullah Khan	104,940	38354655	22.05.2017	Ein
	17	Narosak	M. Din s/o Khairuddin	42	213,840	M. Din s/o Khairuddin	213,840	2830465l	22.05.2017	Com Ky



Batch - 2
Zhob - Mughal Kot Road Project N-50

Detailed Summary of Compensation Disbursement to Project Affectees

5#	Moza	Name & F/Name of AF	ZM S. No	Amount	Name of Attorney	Amount Received	Cheque No	Date	Sign/Thumb
1	Sangar	Umar Hayat s/o Khan Meer	45	154,688	Umar Hayat s/o Khan Meer	154,688			
2	ManiKha	Math Murrost (Mine) March (In Tarrest Her (Northe) Apali Clary, Grass Hine; Alabit March, Igenus Ehen, Remelofek sa's March at Dhes	34	331,056	Spinzar Khan s/o Mumraiz Khan	331,056			oien;
3	Hassanzai	Ajmal (Juvinile) s/o M. Ayub (via Brother) Moladad	7~	23,594	Moladad s/o M. Ayub	23,594			212
4	Sangar	Paind s/o Gul Baran	36	187,440	Sardar Khan s/o Juma Khan	187,440			



5	Sangar	Abdul Rasheed s/o Khudai Nazar	37	117,096	Mir Qalam s/o Khudai Nazar	117,096	
6	Hassanzai	Abdul Nasir s/o Abdul Rehman	3 1	515,860	Abdul Nasir s/o Abdul Rehman	515,860	
7	Asoband	Nazar. M s/o Abdul	29	18,594			
8	Asoband	Khaj. M s/o Dad. M	25 5	18,594	Kashmir s/o	186,462	
9	Asoband	Dunya Khan s/o Painda	21	18,594	Rab Nawaz	TRAMERIC-	B
10	Asoband	Ahsan. M s/o Jalal Khan	24	130,680			
11	Asoband	Mushtarka	19 ^V	1,340,000	Ameer Shah s/o Sanak	1,340,000	
		10	7	Total	8	2,856,196	
			11 6	tolenh.			a second

Batch - 3 Zhob - Mughal Kot Road Project N-50 **Detailed Summary of Compensation Disbursement to Project Affectees** Sign/Thumb Amount ZM Cheque No Date Name & Name of Attorney Amount 5# Received Mota F/Name of AF S. No Saleh Saleh Muhammad 242,848 242,848 Muhammad 5 Takai 5/O Baz Khan S/O Baz Khan Muhammad Ayaz Muhammad 19,810 19,810 S/O Masho Ayaz S/O Masho Ibrahim Khalil, Ibrahim Khalil 5/O Muhammad 110,880 Ameer Khan 110,880 Bahim S/O Takkai (Yahya Khan) Ameer Khain (Yahya Khan) Muhammad Ali 44,674 Muhammad Ali 44,674 Takkai S/O Hyder Khan 5/O Hyder Khan Manjid Ada Kashmeer s/o Rab Asoband Care 389,000 389,000 Nawaz (Chairman Taker Hofix Asoband Committee) Kashmir 5/D Rab

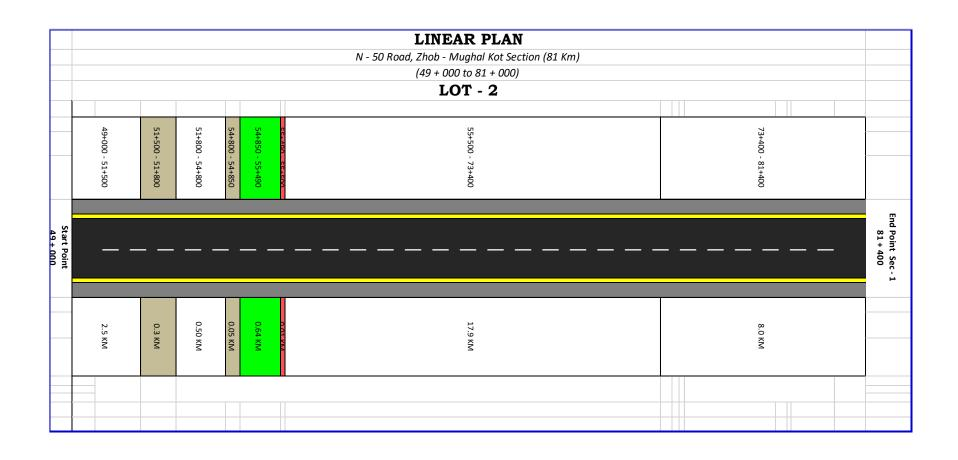








							ı	End Point Sec - 1 49 + 000						
					45+500	- 49+000		ļ		3.5	KM			
					45+000	- 45+500				0.5	KM			
					37+900	- 45+000			0	7.1	KM			
					37+950 37+100	- 37+850					KM			
	n)					- 37+100					KM			
	31 Kr				29+675	- 29+700			L	0.02	5 KM			
	8) uc				29+600	- 29+675				0.0				
LINEAR PLAN	Mughal Kot Section	000 to 49 + 000)	LOT - 1			- 29+600					KM			
Z	- qo	0+0	Н		22+200	- 22+300				0.	.1			
L	N - 50 Road, Zh	0)				- 22+200					км			
					13+550	13+600		ı	0.05	KM				
					9+400 -	13+550				4.15	S KM			
					7+750	- 9+400				1.65	KM			
					7+600	- 7+750				0.15	0 KM			
						- 7+600					KM			
					2+400	- 5+900 - 5+800 - 2+400				3.4	KM KM Deleted			
								Start Point				H	-	
								0 + 000						



Statement by the local community on avoiding impacts to Mosques RD 54+850.

سے باما کا مور بر دوفر دور کی مدود کی انتاب ایروے נבי ל לט ליחול מא ב פל אאום על שבעל בור בו בל וכוות לני

Attendance Sheet of DPC Meeting Signature/Thumb

لوَ عدد قول كے بور ما ما سارك اور رود فوارز سے سعنی کھیے مام بات دیت کی تی

Attendance Sheet of DPC Meeting N-70 Qs a Saufullah - Lorulau - WasgumRud Section (120 km)

Date:	Moza:	LOT	
Signature/Thun	_	Name & F/Name	
Totale		فهرالد .	
1 6			0
Wadged		אק! אין!לנפנ	9
vià_)	درتے فان وار جمنطوفال	10
>)	5.5	كعرادوا منطون	11
33		פצי פני עטיטיט	12
عافظرتير	*	عافظ كنر وارد وار	13
Doodbam	KHAN	فحورمان وار امراح	14
	فح اجر فج	فوله فرواد فر	15

می در دور ما در عزدان کی تحت خواتش سے خشک کے دوران خواس کو زر کور رود کی افادست مار سما ال مے کے مذکورہ روز کی تقریب عدد قرص مرافر مولا کاروار کے وسائر براول کے - فرود دور کی تقریب عدد قرص مراق مولا

ور المراج على الموق على ما وي المراج المراج المراج المراسم رسائی. زیر ایسے مے و ایمرولی کسی می کرائے ہیں. اُن کے لے مردملی 3. مذور مرور في لقرص ما تر مون ورك درف يك. ملد دروار. وطائ . برمرواره راسی جروں کے مام روے کی عورت میں معاوضر از الحصال و کا روا رہا تھا ن در الدون ما ترین کو دیے میں متن میں ماما ن سے در وی مولی Jain-34cm 213と jo 3 2m/ juju L 3 jo 3 eme/ wind جر ما ترس أو ما وه كى ادائل فى جارى چى ما مى دىك فتى كى رس مرس ادراسانده سعة كا مرادي ع - فرام عا وهزى اداري كى جمول اوت ما را وى دى ع بری مدنا رید العداد و خرم مدرق من عربی تراس سے مقع - معزوت اور فردادی سے معنی سوامرے کے مزی نا برد کول افواش کو دی تعی اور ایموال دناوں لیے دی ایک رَّعَ وَمِي اللهِ وَمَا عَلَى عَلَمَ وَ وَمِنْ عَلَى اللهِ وَمَا عَلَى اللهِ وَمِنْ اللهِ وَمِنْ اللهِ اللهِ اللهِ اللهُ עם לים כם בינם ונים ולם הקנלית של של יתו - קות שוה תא שונים देश के की किया है। किया है। زاده فواس فرادى كرى سى . رسى منزامى فواس خد بهودرا دى ص عى ما فى طور امری س ای من عاصر رسوال معاوه کی ادا می ادر منا را استان می ادر منا را استان می منون کا - و رنی رس سفی بی باما گا بے جس مے دو طل میں الدارال